New Plymouth District Council Water Supplies

Monitoring Programme Annual Report 2022-2023

Technical Report 2023-77





Working with people | caring for Taranaki

Taranaki Regional Council Private Bag 713 Stratford

ISSN: 1178-1467 (Online) Document: 3213524 (Word) Document: 3241130 (Pdf) March 2024

New Plymouth District Council Water Supplies

Monitoring Programme Annual Report 2022-2023

Technical Report 2023-77

New Plymouth District Council Water Supplies Monitoring Programme Annual Report 2022-2023

Technical Report 2023-77

Taranaki Regional Council Private Bag 713 Stratford

ISSN: 1178-1467 (Online) Document: 3213524 (Word) Document: 3241130 (Pdf) March 2024

Executive summary

New Plymouth District Council (NPDC) operates five water supply schemes in the New Plymouth District. This report for the period July 2022 to June 2023 describes the monitoring programme implemented by the Taranaki Regional Council (the Council) to assess the NPDC's environmental and consent compliance performance during the period under review. The report also details the results of the monitoring undertaken and assesses the environmental effects of NPDC's activities.

During the monitoring period, NPDC demonstrated a good level of environmental performance and high level of administrative performance.

NPDC holds 20 resource consents relating to those water supply systems, which included a total of 159 conditions setting out the requirements that the consent holder must satisfy. This included seven consents to take and use water, three consents to discharge to water, nine consents to maintain structures, and one consent to discharge filter backwash onto and into land.

The Council's monitoring programme for the year under review included an annual inspection of each water supply scheme, hydrological gauging's at the Okato water supply, four samples collected for water quality analysis, two fish surveys, and an assessment of the abstraction and discharge data provided by NPDC.

The monitoring showed that NPDC generally complied with their consent conditions in regards to discharge standards and abstraction rates. Chemical sampling of discharges and receiving waters and macroinvertebrate surveys indicated that the water supply schemes were not causing any adverse environmental effects.

The fish survey undertaken in the Waiongana Stream (in relation to the Waitara water supply) indicated that the presence of the weir was unlikely to be having any significant adverse effects on fish passage, however some remedial work for the fish pass has been recommended. The fish survey undertaken in the Ngatoro Stream (in relation to the Inglewood Water Supply) indicated that the weir is likely creating an obstacle to fish passage. This consent is currently under renewal and recommendations from the consultants have addressed these concerns, with remedial action required for the weir and fish pass.

There was one unauthorised incident recording non-compliance in respect of NPDC's water supply schemes during the period under review, which was in relation to the installation of appropriate fish screens on the intakes in Lake Mangamahoe.

For reference, in the 2022-2023 year, consent holders were found to achieve a high level of environmental performance and compliance for 878 (87%) of a total of 1007 consents monitored through the Taranaki tailored monitoring programmes, while for another 96 (10%) of the consents a good level of environmental performance and compliance was achieved. A further 27 (3%) of consents monitored required improvement in their performance, while the remaining one (<1%) achieved a rating of poor.

In terms of overall environmental and compliance performance by NPDC over the last several years, this report shows that the consent holder's performance remains at a good level.

This report includes recommendations for the 2023-2024 year.

Table of contents

Page

					-
1		Introducti	on		1
	1.1	Complia	ance monito	pring programme reports and the Resource Management Act 1991	1
		1.1.1	Introduct	ion	1
		1.1.2	Structure	of this report	1
		1.1.3	The Reso	urce Management Act 1991 and monitoring	1
		1.1.4	Evaluatio	n of environmental performance	2
	1.2	Process	description	I	2
	1.3	Resourc	e consents		2
	1.4	Monitor	ring prograi	nme	8
		1.4.1	Introduct	ion	8
		1.4.2	Program	me liaison and management	8
		1.4.3	Site inspe	ections	8
		1.4.4	Chemical	sampling	8
		1.4.5	Review o	f supplied flow and discharge data	8
		1.4.6	Fish surve	≥y	8
2		Results			9
	2.1	Progran	nme liaison		9
	2.2	Site Insp	pections		9
		2.2.1	New Plyn	nouth	9
		2.2.2	Inglewoo	d	10
		2.2.3	Oakura		10
		2.2.4	Okato		10
		2.2.5	Waitara i	ndustrial intake weir (contingency take site)	10
	2.3	Dischar	ge and rece	iving water monitoring	10
		2.3.1	Inglewoo	d WTP discharge monitoring	10
		2.3.2	New Plyn	nouth WTP discharge monitoring	12
	2.4	Abstract	tion and str	eam flow data	12
		2.4.1	Abstractio	on data	12
		2.4.2	Stream fl	ow data	13
			2.4.2.1	Okato Water Supply	13
			2.4.2.2	Inglewood Water Supply	14
	2.5	Fish sur	veys		15
		2.5.1	-	na Stream (Waitara water supply)	15

			2.5.1.1	Compliance Monitoring Recommendations	16
			2.5.1.2	Fish Passage Improvement Recommendations	16
		2.5.2	Ngatoro	Stream (Inglewood water supply)	17
	2.6	Inciden	ts, investiga	tions, and interventions	18
3		Discussio	n		19
	3.1	Discuss	ion of site p	erformance	19
	3.2	Environ	mental effe	cts of exercise of consents	19
	3.3	Evaluat	ion of perfo	rmance	19
		3.3.1	Inglewoo	d WTP	22
		3.3.2	Oakura V	VTP	24
		3.3.3	Okato W	TP	27
		3.3.4	Waitara i	ndustrial supply	28
		3.3.5	Urenui da	am	30
	3.4	Recom	mendations	from the 2021-2022 Annual Report	31
	3.5	Alterati	ons to moni	itoring programmes for 2023-2024	31
4		Recomme	endations		32
Glossa	ary of co	ommon te	erms and abb	previations	33
Bibliog	graphy	and refere	ences		35
Apper	ndix I	Resource	consents he	eld by NPDC	

Appendix II Categories used to evaluate environmental and administrative performance

List of tables

Table 1	Summary of resource consent and processes	3
Table 2	NPDC Inglewood backwash self-monitoring	10
Table 3	Results of Inglewood WTP discharge sampling 28 May 2023	11
Table 4	Results of NPWTP stormwater sampling 5 May 2023	12
Table 5	Summary of compliance with abstraction data requirements and abstraction limits	12
Table 6	Incidents, investigations, and interventions summary table	18
Table 7	Summary of performance for Consent 0672-3	19
Table 8	Summary of performance for Consent 0673-3	20
Table 9	Summary of performance for Consent 2055-3	21
Table 10	Summary of performance for Consent 6643-1	21
Table 11	Summary of performance for Consent 3934-3	22

Table 12	Summary of performance for Consent 4509-2	22
Table 13	Summary of performance for Consent 4510-2	23
Table 14	Summary of performance for Consent 5188-1	23
Table 15	Summary of performance for Consent 5869-2	24
Table 16	Summary of performance for Consent 1277-3	24
Table 17	Summary of performance for Consent 1278-4	25
Table 18	Summary of performance for Consent 5713-2	26
Table 19	Summary of performance for Consent 6114-1	26
Table 20	Summary of performance for Consent 0026-4	27
Table 21	Summary of performance for Consent 4805-3.0	28
Table 22	Summary of performance for Consent 0126-5	28
Table 23	Summary of performance for Consent 4816-2	29
Table 24	Summary of performance for Consent 5989-1	30

List of figures

Figure 1	Location of New Plymouth District Council water supply plants and structures	7
Figure 2	Sampling locations for Inglewood WTP discharge	11
Figure 3	Flow in the Mangatete Stream at Saunders Road during 2022-2023	14
Figure 4	Calculated flow for Ngatoro Stream at Bushline during 2022-2023	14

List of photos

Photo 1	Waitara water supply weir and fish pass	16
Photo 2	Ngatoro Stream weir and fish pass	17

1 Introduction

1.1 Compliance monitoring programme reports and the Resource Management Act 1991

1.1.1 Introduction

This report is for the period July 2022 to June 2023 by the Council describing the monitoring programme associated with resource consents held by New Plymouth District Council (NPDC) for their various water supply schemes and water treatment plants (WTPs).

This report covers the results and findings of the monitoring programme implemented by the Council in respect of the consents held by NPDC that relate to abstractions and discharges of water, and in-stream structures. This is the 25th annual report to be prepared by the Council to cover NPDC's water abstractions, discharges and their effects.

1.1.2 Structure of this report

Section 1 of this report is a background section. It sets out general information about:

- consent compliance monitoring under the RMA *Resource Management Act 1991* (RMA) and the Council's obligations;
- the Council's approach to monitoring sites though annual programmes;
- the resource consents held in relation to the WTP's;
- the nature of the monitoring programme in place for the period under review; and
- a description of the activities and operations conducted at the sites.

Section 2 presents the results of monitoring during the period under review, including scientific and technical data.

Section 3 discusses the results, their interpretations, and their significance for the environment.

Section 4 presents recommendations to be implemented in the 2023-2024 monitoring year.

A glossary of common abbreviations and scientific terms, and a bibliography, are presented at the end of the report.

1.1.3 The Resource Management Act 1991 and monitoring

The RMA primarily addresses environmental 'effects' which are defined as positive or adverse, temporary or permanent, past, present or future, or cumulative. Effects may arise in relation to:

- a. the neighbourhood or the wider community around an activity, and may include cultural and socialeconomic effects;
- b. physical effects on the locality, including landscape, amenity and visual effects;
- c. ecosystems, including effects on plants, animals, or habitats, whether aquatic or terrestrial;
- d. natural and physical resources having special significance (for example recreational, cultural, or aesthetic); and
- e. risks to the neighbourhood or environment.

In drafting and reviewing conditions on discharge permits, and in implementing monitoring programmes, the Council is recognising the comprehensive meaning of 'effects' in as much as is appropriate for each activity. Monitoring programmes are not only based on existing permit conditions, but also on the obligations of the RMA to assess the effects of the exercise of consents. In accordance with Section 35 of

the RMA, the Council undertakes compliance monitoring for consents and rules in regional plans, and maintains an overview of the performance of resource users and consent holders. Compliance monitoring, including both activity and impact monitoring, enables the Council to continually re-evaluate its approach and that of consent holders to resource management and, ultimately, through the refinement of methods and considered responsible resource utilisation, to move closer to achieving sustainable development of the region's resources.

1.1.4 Evaluation of environmental performance

Besides discussing the various details of the performance and extent of compliance by the consent holders, this report also assigns a rating as to each Company's environmental and administrative performance during the period under review. The rating categories are high, good, improvement required and poor for both environmental and administrative performance. The interpretations for these ratings are found in Appendix II.

For reference, in the 2022-2023 year, consent holders were found to achieve a high level of environmental performance and compliance for 878 (87%) of a total of 1007 consents monitored through the Taranaki tailored monitoring programmes, while for another 96 (10%) of the consents a good level of environmental performance and compliance was achieved. A further 27 (3%) of consents monitored required improvement in their performance, while the remaining one (<1%) achieved a rating of poor. ¹

1.2 Process description

The WTPs operated by NPDC generally operate in the following manner. Raw water is abstracted, coarse screened, and passed through clarifiers for coagulation and flocculation (aided by the addition of a chemical flocculent at some plants) and filtration. At one plant, water is passed through cartridge filters. Chemicals are then used to adjust pH and chlorinate the water prior to distribution.

The waste products from backwashing of the filters (and clarifier bleed at some sites) are either discharged to land or to a surface waterway via a settling pond (or tank), or are contained in cartridges disposed of at landfills.

1.3 Resource consents

NPDC holds 20 resource consents for water abstraction, water and sludge discharges, and structures. These consents are listed in Table 1 along with the purpose of each consent and a process description for each plant. Plant locations are shown in Figure 1. Summaries of the conditions attached to each permit are set out in Section 3 of this report. A summary of the various consent types issued by the Council is included in Appendix I, as are copies of all WTP permits held by NPDC during the period under review.

¹ The Council has used these compliance grading criteria for more than 19 years. They align closely with the 4 compliance grades in the MfE Best Practice Guidelines for Compliance, Monitoring and Enforcement, 2018

Table 1 Summary of resource consent and processes

Water Supply Scheme	Resource consent	Next Review	Expires	Activity	Process
	0672 - Discharge	-	2026	To discharge wastewater from a WTP into an unnamed tributary of the Mangorei Stream	Raw water is abstracted from the Waiwhakaiho River via Lake Mangamahoe. The Waiwhakaiho River is diverted through a tunnel to augment the supply of Lake Mangamahoe. The consent for this diversion (2053) is held by Manawa Energy
	0673 - Discharge	-	2026	To discharge stormwater from a WTP into an unnamed tributary of the Mangorei Stream	 (previously Trustpower Limited) and monitoring of this is included in the Mangorei Hydroelectric Power Scheme monitoring programme. Two intakes in Lake Mangamahoe and one from a small lagoon off the main body of water supplies the New Plymouth WTP (NPWTP). Flocculent and
New Plymouth	2055 - Take	-	2021*	Take up to 60,480 m³/day, at a maximum rate of 740 L/s, from Lake Mangamahoe	coagulant is added and water passes through clarifiers and then sand filters. Water is disinfecte (chlorine gas) and pH buffered (lime). Clarifier bleed and filter backwash is discharged t settling ponds in front of the plant. Supernatant i returned to the treatment plant. Accumulated
	6643 - Land use	-	2020*	To erect, place and maintain a weir in the Mangorei Stream	sludge is periodically discharged to land. Following treatment, the water is piped to twelve distribution reservoirs which feed water through the reticulation network to households and businesses within the district.
	5699 – Land use DPA	-	-	To erect, place and maintain a pipebridge over the Mangorei Stream in the Waiwhakaiho catchment	The Taranaki Regional Council has determined that these consents can become permitted activities, as the structure(s) non-compliance is marginal; the environmental effects would be no different if it did comply with Rule 52; and nobody is adversely affected by the non-compliance.

Water Supply Scheme	Resource consent	Next Review	Expires	Activity	Process
	5700 – Land use DPA	-	-	To disturb the bed of the Mangorei Stream by trenching to erect, place and maintain a pipeline under the Mangorei Stream in the Waiwhakaiho Catchment	NPDC will need to maintain the structure to ensure that it continues to allow fish to pass upstream and downstream at all times, if applicable.
Inglewood	3934 - Take	-	2021*	To take water as a contingency supply and for farm supply purposes from an intake weir in the Ngatoro Stream	Raw water is abstracted via an infiltration gallery in the bed of the Ngatoro Stream approximately 1 km upstream of the Inglewood WTP. There is also a contingency take via a weir (with a fish pass) located approximately 3 km further upstream and is periodically used to backflush the infiltration gallery. This take is also used to provide untreated water for
	4509 - Land use	D - Land use - 2027 2027 To maintain a water supply intake infiltration gallery in and adjacent to the Ngatoro Stream and to maintain a pipeline from the gallery to the water treatment station	farm supplies for the Dudley Road Rural Users Group. The infiltration gallery consists of two slotted pipes buried under the stream bed. The two gallery pipe legs feed a pipeline that is gravity fed, which supplies the WTP.		
	4510 - Take	-	2021*	To take up to 4,850 m³/day at 56 L/s from the Ngatoro Stream	Flocculent and coagulant is added to the raw water which is then passed through clarifiers and then sand filters. The water is pH buffered (lime) and disinfected (chlorine gas). Treated water is the stored in two reservoirs at the WTP site, and then

Water Supply Scheme	Resource consent	Next Review	Expires	Activity	Process
	5188 – Land use	-	2015*	To maintain an existing weir in the Ngatoro Stream	gravity fed approximately 4 km to businesses and households in Inglewood. Clarifier bleed and filter backwash are discharged to a modified reservoir (1,250 m ³) which discharges to the Ngatoro Stream. Plant internal areas and chemical storage areas are
	5869 - Discharge	-	2021*	To discharge clarifier bleed and filter backwash supernatant overflow from the Inglewood WTP into the Ngatoro Stream a tributary of the Manganui River, in the Waitara catchment	drained to a sump which has a slide valve which blocks off a pipe leading to the nearby roadside drain. Probes are also contained within the sump to monitor the level of its contents. Water in the tank is tested and discharged to stormwater if appropriate. Otherwise the tank is emptied by a contractor to an appropriate facility.
Oakura	1277 - Discharge	-	2025	To discharge filter backwash from the Oakura WTP onto and into land in the vicinity of the Wairau Stream	Since April 2004 water has been taken from two secure bores. The water treatment process includes chlorination, pH control and addition of lime. The WTP has been upgraded to install cartridge filtration and UV disinfection, which was completed in 2021. Once treated, the water is piped to two reservoirs a
	1278 - Take	2025	2031	Take and use water from the Wairau Stream for Oakura water supply purposes	
	5713 - Land use	2025	2031	Oakura water supply purposes pass) in the Wairau Stree	the WTP. Previously water was taken from a weir (with a fish pass) in the Wairau Stream and disinfected with chlorine gas. The surface water take and backwash
	6114 – Take	-	2020*	To take and use groundwater from two bores for Oakura water supply purposes	discharge consents have been retained for contingency purposes, but have not been exercised since 2006.

Water Supply Scheme	Resource consent	Next Review	Expires	Activity	Process	
Okato	0026 - Take	2025	2037	To take water from the Mangatete Stream for public water supply purposes	Water is drawn from an infiltration gallery and weir (with fish pass) under the river bank of the Mangatete Stream. The water is gravity fed to the WTP, and is passed through a two stage cartridge	
Okalo	4805 – Land use	2024	2037	To dam water and use an existing weir in the Mangatete Stream for water supply purposes and to undertake maintenance on the weir.	filtration, a UV sterilisation unit and then pH buffered (lime) and disinfected (chlorine gas) befor being stored in a reservoir at the WTP.	
	0126 - Take	2024	2031	To take and use water from the Waiongana Stream to supply water for industry in Waitara	This supply has not been used since 2008, but has been retained for contingency purposes. Waitara and surrounding areas are currently being supplie from the NPWTP.	
Waitara Industrial	4816 - Land use	-	2020*	To use and maintain an existing weir, fish pass and associated intake structures on the Waiongana Stream	When the scheme was operational, raw water was diverted from the Waiongana Stream via a weir (with a fish pass) near Mountain Road, approximately 9 km south of Waitara. Water was gravity fed through a settling pond system to a reservoir. There was no chemical treatment of the water.	
Urenui	5989 - Land Use	-	2021*	To modify and maintain an existing earth retention structure (dam) on the Kakapo Stream	The treatment plant has been decommissioned and removed, with the Urenui water supply coming from the NPWTP. The weir has was maintained at the request of the landowner and has a fish pass.	

* Consent is in the process of being renewed

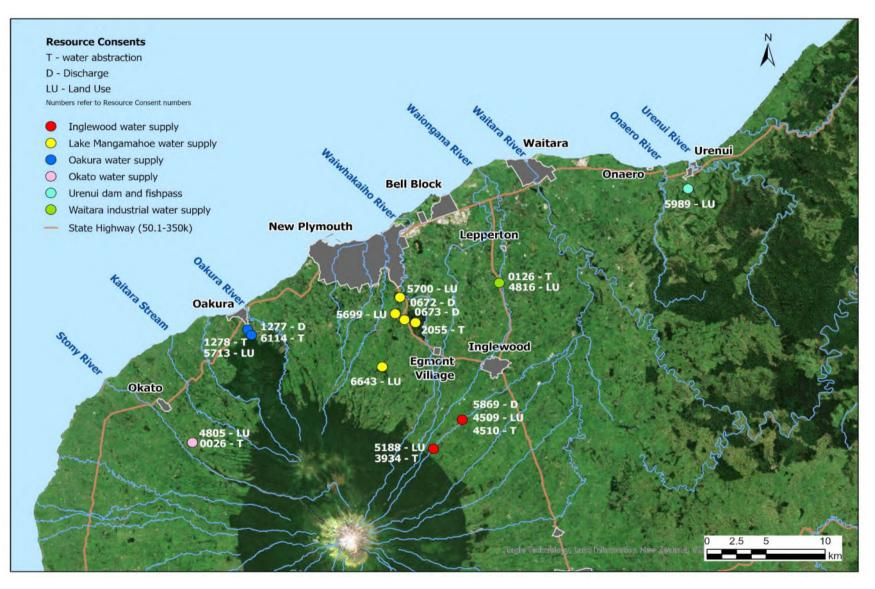


Figure 1 Location of New Plymouth District Council water supply plants and structures

1.4 Monitoring programme

1.4.1 Introduction

Section 35 of the RMA sets obligations upon the Council to gather information, monitor and conduct research on the exercise of resource consents within the Taranaki region. The Council is also required to assess the effects arising from the exercising of these consents and report upon them.

The Council may therefore make and record measurements of physical and chemical parameters, take samples for analysis, carry out surveys and inspections, conduct investigations and seek information from consent holders.

The monitoring programme for NPDC's WTPs consisted of five primary components.

1.4.2 Programme liaison and management

There is generally a significant investment of time and resources by the Council in:

- ongoing liaison with resource consent holders over consent conditions and their interpretation and application;
- discussion over monitoring requirements;
- preparation for any consent reviews, renewals or new consent applications;
- advice on the Council's environmental management strategies and content of regional plans; and
- consultation on associated matters.

1.4.3 Site inspections

All of NPDC's WTPs and associated structures were each visited once during the monitoring period. With regard to consents for the abstraction of or discharge to water, the main points of interest were plant processes with potential or actual discharges to receiving watercourses, including contaminated stormwater and process wastewaters. Sources of data being collected by the consent holder were identified and accessed, so that performance in respect of operation, internal monitoring, and supervision could be reviewed by the Council. The neighbourhood was surveyed for environmental effects.

1.4.4 Chemical sampling

A stormwater sample was collected from the Inglewood WTP, along with samples upstream and downstream of the backwash discharge. A stormwater sample was also collected from the New Plymouth WTP.

1.4.5 Review of supplied flow and discharge data

NPDC provided Council with data on abstraction rates, stream flow, discharge rates and discharge quality which was reviewed by Council staff.

1.4.6 Fish survey

The Council undertakes fish surveys above and below weirs where consent conditions require the provision of fish passage. During the monitoring period, a spotlight fish survey was undertaken in the Ngatoro Stream and the Waiongana River.

2 Results

2.1 Programme liaison

Lake Mangamahoe fish screens

Since 2017 NPDC has been liaising with the Council in regards to their three water intake screens in Lake Mangamahoe for the New Plymouth water supply. These screens cannot be manually inspected and NPDC provided information about the type of screens that were in place. It was noted at the time that these screens had screen sizes of 6 mm, which is greater than best practice guideline of 3 mm. NPDC had also observed fish in the water treatment plant raw water tanks, which suggested that these fish had come through the screens. NPDC acknowledged that the existing screens were not compliant with current best practice. NPDC put forward a proposal to allow 24 months to upgrade the intake screens, with two in the lake and one in the 'river' inlet, with work to be completed by June 2019, which Council accepted.

Ongoing discussions through to August 2018 saw NPDC apply for a variation of their consent to extend the timeframe for the installation of the fish screens to June 2020. This variation was granted in November 2018. In May 2019 NPDC advised that they were unlikely to meet this timeframe as a single project, as it would be out of step with an existing wider strategic plan to upgrade the infrastructure at the lake. As the consent was due to expire in June 2021, it was recommended that NPDC address these issues in their consent application. The application was to provide a timeline of when works would be expected to be completed. The Council also suggested that NPDC investigate the actual effect of the current screens and undertake an investigation into mitigation measures to be outlined in the consent application.

The consent renewal was received in February 2021, and provided a new date of June 2024 for when the screens would be installed. However in August 2022 NPDC approached Council about this timeframe and advised that it was likely that the two screens for the lake could be completed by June 2024, but the one in the 'river' would take some more time, as more work was required to determine the best approach. Further meetings were held between NPDC and Council, and it was decided that as the consent process had potential to take some time to complete, that an abatement notice would be issued to acknowledge the delay in the works being completed.

A revised application was received in December 2022 with updated installation dates of the fish screens for the three intakes. The two intakes for the lake are expected to be completed by June 2024 and the 'river' intake by June 2026. This application also provided background detail of the process to date.

Once the new consent is granted, this will supersede the abatement notice, as it will state specified dates for when the intake screens will need to be fitted in by.

2.2 Site Inspections

An annual inspection of NPDC's water treatment activities were undertaken on 28 March 2023. The inspections focussed on instream structures, discharges, and water abstraction measuring equipment.

2.2.1 New Plymouth

The flow in the Mangorei Stream fish pass has a waterfall at the end. The water was clear and uncoloured, with some periphyton and brown sludge present. NPDC have advised that the weir will be removed in the future. At Lake Managmahoe intake, the weeds appear to be under control around the intake. Raw water intake was 1,434 m³/hour at the time of the inspection. This was consistent with telemetered data received by Council. Water intakes were cleared at the time of the inspection, with some lake weeds being cleared from them. Water was clear and uncoloured. Water quality readings were taken from the raw water analyser at the WTP. The following was found to be occurring: pH 8.35, water temperature 14.5°C, turbidity 0.79 NTU,

conductivity 147.08 μ S/cm. Water quality measurements were taken from the contact pond. Samples of the stormwater were collected on 5 May 2023. The south pond at the WTP was being dried out to compact sediments.

2.2.2 Inglewood

The contingency/farm supply intake weir on the Ngatoro Stream at the top of Dudley Road was inspected with the water flowing freely with no damage to the structure. The fish pass was unobstructed. The Ngatoro Stream had a moderate flow and had clear, uncoloured water. At the main intake, the flow was moderate and uncoloured, with an abstraction of 80 m³/hour. Raw water quality measurements were: pH 7.57 and conductivity 84.17 μ S/cm. A backwash was completed while on site, with the discharge occurring approximately 3 hours after the cycle is complete. Samples were taken of the discharge on 28 May 2023.

2.2.3 Oakura

At the time of the inspection, Bore 100 was operating and abstracting at 38 m³/hour. Bore 250 was not operational and is only used when Bore 100 is not operating. The measurements from the raw water analyser were as follows: pH 7.03, turbidity 0.077 NTU, and conductivity 83.0 μ S/cm. Reservoirs 1 and 2 were at 82% and 85% capacity respectively.

The weir on the Wairau Stream was inspected. The water was flowing freely over the weir and through the fish pass. The water was clear and uncoloured.

2.2.4 Okato

The Mangatete Stream was clear and uncoloured, with some periphyton present in the benthic zone. The fish pass was unobscured and water was flowing freely over the weir, however there is a slight lip at the bottom of the pass which may restrict fish passage. The rate of abstraction at the time of the inspection was 19.9 m³/hour. Water quality measurements at the time of the inspection were as follows: pH 6.65 and conductivity 113 μ S/cm.

2.2.5 Waitara industrial intake weir (contingency take site)

This system is for contingency purposes only and has not been in operation since 2008. The river was clear and uncoloured, with adequate flow down the fish pass and with water freely flowing over the weir. The intake pipes have been sealed with concrete. Old unused ponds were stagnant with duck weed covering majority of water surface.

2.3 Discharge and receiving water monitoring

2.3.1 Inglewood WTP discharge monitoring

NPDC undertook self-monitoring of the backwash discharge at the Inglewood WTP as per 5869-2. The results are given in Table 2. All results complied with consent conditions.

Date	Suspended solids g/m ³	рН	Free available chlorine g/m ³
25-Aug-2022	ND	7.50	0.01
22-Sep-2022	20	6.96	0.03
06-Oct-2022	4	7.36	ND
04-Nov-2022	ND	7.40	0.03

Table 2 NPDC Inglewood backwash self-monitoring

Date	Suspended solids g/m ³	рН	Free available chlorine g/m ³
09-Dec-2022	2	7.43	0.07
18-Jan-2023	ND	7.45	ND
16-Feb-2023	ND	7.26	0.01
01-Jun-2023	3	7.03	ND
Consent limits	20	6 - 9	0.1

ND – Not detected

A discharge sample, as well as samples upstream and downstream of the discharge point were taken on 28 May 2023 by Council staff, with results shown in Table 3, and the locations of these shown in Figure 2.

 Table 3
 Results of Inglewood WTP discharge sampling 28 May 2023

Site Code	Temp (°C)	EC (µS/cm)	рН (рН)	Suspended solids (g/m³)	Turbidity (FNU)
NGT000185	11.2	80	7.5	<3	0.57
NGT000186	11.0	81	7.5	<3	0.79
STW002037	12.0	79	7.4	-	1.54
Consent limits	-	-	6 - 9	20	-




Figure 2 Sampling locations for Inglewood WTP discharge

2.3.2 New Plymouth WTP discharge monitoring

The New Plymouth Water Treatment Plant (NPWTP) backwash ponds did not discharge during the 2022-2023 monitoring period, as they recycled the water back into the treatment plant, therefore no water quality sampling was undertaken as per consent 0672-3.

A stormwater discharge sample, as per consent 0673-3, was taken from the NPWTP (STW001127) on 05 May 2023 and these results are given in Table 4.

Parameter	Unit	Result	Consent limit
Chlorine	g/m³	N/a	0.2
рН	-	6.6	6.0-9.0
Suspended solids	g/m³	<3	100
Temperature	°C	16.4	-
Total Alkalinity	g/m³ as CaCO3	29	-
Turbidity	FNU	0.69	-

Table 4 Results of NPWTP stormwater sampling 5 May 2023

N/a - not measured

The results complied with consented limits.

2.4 Abstraction and stream flow data

2.4.1 Abstraction data

As a condition of their resource consents to abstract water, NPDC are required to record the daily volumes abstracted at each site. This data is to be made available to the Council on request. The data was assessed against either daily volumes and/or instantaneous take rates depending on consent conditions. A summary of compliance in regard to abstraction data is given in Table 5.

Site	Consent	Maximum rate (consented rate) L/s	Maximum volume (consented volume) m³day
Okato	0026-4	11.8 (13.8)	767 (1,000)
New Plymouth (Lake Mangamahoe)	2055-3	613 (740)	40,561 (60,480)
Inglewood - farmer and backwash take	3934-3	4.9 (5 rural) 109 (75 – total)	232 (400) 3293 (5000 - contingency)
Inglewood - main take	4510-3	33 (56)	2,428 (4,850)
Oakura (groundwater)	6114-1 Bore 100 6114-1 Bore 250	15.3 (35) 16.0 (35)	1,368 (3,715)

Table 5 Summary of compliance with abstraction data requirements and abstraction limits

A complete set of abstraction data for each site was provided via telemetry and there was a high level of compliance with daily volumes and instantaneous abstraction rates. However there were six instances where the abstraction rate for the contingency take exceeded the 75 L/s consented limit due to the back flushing process. In reality the rate was breached only 0.075% of the monitoring year, so it is considered a negligible non-compliance, with no more than minor environmental effects. NPDC have reviewed their procedures and

found that all the required information and steps were in place, however noted that it can be difficult to be applied when the task is undertaken by one person. NPDC will look to ensure this does not occur going forward.

There were also three instances where the flushing flow occurred for more than the consented 3 hours per day. These occurrences were in relation to a leak in the main pipeline and issues with the main take flow meter, requiring water to be taken from the contingency site. NPDC notified Council of these instances, with Council assessing the data, and deeming it to be have no more than minor effect, as the flows at the time were high.

There was no abstraction from the Waiongana Stream in relation to the Waitara industrial supply (consent 0126-5) during the 2022-2023 monitoring period (used for contingency only).

2.4.2 Stream flow data

2.4.2.1 Okato Water Supply

Consent 0026-4, to take water from the Mangatete Stream for public water supply purposes, includes the following two conditions:

Condition 10

When the mean daily flow in the Mangatete Stream at the Saunders Road bridge is less than 180 L/s for a period of seven or more consecutive days, the consent holder shall enforce 'level 1' water restrictions. These restrictions may only be lifted when the mean daily flow is greater than 180 L/s for a period of seven or more consecutive days. 'Level 1' restrictions include:

- a. a total ban on using sprinklers, irrigation systems and unattended hoses; and
- b. partial restriction on using hand held hoses (using the odds and evens street address system).

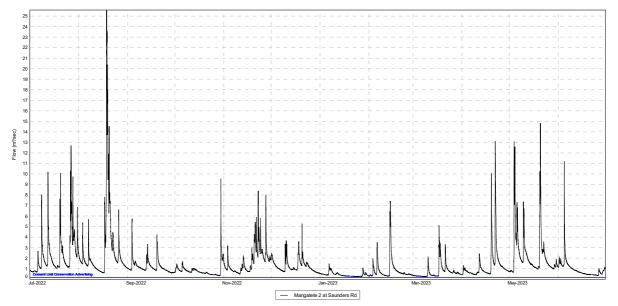
Condition 11

When the mean daily flow in the Mangatete Stream at the Saunders Road bridge is less than 120 L/s for a period of seven or more consecutive days, the consent holder shall enforce 'level 2' water restrictions. These restrictions may only be lifted when the mean daily flow is greater than 120 L/s for a period of seven or more days. 'Level 2' restrictions include a total ban on using sprinklers, irrigation systems and hand held hoses.

NPDC monitor the stage of the Mangatete Stream at the Saunders Road Bridge and from this the stream flow is calculated from a rating that the Council provided. The Council conducts a minimum of three gaugings per year to maintain the rating curve.

During the 2022-2023 monitoring period rainfall was higher than normal, which meant river flows were also higher, with the Mangatete stream minimum flow for 2022-2023 being 215 L/sec. Therefore there was no requirement for NPDC to put water restrictions in place.

However, as of the summer of 2016, NPDC has chosen to automatically implement water restrictions during the summer months (1 January to 31 March) to ensure maximum water conservation during the dry periods to ensure compliance with these conditions.



Note: restrictions are required to be implemented when flow has been below the relevant level for seven consecutive days

Figure 3 Flow in the Mangatete Stream at Saunders Road during 2022-2023

2.4.2.2 Inglewood Water Supply

Consent 3934-3, to take water from the Ngatoro Stream for farm supply purposes and as a contingency supply, includes the following condition:

Condition 9

When the flow in the Ngatoro Stream at the 'Bushline' gauging site is less than 134 litres per second the taking of water shall be restricted to the minimum amount required to maintain the health or people and animals (i.e. garden watering and other non-essential uses are prohibited).

There is no water level and/or flow monitoring at the 'Bushline', however the Council monitors water level and flow of the Ngatoro Stream at SH3. By using a correlation between these two sites, a calculated flow can be estimated for the 'Bushline. Based on this correlation, as shown in Figure 4 the flow did not fall below the 134 L/s limit, so no restrictions were required to be put in place.

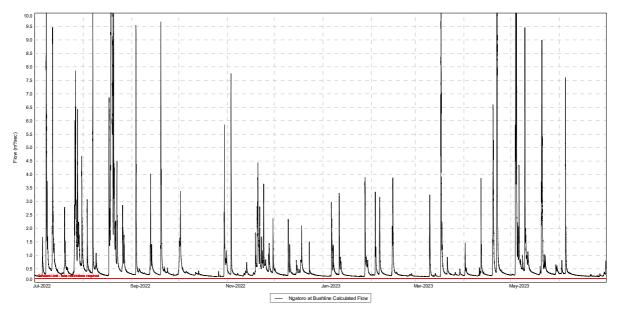


Figure 4 Calculated flow for Ngatoro Stream at Bushline during 2022-2023

2.5 Fish surveys

During the period under review spotlighting fish surveys were undertaken in the Waiongana Stream (in relation to the Waitara water supply) and the Ngatoro Stream (in relation to the Inglewood water supply).

2.5.1 Waiongana Stream (Waitara water supply)

A spotlighting survey was performed on 2 March 2023 upstream and downstream of the Waiongana Stream weir (Photo 1) to assess the effectiveness of the fish pass. There has been six previous surveys conducted in relation to the water supply using two survey methods – night spotting and electric fishing.

At both upstream and downstream sites, there was low diversity of fish (numbers of species). Fish diversity and abundance was higher downstream of the weir, compared to that recorded upstream. A high number of redfin bully, longfin eel and īnanga were recorded below the weir, while only redfin bully and longfin eel were recorded above the weir. The species diversity recorded for both sites was similar to that recorded in the previous survey in 2020, with the major difference being the presence of redfin bully upstream and downstream in the current survey.

The fish recorded were similar both upstream and downstream of the weir. Key differences were the presence of īnanga below the weir, but not above the weir. This may be an indication of a restriction of fish passage on some species from reaching the upper sections of the stream. However, redfin bully were recorded both upstream and downstream of the weir, this species is a key indicator for determining the success of the fish pass. The abundance of redfin bully were significantly greater below the weir (62 individuals) as opposed to above the weir (7 individuals). Although this species may be able to traverse the fish passage, the redfin bully may not be able to traverse the passage in high numbers or during all flow conditions. Abundance of longfin eel recorded in the current and previous surveys remain very similar, indicating fish passage for eels may not be an issue.

This survey indicated that the fish pass on the weir appears to operate effectively to an extent, and therefore compliance with special condition 6 of resource consent 4816 has been achieved. More information is needed for species such as torrentfish and īnanga although it is still expected that some upstream passage would be possible under flooding conditions for these species. Presented below are a number of recommendations for changes to survey methodologies as well as improvements to the weir that could be made to ensure that the provision for fish passage is being met as fully as possible. Council will look to see the consent holder address the recommendations for improvements, particularly considering the structure is nearing re-consenting. It is recommended that the updated fish monitoring be undertaken at the current level of once every three years or more regularly if any major changes to the structure are made.



Photo 1 Waitara water supply weir and fish pass

2.5.1.1 Compliance Monitoring Recommendations

- Establish new sites to aid in the effective detection of inanga and torrentfish;
- Undertake surveys during late spring and summer so as to increase the chances of the detection of īnanga;
- Consider the use of eDNA monitoring when the method has become standardised and accepted as an appropriate tool; and,
- Undertake low flow and high flow inspections to establish the potential flow conditions at the weir that could positively or negatively affect fish passage.

2.5.1.2 Fish Passage Improvement Recommendations

It is considered that the following, but not limited to, maintenance or improvement works could be undertaken to better increase the likelihood of effective fish passage:

- Maintain and replace any rocks missing within the fish pass and add extra rock where there are clear velocity barriers or gaps in rest areas;
- Ensure the ramp is the main attractant flow and undertake rock works to deter fish from accessing or gathering at other parts of the structure where passage is less feasible;
- Undertake rock works to prevent a scour pool from forming at the base of the weir. Scour pools are often high predation zones where larger fish sit and predate on fish that have failed to navigate fish passes in their initial attempts, and;
- Consider the removal of the structure: The structure is unused at this time, with the upcoming reconsenting likely to decide if the structure remains or not, and when it may be removed. It is recommended that if the structure is found to have no apparent functional need for the consent holder, then removal in the short term should be considered, or the structure be remediated to ensure there is zero potential for adverse effects arising from the structure, including any prevention or delay of fish passage.

2.5.2 Ngatoro Stream (Inglewood water supply)

A spotlighting survey was performed on 1 March 2023 upstream and downstream of the Ngatoro Stream weir (Photo 2) to assess the effectiveness of the fish pass. Since 2001, when the fish pass was installed, there have been seven surveys conducted in relation to the water supply using two survey methods – night spotting and electric fishing.




Photo 2 Ngatoro Stream weir and fish pass

Three species were recorded in the current survey: longfin eel (*Anguilla dieffenbachii*), koura (*Paranephrops planifrons*), and shortjaw kōkopu (Galaxias postvectis). Of note was the absence of kōaro (Galaxias brevipinnis) at both sites for the third consecutive survey, where they have been historically present, this may be due to a change in sampling method from electric fishing to spotlighting. For the future, it is recommended that a spotlighting survey will be completed in conjunction with electric fishing. Of particular concern is the reduction in shortjaw kōkopu upstream from the weir, indicating it likely impedes their upstream passage.

Similar species diversity was recorded at the upstream and downstream sites in the current survey. However, some differences were observed in the abundances of different taxa and the total abundance. This is the third consecutive survey to record no koaro at either site, where they have historically been present. The absence of koaro (*Galaxias brevipinnis*) is unlikely due to impediments to fish passage downstream of the weir, as they are notably good climbers. This absence may be indicative of a reduction in recruitment of this species to the stream. However, this absence may also be due to a change a sampling methods. The diversity of fish species in the Ngatoro Stream at the weir will be significantly influenced by the fact that the weir is just over 48 km inland and at an altitude of 440 m. However, there are no known significant barriers downstream from this weir. Since the installation of the fish pass in 2001, diversity upstream increased with galaxids being recorded for the first time in 2003. However, given there is a reduction in the number of

shortjaw kōkopu at the site above the weir compared to downstream, there is evidence to believe that the weir is continuing to impede their passage past this barrier.

The results from the current survey suggest that the NPDC-owned weir is likely creating an obstacle to fish passage. From the results in the current survey it is recommended that additional assessments of the physical properties of the weir be undertaken, to best inform where improvements or maintenance may be needed, in order to reduce the risk that the weir poses to the nationally vulnerable shortjaw kōkopu.

Copies of the fish survey reports are available from the Council upon request.

2.6 Incidents, investigations, and interventions

The monitoring programme for the year was based on what was considered to be an appropriate level of monitoring, review of data, and liaison with NPDC. During the year matters may arise which require additional activity by the Council, for example provision of advice and information, or investigation of potential or actual causes of non-compliance or failure to maintain good practices. A pro-active approach, that in the first instance avoids issues occurring, is favoured.

For all significant compliance issues, as well as complaints from the public, the Council maintains a database record. The record includes events where the individual/organisation concerned has itself notified the Council. Details of any investigation and corrective action taken are recorded for non-compliant events.

Complaints may be alleged to be associated with a particular site. If there is potentially an issue of legal liability, the Council must be able to prove by investigation that the identified individual/organisation is indeed the source of the incident (or that the allegation cannot be proven).

Table 3 below sets out details of any incidents recorded, additional investigations, or interventions required by the Council in relation to NPDC's activities during the 2022-2023 period. This table presents details of all events that required further investigation or intervention regardless of whether these were found to be compliant or not.

Date	Details	Compliant (Y/N)	Enforcement Action Taken?	Outcome
14/09/2022	Fish screens not installed as required by consent	Ν	Abatement notice	NPDC revised their consent application and provided dates of June 2024 for the installation of the two intakes in the lake, and June 2026 for the 'river' intake. This abatement notice will stay in place until the consent is re-granted, which will specify the installation dates.

Table 6 Incidents, investigations, and interventions summary table

3 Discussion

3.1 Discussion of site performance

During the monitoring period the NPDC water treatment plants were well run and organised. Abstraction data was provided to Council in a timely manner and the abstraction volumes and rates were largely in compliance with consent conditions.

Self-monitoring of the Inglewood WTP backwash found the results to be in compliance with consent limits. Suspended solid levels have occasionally exceeded in past monitoring years and measures implemented by NPDC in the 2021-2022 year to prevent this from continuing to occur, appear to be successful.

Stream flows were higher than normal for the 2022-2023 monitoring year, therefore there was no requirement for water restrictions. However NPDC automatically enforce water restrictions from 1 January to 31 March, to ensure maximum water conservation during the drier period.

Ongoing liaison with NPDC regarding the fish screens on the three water intakes for Lake Mangamahoe resulted in enforcement action being taken in September 2022, this resulted in NPDC re-submitting their consent application and submitting new installation dates for the three water intakes. The abatement notice will be superseded once the consent is granted.

3.2 Environmental effects of exercise of consents

Overall there were no significant adverse impacts on the environment occurring from the exercise of resource consents held by NPDC in relation to their WTPs and water supply schemes. This was supported by inspections of abstraction and discharge points, and supply weirs.

Fish surveys undertaken in the Waiongana Stream (in relation to the Waitara water supply) indicated that the presence of the weir was unlikely to be having any significant adverse effects on fish passage, however some remedial work for the fish pass has been recommended. The fish survey undertaken in the Ngatoro Stream (in relation to the Inglewood Water Supply) indicated that the weir is likely creating an obstacle to fish passage. This consent is currently under renewal and recommendations from the consultants have covered these concerns, with remedial action required for the weir and fish pass.

3.3 Evaluation of performance

A tabular summary of the consent holder's compliance record for the year under review is set out in Tables 7-24.

Stream in the Waiwhakaiho catchment				
	Condition requirement	Means of monitoring during period under review	Compliance achieved?	
1.	Adoption of best practicable option	Inspection and liaison with consent holder	Yes	
2.	Exercise of consent in accordance with application	Inspection and liaison with consent holder	Yes	
3.	Limits on pH, suspend solids and free chlorine in the discharge	No sampling undertaken, as all water recycled through plant	Yes	
4.	Discharge not to cause certain effects in the receiving waters	Inspection – no discharge	Yes	

Table 7 Summary of performance for Consent 0672-3

Purpose: To discharge wastewater from a water treatment plant into an unnamed tributary of the Mangorei Stream in the Waiwhakaiho catchment

Stream in the Waiwhakaiho catchment				
	Condition requirement	Means of monitoring during period under review	Compliance achieved?	
5.	Lapse provision	N/A	N/A	
6.	Optional review provision	No further provision for review prior to expiry	N/A	
Overall assessment of consent compliance and environmental performance in respect of this consent			High	
Ov	Overall assessment of administrative performance in respect of this consent			

N/A = not applicable

Table 8 Summary of performance for Consent 0673-3

Purpose: To discharge stormwater from a water treatment plant into an unnamed tributary of the Mangorei Stream in the Waiwhakaiho catchment

	Condition requirement	Means of monitoring during period under review	Compliance
	· · · · · · · · · · · · ·		achieved?
1.	Adoption of best practicable option	Inspection and liaison with consent holder	Yes
2.	Exercise of consent in accordance with application	Inspection and liaison with consent holder	Yes
3.	Stormwater catchment area not to exceed 2 ha	Inspection and review of Management Plan	Yes
4.	Requirement for a Stormwater Management Plan	WTP Emergency Management Plan – updated March 2022	Yes
5.	Requirement for a Contingency Plan	WTP Emergency Management Plan – updated March 2022	Yes
6.	Hazardous substance storage areas to be bunded with drainage to sumps	Inspection	Yes
7.	Limits on pH, suspended solids and free chlorine in the discharge	Sampling and inspection	Yes
8.	Discharge not to cause certain effects in the receiving waters	Inspection	Yes
9.	Lapse provision	Not applicable	N/A
10.	Optional review provision	No further provision for review prior to expiry	N/A
Overall assessment of consent compliance and environmental performance in respect of this consent			High
Overall assessment of administrative performance in respect of this consent			

N/A = not applicable

Purpose: To discharge wastewater from a water treatment plant into an unnamed tributary of the Mangorei

Table 9 Summary of performance for Consent 2055-3

	Condition requirement	Means of monitoring during period under review	Compliance achieved?
1.	Exercise of consent in accordance with application	Inspection and liaison with consent holder	Yes
2.	Adoption of best practicable option	Inspection and liaison with consent holder	Yes
3.	Screening of intake structures to be completed by June 2020	Inspection	No
4.	Install and maintain water meter and datalogger. Records sent to Council	Inspection and data review	Yes
5.	Optional review provision	Expired – S. 124 Protected	N/A
Overall assessment of consent compliance and environmental performance in respect of this consent Overall assessment of administrative performance in respect of this consent			

N/A = not applicable

Table 10 Summary of performance for Consent 6643-1

Purpose: To erect, place and maintain a weir in the Mangorei Stream				
	Condition requirement	Means of monitoring during period under review	Compliance achieved?	
1.	Adoption of best practicable option	Liaison with consent holder	Yes	
2.	Exercise of consent in accordance with application	Liaison with consent holder	Yes	
3.	Review provision	Review not required	N/A	
4.	Annual inspection by consent holder and report to Council	Annual inspection was undertaken with Council staff, report not required	Yes	
5.	Notification of Council prior to maintenance works	No maintenance in monitoring year	N/A	
6.	Adoption of best practicable option	No maintenance in monitoring year	N/A	
7.	No maintenance to occur between 1 May to 31 October	No maintenance in monitoring year	N/A	
8.	Lapse provision	N/A	N/A	
9.	Optional review provision	Expired – S. 124 Protected	N/A	
Overall assessment of consent compliance and environmental performance in respect of this consent			High	
Overall assessment of administrative performance in respect of this consent				

N/A = not applicable

3.3.1 Inglewood WTP

Table 11 Summary of performance for Consent 3934-3

Purpose: To take water as a contingency supply and for farm supply purposes from an intake in the Ngatoro Stream

	Condition requirement	Means of monitoring during period under review	Compliance achieved?
1.	Limit on abstraction from Ngatoro Stream (for contingency take, gallery backwash and Dudley Road User Group)	Data review	99.9%
2.	Limit on the combined abstraction from Ngatoro Stream (including main abstraction from consent 4510)	Data review	99.9%
3.	Notification of use of contingency take	Liaison with consent holder	Yes
4.	Install and maintain water meter and datalogger	Inspection	Yes
5.	Certification of water meter installation	Verified as per Regulations	Yes
6.	Notification of equipment failure	Liaison with consent holder	N/A
7.	Access to water measuring device	Inspection	Yes
8.	Recording and transmission of data	Data received	Yes
9.	Restriction on abstraction during low flow	Restrictions imposed during periods of low flow	N/A
10.	Adoption of best practicable option	Inspection	Yes
11.	Optional review provision	Expired – S. 124 Protected	N/A
	erall assessment of consent compliance sent	and environmental performance in respect of this	High
Ove	rall assessment of administrative perfo	rmance in respect of this consent	High

N/A = not applicable

Table 12 Summary of performance for Consent 4509-2

Purpose: To maintain a water supply intake infiltration gallery in and adjacent to the Ngatoro Stream and to maintain a pipeline from the gallery to the water treatment station for Inglewood urban water supply purposes

	Condition requirement	Means of monitoring during period under review	Compliance achieved?
1.	Any works to be undertaken between 1 November and 30 April only	Liaison with consent holder – works undertaken in early November	Yes
2.	Notification to Council 48 hrs prior to maintenance works	Liaison with consent holder – works notification received 27 October 2022	Yes
3.	Minimise areas of disturbance	Liaison with consent holder	Yes
4.	Undertake works in accordance with guidelines	Liaison with consent holder	Yes

Purpose: To maintain a water supply intake infiltration gallery in and adjacent to the Ngatoro Stream and to	
maintain a pipeline from the gallery to the water treatment station for Inglewood urban water supply purposes	

	Condition requirement	Means of monitoring during period under review	Compliance achieved?
5.	Structure to be removed and area reinstated when no longer required	Not applicable - structure in use	N/A
6.	Structure not to obstruct fish passage	Inspection	Yes
7.	Lapse condition	Not applicable	N/A
8.	Optional review provision	No further option for review prior to expiry	N/A
Overall assessment of consent compliance and environmental performance in respect of this consent			High
Ove	erall assessment of administrative perfo	rmance in respect of this consent	High

N/A = not applicable

Table 13Summary of performance for Consent 4510-2

Purpose: To take and use water from the Ngatoro Stream for Inglewood urban water supply purposes			
	Condition requirement	Means of monitoring during period under review	Compliance achieved?
1.	Abstraction not to exceed 4,850 m ³ /day or 56 L/s	Data review	Yes
2.	Install and maintain water meter and datalogger	Inspection	Yes
3.	Emergency take and notification	Liaison with consent holder	Yes
4.	Provision of data to Council	Data received	Yes
5.	Efficient and conservative use of water	Liaison with consent holder	Yes
6.	Screening of intake structure to avoid entrapment of fish	Inspection	Yes
7.	Lapse condition	Not applicable	N/A
8.	Optional review provision	Expired – S. 124 Protected	N/A
Overall assessment of consent compliance and environmental performance in respect of this consent			High
Overall assessment of administrative performance in respect of this consent			High

N/A = not applicable

Table 14 Summary of performance for Consent 5188-1

Purpose: To license and maintain an existing weir structure in the Ngatoro Stream		
Condition requirement	Means of monitoring during period under review	Compliance achieved?
 Structure not to obstruct fish passage 	Inspection, triennial fish survey	Partial – suspected restrictions to fish passage

Purpose: To license and maintain an existing weir structure in the Ngatoro Stream			
Condition requirement	Means of monitoring during period under review	Compliance achieved?	
2. Optional review provision	Expired – S. 124 Protected	N/A	
Overall assessment of consent compliance and environmental performance in respect of this consent			
Overall assessment of administrative performance in respect of this consent		High	

N/A = not applicable

Table 15 Summary of performance for Consent 5869-2

	Purpose: To discharge clarifier bleed and filter backwash supernatant overflow from the Inglewood WTP into the Ngatoro Stream			
	Condition requirement	Means of monitoring during period under review	Compliance achieved?	
1.	Limit on discharge rate and duration	Data review	Yes	
2.	Adoption of best practicable option	Inspection	Yes	
3.	Prepare and adhere to management plan	Inspection and review of Management Plan – updated March 2022	Yes	
4.	Discharge not to cause certain effects in the receiving waters	Inspection	Yes	
5.	Limits on pH, suspended solids and free chlorine in the discharge	Consent holder self-monitoring	Yes.	
6.	Notification of changes at site	Inspection and liaison with consent holder	Yes	
7.	Optional review provision	Expired – S. 124 Protected	N/A	
	Overall assessment of consent compliance and environmental performance in respect of this consent			
Overall assessment of administrative performance in respect of this consent			High	

N/A = not applicable

3.3.2 Oakura WTP

Table 16 Summary of performance for Consent 1277-3

Purpose: To discharge filter backwash from the Oakura WTP onto and into land in the vicinity of the Wairau Stream (contingency)

	Condition requirement	Means of monitoring during period under review	Compliance achieved?
1.	Adoption of best practicable option	Not assessed this period - consent not exercised	N/A
2.	Exercise of consent in accordance with application	Not assessed this period - consent not exercised	N/A
3.	Limits on pH, suspended solids and free chlorine in the discharge	Not assessed this period - consent not exercised	N/A
4.	Discharge not to cause certain effects in the receiving waters	Not assessed this period - consent not exercised	N/A

Purpose: To discharge filter backwash from the Oakura WTP onto and into land in the vicinity of the Wairau Stream (contingency)

Condition requirement	Means of monitoring during period under review	Compliance achieved?
5. Optional review provision	No further provision for review prior to expiry	N/A
Overall assessment of consent compliance and environmental performance in respect of this consent		
Overall assessment of administrative perfo	rmance in respect of this consent	N/A

N/A = not applicable

Table 17 Summary of performance for Consent 1278-4

Pur	pose: To take and use water from the	Wairau Stream for Oakura water supply purposes	1
	Condition requirement	Means of monitoring during period under review	Compliance achieved?
1.	Abstraction as contingency measure only	No abstraction in monitoring year	N/A
2.	Volume not to exceed 1,300 m ³ or 15 L/s	No abstraction in monitoring year	N/A
3.	Install and maintain water meter and datalogger and records sent to Council	No abstraction in monitoring year	N/A
4.	Meter installed, maintained and certified	No abstraction in monitoring year	N/A
5.	Council to be notified if measuring and recording equipment breaks down	Liaison with consent holder	N/A
6.	Water meter and data logger to be accessible to Council staff	No abstraction in monitoring year	N/A
7.	Water records in suitable format	No abstraction in monitoring year	N/A
8.	Payment of \$1,300 required when consent exercised	No abstraction in monitoring year	N/A
9.	Adoption of best practicable option	No abstraction in monitoring year	N/A
10.	Leak detection report	No abstraction in monitoring year	N/A
11.	Optional review provision	Next option for review in June 2025	N/A
Overall assessment of consent compliance and environmental performance in respect of this consent			N/A
Ove	erall assessment of administrative perfo	ormance in respect of this consent	N/A

N/A = not applicable

Table 18 Summary of performance for Consent 5713-2

Pu	rpose: To use a weir to dam the Waira	u Stream for Oakura water supply purposes	
	Condition requirement	Means of monitoring during period under review	Compliance achieved?
1.	Maintenance of weir and fish pass in accordance with application	Inspection	Yes
2.	Screening of intake structure to avoid entrapment of fish	Inspection	Yes
3.	Structure not to obstruct fish passage	Inspection	Yes
4.	Optional review provision	Next option for review in June 2025	N/A
Overall assessment of consent compliance and environmental performance in respect of this consent			High
Overall assessment of administrative performance in respect of this consent			High

N/A = not applicable

Table 19 Summary of performance for Consent 6114-1

Purpose: To take and use groundwater from two bores for Oakura water supply purposes			
	Condition requirement	Means of monitoring during period under review	Compliance achieved?
1.	Exercise of consent in accordance with application	Inspection and liaison with consent holder	Yes
2.	Adoption of best practicable option	Inspection and liaison with consent holder	Yes
3.	Limits on volume and rate of abstraction	Data review	Yes
4.	Abstraction not to have adverse effects on other known groundwater and surface water takes	Liaison with consent holder	Yes
5.	Recording of abstraction rates and levels and make records available	Data received	Yes
6.	Optional review provision	Expired – S. 124 Protected	N/A
Overall assessment of consent compliance and environmental performance in respect of this consent			High
Overall assessment of administrative performance in respect of this consent			High

N/A = not applicable

3.3.3 Okato WTP

 Table 20
 Summary of performance for Consent 0026-4

	Condition requirement	Means of monitoring during period under review	Compliance achieved?
1.	Rate of take not to exceed 13.8 L/s, or a volume of 1,000 m ³ /day	Data review	Yes
2.	Rate of take may increase to 1,200 m ³ /24 hours due to emergency	Data review – no requirement to increase take	Yes
3.	Notification of excess water take, including provision of a report with explanation	Data review – no excess used in 2022-2023	Yes
4.	Installation and maintenance of water measuring equipment	Inspection	Yes
5.	Certification of water meter installation	Verified as per Regulations	Yes
6.	Notification of equipment failure	Liaison with consent holder	Yes
7.	Water level recorded	Data review	Yes
8.	Water records in suitable format	Data provided	Yes
9.	Water level and abstraction data to be supplied to Council within two hours of being recorded	Data provided	Yes
10.	Implementation of level 1 water restrictions for flows less than 180 L/s over seven days	Restrictions put in place by consent holder	Yes
11.	Implementation of level 2 water restrictions when flow is less than 120 L/s over seven days	Not required, minimum flow 215 L/s	N/A
12.	Report to be provided detailing level one and two water restrictions	Received January 2021, next due December 2023	Yes
13.	Adoption of best practicable option	Inspection and liaison with consent holder	Yes
14.	Screening of intake structure to avoid entrapment of fish	Inspection	Yes
15.	Financial contribution of two annual payments of \$10,000 to be used for environmental enhancement	First payment received July 2021	Yes
16.	Optional review provision	Next option for review in June 2025	N/A
	erall assessment of consent compliance isent	and environmental performance in respect of this	High
	erall assessment of administrative perfo	ormance in respect of this consent	High

N/A = not applicable

	Condition requirement	Means of monitoring during period under review	Compliance achieved?
1.	Exercise of consent in accordance with application	Inspection and liaison with consent holder	Yes
2.	Repair any scour or erosion caused by weir	Inspection	Yes
3.	Structure not to obstruct fish passage	Inspection	Yes
1.	Maintenance works not to obstruct fish passage	Inspection and liaison with consent holder – work completed	N/A
5.	Maintenance works to be completed by May 2020	Liaison with consent holder – work completed	N/A
5.	Notification of works	Liaison with consent holder - no works undertaken during monitoring period	N/A
	Minimise areas of disturbance	Liaison with consent holder - no works undertaken during monitoring period	N/A
8.	Minimise effects to receiving waters	Liaison with consent holder - no works undertaken during monitoring period	N/A
).	Optional review provision	Next option for review in June 2024	N/A
Overall assessment of consent compliance and environmental performance in respect of this consent		High	
-	erall assessment of administrative perfo	ormance in respect of this consent	N/A

Table 21 Summary of performance for Consent 4805-3.0

N/A = not applicable

3.3.4 Waitara industrial supply

This is a contingency supply and was not utilised in the monitoring period under review.

Table 22 Summary of performance for Consent 0126-5

Purpose: To take and use water from the Waiongana Stream to supply water for industry in Waitara			
	Condition requirement	Means of monitoring during period under review	Compliance achieved?
1.	Rate of take to not exceed 58 L/s	Consent not exercised	N/A
2.	Notification prior to exercise of consent	Consent not exercised	N/A
3.	Installation of data logger and water meter	To be installed prior to exercise of consent	N/A
4.	Certification of water meter installation	To be verified prior to exercise of consent	N/A
5.	Notification of equipment failure	Consent not exercised	N/A

Purpose: To take and use water from the Waiongana Stream to supply water for industry in Waitara			
	Condition requirement	Means of monitoring during period under review	Compliance achieved?
6.	Water meter and data logger to be accessible to Council staff	To be installed prior to exercise of consent	N/A
7.	Records in suitable format and provision of data	Consent not exercised	N/A
8.	Restrictions on abstraction due to low flow	Consent not exercised	N/A
9.	Cessation of abstraction if river flow <402 L/s	Consent not exercised	N/A
10.	Adoption of best practicable option	Inspection	N/A
11.	Screening of intake structure to avoid entrapment of fish	Consent not exercised	N/A
12.	Financial contribution if consent exercised	None required as consent not exercised	N/A
13.	Report required if consent exercised	Due 30 April 2024, if consent exercised	N/A
14.	Lapse provision	Lapse in 2031	N/A
15.	Optional review provision	Next option for review in June 2024	N/A
	erall assessment of consent compliance isent	and environmental performance in respect of this	N/A
Overall assessment of administrative performance in respect of this consent N/A			N/A

N/A = not applicable

Table 23 Summary of performance for Consent 4816-2

Purpose: To use and maintain an existing weir, fish pass and associated intake structures on the Waiongana Stream for Waitara Industrial water supply purposes

	Condition requirement	Means of monitoring during period under review	Compliance achieved?
1.	Notification of Council prior to maintenance works	No maintenance in monitoring year	N/A
2.	Adoption of best practicable option	Inspection	Yes
3.	Minimising of area and volume of river disturbance during maintenance and reinstatement of disturbed areas	No maintenance in monitoring year	N/A
4.	Maintenance work not to be conducted between 1 May and 31 October unless waived in writing	No maintenance in monitoring year	N/A
5.	Maintenance of structures to ensure compliance with consent conditions	Inspection	Yes
6.	Structure not to restrict fish passage	Inspection and triennial fish survey	Yes

Stream for Waitara Industrial water supply purposes			
	Condition requirement	Means of monitoring during period under review	Compliance achieved?
7.	Structure to be removed when no longer required and area to be reinstated	Retained for contingency supply- abstraction consent still in place	N/A
8.	Optional review provision	Expired – S. 124 Protected	N/A
Overall assessment of consent compliance and environmental performance in respect of this consent			High
Ov	Overall assessment of administrative performance in respect of this consent High		

Purpose: To use and maintain an existing weir, fish pass and associated intake structures on the Waiongana Stream for Waitara Industrial water supply purposes

N/A = not applicable

3.3.5 Urenui dam

Table 24 Summary of performance for Consent 5989-1

Purpose: To modify and maintain an existing earth retention structure (dam) on the Kakapo Stream			
	Condition requirement	Means of monitoring during period under review	Compliance achieved?
1.	Notification of Council prior to maintenance works	Liaison with consent holder	N/A
2.	Structure not to obstruct fish passage	Not monitored during period under review	N/A
3.	Adoption of best practicable option	No maintenance in monitoring year	N/A
4.	Area and volume of river bed disturbance minimised	No maintenance in monitoring year	N/A
5.	Maintenance of structure to ensure compliance with consent conditions	No maintenance in monitoring year	N/A
6.	Removal of structure when no longer required	Not applicable - weir held as contingency	N/A
7.	Optional review provision	Expired – S. 124 Protected	N/A
Overall assessment of consent compliance and environmental performance in respect of this Consent N/A			N/A
Overall assessment of administrative performance in respect of this consent		N/A	

N/A = not applicable

During the year, NPDC demonstrated a good level of environmental and high level of administrative performance with the resource consents as defined in Appendix II.

3.4 Recommendations from the 2021-2022 Annual Report

In the 2021-2022 Annual Report, it was recommended:

- 1. THAT in the first instance, monitoring of consented activities associated with New Plymouth District Council's WTPs and water supply schemes in the 2022-2023 year continue at the same level as in 2021-2022.
- 2. THAT eDNA analysis may be undertaken during future fish surveys.
- 3. THAT should there be issues with environmental or administrative performance in 2022-2023, monitoring may be adjusted to reflect any additional investigation or intervention as found necessary.

3.5 Alterations to monitoring programmes for 2023-2024

In designing and implementing the monitoring programmes for air/water discharges in the region, the Council has taken into account:

- the extent of information already made available through monitoring or other means to date;
- its relevance under the RMA;
- the Council's obligations to monitor consented activities and their effects under the RMA;
- the record of administrative and environmental performances of the consent holder; and
- reporting to the regional community.

The Council also takes into account the scope of assessments required at the time of renewal of permits, and the need to maintain a sound understanding of industrial processes within Taranaki exercising resource consents.

No planned changes have been made to the 2023-2024 monitoring programme. In addition to the current fish survey monitoring schedule, it is recommended that eDNA analysis be undertaken where available during any future fish surveys to determine the presence or absence of species.

It should be noted that the proposed programme represents a reasonable and risk-based level of monitoring for the site(s) in question. The Council reserves the right to subsequently adjust the programme from that initially prepared, should the need arise if potential or actual non-compliance is determined at any time during 2023-2024.

4 Recommendations

- 1. THAT in the first instance, monitoring of consented activities associated with New Plymouth District Council's WTPs and water supply schemes in the 2023-2024 year continue at the same level as in 2022-2023.
- 2. THAT eDNA analysis may be undertaken during future fish surveys.
- 3. THAT should there be issues with environmental or administrative performance in 2023-2024, monitoring may be adjusted to reflect any additional investigation or intervention as found necessary.

Glossary of common terms and abbreviations

The following abbreviations and terms may be used within this report:

The following abbrevia	ations and terms may be used within this report.
Bund	A wall around a tank to contain its contents in the case of a leak.
Conductivity	Conductivity, an indication of the level of dissolved salts in a sample, usually measured at 25°C and expressed in μ S/cm.
Cumec	A volumetric measure of flow- 1 cubic metre per second (1 m ³ s- ¹).
DO	Dissolved oxygen.
eDNA	A method for identifying the presence of local flora and fauna by analysing DNA fragments in a water sample.
Elver	A young eel, especially one that is migrating up a stream from the ocean.
FNU	Formazin nephelometric units, a measure of the turbidity of water.
Fresh	Elevated flow in a stream, such as after heavy rainfall.
g/m³	Grams per cubic metre, and equivalent to milligrams per litre (mg/L). In water, this is also equivalent to parts per million (ppm), but the same does not apply to gaseous mixtures.
Incident	An event that is alleged or is found to have occurred that may have actual or potential environmental consequences or may involve non-compliance with a consent or rule in a regional plan. Registration of an incident by the Council does not automatically mean such an outcome had actually occurred.
Intervention	Action/s taken by Council to instruct or direct actions be taken to avoid or reduce the likelihood of an incident occurring.
Investigation	Action taken by Council to establish what were the circumstances/events surrounding an incident including any allegations of an incident.
Incident register	The incident register contains a list of events recorded by the Council on the basis that they may have the potential or actual environmental consequences that may represent a breach of a consent or provision in a Regional Plan.
L/s	Litres per second.
Mixing zone	The zone below a discharge point where the discharge is not fully mixed with the receiving environment. For a stream, conventionally taken as a length equivalent to 7 times the width of the stream at the discharge point.
NES	National Environmental Standard.
μS/cm	Microsiemens per centimetre.
рН	A numerical system for measuring acidity in solutions, with 7 as neutral. Numbers lower than 7 are increasingly acidic and higher than 7 are increasingly alkaline. The scale is logarithmic i.e. a change of 1 represents a ten-fold change in strength. For example, a pH of 4 is ten times more acidic than a pH of 5.
Physicochemical	Measurement of both physical properties (e.g. temperature, clarity, density) and chemical determinants (e.g. metals and nutrients) to characterise the state of an environment.
Resource consent	Refer Section 87 of the RMA. Resource consents include land use consents (refer Sections 9 and 13 of the RMA), coastal permits (Sections 12, 14 and 15), water permits (Section 14) and discharge permits (Section 15).
RMA	Resource Management Act 1991 and including all subsequent amendments.

SS Suspended solids.

Temp Temperature, measured in °C (degrees Celsius).

Turb Turbidity, expressed in NTU or FNU.

For further information on analytical methods, contact an Environmental Assurance Manager.

- Ministry for the Environment. 2018. Best Practice Guidelines for Compliance, Monitoring and Enforcement under the Resource Management Act 1991. Wellington: Ministry for the Environment.
- Taranaki Regional Council (2023): Fish Survey in the Waiongana Stream in relation to NPDC's water take structure for the Waitara water supply, March 2023. Internal Memorandum FB004.
- Taranaki Regional Council (2023): Fish Survey in the Ngatoro Stream in relation to NPDC's water take structure for the Inglewood water supply, March 2023. Internal Memorandum AN011.
- Taranaki Regional Council (2022): New Plymouth District Council Water Supplies Monitoring Programme Annual Report 2021-2022 Technical Report 2022-33.
- Taranaki Regional Council (2021): New Plymouth District Council Water Supplies Monitoring Programme Annual Report 2020-2021 Technical Report 2021-18.
- Taranaki Regional Council (2021): New Plymouth District Council Water Supplies Monitoring Programme Annual Report 2019-2020 Technical Report 20-66.
- Taranaki Regional Council (2019): New Plymouth District Council Water Supplies Monitoring Programme Annual Report 2018-2019 Technical Report 19-33.
- Taranaki Regional Council (2018): New Plymouth District Council Water Supplies Monitoring Programme Annual Report 2017-2018 Technical Report 18-26.
- Taranaki Regional Council (2017): New Plymouth District Council Water Supplies Monitoring Programme Annual Report 2016-2017. Technical Report 17-15.
- Taranaki Regional Council (2016): New Plymouth District Council Water Supplies Monitoring Programme Annual Report 2015-2016. Technical Report 14-101.
- Taranaki Regional Council (2013): New Plymouth District Council Water Supplies Monitoring Programme Annual Report 2014-2015. Technical Report 15-61.
- Taranaki Regional Council (2014): New Plymouth District Council Water Supplies Monitoring Programme Annual Report 2013-2014. Technical Report 14-104.
- Taranaki Regional Council (2013): New Plymouth District Council Water Supplies Monitoring Programme Annual Report 2012-2013. Technical Report 13-39.
- Taranaki Regional Council (2012): New Plymouth District Council Water Supplies Monitoring Programme Annual Report 2011-2012. Technical Report 12-72.
- Taranaki Regional Council (2012): New Plymouth District Council Water Supplies Monitoring Programme Annual Report 2010-2011. Technical Report 11-22.
- Taranaki Regional Council (2011): New Plymouth District Council Water Supplies Monitoring Programme Annual Report 2009-2010. Technical Report 10-41.
- Taranaki Regional Council (2010): New Plymouth District Council Water Supply Plants and Structures Monitoring Programme Annual Report 2008-2009.Technical Report 09-83.
- Taranaki Regional Council (2009): New Plymouth District Council Water Supply Plants and Structures Monitoring Programme Annual Report 2007-2008.Technical Report 08-76.
- Taranaki Regional Council (2007): New Plymouth District Council Water Supply Plants and Structures Monitoring Programme Annual Report 2006-2007.Technical Report 07-24.

- Taranaki Regional Council (2006): New Plymouth District Council Water Supply Plants and Structures Monitoring Programme Annual Report 2005-2006.Technical Report 06-25.
- Taranaki Regional Council (2005): New Plymouth District Council Water Supply Plants and Structures Monitoring Programme Annual Report 2004-2005. Technical Report 05-55.
- Taranaki Regional Council (2004): New Plymouth District Council Water Supply Plants and Structures Monitoring Programme Annual Report 2003-2004.Technical Report 04-18.
- Taranaki Regional Council (2003): New Plymouth District Council Water Supply Plants and Structures Monitoring Programme Annual Report 2002-2003. Technical Report 03-80.
- Taranaki Regional Council (2002): New Plymouth District Council Water Supply Plants and Structures Monitoring Programme Annual Report 2001-2002. Technical Report 02-17.
- Taranaki Regional Council (2001): New Plymouth District Council Water Supply Plants and Structures Monitoring Programme Annual Report 2000-2001. Technical Report 01-79.
- Taranaki Regional Council (2001): *Regional Freshwater Plan for Taranaki as adopted by the Taranaki Regional Council.* September 2001.
- Taranaki Regional Council (2000): New Plymouth District Council Water Supply Plants and Structures Monitoring Programme Annual Report 1999-2000. Technical Report 00-34.
- Taranaki Regional Council (1999): New Plymouth District Council Water Supply Plants and Structures Monitoring Programme Annual Report 1998-99. Technical Report 99-54.

Appendix I

Resource consents held by NPDC

(For a copy of the signed resource consent please contact the TRC Consents department)

Water abstraction permits

Section 14 of the RMA stipulates that no person may take, use, dam or divert any water, unless the activity is expressly allowed for by a resource consent or a rule in a regional plan, or it falls within some particular categories set out in Section 14. Permits authorising the abstraction of water are issued by the Council under Section 87(d) of the RMA.

Water discharge permits

Section 15(1)(a) of the RMA stipulates that no person may discharge any contaminant into water, unless the activity is expressly allowed for by a resource consent or a rule in a regional plan, or by national regulations. Permits authorising discharges to water are issued by the Council under Section 87(e) of the RMA.

Air discharge permits

Section 15(1)(c) of the RMA stipulates that no person may discharge any contaminant from any industrial or trade premises into air, unless the activity is expressly allowed for by a resource consent, a rule in a regional plan, or by national regulations. Permits authorising discharges to air are issued by the Council under Section 87(e) of the RMA.

Discharges of wastes to land

Sections 15(1)(b) and (d) of the RMA stipulate that no person may discharge any contaminant onto land if it may then enter water, or from any industrial or trade premises onto land under any circumstances, unless the activity is expressly allowed for by a resource consent, a rule in a regional plan, or by national regulations. Permits authorising the discharge of wastes to land are issued by the Council under Section 87(e) of the RMA.

Land use permits

Section 13(1)(a) of the RMA stipulates that no person may in relation to the bed of any lake or river use, erect, reconstruct, place, alter, extend, remove, or demolish any structure or part of any structure in, on, under, or over the bed, unless the activity is expressly allowed for by a resource consent, a rule in a regional plan, or by national regulations. Land use permits are issued by the Council under Section 87(a) of the RMA.

Coastal permits

Section 12(1)(b) of the RMA stipulates that no person may erect, reconstruct, place, alter, extend, remove, or demolish any structure that is fixed in, on, under, or over any foreshore or seabed, unless the activity is expressly allowed for by a resource consent, a rule in a regional plan, or by national regulations. Coastal permits are issued by the Council under Section 87(c) of the RMA.

Discharge Permit Pursuant to the Resource Management Act 1991 a resource consent is hereby granted by the Taranaki Regional Council

Name of	New Plymouth District Council
Consent Holder:	Private Bag 2025
	NEW PLYMOUTH 4342

Consent Granted 30 May 2008 Date:

- Consent Granted: To discharge wastewater from a water treatment plant into an unnamed tributary of the Mangorei Stream in the Waiwhakaiho catchment at or about (NZTM) 1696185E-5669305N
- Expiry Date: 1 June 2026
- Review Date(s): June 2014, June 2020
- Site Location: Junction Road, New Plymouth
- Legal Description: Lot 1 DP 10097 Blk X Paritutu SD
- Catchment: Waiwhakaiho
- Tributary: Mangorei

General conditions

- a) On receipt of a requirement from the Chief Executive, Taranaki Regional Council the consent holder shall, within the time specified in the requirement, supply the information required relating to the exercise of this consent.
- b) Unless it is otherwise specified in the conditions of this consent, compliance with any monitoring requirement imposed by this consent must be at the consent holder's own expense.
- c) The consent holder shall pay to the Council all required administrative charges fixed by the Council pursuant to section 36 in relation to:
 - i) the administration, monitoring and supervision of this consent; and
 - ii) charges authorised by regulations.

Special conditions

- Notwithstanding any other condition of this consent, the consent holder shall at all times adopt the best practicable option, as defined in section 2 of the Resource Management Act 1991, to prevent or minimise any adverse effects on the environment from the exercise of this consent.
- 2. The exercise of this consent shall be undertaken generally in accordance with the documentation submitted in support of application 5038. In the case of any contradiction between the documentation submitted in support of application 5038 and the conditions of this consent, the conditions of this consent shall prevail.
- 3. The following concentrations shall not be exceeded in the discharge:

Component	Concentration
pH (range)	6.0 - 9.0
suspended solids	100 gm ⁻³
free chlorine	0.2 gm ⁻³

This condition shall apply prior to the entry of the wastewater into the receiving waters of the unnamed tributary, at a designated sampling point approved by the Chief Executive, Taranaki Regional Council.

- 4. After allowing for reasonable mixing, within a mixing zone extending 15 metres downstream of the discharge point, the discharge shall not, either by itself or in combination with other discharges, give rise to any or all of the following effects in the receiving water:
 - a) the production of any conspicuous oil or grease films, scums or foams, or floatable or suspended materials;
 - b) any conspicuous change in the colour or visual clarity;
 - c) any emission of objectionable odour;
 - d) the rendering of fresh water unsuitable for consumption by farm animals;
 - e) any significant adverse effects on aquatic life.

Consent 0672-3

- 5. This consent shall lapse on the expiry of five years after the date of issue of this consent, unless the consent is given effect to before the end of that period or the Taranaki Regional Council fixes a longer period pursuant to section 125(1)(b) of the Resource Management Act 1991.
- 6. In accordance with section 128 and section 129 of the Resource Management Act 1991, the Taranaki Regional Council may serve notice of its intention to review, amend, delete or add to the conditions of this resource consent by giving notice of review during the month of June 2014 and/or June 2020, for the purpose of ensuring that the conditions are adequate to deal with any adverse effects on the environment arising from the exercise of this resource consent, which were either not foreseen at the time the application was considered or which it was not appropriate to deal with at the time.

Signed at Stratford on 30 May 2008

For and on behalf of Taranaki Regional Council

Director-Resource Management

Discharge Permit Pursuant to the Resource Management Act 1991 a resource consent is hereby granted by the Taranaki Regional Council

Name of	New Plymouth District Council
Consent Holder:	Private Bag 2025
	NEW PLYMOUTH 4342

Consent Granted 30 May 2008 Date:

- Consent Granted: To discharge stormwater from a water treatment plant into an unnamed tributary of the Mangorei Stream in the Waiwhakaiho catchment at or about (NZTM) 1696185E-5669305N
- Expiry Date: 1 June 2026
- Review Date(s): June 2014, June 2020
- Site Location: Junction Road, New Plymouth
- Legal Description: Lot 1 DP 10097 Blk X Paritutu SD
- Catchment: Waiwhakaiho
- Tributary: Mangorei

General conditions

- a) On receipt of a requirement from the Chief Executive, Taranaki Regional Council the consent holder shall, within the time specified in the requirement, supply the information required relating to the exercise of this consent.
- b) Unless it is otherwise specified in the conditions of this consent, compliance with any monitoring requirement imposed by this consent must be at the consent holder's own expense.
- c) The consent holder shall pay to the Council all required administrative charges fixed by the Council pursuant to section 36 in relation to:
 - i) the administration, monitoring and supervision of this consent; and
 - ii) charges authorised by regulations.

Special conditions

- Notwithstanding any other condition of this consent, the consent holder shall at all times adopt the best practicable option, as defined in section 2 of the Resource Management Act 1991, to prevent or minimise any adverse effects on the environment from the exercise of this consent.
- 2. The exercise of this consent shall be undertaken substantially in accordance with the documentation submitted in support of application 5001. In the case of any contradiction between the documentation submitted in support of application 5001 and the conditions of this consent, the conditions of this consent shall prevail.
- 3. The stormwater discharged shall be from a catchment area not exceeding 2 hectares.
- 4. The consent holder shall maintain a stormwater management plan. This plan shall document how the site is to be managed in order to minimise the contaminants that become entrained in the stormwater to the satisfaction of the Chief Executive, Taranaki Regional Council.
- 5. The consent holder shall maintain a contingency plan. The plan shall detail measures and procedures to be undertaken to prevent spillage or accidental discharge of contaminants not licensed by this consent, and measures to avoid, remedy or mitigate the environmental effects of such a discharge, to the satisfaction of the Chief Executive, Taranaki Regional Council.
- 6. Any above ground hazardous substances storage areas shall be bunded with drainage to sumps, or other appropriate recovery systems, and not to the stormwater catchment.

Consent 0673-3

7. The following concentrations shall not be exceeded in the discharge:

Component	Concentration
pH (range)	6.0 – 9.0
suspended solids	100 gm ⁻³
free chlorine	0.2 gm ⁻³

This condition shall apply prior to the entry of the stormwater into the receiving waters of the unnamed tributary, at a designated sampling point approved by the Chief Executive, Taranaki Regional Council.

- 8. After allowing for reasonable mixing, within a mixing zone extending 15 metres downstream of the discharge point, the discharge shall not, either by itself or in combination with other discharges, give rise to any or all of the following effects in the receiving water:
 - a) the production of any conspicuous oil or grease films, scums or foams, or floatable or suspended materials;
 - b) any conspicuous change in the colour or visual clarity;
 - c) any emission of objectionable odour;
 - d) the rendering of fresh water unsuitable for consumption by farm animals;
 - e) any significant adverse effects on aquatic life.
- 9. This consent shall lapse on the expiry of five years after the date of issue of this consent, unless the consent is given effect to before the end of that period or the Taranaki Regional Council fixes a longer period pursuant to section 125(1)(b) of the Resource Management Act 1991.
- 10. In accordance with section 128 and section 129 of the Resource Management Act 1991, the Taranaki Regional Council may serve notice of its intention to review, amend, delete or add to the conditions of this resource consent by giving notice of review during the month of June 2014 and/or June 2020, for the purpose of ensuring that the conditions are adequate to deal with any adverse effects on the environment arising from the exercise of this resource consent, which were either not foreseen at the time the application was considered or which it was not appropriate to deal with at the time.

Signed at Stratford on 30 May 2008

For and on behalf of Taranaki Regional Council

Director-Resource Management

Water Permit Pursuant to the Resource Management Act 1991 a resource consent is hereby granted by the Taranaki Regional Council

Name of Consent Holder:	New Plymouth District Cou Private Bag 2025 New Plymouth 4342	ıncil
Decision Date (Change):	22 November 2018	
Commencement Date (Change):	22 November 2018	(Granted Date: 25 June 2002)

- Consent Granted: To take up to 60,480 cubic metres per day at a maximum rate of 740 litres/second of water from Lake Mangamahoe in the Waiwhakaiho catchment for municipal water supply purposes
- Expiry Date: 1 June 2021
- Site Location: Lake Mangamahoe, Junction Road, New Plymouth
- Grid Reference (NZTM) 1697120E-5669050N
- Catchment: Waiwhakaiho
- Tributary: Mangamahoe Lake Mangamahoe

General condition

a. The consent holder shall pay to the Taranaki Regional Council all the administration, monitoring and supervision costs of this consent, fixed in accordance with section 36 of the Resource Management Act 1991.

Special conditions

- 1. The exercise of this consent shall be conducted in accordance with the information submitted in support of the application and to ensure that the conditions of the consent are met at all times.
- 2. The consent holder shall at all times adopt the best practicable option, as defined in section 2 of the Resource Management Act 1991, to avoid or minimise any adverse effects on the environment as a result of the exercise of this consent.
- 3. All intake structures shall be screened to avoid the entrainment of fish in accordance with best practice by June 2020.
- 4. The consent holder shall install and operate a measuring device capable of accurately recording daily rates of abstraction and shall measure, record and make such records available to the Chief Executive, Taranaki Regional Council, upon request.
- 5. In accordance with section 128 and section 129 of the Resource Management Act 1991, the Taranaki Regional Council may serve notice of its intention to review, amend, delete or add to the conditions of this resource consent by giving notice of review during the month of June 2006 and/or June 2011 and/or June 2016, for the purpose of ensuring that the conditions are adequate to deal with any adverse effects on the environment arising from the exercise of this resource consent, which were either not foreseen at the time the application was considered or which it was not appropriate to deal with at the time.

Signed at Stratford on 22 November 2018

For and on behalf of Taranaki Regional Council

A D McLay Director - Resource Management

Land Use Consent Pursuant to the Resource Management Act 1991 a resource consent is hereby granted by the Taranaki Regional Council

Name of	New Plymouth District Council
Consent Holder:	Private Bag 2025
	NEW PLYMOUTH

Consent Granted 1 August 2005 Date:

- Consent Granted:To erect, place and maintain a weir in the Mangorei Stream
in the Waiwhakaiho catchment at or about GR: P19:044-
268Expiry Date:1 June 2020
- Review Date(s): June 2008, June 2014
- Site Location: Scout Road, Korito, New Plymouth
- Legal Description: Sec 96 Hua & Waiwakaiho Hun Blk II Egmont SD
- Catchment: Waiwhakaiho
- Tributary: Mangorei

General conditions

- a) On receipt of a requirement from the Chief Executive, Taranaki Regional Council the consent holder shall, within the time specified in the requirement, supply the information required relating to the exercise of this consent.
- b) Unless it is otherwise specified in the conditions of this consent, compliance with any monitoring requirement imposed by this consent must be at the consent holder's own expense.
- c) The consent holder shall pay to the Council all required administrative charges fixed by the Council pursuant to section 36 in relation to:
 - i) the administration, monitoring and supervision of this consent; and
 - ii) charges authorised by regulations.

Special conditions

- 1. The consent holder shall at all times adopt the best practicable option, as defined in section 2 of the Resource Management Act 1991, to prevent or minimise any adverse effects on the environment from the exercise of this consent.
- 2. The exercise of this consent shall be undertaken generally in accordance with the documentation submitted in support of application 3838. In the case of any contradiction between the documentation submitted in support of application 3838 and the conditions of this consent, the conditions of this consent shall prevail.
- 3. This consent may be reviewed at any time should monitoring show that brown trout densities upstream of the structure are increasing or if there are significant adverse effects on conservation values upstream of the structure or if the structure is found to be no longer necessary for the conservation of native fish biodiversity.
- 4. The consent holder shall undertake annual inspections of the structure authorised by this resource consent and provide a report to the satisfaction of the Chief Executive, Taranaki Regional Council.
- 5. The consent holder shall notify the Chief Executive, Taranaki Regional Council, at least 48 hours prior to any maintenance works of the structure licensed by this consent which would involve disturbance of, or deposition to, the streambed or discharges to water.
- 6. The consent holder, during any maintenance works, shall adopt the best practicable option, as defined in section 2 of the Resource Management Act 1991, to avoid or minimise the discharge of silt or other contaminants into water or onto the streambed and to avoid or minimise the disturbance of the streambed and any adverse effects on water quality.
- 7. No maintenance work shall be conducted during the period 1 May to 31 October unless waived in writing by the Chief Executive, Taranaki Regional Council.
- 8. This consent shall lapse on the expiry of five years after the date of issue of this consent, unless the consent is given effect to before the end of that period or the Taranaki Regional Council fixes a longer period pursuant to section 125(1)(b) of the Resource Management Act 1991.
- 9. In accordance with section 128 and section 129 of the Resource Management Act 1991, the Taranaki Regional Council may serve notice of its intention to review, amend, delete or add to

Consent 6643-1

the conditions of this resource consent by giving notice of review during the month of June 2008 and/or June 2014, for the purpose of ensuring that the conditions are adequate to deal with any adverse effects on the environment arising from the exercise of this resource consent, which were either not foreseen at the time the application was considered or which it was not appropriate to deal with at the time.

Signed at Stratford on 1 August 2005

For and on behalf of Taranaki Regional Council

Director-Resource Management

Land Use Consent Pursuant to the Resource Management Act 1991 a resource consent is hereby granted by the Taranaki Regional Council

Name of	New Plymouth District Council
Consent Holder:	Private Bag 2025
	NEW PLYMOUTH

Consent Granted 9 November 2000 Date:

- Consent Granted: To erect, place and maintain a pipebridge over the Mangorei Stream in the Waiwhakaiho catchment at or about GR: P19:055-316
- Expiry Date: 1 June 2020
- Review Date(s): June 2002, June 2008, June 2014
- Site Location: Mangorei Road, New Plymouth
- Legal Description: Lot 1 DP 9635 Pt Sec 773 Grey Dist Blk IX Paritutu SD
- Catchment: Waiwhakaiho
- Tributary: Mangorei

General conditions

- a) That on receipt of a requirement from the Chief Executive, Taranaki Regional Council (hereinafter the Chief Executive), the consent holder shall, within the time specified in the requirement, supply the information required relating to the exercise of this consent.
- b) That unless it is otherwise specified in the conditions of this consent, compliance with any monitoring requirement imposed by this consent must be at the consent holder's own expense.
- c) That the consent holder shall pay to the Council all required administrative charges fixed by the Council pursuant to section 36 in relation to:
 - i) the administration, monitoring and supervision of this consent; and
 - ii) charges authorised by regulations.

Special conditions

- 1. The consent holder shall notify the Taranaki Regional Council at least 48 hours prior to the commencement and upon completion of the initial construction and again prior to and upon completion of any subsequent maintenance works which would involve disturbance of or deposition to the riverbed or discharges to water.
- 2. The structure[s] authorised by this consent shall be constructed generally in accordance with the documentation submitted in support of the application and shall be maintained to ensure the conditions of this consent are met.
- 3. The consent holder shall adopt the best practicable option to avoid or minimise the discharge of silt or other contaminants into water or onto the riverbed and to avoid or minimise the disturbance of the riverbed and any adverse effects on water quality.
- 4. The consent holder shall ensure that the area and volume of riverbed and bank disturbance shall, so far as is practicable, be minimised and any areas which are disturbed shall, so far as is practicable, be reinstated, including riparian vegetation.
- 5. The structure[s] authorised by this consent shall be removed and the area reinstated, if and when the structure[s] are no longer required. The consent holder shall notify the Taranaki Regional Council at least 48 hours prior to structure[s] removal and reinstatement.
- 6. The Taranaki Regional Council may review any or all of the conditions of this consent by giving notice of review during the month of June 2002 and/or June 2008 and/or June 2014, for the purpose of ensuring that the conditions adequately deal with the environmental effects arising from the exercise of this consent, which were either not foreseen at the time the application was considered or which it was not appropriate to deal with at the time.

Signed at Stratford on 9 November 2000

For and on behalf of Taranaki Regional Council

Director-Resource Management

Land Use Consent Pursuant to the Resource Management Act 1991 a resource consent is hereby granted by the Taranaki Regional Council

Name of	New Plymouth District Council
Consent Holder:	Private Bag 2025
	NEW PLYMOUTH

Consent Granted 30 January 2001 Date:

- Consent Granted: To disturb the bed of the Mangorei Stream by trenching to erect, place and maintain a pipeline under the Mangorei Stream in the Waiwhakaiho catchment at or about GR: P19:059-331
- Expiry Date: 1 June 2020
- Review Date(s): June 2002, June 2008, June 2014
- Site Location: Junction Road, New Plymouth
- Legal Description: Pt Lot 1 DP 6447 Blk X Paritutu SD
- Catchment: Waiwhakaiho
- Tributary: Mangorei

General conditions

- a) That on receipt of a requirement from the Chief Executive, Taranaki Regional Council (hereinafter the Chief Executive), the consent holder shall, within the time specified in the requirement, supply the information required relating to the exercise of this consent.
- b) That unless it is otherwise specified in the conditions of this consent, compliance with any monitoring requirement imposed by this consent must be at the consent holder's own expense.
- c) That the consent holder shall pay to the Council all required administrative charges fixed by the Council pursuant to section 36 in relation to:
 - i) the administration, monitoring and supervision of this consent; and
 - ii) charges authorised by regulations.

Special conditions

- 1. The consent holder shall notify the Taranaki Regional Council at least 48 hours prior to the commencement and upon completion of the initial construction and again prior to and upon completion of any subsequent maintenance works which would involve disturbance of or deposition to the riverbed or discharges to water.
- 2. The structure[s] authorised by this consent shall be constructed generally in accordance with the documentation submitted in support of the application and shall be maintained to ensure the conditions of this consent are met.
- 3. The disturbance of parts of the riverbed covered by water and/or any works which may result in downstream discolouration of water shall only be undertaken between the period 1 November and 30 April, except where this requirement is waived in writing by the Chief Executive, Taranaki Regional Council.
- 4. The consent holder shall adopt the best practicable option to avoid or minimise the discharge of silt or other contaminants into water or onto the riverbed and to avoid or minimise the disturbance of the riverbed and any adverse effects on water quality.
- 5. The consent holder shall ensure that the area and volume of riverbed and bank disturbance shall, so far as is practicable, be minimised and any areas which are disturbed shall, so far as is practicable, be reinstated, including riparian vegetation.
- 6. The structure[s] authorised by this consent shall be removed and the area reinstated, if and when the structure[s] are no longer required. The consent holder shall notify the Taranaki Regional Council at least 48 hours prior to structure[s] removal and reinstatement.
- 7. The Taranaki Regional Council may review any or all of the conditions of this consent by giving notice of review during the month of June 2002 and/or June 2008 and/or June 2014, for the purpose of ensuring that the conditions adequately deal with the environmental effects arising from the exercise of this consent, which were either not foreseen at the time the application was considered or which it was not appropriate to deal with at the time.

Signed at Stratford on 30 January 2001

For and on behalf of Taranaki Regional Council

Water Permit Pursuant to the Resource Management Act 1991 a resource consent is hereby granted by the Taranaki Regional Council

Name of	New Plymouth District Council
Consent Holder:	Private Bag 2025
	New Plymouth 4342

- Decision Date: 29 February 2016
- Commencement Date: 29 February 2016

Consent Granted:	To take water as a contingency supply and for farm supply
	purposes from an intake weir in the Ngatoro Stream

- Expiry Date: 1 June 2021
- Review Date(s): June 2018
- Site Location: Dudley Road, Inglewood
- Grid Reference (NZTM) 1698662E-5657635N
- Catchment: Waitara
- Tributary: Manganui Ngatoro

General condition

a. The consent holder shall pay to the Taranaki Regional Council all the administration, monitoring and supervision costs of this consent, fixed in accordance with section 36 of the Resource Management Act 1991.

Special conditions

- 1. This consent authorises taking:
 - (a) at a maximum rate of 5 litres per second, up to a maximum of 400 m³ in any 24 hour period ending at midnight (New Zealand Standard Time), for a water supply to the Dudley Road Rural Users Group;
 - (b) of up to 5000 m³ in any 24 hour period ending at midnight (New Zealand Standard Time), when the taking authorised by consent 4510 (the main Inglewood water supply intake) can not occur due to necessary maintenance or equipment failure; and
 - (c) at a maximum of 70 litres per second for up to 3 hours for the purpose of back flushing the infiltration gallery at the main Inglewood water supply intake.
- 2. The rate of taking pursuant to this consent in combination with consent 4510 (the main Inglewood supply intake) shall not exceed 75 litres per second.
- 3. The consent holder shall notify the Chief Executive, Taranaki Regional Council by emailing <u>worknotification@trc.govt.nz</u> as soon as practicable if any water is to be, or has been, taken pursuant to condition 1(b) above. Notification shall include the consent number, the date that water will be/was first taken, and the circumstances that have necessitated the taking.
- 4. Before 1 July 2016, the consent holder shall install, and thereafter maintain water meters and dataloggers at sites established in accordance with Regulation 10 of the *Resource Management (Measurement and Reporting of Water Takes) Regulations 2010.* The water meters and dataloggers shall be tamper-proof and shall measure and record the rate and volume of water taken for each of the uses described in condition 1, to an accuracy of ± 5%. Records of the date, the time and the rates and volumes of water taken at intervals not exceeding 15 minutes, shall be made available to the Chief Executive, Taranaki Regional Council at all reasonable times.

Note: Water meters and dataloggers must be installed, and regularly maintained, in accordance with manufacturer's specifications in order to ensure that they meet the required accuracy. Even with proper maintenance water meters and dataloggers have a limited lifespan.

- 5. The consent holder shall provide the Chief Executive, Taranaki Regional Council with a document from a suitably qualified person certifying that water measuring and recording equipment required by the conditions of this consent ('the equipment'):
 - (a) has been installed and/or maintained in accordance with the manufacturer's specifications; and/or
 - (b) has been tested and shown to be operating to an accuracy of $\pm 5\%$.

The documentation shall be provided:

- (i) within 30 days of the installation of a water meter or datalogger;
- (ii) at other times when reasonable notice is given and the Chief Executive, Taranaki Regional Council has reasonable evidence that the equipment may not be functioning as required by this consent; and
- (iii) no less frequently than once every five years.
- 6. If any measuring or recording equipment breaks down, or for any reason is not operational, the consent holder shall advise the Chief Executive, Taranaki Regional Council immediately. Any repairs or maintenance to this equipment must be undertaken by a suitably qualified person.
- 7. Any water meter or datalogger shall be accessible to Taranaki Regional Council officers at all reasonable times for inspection and/or data retrieval. In addition the data logger shall be designed and installed so that Taranaki Regional Council officers can readily verify that it is accurately recording the required information.
- 8. The records of water taken shall:
 - (a) be in a format that, in the opinion of the Chief Executive, Taranaki Regional Council, is suitable for auditing;
 - (b) specifically record the water taken as 'zero' when no water is taken: and
 - (c) be transmitted to the Taranaki Regional Council's computer system within two hours of being recorded.
- 9. When the flow in the Ngatoro Stream at the 'Bushline' gauging site is less than 134 litres per second the taking of water shall be restricted to the minimum amount necessary to maintain the health of people and animals (i.e. garden watering and other non-essential uses are prohibited).
- 10. At all times the consent holder shall adopt the best practicable option to prevent or minimise any actual or likely adverse effect on the environment associated with the abstraction of water, including, but not limited to, the efficient and conservative use of water.

Consent 3934-3.0

11. In accordance with section 128 and section 129 of the Resource Management Act 1991, the Taranaki Regional Council may serve notice of its intention to review, amend, delete or add to the conditions of this resource consent by giving notice of review during the month of June 2018 for the purposes of ensuring that the conditions are adequate to deal with any adverse effects on the environment arising from the exercise of this resource consent, which were either not foreseen at the time the application was considered or which it was not appropriate to deal with at the time.

Signed at Stratford on 29 February 2016

For and on behalf of Taranaki Regional Council

A D McLay Director - Resource Management

Land Use Consent Pursuant to the Resource Management Act 1991 a resource consent is hereby granted by the Taranaki Regional Council

Name of	New Plymouth District Council
Consent Holder:	Private Bag 2025
	NEW PLYMOUTH 4342

Consent Granted	12 June 2009
Date:	

- Consent Granted: To maintain a water supply intake infiltration gallery in and adjacent to the Ngatoro Stream a tributary of the Manganui River in the Waitara catchment and to maintain a pipeline from the gallery to the water treatment station for Inglewood urban water supply purposes at or about (NZTM) 1701081E-5660275N
- Expiry Date: 1 June 2027
- Review Date(s): June 2015, June 2021
- Site Location: Dudley Road, Inglewood
- Legal Description: Pt Sec 17 Blk VIII Egmont SD
- Catchment: Waitara
- Tributary: Manganui Ngatoro

General conditions

- a) On receipt of a requirement from the Chief Executive, Taranaki Regional Council the consent holder shall, within the time specified in the requirement, supply the information required relating to the exercise of this consent.
- b) Unless it is otherwise specified in the conditions of this consent, compliance with any monitoring requirement imposed by this consent must be at the consent holder's own expense.
- c) The consent holder shall pay to the Council all required administrative charges fixed by the Council pursuant to section 36 in relation to:
 - i) the administration, monitoring and supervision of this consent; and
 - ii) charges authorised by regulations.

Special conditions

- 1. Any disturbance of parts of the riverbed covered by water and/or any works which may result in downstream discolouration of water shall be undertaken only between 1 November and 30 April, except where this requirement is waived in writing by the Chief Executive, Taranaki Regional Council.
- 2. The consent holder shall notify the Chief Executive, Taranaki Regional Council, in writing at least 48 hours prior to the commencement and upon completion of maintenance works which would involve disturbance of or deposition to the riverbed or discharges to water. Notification shall include the consent number and a brief description of the activity consented and be emailed to worknotification@trc.govt.nz.
- 3. The consent holder shall ensure that the area and volume of riverbed disturbance shall, so far as is practicable, be minimised and any areas which are disturbed shall, so far as is practicable, be reinstated.
- 4. The consent holder shall take all reasonable steps to:
 - a. minimise the amount of sediment discharged to the stream;
 - b. minimise the amount of sediment that becomes suspended in the stream; and
 - c. mitigate the effects of any sediment in the stream.

Undertaking work in accordance with *Guidelines for Earthworks in the Taranaki region,* by the Taranaki Regional Council, will achieve compliance with this condition.

- 5. Except with the written agreement of the Chief Executive, Taranaki Regional Council, the structure[s] authorised by this consent shall be removed and the area reinstated, if and when the structure is no longer required. A further resource consent may be required to authorise the removal of the structure, and the consent holder is advised to seek advice from the Council on this matter.
- 6. The exercise of this consent shall not restrict the passage of fish.

Consent 4509-2

- 7. This consent shall lapse on 30 June 2014, unless the consent is given effect to before the end of that period or the Taranaki Regional Council fixes a longer period pursuant to section 125(1)(b) of the Resource Management Act 1991.
- 8. In accordance with section 128 and section 129 of the Resource Management Act 1991, the Taranaki Regional Council may serve notice of its intention to review, amend, delete or add to the conditions of this resource consent by giving notice of review during the month of June 2015 and/or June 2021, for the purpose of ensuring that the conditions are adequate to deal with any adverse effects on the environment arising from the exercise of this resource consent, which were either not foreseen at the time the application was considered or which it was not appropriate to deal with at the time.

Signed at Stratford on 12 June 2009

For and on behalf of Taranaki Regional Council

Director-Resource Management

Water Permit Pursuant to the Resource Management Act 1991 a resource consent is hereby granted by the Taranaki Regional Council

Name of	New Plymouth District Council
Consent Holder:	Private Bag 2025
	NEW PLYMOUTH 4342

Consent Granted 12 June 2009 Date:

- Consent Granted: To take and use water from the Ngatoro Stream a tributary of the Manganui River in the Waitara catchment, for Inglewood urban water supply purposes at or about (NZTM) 1701081E-5660275N
- Expiry Date: 1 June 2021
- Review Date(s): June 2015
- Site Location: Dudley Road, Inglewood
- Legal Description: Pt Sec 17 Blk VIII Egmont SD
- Catchment: Waitara
- Tributary: Manganui Ngatoro

General conditions

- a) On receipt of a requirement from the Chief Executive, Taranaki Regional Council the consent holder shall, within the time specified in the requirement, supply the information required relating to the exercise of this consent.
- b) Unless it is otherwise specified in the conditions of this consent, compliance with any monitoring requirement imposed by this consent must be at the consent holder's own expense.
- c) The consent holder shall pay to the Council all required administrative charges fixed by the Council pursuant to section 36 in relation to:
 - i) the administration, monitoring and supervision of this consent; and
 - ii) charges authorised by regulations.

Special conditions

- 1. Subject to condition 3, the volume of water taken shall not exceed 4,850 cubic metres per day, at a rate not exceeding 56 litres per second.
- 2. The consent holder shall maintain a water meter and a datalogger. The water meter and a datalogger shall be tamper-proof and shall measure and record the rate and volume of water taken to an accuracy of $\pm 5\%$.
- 3. The consent holder shall be allowed to take up to 70 litres per second when it is necessary in emergency cases, provided previous notification is made to the Chief Executive of the Taranaki Regional Council. Notification shall be made by e-mailing <u>worknotification@trc.govt.nz</u> 24 hours of the emergency abstraction commencing. Notification shall include the consent number and a brief description of the activity consented.
- 4. The consent holder shall make available electronic records of water taken to the Council at a frequency and in a format to be advised by the Chief Executive Taranaki Regional Council.
- 5. Notwithstanding the terms and conditions of this consent the consent holder shall take all reasonable steps to avoid, remedy or mitigate any adverse effect on the environment arising from the exercise of this consent, including, but not limited to, the efficient and conservative use of water
- 6. The consent holder shall ensure that the intake structure is appropriately screened to avoid the entrainment of fish.
- 7. This consent shall lapse on 30 June 2014, unless the consent is given effect to before the end of that period or the Taranaki Regional Council fixes a longer period pursuant to section 125(1](b] of the Resource Management Act 1991.

Consent 4510-2

8. In accordance with section 128 and section 129 of the Resource Management Act 1991, the Taranaki Regional Council may serve notice of its intention to review, amend, delete or add to the conditions of this resource consent by giving notice of review during the month of June 2015, for the purpose of ensuring that the conditions are adequate to deal with any adverse effects on the environment arising from the exercise of this resource consent, which were either not foreseen at the time the application was considered or which it was not appropriate to deal with at the time.

Signed at Stratford on 12 June 2009

For and on behalf of Taranaki Regional Council

Director-Resource Management

LAND USE CONSENT

Pursuant to the RESOURCE MANAGEMENT ACT 1991 a resource consent is hereby granted by the Taranaki Regional Council

Name of NEW PLYMOUTH DISTRICT COUNCIL Consent Holder: PRIVATE BAG 2025 NEW PLYMOUTH

Consent Granted Date:19 September 1997

CONDITIONS OF CONSENT

Consent Granted:TO LICENSE AND MAINTAIN AN EXISTING WEIR STRUCTURE IN THE NGATORO STREAM A TRIBUTARY OF THE MANGANUI RIVER IN THE WAITARA CATCHMENT AT OR ABOUT GR: P20:088-197

Expiry Date: 1 June 2015

Review Date[s]: June 2003 and June 2009

Site Location:NGATORO STREAM UPPER DUDLEY ROAD, INGLEWOOD

Legal Description:LOT 1 DP8522 BLK XI EGMONT SD

Catchment:	WAITARA	395.000
Tributary:	MANGANUI NGATORO	395.040 395.045

For General, Standard and Special Conditions pertaining to this consent please see reverse side of this document.

TRK975188

General conditions

- a)That on receipt of a requirement from the General Manager, Taranaki Regional Council (hereinafter the General Manager), the consent holder shall, within the time specified in the requirement, supply the information required relating to the exercise of this consent.
- b)That unless it is otherwise specified in the conditions of this consent, compliance with any monitoring requirement imposed by this consent must be at the consent holder's own expense.
- c)That the consent holder shall pay to the Council all required administrative charges fixed by the Council pursuant to section 36 in relation to:

i)the administration, monitoring and supervision of this consent; and ii)charges authorised by regulations.

Special conditions

- 1.THAT the consent holder shall maintain the weir to enable the passage of native fish, juvenile trout and adult trout.
- 2.THAT the Taranaki Regional Council may review any or all of the conditions of this consent by giving notice of review during June 2003 and/or June 2009, for the purpose of ensuring that the conditions are adequate to deal with any adverse effects of the structure on the environment, which were not foreseen at the time of granting the consent and which it was not appropriate to deal with at that time.

Signed at Stratford on 19 September 1997

For and on behalf of TARANAKI REGIONAL COUNCIL

DIRECTOR—RESOURCE MANAGEMENT

Discharge Permit Pursuant to the Resource Management Act 1991 a resource consent is hereby granted by the Taranaki Regional Council

Name of	New Plymouth District Council
Consent Holder:	Private Bag 2025
	New Plymouth 4342

- Decision Date: 29 February 2016
- Commencement Date: 29 February 2016

- Consent Granted: To discharge clarifier bleed and filter backwash supernatant overflow from the Inglewood water treatment plant into the Ngatoro Stream
- Expiry Date: 1 June 2021
- Review Date(s): June 2018
- Site Location: Dudley Road, Inglewood
- Grid Reference (NZTM) 1701945E-5660972N
- Catchment: Waitara
- Tributary: Manganui Ngatoro

General condition

a. The consent holder shall pay to the Taranaki Regional Council all the administration, monitoring and supervision costs of this consent, fixed in accordance with section 36 of the Resource Management Act 1991.

Special conditions

- 1. The discharge shall for no more than 3 hours per day, at a rate not exceeding 125 m³ per hour.
- 2. The consent holder shall at all times adopt the best practicable option, as defined in section 2 of the Resource Management Act 1991, to prevent or minimise any adverse effects on the environment from the exercise of this consent.
- 3. At all times after 30 April 2016, the site shall be operated in accordance with a 'Management Plan' prepared by the consent holder and approved by the Chief Executive, Taranaki Regional Council, acting in a certification capacity. The plan shall detail how the site will be managed to achieve compliance with the conditions of this consent and shall include as a minimum:
 - (a) a schedule of sampling of the discharge;
 - (b) details of maintenance and operation of the settlement facility;
 - (c) a schedule of monitoring of sediment levels in the reservoir; and
 - (d) a programmed cleaning regime.
- 4. After allowing for reasonable mixing, within a mixing zone extending 25 metres downstream of the discharge point, the discharge shall not, either by itself or in combination with other discharges, give rise to any or all of the following effects in the receiving water:
 - (a) the production of any conspicuous oil or grease films, scums or foams, or floatable or suspended materials;
 - (b) any conspicuous change in the colour or visual clarity;
 - (c) any emission of objectionable odour;
 - (d) the rendering of fresh water unsuitable for consumption by farm animals;
 - (e) any significant adverse effects on aquatic life.
- 5. Constituents of the discharge shall meet the standards shown in the following table.

<u>Constituent</u>	Standard
pH	Within the range 6.0 to 9.0
suspended solids	Concentration not greater than 20 gm ⁻³
Free available chlorine	Concentration not greater than 0.1 gm ⁻³

This condition shall apply before entry of the treated stormwater into the receiving waters at a designated sampling point approved by the Chief Executive, Taranaki Regional Council.

- 6. The consent holder shall notify the Chief Executive, Taranaki Regional Council, prior to making any changes to the processes or operations undertaken at the site, or the chemicals used or stored on site that could alter the nature of the discharge. Any such change shall then only occur following receipt of any necessary approval under the Resource Management Act 1991. Notification shall include the consent number, a brief description of the activity consented and an assessment of the environmental effects of any changes, and be emailed to <u>consents@trc.govt.nz</u>.
- 7. In accordance with section 128 and section 129 of the Resource Management Act 1991, the Taranaki Regional Council may serve notice of its intention to review, amend, delete or add to the conditions of this resource consent by giving notice of review during the month of June 2018 for the purposes of ensuring that the conditions are adequate to deal with any adverse effects on the environment arising from the exercise of this resource consent, which were either not foreseen at the time the application was considered or which it was not appropriate to deal with at the time.

Signed at Stratford on 29 February 2016

For and on behalf of Taranaki Regional Council

A D McLay Director - Resource Management

Discharge Permit Pursuant to the Resource Management Act 1991 a resource consent is hereby granted by the Taranaki Regional Council

Name of	New Plymouth District Council
Consent Holder:	Private Bag 2025
	NEW PLYMOUTH 4600

Consent Granted 11 December 2006 Date:

- Consent Granted:To discharge filter backwash from the Oakura Water
Treatment Plant onto and into land in the vicinity of the
Wairau Stream at or about GR: P19:930-301Expiry Date:1 June 2025
- Review Date(s): June 2013, June 2019
- Site Location: Main South Road, Oakura
- Legal Description: Sec 13 Pt Sec 14 30 Oakura Dist Blk II Wairau SD
- Catchment: Wairau

General conditions

- a) On receipt of a requirement from the Chief Executive, Taranaki Regional Council the consent holder shall, within the time specified in the requirement, supply the information required relating to the exercise of this consent.
- b) Unless it is otherwise specified in the conditions of this consent, compliance with any monitoring requirement imposed by this consent must be at the consent holder's own expense.
- c) The consent holder shall pay to the Council all required administrative charges fixed by the Council pursuant to section 36 in relation to:
 - i) the administration, monitoring and supervision of this consent; and
 - ii) charges authorised by regulations.

Special conditions

- 1. The consent holder shall at all times adopt the best practicable option, as defined in section 2 of the Resource Management Act 1991, to prevent or minimise any adverse effects on the environment from the exercise of this consent.
- 2. The exercise of this consent shall be undertaken generally in accordance with the documentation submitted in support of application 4477. In the case of any contradiction between the documentation submitted in support of application 4477 and the conditions of this consent, the conditions of this consent shall prevail.
- 3. The discharge quality shall not exceed the following limits at all times:

Component	Concentration
Suspended solids	100 g/m³
Free available chlorine	0.2 g/m^3
pН	6-9

- 4. The discharge shall not give rise to any of the following effects in the Wairau Stream:
 - a) the production of any conspicuous oil or grease films, scums or foams or floatable or suspended materials;
 - b) Any conspicuous change in the colour or visual clarity;
 - c) Any emission of objectionable odour;
 - d) The rendering of fresh water unsuitable for consumption by farm animals;
 - e) Any significant adverse effects on aquatic life, habitats or ecology.

Consent 1277-3

5. In accordance with section 128 and section 129 of the Resource Management Act 1991, the Taranaki Regional Council may serve notice of its intention to review, amend, delete or add to the conditions of this resource consent by giving notice of review during the month of June 2013 and/or June 2019, for the purpose of ensuring that the conditions are adequate to deal with any adverse effects on the environment arising from the exercise of this resource consent, which were either not foreseen at the time the application was considered or which it was not appropriate to deal with at the time.

Signed at Stratford on 11 December 2006

For and on behalf of Taranaki Regional Council

Director-Resource Management

Water Permit Pursuant to the Resource Management Act 1991 a resource consent is hereby granted by the Taranaki Regional Council

Name of Consent Holder:	New Plymouth District Council Private Bag 2025 NEW PLYMOUTH 4342

- Decision Date: 12 September 2013
- Commencement Date: 12 September 2013

Conditions of Consent

Consent Granted:	To take and use water from the Wairau Stream for Oakura
	water supply purposes

Expiry Date: 1 June 2031

Review Date(s): June 2019, June 2025

- Site Location: Upper Wairau Road, Oakura
- Legal Description: Pt Sub 2 Sec 170 Oakura Dist (Site of take)

Grid Reference (NZTM) 1683254E-5667943N

Catchment: Wairau

General condition

a. The consent holder shall pay to the Taranaki Regional Council [the Council] all the administration, monitoring and supervision costs of this consent, fixed in accordance with section 36 of the Resource Management Act.

Special conditions

- 1. The water abstraction shall only be exercised as a contingency measure, when the groundwater bores are unable to provide sufficient water to the Oakura supply scheme.
- 2. The volume of water abstracted shall not exceed 1,300 cubic metres/day and the rate shall not exceed 15 litres/second.
- 3. Before exercising this consent the consent holder shall install, and thereafter maintain a water meter and a datalogger at the site of taking. The water meter and datalogger shall be tamper-proof and shall measure and record the rate and volume of water taken to an accuracy of \pm 5%. Records of the date, the time and the rate and volume of water taken at intervals not exceeding 15 minutes, shall be made available to the Chief Executive, Taranaki Regional Council at all reasonable times/ on an annual basis.

Note: Water meters and dataloggers must be installed, and regularly maintained, in accordance with manufacturer's specifications in order to ensure that they meet the required accuracy. Even with proper maintenance water meters and dataloggers have a limited lifespan.

- 4. The consent holder shall provide the Chief Executive, Taranaki Regional Council with a document from a suitably qualified person certifying that water measuring and recording equipment required by the conditions of this consent ('the equipment'):
 - (a) has been installed and/or maintained in accordance with the manufacturer's specifications; and/or
 - (b) has been tested and shown to be operating to an accuracy of $\pm 5\%$.

The documentation shall be provided:

- (i) within 30 days of the installation of a water meter or datalogger;
- (ii) at other times when reasonable notice is given and the Chief Executive, Taranaki Regional Council has reasonable evidence that the equipment may not be functioning as required by this consent; and
- (iii) no less frequently than once every five years.
- 5. If any measuring or recording equipment breaks down, or for any reason is not operational, the consent holder shall advise the Chief Executive, Taranaki Regional Council immediately. Any repairs or maintenance to this equipment must be undertaken by a suitably qualified person.
- 6. The water meter and datalogger shall be accessible to Taranaki Regional Council officer's at all reasonable times for inspection and/or data retrieval.

- 7. The records of water taken shall:
 - (a) be in a format that, in the opinion of the Chief Executive, Taranaki Regional Council, is suitable for auditing; and
 - (b) specifically record the water taken as 'zero' when no water is taken.
- 8. During any 12-month period ending on 30 June in which this consent is exercised, the consent holder shall make a payment of \$1300 (plus GST) to the Taranaki Regional Council as a financial contribution. The financial contribution shall be used to remedy or mitigate adverse environmental effects of the taking in the Wairau Stream catchment. The financial contribution shall be adjusted in accordance with the Consumer Price Index (or similar) so that the real value of the payment remains the same.
- 9. At all times the consent holder shall adopt the best practicable option to prevent or minimise any actual or likely adverse effect on the environment associated with the abstraction of water, including, but not limited to, the efficient and conservative use of water
- 10. The consent holder shall, on an annual basis, provide a report detailing:
 - the work done to detect and minimise leaks;
 - water use efficiency and conservation measures undertaken; and
 - water use benchmarking data for the region and how the area supplied by this consent supplied compare.

The report(s) shall be provided to the Chief Executive, Taranaki Regional Council before 31 August each year and cover the previous 1 July to 30 June period.

- 11. The Taranaki Regional Council may review, under section 128 of the Resource Management Act, 1991:
 - (a) Condition 2 to assess water use requirements in June 2019 and /or June 2025; and
 - (b) Any or all of the conditions of this consent by giving notice of review during the month of June 2019 and / or June 2025, for the purpose of ensuring that the conditions are adequate to deal with any significant adverse effects on the environment arising from the exercise of this consent, which either were not foreseen at the time the application was considered or which it was not appropriate to deal with at the time.

Signed at Stratford on 12 September 2013

For and on behalf of Taranaki Regional Council

Director-Resource Management

Land Use Consent Pursuant to the Resource Management Act 1991 a resource consent is hereby granted by the Taranaki Regional Council

Name of	New Plymouth District Council
Consent Holder:	Private Bag 2025
	NEW PLYMOUTH

Consent Granted 13 June 2001 Date:

- Consent Granted: To erect, place and maintain a weir in the Wairau Stream for Oakura water supply purposes at or about GR: P19:933-297
- Expiry Date: 1 June 2013
- Review Date(s): June 2004, June 2007, June 2008, June 2009
- Site Location: Upper Wairau Road, Oakura
- Legal Description: Pt Subn 2 of Sec 170 Oakura Dist Blk III Cape SD
- Catchment: Timaru
- Tributary: Wairau

General conditions

- a) That on receipt of a requirement from the Chief Executive, Taranaki Regional Council (hereinafter the Chief Executive), the consent holder shall, within the time specified in the requirement, supply the information required relating to the exercise of this consent.
- b) That unless it is otherwise specified in the conditions of this consent, compliance with any monitoring requirement imposed by this consent must be at the consent holder's own expense.
- c) That the consent holder shall pay to the Council all required administrative charges fixed by the Council pursuant to section 36 in relation to:
 - i) the administration, monitoring and supervision of this consent; and
 - ii) charges authorised by regulations.

Special conditions

- 1. The consent holder shall construct the weir, including the fish pass, in general accordance with Plan No W-DFC-1001 submitted with application 1174.
- 2. The consent holder shall notify the Taranaki Regional Council, at least 48 hours prior to the construction of the fish pass and any maintenance works which would involve disturbance of, or deposition to the streambed or discharges to water.
- 3. The structure authorised by this consent shall be maintained to ensure the conditions of this consent are met.
- 4. The consent holder shall ensure that the intake is appropriately screened to avoid the entrapment of native fish.
- 5. That any works or structures which are the subject of this consent shall not obstruct native fish passage.
- 6. The consent holder, during fish pass construction and weir maintenance, shall adopt the best practicable option to avoid or minimise the discharge of silt or other contaminants into water or onto the streambed and to avoid or minimise any adverse effects on water quality.
- 7. The structure authorised by this consent shall be removed and the area reinstated, if and when the structure is no longer required. The consent holder shall notify the Taranaki Regional Council at least 48 hours prior to the removal of the structure and reinstatement of the area.
- 8. That the fishpass shall be installed only between 1 November and 30 April.

9. The Taranaki Regional Council may review, under section 128 of the Resource Management Act 1991, any or all of the conditions of this consent by giving notice of review during the month of June 2004, June 2007, June 2008 and/or June 2009, for the purpose of ensuring that the conditions are adequate to deal with any significant adverse effects on the environment arising from the exercise of this consent, which either were not foreseen at the time the application was considered or which it was not appropriate to deal with at the time.

Signed at Stratford on 13 June 2001

For and on behalf of Taranaki Regional Council

Chief Executive

Water Permit Pursuant to the Resource Management Act 1991 a resource consent is hereby granted by the Taranaki Regional Council

Name of	New Plymouth District Council
Consent Holder:	Private Bag 2025
	NEW PLYMOUTH

Consent Granted 19 March 2003 Date:

- Consent Granted: To take and use groundwater from two bores for Oakura water supply purposes at or about GR: P19:932-300 and GR: P19:934-301
- Expiry Date: 1 June 2020
- Review Date(s): June 2008, June 2014
- Site Location: Wairau Road, Oakura
- Legal Description: Lot 1 DP 312138 & Lot 1 DP 19978 Blk II Wairau SD
- Catchment: Oakura
- Tributary: Wakamure

General conditions

- a) On receipt of a requirement from the Chief Executive, Taranaki Regional Council (hereinafter the Chief Executive), the consent holder shall, within the time specified in the requirement, supply the information required relating to the exercise of this consent.
- b) Unless it is otherwise specified in the conditions of this consent, compliance with any monitoring requirement imposed by this consent must be at the consent holder's own expense.
- c) The consent holder shall pay to the Council all required administrative charges fixed by the Council pursuant to section 36 in relation to:
 - i) the administration, monitoring and supervision of this consent; and
 - ii) charges authorised by regulations.

Special conditions

- 1. The exercise of this consent shall be undertaken in general accordance with the information submitted in support of the application and to ensure the conditions of this consent are met at all times.
- 2. The consent holder shall at all times adopt the best practicable option, as defined by section 2 of the Resource Management Act 1991, to prevent or minimise any actual or likely adverse effect on the environment associated with the abstraction of groundwater, including but not limited to the efficient and conservative use of water.
- 3. The volume of water abstracted shall not exceed 3715 cubic metres/day at an individual bore rate of 35 litres/second, or a combined rate of 43 litres/second between the two bores.
- 4. The abstraction shall be managed such that there are no adverse effects on other known groundwater and surface water takes from the exercise of this consent.
- 5. The consent holder shall operate a measuring device capable of recording daily rates of abstraction from the bore[s] and monitor water levels in nearby observation bores, and shall make these records available to the Chief Executive upon request.
- 6. In accordance with section 128 and section 129 of the Resource Management Act 1991, the Taranaki Regional Council may serve notice of its intention to review, amend, delete or add to the conditions of this resource consent by giving notice of review during the month of June 2008 and/or June 2014, for the purpose of ensuring that the conditions are adequate to deal with any adverse effects on the environment arising from the exercise of this resource consent, which were either not foreseen at the time the application was considered or which it was not appropriate to deal with at the time.

Signed at Stratford on 19 March 2003

For and on behalf of Taranaki Regional Council

Chief Executive

Land Use Consent Pursuant to the Resource Management Act 1991 a resource consent is hereby granted by the Taranaki Regional Council

New Plymouth District Council Private Bag 2025 New Plymouth 4342
27 November 2019
27 November 2019
Conditions of Consent
To dam water and use an existing weir in the Mangatete Stream for water supply purposes and to undertake maintenance on the weir
1 June 2037
June 2021, June 2024, June 2027, June 2030, June 2033, June 2036
Saunders Road, Okato
1678238E-5658247N
Kaihihi
Mangatete

General condition

a. The consent holder shall pay to the Taranaki Regional Council all the administration, monitoring and supervision costs of this consent, fixed in accordance with section 36 of the Resource Management Act 1991.

Special conditions

- 1. This consent authorises the use of a weir existing at the time of this consent being granted along with the maintenance in general accordance with the details provided with the application for this consent. If there is any conflict between the documentation submitted in support of the application and the conditions of this consent, the conditions of this consent shall prevail.
- 2. The consent holder shall repair any erosion or scour of the river bed or banks caused by the weir and take reasonable steps to stop it recurring.
- 3. The weir shall not restrict the passage of fish.
- 4. The maintenance works shall not restrict the passage of fish.
- 5. The maintenance work shall be completed before 1 May 2020.
- 6. The consent holder shall notify the Chief Executive, Taranaki Regional Council, in writing at least 48 hours prior to and upon completion of the weir maintenance works. Unless the Chief Executive advises that an alternative electronic method is required this notice shall be served by completing and submitting the 'Notification of work' form on the Council's website (<u>https://onlineservices.trc.govt.nz/onlineservices/new/worknotification-online-form/step/1</u>).
- 7. The consent holder shall ensure that the area and volume of riverbed disturbance during maintenance shall, so far as is practicable, be minimised and any areas which are disturbed shall, so far as is practicable, be reinstated.
- 8. The consent holder shall take all reasonable steps during maintenance to:
 - a. minimise the amount of sediment discharged to the stream;
 - b. minimise the amount of sediment that becomes suspended in the stream; and
 - c. mitigate the effects of any sediment in the stream.

Consent 4805-3.0

9. In accordance with section 128 and section 129 of the Resource Management Act 1991, the Taranaki Regional Council may serve notice of its intention to review, amend, delete or add to the conditions of this resource consent by giving notice of review during the month of June 2021 and at 3-yearly intervals thereafter, for the purpose of ensuring that the conditions are adequate to deal with any adverse effects on the environment arising from the exercise of this resource consent, which were either not foreseen at the time the application was considered or which it was not appropriate to deal with at the time.

Signed at Stratford on 27 November 2019

For and on behalf of Taranaki Regional Council

A D McLay Director - Resource Management

Water Permit Pursuant to the Resource Management Act 1991 a resource consent is hereby granted by the Taranaki Regional Council

Name of Consent Holder:	New Plymouth District Council Private Bag 2025 NEW PLYMOUTH 4342

- Decision Date: 21 June 2013
- Commencement Date: 21 June 2013

Consent Granted:	To take and use water from the Waiongana Stream to supply water for industry in Waitara
Expiry Date:	1 June 2031
Review Date(s):	June 2018, June 2024, June 2030
Site Location:	Mountain Road, Lepperton
Legal Description:	Adjacent to Pt Sec 190 (Site of take)
Grid Reference (NZTM)	1704217E-5672857N
Catchment:	Waiongana

General condition

a. The consent holder shall pay to the Taranaki Regional Council all the administration, monitoring and supervision costs of this consent, fixed in accordance to section 36 of the Resource Management Act 1991.

Special conditions

- 1. The rate of taking shall not exceed 58 litres per second.
- 2. The consent holder shall notify the Chief Executive, Taranaki Regional Council of the intention to exercise this consent at least 60 days before the consent is first exercised. Notification shall include the consent number and a brief description of the activity consented and be emailed to <u>worknotification@trc.govt.nz</u>.
- 3. Before exercising this consent the consent holder shall install, and thereafter maintain a water meter and a datalogger at the site of taking. The water meter and datalogger shall be tamper-proof and shall measure and record the rate and volume of water taken to an accuracy of \pm 5%. Records of the date, the time and the rate and volume of water taken at intervals not exceeding 15 minutes, shall be made available to the Chief Executive, Taranaki Regional Council at all reasonable times/ on an annual basis.

Note: Water meters and dataloggers must be installed, and regularly maintained, in accordance with manufacturer's specifications in order to ensure that they meet the required accuracy. Even with proper maintenance water meters and dataloggers have a limited lifespan.

- 4. The consent holder shall provide the Chief Executive, Taranaki Regional Council with a document from a suitably qualified person certifying that water measuring and recording equipment required by the conditions of this consent ('the equipment'):
 - (a) has been installed and/or maintained in accordance with the manufacturer's specifications; and/or
 - (b) has been tested and shown to be operating to an accuracy of $\pm 5\%$.

The documentation shall be provided:

- (i) within 30 days of the installation of a water meter or datalogger;
- (ii) at other times when reasonable notice is given and the Chief Executive, Taranaki Regional Council has reasonable evidence that the equipment may not be functioning as required by this consent; and
- (iii) no less frequently than once every five years.
- 5. If any measuring or recording equipment breaks down, or for any reason is not operational, the consent holder shall advise the Chief Executive, Taranaki Regional Council immediately. Any repairs or maintenance to this equipment must be undertaken by a suitably qualified person.

- 6. The water meter and datalogger shall be accessible to Taranaki Regional Council officer's at all reasonable times for inspection and/or data retrieval.
- 7. The records of water taken shall:
 - (a) be in a format that, in the opinion of the Chief Executive, Taranaki Regional Council, is suitable for auditing; and
 - (b) specifically record the water taken as 'zero' when no water is taken.
- 8. When the flow in the Waiongana Stream is less than 471 litres per second as measured at State Highway 3A, the taking of water shall be restricted to the minimum amount necessary to maintain the health and welfare of people and animals (i.e. garden water and other non-essential uses are prohibited).
- 9. The taking of water authorised by this consent shall be managed to ensure that the flow in the Waiongana Stream as measured at State Highway 3A is not less than 402 litres per second. No taking shall occur when the flow is less than 402 litres per second.
- 10. At all times the consent holder shall adopt the best practicable option to prevent or minimise any actual or likely adverse effect on the environment associated with the abstraction of water from the Waiongana Stream, including, but not limited to, the efficient and conservative use of water.
- 11. The consent holder shall ensure that the intake is screened to avoid fish (in all stages of their life-cycle) entering the intake or being trapped against the screen.
- 12. During any 12-month period ending on 30 June in which this consent is exercised, the consent holder shall make a payment of \$2000 (plus GST) to the Taranaki Regional Council as a financial contribution. The financial contribution shall be used to remedy or mitigate adverse environmental effects of the taking in the Waiongana Stream catchment. The financial contribution shall be adjusted in accordance with the Consumer Price Index (or similar) so that the real value of the payment remains the same.
- 13. The consent holder shall provide reports to the Chief Executive, Taranaki Regional Council to demonstrate that the amount authorised for taking, or some lesser amount, is reasonably needed. These reports shall be provided no later than 30 April 2018, 30 April 2024, and 30 April 2030.
- 14. This consent shall lapse on in 1 June 2031, unless the consent is given effect to before the end of that period or the Taranaki Regional Council fixes a longer period pursuant to section 125(1)(b) of the Resource Management Act 1991.

Consent 0126-5

- 15. In accordance with section 128 and section 129 of the Resource Management Act 1991, the Taranaki Regional Council may serve notice of its intention to review, amend, delete or add to the conditions of this resource consent by giving notice of review during the month of June 2018 and/or June 2024 and/or June 2030, for the purposes of:
 - (a) reducing the amount of water authorised to be taken following a review of requirements provided in accordance with condition 13;
 - (b) ensuring that the conditions are adequate to deal with any adverse effects on the environment arising from the exercise of this resource consent, which were either not foreseen at the time the application was considered or which it was not appropriate to deal with at the time; and/or
 - (c) to require any data collected in accordance with the conditions of this consent to be transmitted directly to the Council's computer system, in a format suitable for providing a 'real time' record over the internet.

Signed at Stratford on 21 June 2013

For and on behalf of Taranaki Regional Council

Director-Resource Management

Land Use Consent Pursuant to the Resource Management Act 1991 a resource consent is hereby granted by the Taranaki Regional Council

Name of	New Plymouth District Council
Consent Holder:	Private Bag 2025
	NEW PLYMOUTH

Consent Granted 16 June 2003 Date:

- Consent Granted: To use and maintain an existing weir, fish pass and associated intake structures on the Waiongana Stream for Waitara Industrial water supply purposes at or about GR: Q19:143-344
- Expiry Date: 1 June 2020
- Review Date(s): June 2008, June 2014
- Site Location: Mountain Road, Lepperton
- Legal Description: Pt Secs 190 & 191 Blk XI Paritutu SD
- Catchment: Waiongana

General conditions

- a) On receipt of a requirement from the Chief Executive, Taranaki Regional Council (hereinafter the Chief Executive), the consent holder shall, within the time specified in the requirement, supply the information required relating to the exercise of this consent.
- b) Unless it is otherwise specified in the conditions of this consent, compliance with any monitoring requirement imposed by this consent must be at the consent holder's own expense.
- c) The consent holder shall pay to the Council all required administrative charges fixed by the Council pursuant to section 36 in relation to:
 - i) the administration, monitoring and supervision of this consent; and
 - ii) charges authorised by regulations.

Special conditions

- 1. The consent holder shall notify the Chief Executive, Taranaki Regional Council, at least 48 hours prior to any maintenance works of the structure[s] or fish pass licensed by this consent which would involve disturbance of, or deposition to, the streambed or discharges to water.
- 2. The consent holder, during any maintenance works, shall adopt the best practicable option to avoid or minimise the discharge of silt or other contaminants into water or onto the streambed and to avoid or minimise the disturbance of the streambed and any adverse effects on water quality.
- 3. The consent holder, during any maintenance, shall ensure that the area and volume of river bed disturbance shall, so far as practicable, be minimised and any areas which are disturbed shall, so far as practicable, be reinstated.
- 4. No maintenance work shall be conducted during the period 1 May to 31 October unless waived in writing by the Chief Executive, Taranaki Regional Council
- 5. The structure[s] authorised by this consent shall be maintained to ensure the conditions of this consent are met.
- 6. The structure[s] authorised by this consent shall be constructed and maintained so as not to restrict the passage of native fish and trout, to the satisfaction of the Chief Executive, Taranaki Regional Council.
- 7. The structure[s] authorised by this consent shall be removed and the area reinstated, if and when the structure is no longer required. The consent holder shall notify the Taranaki Regional Council at least 48 hours prior to the removal of the structures and reinstatement of the area.

8. In accordance with section 128 and section 129 of the Resource Management Act 1991, the Taranaki Regional Council may serve notice of its intention to review, amend, delete or add to the conditions of this resource consent by giving notice of review during the month of June 2008 and/or June 2014, for the purpose of ensuring that the conditions are adequate to deal with any adverse effects on the environment arising from the exercise of this resource consent, which were either not foreseen at the time the application was considered or which it was not appropriate to deal with at the time.

Signed at Stratford on 16 June 2003

For and on behalf of Taranaki Regional Council

Chief Executive

Land Use Consent Pursuant to the Resource Management Act 1991 a resource consent is hereby granted by the Taranaki Regional Council

Name of	New Plymouth District Council
Consent Holder:	Private Bag 2025
	NEW PLYMOUTH

Consent Granted 9 April 2002 Date:

- Consent Granted: To modify and maintain an existing earth retention structure (dam) on the Kakapo Stream at or about GR: Q19:303-429
- Expiry Date: 1 June 2021
- Review Date(s): June 2009, June 2015
- Site Location: Kaipikari Road, Urenui
- Legal Description: Lots 1 & 2 DP 12063 Urenui Dist
- Catchment: Onaero
- Tributary: Kakapo

General conditions

- a) On receipt of a requirement from the Chief Executive, Taranaki Regional Council (hereinafter the Chief Executive), the consent holder shall, within the time specified in the requirement, supply the information required relating to the exercise of this consent.
- b) Unless it is otherwise specified in the conditions of this consent, compliance with any monitoring requirement imposed by this consent must be at the consent holder's own expense.
- c) The consent holder shall pay to the Council all required administrative charges fixed by the Council pursuant to section 36 in relation to:
 - i) the administration, monitoring and supervision of this consent; and
 - ii) charges authorised by regulations.

Special conditions

- 1. The consent holder shall notify the Chief Executive, Taranaki Regional Council, at least 48 hours prior to any maintenance works of the structure[s] or fish pass licensed by this consent which would involve disturbance of, or deposition to, the streambed or discharges to water.
- 2. Any works or structure[s] which are the subject of this consent shall not obstruct fish passage after 1 December 2003.
- 3. The consent holder, during fish pass construction and any structure maintenance, shall adopt the best practicable option to avoid or minimise the discharge of silt or other contaminants into water or onto the streambed and to avoid or minimise the disturbance of the streambed and any adverse effects on water quality.
- 4. The consent holder, during fish pass construction and any structure maintenance shall ensure that the area and volume of river bed disturbance shall, so far as is practicable, be minimised and any areas which are disturbed shall, so far as is practicable, be reinstated.
- 5. The structure[s] authorised by this consent shall be maintained to ensure the conditions of this consent are met.
- 6. The structure[s] authorised by this consent shall be removed and the area reinstated, if and when the structure is no longer required. The consent holder shall notify the Taranaki Regional Council at least 48 hours prior to the removal of the structures and reinstatement of the area.
- 7. In accordance with section 128 and section 129 of the Resource Management Act 1991, the Taranaki Regional Council may serve notice of its intention to review, amend, delete or add to the conditions of this resource consent by giving notice of review during the month of June 2009 and/or June 2015, for the purpose of ensuring that the conditions are adequate to deal with any adverse effects on the environment arising from the exercise of this resource consent, which were either not foreseen at the time the application was considered or which it was not appropriate to deal with at the time.

Signed at Stratford on 9 April 2002

For and on behalf of Taranaki Regional Council

Director-Resource Management

Appendix II

Categories used to evaluate environmental and administrative performance

Categories used to evaluate environmental and administrative performance

Environmental performance is concerned with <u>actual or likely effects</u> on the receiving environment from the activities during the monitoring year. Administrative performance is concerned with the Company's approach to demonstrating consent compliance in site operations and management including the timely provision of information to Council (such as contingency plans and water take data) in accordance with consent conditions.

Events that were beyond the control of the consent holder <u>and</u> unforeseeable (that is a defence under the provisions of the RMA can be established) may be excluded with regard to the performance rating applied. For example loss of data due to a flood destroying deployed field equipment.

The categories used by the Council for this monitoring period, and their interpretation, are as follows:

Environmental Performance

- **High:** No or inconsequential (short-term duration, less than minor in severity) breaches of consent or regional plan parameters resulting from the activity; no adverse effects of significance noted or likely in the receiving environment. The Council did not record any verified unauthorised incidents involving environmental impacts and was not obliged to issue any abatement notices or infringement notices in relation to such impacts.
- **Good:** Likely or actual adverse effects of activities on the receiving environment were negligible or minor at most. There were some such issues noted during monitoring, from self-reports, or during investigations of incidents reported to the Council by a third party but these items were not critical, and follow-up inspections showed they have been dealt with. These minor issues were resolved positively, co-operatively, and quickly. The Council was not obliged to issue any abatement notices or infringement notices in relation to the minor non-compliant effects; however abatement notices may have been issued to mitigate an identified potential for an environmental effect to occur.

For example:

- High suspended solid values recorded in discharge samples, however the discharge was to land or to receiving waters that were in high flow at the time;
- Strong odour beyond boundary but no residential properties or other recipient nearby.
- Improvement required: Likely or actual adverse effects of activities on the receiving environment were more than minor, but not substantial. There were some issues noted during monitoring, from self-reports, or during investigations of incidents reported to the Council by a third party. Cumulative adverse effects of a persistent minor non-compliant activity could elevate a minor issue to this level. Abatement notices and infringement notices may have been issued in respect of effects.
- **Poor:** Likely or actual adverse effects of activities on the receiving environment were significant. There were some items noted during monitoring, from self-reports, or during investigations of incidents reported to the Council by a third party. Cumulative adverse effects of a persistent moderate non-compliant activity could elevate an 'improvement required' issue to this level. Typically there were grounds for either a prosecution or an infringement notice in respect of effects.

Administrative performance

- **High:** The administrative requirements of the resource consents were met, or any failure to do this had trivial consequences and were addressed promptly and co-operatively.
- **Good:** Perhaps some administrative requirements of the resource consents were not met at a particular time, however this was addressed without repeated interventions from the Council staff. Alternatively

adequate reason was provided for matters such as the no or late provision of information, interpretation of 'best practical option' for avoiding potential effects, etc.

- Improvement required: Repeated interventions to meet the administrative requirements of the resource consents were made by Council staff. These matters took some time to resolve, or remained unresolved at the end of the period under review. The Council may have issued an abatement notice to attain compliance.
- **Poor:** Material failings to meet the administrative requirements of the resource consents. Significant intervention by the Council was required. Typically there were grounds for an infringement notice.