Cold Creek Community Water Supply Ltd

Monitoring Programme
Annual Report
2020-2021

Technical Report 2021-21





Taranaki Regional Council Private Bag 713 Stratford

ISSN: 1178-1467 (Online) Document: 2816567 (Word) Document: 2856301 (Pdf)

November 2021

Cold Creek Community Water Supply Ltd

Monitoring Programme
Annual Report
2020-2021

Technical Report 2021-21

Taranaki Regional Council Private Bag 713 Stratford

ISSN: 1178-1467 (Online) Document: 2816567 (Word) Document: 2856301 (Pdf)

November 2021

Executive summary

The Cold Creek Community Water Supply Ltd (CCCWSL) operates a rural water supply scheme located on Cold Stream¹, Kiri Road, in the Taungatara catchment. The report for the period July 2020 to June 2021 describes the monitoring programme implemented by the Taranaki Regional Council (the Council) to assess CCCWSL's environmental and consent compliance performance during the period under review. The report also details the results of the monitoring undertaken and assesses the environmental effects of the CCCWSL's activities.

During the monitoring period, CCCWSL demonstrated an overall high level of environmental performance.

CCCWSL holds three resource consents, which include a total of 24 conditions setting out the requirements that they must satisfy. CCCWSL holds one consent to allow it to take and use water, one consent to discharge filter backwash and one consent to maintain a weir.

The Council's monitoring programme for the year under review included one inspection, one discharge sample, two river gaugings, two macroinvertebrate surveys and a review of water abstraction and stream flow data.

The monitoring showed that CCCWSL complied with consent conditions in regards to discharge standards and abstraction rates. There were no unauthorised incidents recording non-compliance in respect of this consent holder during the period under review.

The results of the biomonitoring surveys found no evidence of effects as a result of discharges, structures or water abstraction.

During the year, CCCWSL demonstrated a high level of environmental and administrative performance with resource consents.

For reference, in the 2020-2021 year, consent holders were found to achieve a high level of environmental performance and compliance for 86% of the consents monitored through the Taranaki tailored monitoring programmes, while for another 11% of the consents, a good level of environmental performance and compliance was achieved.

In terms of overall environmental and compliance performance by the consent holder over the last several years, this report shows that the consent holder's performance is improving.

This report includes recommendations for the 2021-2022 year, including a recommendation relating to optional reviews of consents 5454-2 and 6077-2 in June 2022.

¹ Cold Stream is otherwise known as Cold Creek. For the purposes of this report all references to the water body in question will be using the former, or 'Cold Creek'.

Table of contents

				Page
1		Introduct	ion	1
	1.1	Compli	ance monitoring programme reports and the Resource Management Act 1991	1
		1.1.1	Introduction	1
		1.1.2	Structure of this report	1
		1.1.3	The Resource Management Act 1991 and monitoring	1
		1.1.4	Evaluation of environmental and administrative performance	2
	1.2	Process	s description	3
	1.3	Resour	ce consents	4
	1.4	Monito	ring programme	5
		1.4.1	Introduction	5
		1.4.2	Programme liaison and management	5
		1.4.3	Site inspections	5
		1.4.4	Review of data supplied by CCCWSL	6
		1.4.5	Biomonitoring surveys	6
		1.4.6	Hydrological inspections	6
2		Results		7
	2.1	Annual	inspection	7
	2.2	Dischar	ge and receiving water monitoring	7
	2.3	Results of abstraction and residual flow monitoring		7
	2.4	Hydrolo	ogical inspections	8
	2.5	Biomor	nitoring surveys	8
		2.5.1	4 November 2020	8
		2.5.2	2 February 2021	9
	2.6	Inciden	ts, investigations, and interventions	10
3		Discussio	n	11
	3.1	Discuss	ion of site performance	11
	3.2	Environmental effects of exercise of consents		11
	3.3	Evaluation of performance		11
	3.4	Recommendations from the 2019-2020 Annual Report		13
	3.5	Alterations to monitoring programmes for 2021-2022		14
	3.6	Exercise of optional review of consent		14
4		Recomme	endations	15
Gloss	sary of	common te	erms and abbreviations	16

Bibliography	and references	18
Appendix I	Resource consents held by CCCWSL	
	List of tables	
	List of tables	
Table 1	Resource consents held by CCCWSL	5
Table 2	Results of CCCWSL filter backwash discharge (site STW002066)	7
Table 3	CCCWSL backwash self-monitoring discharge sampling	7
Table 4	Summary of performance for Consent 1134-3.2	11
Table 5	Summary of performance for Consent 5454-2.0	12
Table 6	Summary of performance for Consent 6077-2	13
	List of figures	
Figure 1	CCCWSL's water service area	4
Figure 2	Location of biomonitoring sites in the Cold Stream in relation to the Cold Creek water supply scheme with taxa number, MCI scores and SQMCI scores for each site, November 2020	у 9
Figure 3	Location of biomonitoring sites in the Cold Stream in relation to the Cold Creek water supply scheme with taxa number, MCI scores and SQMCI scores for each site, February 2021	у 10
	List of photos	
Photo 1	CCCWSL's weir and intake screen	4

1 Introduction

1.1 Compliance monitoring programme reports and the Resource Management Act 1991

1.1.1 Introduction

This report is for the period July 2020 to June 2021 by the Taranaki Regional Council (the Council) describing the monitoring programme associated with resource consents held by the Cold Creek Community Water Supply Ltd (CCCWSL) associated with the operation of a rural water supply scheme situated on Kiri Road, Opunake.

This report covers the results and findings of the monitoring programme implemented by the Council in respect of the consents held by CCCWSL that relate to abstractions and discharges of water in the Taungatara catchment. This is the fourth annual report to be prepared by the Council to cover CCCWSL's water abstractions and structures. Previously this activity was reported in the joint South Taranaki Water Supplies report.

1.1.2 Structure of this report

Section 1 of this report is a background section. It sets out general information about:

- consent compliance monitoring under the Resource Management Act 1991 (RMA) and the Council's obligations;
- the Council's approach to monitoring sites though annual programmes;
- the resource consents held by CCCWSL in the Taungatara catchment;
- the nature of the monitoring programme in place for the period under review; and
- a description of the activities and operations conducted at the CCCWSL site.

Section 2 presents the results of monitoring during the period under review, including scientific and technical data.

Section 3 discusses the results, their interpretations, and their significance for the environment.

Section 4 presents recommendations to be implemented in the 2021-2022 monitoring year.

A glossary of common abbreviations and scientific terms, and a bibliography, are presented at the end of the report.

1.1.3 The Resource Management Act 1991 and monitoring

The RMA primarily addresses environmental 'effects' which are defined as positive or adverse, temporary or permanent, past, present or future, or cumulative. Effects may arise in relation to:

- a. the neighbourhood or the wider community around an activity, and may include cultural and socialeconomic effects;
- b. physical effects on the locality, including landscape, amenity and visual effects;
- c. ecosystems, including effects on plants, animals, or habitats, whether aquatic or terrestrial;
- d. natural and physical resources having special significance (for example recreational, cultural, or aesthetic); and
- e. risks to the neighbourhood or environment.

In drafting and reviewing conditions on discharge permits, and in implementing monitoring programmes, the Council is recognising the comprehensive meaning of 'effects' in as much as is appropriate for each activity. Monitoring programmes are not only based on existing permit conditions, but also on the obligations of the RMA to assess the effects of the exercise of consents. In accordance with Section 35 of the RMA, the Council undertakes compliance monitoring for consents and rules in regional plans, and maintains an overview of the performance of resource users and consent holders. Compliance monitoring, including both activity and impact monitoring, enables the Council to continually re-evaluate its approach and that of consent holders to resource management and, ultimately, through the refinement of methods and considered responsible resource utilisation, to move closer to achieving sustainable development of the region's resources.

1.1.4 Evaluation of environmental and administrative performance

Besides discussing the various details of the performance and extent of compliance by CCCWSL, this report also assigns them a rating for their environmental and administrative performance during the period under review.

Environmental performance is concerned with <u>actual or likely effects</u> on the receiving environment from the activities during the monitoring year. Administrative performance is concerned with CCCWSL's approach to demonstrating consent compliance <u>in site operations and management</u> including the timely provision of information to Council (such as contingency plans and water take data) in accordance with consent conditions.

Events that were beyond the control of the consent holder <u>and</u> unforeseeable (that is a defence under the provisions of the RMA can be established) may be excluded with regard to the performance rating applied. For example loss of data due to a flood destroying deployed field equipment.

The categories used by the Council for this monitoring period, and their interpretation, are as follows:

Environmental Performance

High: No or inconsequential (short-term duration, less than minor in severity) breaches of consent or regional plan parameters resulting from the activity; no adverse effects of significance noted or likely in the receiving environment. The Council did not record any verified unauthorised incidents involving environmental impacts and was not obliged to issue any abatement notices or infringement notices in relation to such impacts.

Good: Likely or actual adverse effects of activities on the receiving environment were negligible or minor at most. There were some such issues noted during monitoring, from self-reports, or during investigations of incidents reported to the Council by a third party but these items were not critical, and follow-up inspections showed they have been dealt with. These minor issues were resolved positively, co-operatively, and quickly. The Council was not obliged to issue any abatement notices or infringement notices in relation to the minor non-compliant effects; however abatement notices may have been issued to mitigate an identified potential for an environmental effect to occur.

For example:

- High suspended solid values recorded in discharge samples, however the discharge was to land or to receiving waters that were in high flow at the time;
- Strong odour beyond boundary but no residential properties or other recipient nearby.

Improvement required: Likely or actual adverse effects of activities on the receiving environment were more than minor, but not substantial. There were some issues noted during monitoring, from self-reports, or during investigations of incidents reported to the Council by a third party. Cumulative

adverse effects of a persistent minor non-compliant activity could elevate a minor issue to this level. Abatement notices and infringement notices may have been issued in respect of effects.

Poor: Likely or actual adverse effects of activities on the receiving environment were significant. There were some items noted during monitoring, from self-reports, or during investigations of incidents reported to the Council by a third party. Cumulative adverse effects of a persistent moderate non-compliant activity could elevate an 'improvement required' issue to this level. Typically there were grounds for either a prosecution or an infringement notice in respect of effects.

Administrative performance

High: The administrative requirements of the resource consents were met, or any failure to do this had trivial consequences and were addressed promptly and co-operatively.

Good: Perhaps some administrative requirements of the resource consents were not met at a particular time, however this was addressed without repeated interventions from the Council staff. Alternatively adequate reason was provided for matters such as the no or late provision of information, interpretation of 'best practical option' for avoiding potential effects, etc.

Improvement required: Repeated interventions to meet the administrative requirements of the resource consents were made by Council staff. These matters took some time to resolve, or remained unresolved at the end of the period under review. The Council may have issued an abatement notice to attain compliance.

Poor: Material failings to meet the administrative requirements of the resource consents. Significant intervention by the Council was required. Typically there were grounds for an infringement notice.

For reference, in the 2020-2021 year, consent holders were found to achieve a high level of environmental performance and compliance for 86% of the consents monitored through the Taranaki tailored monitoring programmes, while for another 11% of the consents, a good level of environmental performance and compliance was achieved.²

1.2 Process description

Cold Creek Community Water Supply Ltd (CCCWSL) covers 7,700 ha. It supplies about 15 dairy farms, 20,000 cows, 350 people and a number of smaller farms (Figure 1). Water is abstracted from the Cold Creek via gravity fed intake screen on a weir (Photo 1). The water is passed to a treatment plant where it is filtered and then chlorinated. The sand filter is backwashed approximately every nine hours to settling ponds that discharge back into Cold Creek. Water usage includes dairy shed operations, stock watering, and domestic use.

² The Council has used these compliance grading criteria for more than 17 years. They align closely with the 4 compliance grades in the MfE Best Practice Guidelines for Compliance, Monitoring and Enforcement, 2018

-

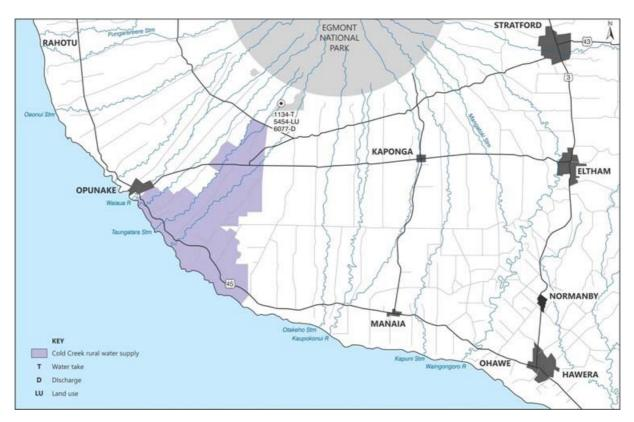


Figure 1 CCCWSL's water service area



Photo 1 CCCWSL's weir and intake screen

1.3 Resource consents

CCCWSL holds three resource consents the details of which are summarised in the table below. Summaries of the conditions attached to each permit are set out in Section 3 of this report.

A summary of the various consent types issued by the Council is included in Appendix I, as are copies of all permits held by CCCWSL during the period under review.

Table 1 Resource consents held by CCCWSL

Consent number	Purpose	Granted	Review	Expires	
Water abstr	action permit				
1134-3.2	To take water from Cold Creek to supply the Cold Creek Water Supply Scheme	Dec 2015	June 2024	June 2030	
Water disch	arge permit				
6077-2.0	To discharge filter backwash water and stormwater from the Cold Creek water treatment plant into the Cold Creek	June 2018	June 2022	June 2030	
Land use pe	Land use permit				
5454-2.0	To dam water with a weir and water intake structure in the Cold Creek for water abstraction purposes	June 2018	June 2022	June 2030	

1.4 Monitoring programme

1.4.1 Introduction

Section 35 of the RMA sets obligations upon the Council to gather information, monitor and conduct research on the exercise of resource consents within the Taranaki region. The Council is also required to assess the effects arising from the exercising of these consents and report upon them.

The Council may therefore make and record measurements of physical and chemical parameters, take samples for analysis, carry out surveys and inspections, conduct investigations and seek information from consent holders.

The monitoring programme for the CCCWSL site consisted of five primary components.

1.4.2 Programme liaison and management

There is generally a significant investment of time and resources by the Council in:

- ongoing liaison with resource consent holders over consent conditions and their interpretation and application;
- discussion over monitoring requirements;
- preparation for any consent reviews, renewals or new consent applications;
- advice on the Council's environmental management strategies and content of regional plans; and
- consultation on associated matters.

1.4.3 Site inspections

The CCCWSL site was visited on one occasion to conduct an annual inspection. With regard to consents for the abstraction of or discharge to water, the main points of interest were plant processes with potential or actual discharges to receiving watercourses, including contaminated stormwater and process wastewaters. Sources of data being collected by CCCWSL were identified and accessed, so that performance in respect of operation, internal monitoring, and supervision could be reviewed by the Council. The neighbourhood was surveyed for environmental effects.

1.4.4 Review of data supplied by CCCWSL

Abstraction, river flow and water usage data supplied by CCCWSL via telemetry was audited and reviewed by Council staff.

1.4.5 Biomonitoring surveys

Two three-site macroinvertebrate surveys were undertaken to assess the impact of the water abstraction discharges in the reticulated supply area.

Electric fishing surveys are completed triennially and this is next due to be undertaken in the 2021-2022 monitoring period.

1.4.6 Hydrological inspections

Hydrological inspections of the site were undertaken to check CCCWSL's stage recording equipment. During two of these inspections, gaugings were undertaken to determine the flow in Cold Creek to maintain a rating curve.

2 Results

2.1 Annual inspection

The site was visited on 27 April 2021. The abstraction rate (149 m³/h) and staff gauge (0.325) matched telemetered data received by the Council. A sample was collected of the discharge to the stream from pond one. The weir was checked and no issues were noted. The intake was screened and the fish pass appeared to be working effectively. No erosion or scour was noted on the stream bed around the structure.

2.2 Discharge and receiving water monitoring

One discharge sample was collected during the monitoring period.

Table 2 Results of CCCWSL filter backwash discharge (site STW002066)

Parameter	Free Chlorine	рН	Suspended solids	Turbidity
Units	g/m³	рН	g/m³	FNU
27 April 2021	-	7.4	< 3	1.7
Consent limit	0.1	6-9	20	-

The discharge was found to be compliant with consent limits and no visual effects were noted in the receiving environment.

CCCWSL undertook self-monitoring of their backwash discharge into the Cold Creek. The results, given in Table 3, show that CCCWSL were compliant throughout the monitoring year for suspended solids, pH and free available chlorine.

Table 3 CCCWSL backwash self-monitoring discharge sampling

Date	Suspended solids g/m³	рН	Free available chlorine g/m³
6-Aug-20	<5	7.5	0.05
10-Sep-21	6	7.1	<0.04
8-Oct-20	<5	7.2	0.07
20-Nov-20	<5	7.3	<0.04
16-Dec-20	6	6.9	<0.04
29-Jan-21	10	7.3	<0.10
12-Feb-21	5	7.8	<0.05
9-Mar-21	<5	7.6	<0.05
18-Mar-21	8	7.2	<0.04
7-Apr-21	<5	7.2	0.07
3-May-21	11	7.2	<0.04
4-Jun-21	6	7.2	<0.04
Consent limits	20	6-9	0.1

2.3 Results of abstraction and residual flow monitoring

CCCWSL collected water abstraction and Cold Creek flow data. This data was telemetered to the Council and reviewed for compliance. During the period under review CCCWSL provided a data set of abstraction rates

and was found to comply with the normal operational abstraction limit of 69 L/s for 99% of the monitoring period.

2.4 Hydrological inspections

CCCWSL provides telemetered river level data via a PT and fixed staff gauge in the stream.

During two hydrological inspections Cold Creek was gauged to maintain a ratings curve to determine residual flow (as required by consent conditions).

When the flow in Cold Creek immediately downstream of the intake point is less than 209 L/s, consent conditions require that the taking of water shall be restricted to the minimum amount necessary to maintain the health and welfare of people and animals (i.e. garden watering and other non-essential uses are prohibited). During the monitoring period the residual flow did not drop below the 209 L/s conservation trigger.

2.5 Biomonitoring surveys

Council undertook two, three-site, macroinvertebrate surveys to assess the potential effects on stream aquatic communities as result of CCCWSL's abstractions, structures and discharges.

The Council's 'kick-sampling' technique was used at three sites on 4 November 2020 and 2 February 2021 to collect streambed macroinvertebrates from the Cold Stream in relation to the Cold Creek Water Supply Scheme. This provided data to assess any potential impacts the consented water abstraction and water treatment plant discharges may have had on the macroinvertebrate communities of this stream. Samples were processed to provide number of taxa (richness), MCI, and SQMCI scores for each site.

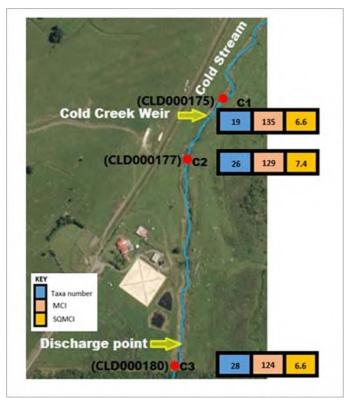
The MCI is a measure of the overall sensitivity of the macroinvertebrate community to the effects of organic pollution in stony streams. It is based on the presence/absence of taxa with varying degrees of sensitivity to environmental conditions. The SQMCI takes into account taxa abundances as well as sensitivity to pollution. Significant differences in either the taxa richness, MCI or the SQMCI between sites may indicate the degree of adverse effects (if any) of the discharges or abstraction being monitored. The abstraction of surface water, particularly for extended periods of time, may result in significant adverse effects on the macroinvertebrate communities living within a waterbody by potentially reducing flow velocities, wetted habitat area, and dissolved oxygen levels and increasing stream temperature, periphyton abundance, macrophytes, pH, and deposited sediment.

2.5.1 4 November 2020

Taxa richness was moderate to high at the three sites surveyed in the Cold Stream (Figure 2). Site 1 recorded the lowest taxa richness for the site to date, while sites C2 and C3 recorded numbers of taxa that were within the previously recorded ranges. The macroinvertebrate communities comprised high proportions of 'sensitive' taxa and were numerically dominated by 'sensitive' taxa, which reflected the cool, stony nature of the stream located in the upper mid-reaches of the catchment.

MCI values recorded in the Cold Stream were reflective of 'very good' macroinvertebrate health. MCI scores decreased in a downstream direction, with the MCI score recorded at site C1 significantly higher than that recorded downstream at site C3. This significant decrease may be associated with the water treatment plant discharge, however, given that there were no significant differences in MCI scores between sites C2 and C3, and no significant differences in SQMCI scores between the three sites surveyed, there was overall no strong evidence that discharge to the Cold Stream had significantly affected the freshwater macroinvertebrate communities at site C3.

The SQMCI score recorded at site C2 was indicative of 'excellent' macroinvertebrate health, while the SQMCI scores recorded at sites C1 and C3 were indicative of 'very good' health. All three sites recorded SQMCI scores that were significantly higher than those recorded by the previous survey.



Figure[HG1] 2 Location of biomonitoring sites in the Cold Stream in relation to the Cold Creek water supply scheme with taxa number, MCI scores and SQMCI scores for each site, November 2020

2.5.2 2 February 2021

Taxa richness was moderate at the three sites surveyed in the Cold Stream (Figure 3). All sites recorded numbers of taxa that were within the previously recorded ranges however were lower in comparison to site medians.

MCI values recorded in the Cold Stream were reflective of 'very good' macroinvertebrate health. MCI scores decreased in a downstream direction, with the MCI score recorded at site C3, a substantial 10 units lower than that recorded upstream at site C1. SQMCI scores were reflective of 'very good' macroinvertebrate community health at all three sites. SQMCI scores decreased in a downstream direction, however were not significantly different from one another.

Given that there were no significant differences in MCI or SQMCI scores between all three sites, overall there was no strong evidence that water abstraction from the Cold Stream or discharge to the Cold Stream had significantly affected the freshwater macroinvertebrate communities of this stream.

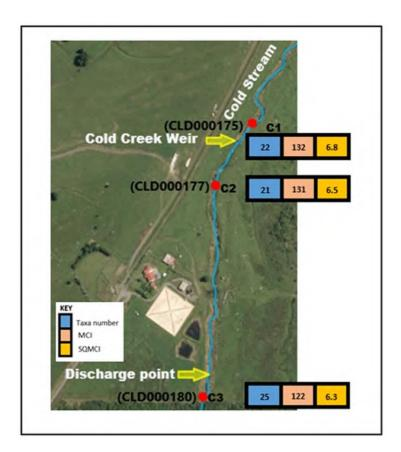


Figure 3 Location of biomonitoring sites in the Cold Stream in relation to the Cold Creek water supply scheme with taxa number, MCI scores and SQMCI scores for each site, February 2021

2.6 Incidents, investigations, and interventions

The monitoring programme for the year was based on what was considered to be an appropriate level of monitoring, review of data, and liaison with CCCWSL. During the year matters may arise which require additional activity by the Council, for example provision of advice and information, or investigation of potential or actual causes of non-compliance or failure to maintain good practices. A pro-active approach, that in the first instance avoids issues occurring, is favoured.

For all significant compliance issues, as well as complaints from the public, the Council maintains a database record. The record includes events where the individual/organisation concerned has itself notified the Council. Details of any investigation and corrective action taken are recorded for non-compliant events.

Complaints may be alleged to be associated with a particular site. If there is potentially an issue of legal liability, the Council must be able to prove by investigation that the identified individual/organisation is indeed the source of the incident (or that the allegation cannot be proven).

In the 2020-2021 period, the Council was not required to undertake significant additional investigations and interventions, or record incidents, in association with CCCWSL's conditions in resource consents or provisions in Regional Plans.

3 Discussion

3.1 Discussion of site performance

No issues were noted with the weir, intake or fish pass and the discharge ponds appeared to be functioning well.

Abstraction data was telemeted to Council and discharge sampling data was received.

During the 2020-2021 monitoring period CCCWSL undertook several measures to minimise leaks and promote water conservation. This included upgrades to the hard drives responsible for SCADA and monitoring information and storage. CCCWSL also investigated the use of IoT technology to allow consumers individual online monitoring of their personal supply, it is intended that this be rolled out to higher use consumers first. Due to concerns over leaks in one area of the mains reticulation approximately 600 m of 225 mm PVC pipe was replaced with thicker walled HDPE pipe.

3.2 Environmental effects of exercise of consents

No effects as a result of abstraction or discharges were noted during the annual inspection. The intake and fish pass were maintained in manner that provided for fish passage.

The results of the biomonitoring surveys found no evidence of effects as a result of discharges, structures or water abstraction.

3.3 Evaluation of performance

A tabular summary of the CCCWSL compliance record for the year under review is set out in Table 4, Table 5, and Table 6.

Table 4 Summary of performance for Consent 1134-3.2

Pui	Purpose: To take water from Cold Creek to supply the Cold Creek Water Supply Scheme				
	Condition requirement	Means of monitoring during period under review	Compliance achieved?		
1.	Rate of abstraction during normal operations shall not exceed 69 L/s	Review of abstraction data	99% compliance		
2.	Criteria and requirements for taking above 69 L/s	Not exercised	N/A		
3.	Measure and record abstraction, stream flow, and reservoir level	Data received	Yes		
4.	Suitable format for water records	Records received	Yes		
5.	Measurements transmitted in 'real time' to Council	Data received	Yes		
6.	Documentation to show water measuring and recording equipment installed and operational	Meter and logger documents received	Yes		

Condition	n requirement	Means of monitoring during period under review	Compliance achieved?
7. Notification equipment	to Council of failure	Liaison with consent holder	Yes
_	and recording to be accessible	Inspection	Yes
	on abstraction pelow 209 L/s	Liaison with consent holder	Yes
10. Intake scree	ened	Inspection	Yes
11. Best practic	able option to	Inspections and liaison with consent holder	Yes
•	ually on efficient eak detection and	Report received	Yes
13. Review pro	vision	Next option for review in June 2024	N/A
Overall assessm of this consent	High High		

N/A = not applicable

Table 5 Summary of performance for Consent 5454-2.0

Purpose: To erect, place, use and maintain a water intake structure on the bed of Cold Creek in the Taungatara Catchment for water abstraction purposes					
	Condition requirement	Means of monitoring during period under review	Compliance achieved?		
1.	Maintain the weir so that it remains fit for purpose	Inspection	Yes		
2.	Minimise riverbed disturbance and reinstate areas disturbed	Inspection	Yes		
3.	No obstruction of fish passage	Inspection	Yes		
4.	Review provision	Next option for review in June 2022, recommendation attached in section 3.6	N/A		
	erall assessment of consent com pect of this consent	High			
Ov	erall assessment of administrativ	e performance in respect of this consent	High		

N/A = not applicable

Table 6 Summary of performance for Consent 6077-2

Purpose: To discharge filter backwash water and supernatant from the Cold Creek WTP into the Cold Creek				
	Condition requirement	Means of monitoring during period under review	Compliance achieved?	
1.	Best practicable option to prevent or minimise adverse effects	Inspection	Yes	
2.	Limit on discharge rate	Inspection	Yes	
3.	Discharge not to cause certain effects in the receiving waters	Inspection and biomonitoring	Yes	
4.	Limits on chlorine, suspended solids and pH in discharge	Sampling and self-monitoring	Yes	
5.	Monthly discharge sampling with limits on chlorine, suspended solids and pH	Monthly sampling data received	Yes	
6.	Notify council of any changes to processes or operations	No changes made	Yes	
7.	Review provision	Next option for review in June 2022, recommendation attached in section 3.6	N/A	
thi	Overall assessment of consent compliance and environmental performance in respect of this consent Overall assessment of administrative performance in respect of this consent			

During the year, CCCWSL demonstrated an overall high level of both environmental performance and administrative compliance with the resource consents as defined in Section 1.1.4.

3.4 Recommendations from the 2019-2020 Annual Report

In the 2019-2020 Annual Report, it was recommended:

- 1. THAT in the first instance, monitoring of consented activities at CCCWSL in the 2020-2021 year continue at the same level as in 2019-2020 with the exception of a reduction in biomonitoring by reducing the number of biomonitoring sites in the macroinvertebrate surveys from eight to three.
- 2. THAT should there be issues with environmental or administrative performance in 2020-2021, monitoring may be adjusted to reflect any additional investigation or intervention as found necessary.
- 3. THAT the option for a review of resource consent in June 2021, as set out in condition 13 of the consent, not be exercised, on the grounds that the current conditions are adequate to deal with any adverse effects on the environment arising from the exercise of the consents.

Recommendations one and three were implemented, while it was not considered necessary to carry out additional investigations or monitoring as per recommendation two.

3.5 Alterations to monitoring programmes for 2021-2022

In designing and implementing the monitoring programmes for air/water discharges in the region, the Council has taken into account:

- the extent of information already made available through monitoring or other means to date;
- its relevance under the RMA;
- the Council's obligations to monitor consented activities and their effects under the RMA;
- the record of administrative and environmental performances of the consent holder; and
- · reporting to the regional community.

The Council also takes into account the scope of assessments required at the time of renewal of permits, and the need to maintain a sound understanding of industrial processes within Taranaki exercising resource consents.

There are no planned changes for the 2021-2022 monitoring programme.

It should be noted that the proposed programme represents a reasonable and risk-based level of monitoring for the site in question. The Council reserves the right to subsequently adjust the programme from that initially prepared, should the need arise if potential or actual non-compliance is determined at any time during 2021-2022.

3.6 Exercise of optional review of consent

Resource consents 5454-2 and 6077-2 provide for an optional review of the consent in June 2022. Conditions four and eight, respectively, allow the Council to review the consent, for the purpose of ensuring that the conditions are adequate to deal with any adverse effects on the environment.

Based on the results of monitoring in the year under review, and in previous years as set out in earlier annual compliance monitoring reports, it is considered that there are no grounds that require a review to be pursued.

4 Recommendations

- 1. THAT in the first instance, monitoring of consented activities at CCCWSL in the 2021-2022 year continue at the same level as in 2020-2021.
- 2. THAT should there be issues with environmental or administrative performance in 2021-2022, monitoring may be adjusted to reflect any additional investigation or intervention as found necessary.
- 3. THAT the option for a review of resource consents 5454-2 and 6077-2 in June 2022, as set out in conditions of the consents, not be exercised, on the grounds that the current conditions are adequate.

Glossary of common terms and abbreviations

The following abbreviations and terms may be used within this report:

Biomonitoring Assessing the health of the environment using aquatic organisms.

Conductivity Conductivity, an indication of the level of dissolved salts in a sample, usually

measured at 25°C and expressed in µS/cm.

DO Dissolved oxygen.

DRP Dissolved reactive phosphorus.

FNU Formazin nephelometric units, a measure of the turbidity of water.

Fresh Elevated flow in a stream, such as after heavy rainfall.

g/m³ Grams per cubic metre, and equivalent to milligrams per litre (mg/L). In water, this is

also equivalent to parts per million (ppm), but the same does not apply to gaseous

mixtures.

Incident An event that is alleged or is found to have occurred that may have actual or

> potential environmental consequences or may involve non-compliance with a consent or rule in a regional plan. Registration of an incident by the Council does

not automatically mean such an outcome had actually occurred.

Intervention Action/s taken by Council to instruct or direct actions be taken to avoid or reduce

the likelihood of an incident occurring.

Investigation Action taken by Council to establish what were the circumstances/events

surrounding an incident including any allegations of an incident.

Incident register The incident register contains a list of events recorded by the Council on the basis

that they may have the potential or actual environmental consequences that may

represent a breach of a consent or provision in a Regional Plan.

L/s Litres per second. m^2

MCI Macroinvertebrate community index; a numerical indication of the state of biological

life in a stream that takes into account the sensitivity of the taxa present to organic

pollution in stony habitats.

Square Metres.

Mixing zone The zone below a discharge point where the discharge is not fully mixed with the

receiving environment. For a stream, conventionally taken as a length equivalent to

7 times the width of the stream at the discharge point.

μS/cm Microsiemens per centimetre.

NTU Nephelometric Turbidity Unit, a measure of the turbidity of water.

рН A numerical system for measuring acidity in solutions, with 7 as neutral. Numbers

> lower than 7 are increasingly acidic and higher than 7 are increasingly alkaline. The scale is logarithmic i.e. a change of 1 represents a ten-fold change in strength. For

example, a pH of 4 is ten times more acidic than a pH of 5.

Pressure

transducer (PT) Device for measuring water depth.

Physicochemical Measurement of both physical properties (e.g. temperature, clarity, density) and

chemical determinants (e.g. metals and nutrients) to characterise the state of an

environment.

Resource consent Refer Section 87 of the RMA. Resource consents include land use consents (refer

Sections 9 and 13 of the RMA), coastal permits (Sections 12, 14 and 15), water

permits (Section 14) and discharge permits (Section 15).

RMA Resource Management Act 1991 and including all subsequent amendments.

SS Suspended solids.

Supernatant The liquid lying above a solid residue after crystallisation; precipitation

centrifugation; or other process.

SQMCI Semi quantitative macroinvertebrate community index.

Temp Temperature, measured in °C (degrees Celsius).

Turb Turbidity, expressed in NTU or FNU.

For further information on analytical methods, contact a Science Services Manager.

Bibliography and references

- Ministry for the Environment. 2018. Best Practice Guidelines for Compliance, Monitoring and Enforcement under the Resource Management Act 1991. Wellington: Ministry for the Environment.
- Taranaki Regional Council (May 2021): Biomonitoring of the Cold Stream in relation to the Cold Creek Water Supply Scheme, February 2021. Internal Memorandum BZ152.
- Taranaki Regional Council (December 2020): *Biomonitoring of the Cold Stream in relation to the Cold Creek Water Supply Scheme, November 2020.* Internal Memorandum BZ141.
- Taranaki Regional Council (2021): Cold Creek Community Water Supply Ltd Programme Annual Report 2019-2020. Technical Report 2020-65.
- Taranaki Regional Council (2019): Cold Creek Community Water Supply Ltd Programme Annual Report 2018-2019. Technical Report 2019-44.
- Taranaki Regional Council (2018): *Cold Creek Community Water Supply Ltd Programme Annual Report 2017-2018*. Technical Report 2018-48.
- Taranaki Regional Council (2017): South Taranaki Water Supplies Monitoring Programme Annual Report 2016-2017. Technical Report 2017-17.
- Taranaki Regional Council (2016): South Taranaki Water Supplies Monitoring Programme Annual Report 2015-2016. Technical Report 2015-103.
- Taranaki Regional Council (2015): South Taranaki Water Supplies Monitoring Programme Annual Report 2014-2015. Technical Report 2015-69.
- Taranaki Regional Council (2014): South Taranaki Water Supplies Monitoring Programme Annual Report 2013-2014. Technical Report 2014-121.
- Taranaki Regional Council (2013): South Taranaki Water Supplies Monitoring Programme Annual Report 2012-2013. Technical Report 2013-65.
- Taranaki Regional Council (2012): South Taranaki Water Supplies Monitoring Programme Annual Report 2011-2012. Technical Report 2012-78.
- Taranaki Regional Council (2011): South Taranaki Water Supplies Monitoring Programme Annual Report 2010-2011. Technical Report 2011-42.
- Taranaki Regional Council (2010): South Taranaki Water Supplies Monitoring Programme Annual Report 2009-2010. Technical Report 2010-53.
- Taranaki Regional Council (2010): South Taranaki Water Supplies Monitoring Programme Annual Report 2008-2009. Technical Report 2009-84.
- Taranaki Regional Council (2008): South Taranaki District Water Supply Plants Monitoring Programme Biennial Report 2006-2008. Technical Report 2008-85.
- Taranaki Regional Council (2006): South Taranaki District Water Supply Plants and Structures Monitoring Programme Annual Report 2005-2006. Technical Report 2006-22.

- Taranaki Regional Council (2005): South Taranaki District Water Supply Plants and Structures Monitoring Programme Annual Report 2004-2005. Technical Report 2005-54.
- Taranaki Regional Council (2004): South Taranaki District Council Water Supply Plants and Structures Monitoring Programme Annual Report 2003-2004. Technical Report 2004-09.
- Taranaki Regional Council (2003): *South Taranaki District Council Water Supply Plants and Structures Monitoring Programme Annual Report 2002-2003*. Technical Report 2003-69.
- Taranaki Regional Council (2002): South Taranaki District Council Water Supply Plants and Structures Monitoring Programme Annual Report 2001-2002. Technical Report 2002-64.
- Taranaki Regional Council (2001): South Taranaki District Council Water Supply Plants and Structures Monitoring Programme Annual Report 2000-2001. Technical Report 2001-65.

Appendix I

Resource consents held by CCCWSL

(For a copy of the signed resource consent please contact the TRC Consents department)

Water abstraction permits

Section 14 of the RMA stipulates that no person may take, use, dam or divert any water, unless the activity is expressly allowed for by a resource consent or a rule in a regional plan, or it falls within some particular categories set out in Section 14. Permits authorising the abstraction of water are issued by the Council under Section 87(d) of the RMA.

Water discharge permits

Section 15(1)(a) of the RMA stipulates that no person may discharge any contaminant into water, unless the activity is expressly allowed for by a resource consent or a rule in a regional plan, or by national regulations. Permits authorising discharges to water are issued by the Council under Section 87(e) of the RMA.

Air discharge permits

Section 15(1)(c) of the RMA stipulates that no person may discharge any contaminant from any industrial or trade premises into air, unless the activity is expressly allowed for by a resource consent, a rule in a regional plan, or by national regulations. Permits authorising discharges to air are issued by the Council under Section 87(e) of the RMA.

Discharges of wastes to land

Sections 15(1)(b) and (d) of the RMA stipulate that no person may discharge any contaminant onto land if it may then enter water, or from any industrial or trade premises onto land under any circumstances, unless the activity is expressly allowed for by a resource consent, a rule in a regional plan, or by national regulations. Permits authorising the discharge of wastes to land are issued by the Council under Section 87(e) of the RMA.

Land use permits

Section 13(1)(a) of the RMA stipulates that no person may in relation to the bed of any lake or river use, erect, reconstruct, place, alter, extend, remove, or demolish any structure or part of any structure in, on, under, or over the bed, unless the activity is expressly allowed for by a resource consent, a rule in a regional plan, or by national regulations. Land use permits are issued by the Council under Section 87(a) of the RMA.

Coastal permits

Section 12(1)(b) of the RMA stipulates that no person may erect, reconstruct, place, alter, extend, remove, or demolish any structure that is fixed in, on, under, or over any foreshore or seabed, unless the activity is expressly allowed for by a resource consent, a rule in a regional plan, or by national regulations. Coastal permits are issued by the Council under Section 87(c) of the RMA.

Water Permit Pursuant to the Resource Management Act 1991 a resource consent is hereby granted by the Taranaki Regional Council

Name of Cold Creek Community Water Supply Limited

Consent Holder: 2 Havelock Street

Opunake 4616

Decision Date

(Change):

3 December 2015

Commencement Date

(Change):

14 January 2016 (Granted Date: 10 July 2013)

Conditions of Consent

Consent Granted: To take water from Cold Stream to supply the Cold Creek

Water Supply Scheme

Expiry Date: 1 June 2030

Review Date(s): June 2018, June 2021, June 2024, June 2027

Site Location: 620 Kiri Road, Opunake

Legal Description: Pt Secs 4 & 5 Blk V Kaupokonui SD (Site of take)

Grid Reference (NZTM) 1686870E-5639970N

Catchment: Taungatara

Tributary: Cold Stream

For General, Standard and Special conditions pertaining to this consent please see reverse side of this document

Page 1 of 4

General condition

a. The consent holder shall pay to the Taranaki Regional Council all the administration, monitoring and supervision costs of this consent, fixed in accordance with section 36 of the Resource Management Act 1991.

Special conditions

- 1. Subject to condition 2 below the rate of taking shall not exceed 69 litres per second.
- 2. The rate of taking may be higher than 69 litres per second over specific 14 day periods provided that:
 - (a) due to unusually high demand resulting from extreme weather conditions, the consent holder can not maintain the reservoir above 80% full while taking at a rate of 69 litres per second;
 - (b) the rate of taking is the minimum necessary maintain the reservoir above 80% full;
 - (c) the rate of taking does not exceed 79 litres per second;
 - (d) before taking water under this condition the consent holder advises the Chief Executive, Taranaki Regional Council, Te Korowai o Ngāruahine Trust and Fish and Game New Zealand of the date that the specific 14 day period will commence; and
 - (e) the advice given in accordance with (d) above includes specific information about water demand and weather conditions supporting the need for the additional water.

The advice required by this condition shall be given by email to worknotification@trc.govt.nz and to an email address as advised to the consent holder by each of Te Korowai o Ngāruahine Trust and Fish and Game New Zealand.

3. The consent holder shall:

- (a) measure and record, using a tamper-proof device, the volume of water taken at intervals not exceeding 15 minutes to an accuracy of \pm 5%; and
- (b) determine the flow in Cold Stream immediately downstream of the intake at intervals not exceeding 15 minutes to an accuracy of \pm 10%;
- (c) measure and record the reservoir level in a form that enables the Chief Executive, Taranaki Regional Council to determine compliance with conditions 2(a) and 2(b) above

Note: Water meters and dataloggers must be installed, and regularly maintained, in accordance with manufacturer's specifications in order to ensure that they meet the required accuracy. Even with proper maintenance water meters and dataloggers have a limited lifespan.

4. The records of water taken shall:

- (a) be in a format that, in the opinion of the Chief Executive, Taranaki Regional Council, is suitable for auditing; and
- (b) specifically record the water taken as 'zero' when no water is taken.

- 5. The measurements made in accordance with condition 3, in a format to be advised by the Chief Executive, Taranaki Regional Council, shall be transmitted to the Taranaki Regional Council's computer system to maintain a 'real time' record of the water taken and the flow immediately downstream of the intake.
- 6. The consent holder shall provide the Chief Executive, Taranaki Regional Council with a document from a suitably qualified person certifying that water measuring and recording equipment required by the conditions of this consent ('the equipment'):
 - (a) has been installed in accordance with the manufacturer's specifications and/or current industry standards;
 - (b) is being operated and maintained in accordance with the manufacturer's specifications and/or current industry standards; and/or
 - (c) has been tested and shown to be operating to an accuracy of \pm 5%.

The documentation shall be provided:

- (i) within 30 days of the installation of a water meter or datalogger;
- (ii) at other times when reasonable notice is given and the Chief Executive, Taranaki Regional Council has reasonable evidence that the equipment may not be functioning as required by this consent; and
- (iii) no less frequently than once every five years.
- 7. If any measuring or recording equipment breaks down, or for any reason is not operational, the consent holder shall advise the Chief Executive, Taranaki Regional Council immediately. Any repairs or maintenance to this equipment must be undertaken by a suitably qualified person.
- 8. All measuring and recording equipment required by the conditions of this consent ('the equipment') shall be accessible to Taranaki Regional Council officers at all reasonable times for inspection and/or data retrieval. In addition, the equipment shall be designed and installed so that Taranaki Regional Council officers can readily verify that it is accurately recording the required information.
- 9. When the flow in Cold Stream immediately downstream of the intake point is less than 209 litres/second, the taking of water shall be restricted to the minimum amount necessary to maintain the health and welfare of people and animals (i.e. garden water and other non-essential uses are prohibited).
- 10. The consent holder shall ensure that the intake is screened to avoid fish entering the intake or being trapped against the screen.
- 11. At all times the consent holder shall adopt the best practicable option to prevent or minimise any actual or likely adverse effect on the environment associated with the abstraction of water, including, but not limited to, the efficient and conservative use of water.

Consent 1134-3.2

- 12. The consent holder shall, on an annual basis, provide a report detailing:
 - the work done to detect and minimise leaks;
 - water use efficiency and conservation measures undertaken; and
 - water use benchmarking data for the region and how the area supplied by this consent supplied compare.

The report(s) shall be provided to the Chief Executive, Taranaki Regional Council before 31 August each year and cover the previous 1 July to 30 June period.

13. In accordance with section 128 and section 129 of the Resource Management Act 1991, the Taranaki Regional Council may serve notice of its intention to review, amend, delete or add to the conditions of this resource consent by giving notice of review during the months of June 2018 and/or June 2021 and/or June 2024 and/or June 2027, for the purpose of ensuring that the conditions are adequate to deal with any adverse effects on the environment arising from the exercise of this resource consent, which were either not foreseen at the time the application was considered or which it was not appropriate to deal with at the time.

Signed at Stratford on 3 December 2015

For and on behalf of Taranaki Regional Council

A D McLay

Director - Resource Management

Land Use Consent Pursuant to the Resource Management Act 1991 a resource consent is hereby granted by the Taranaki Regional Council

Name of Cold Creek Community Water Supply Limited

Consent Holder: 2 Havelock Street

Opunake 4616

Decision Date: 7 June 2018

Commencement Date: 7 June 2018

Conditions of Consent

Consent Granted: To dam water with a weir and water intake structure in the

Cold Stream for water abstraction purposes

Expiry Date: 1 June 2030

Review Date(s): June 2019 and at 3-yearly intervals thereafter

Site Location: 620 Kiri Road, Te Kiri

Grid Reference (NZTM) 1686868E-5639969N

Catchment: Taungatara

Tributary Cold Stream

For General, Standard and Special conditions pertaining to this consent please see reverse side of this document

General condition

a. The consent holder shall pay to the Taranaki Regional Council all the administration, monitoring and supervision costs of this consent, fixed in accordance with section 36 of the Resource Management Act 1991.

Special conditions

- 1. The consent holder shall maintain the weir so that it remains sound and fit for purpose.
- 2. The consent holder shall repair any erosion or scour of the river bed or banks caused by the weir and take reasonable steps to stop it recurring.
- 3. The weir shall not obstruct fish passage.
- 4. In accordance with section 128 and section 129 of the Resource Management Act 1991, the Taranaki Regional Council may serve notice of its intention to review, amend, delete or add to the conditions of this resource consent by giving notice of review during the month of June 2019 and at 3-yearly intervals thereafter, for the purpose of ensuring that the conditions are adequate to deal with any adverse effects on the environment arising from the exercise of this resource consent, which were either not foreseen at the time the application was considered or which it was not appropriate to deal with at the time.

For and on behalf of

Signed at Stratford on 7 June 2018

Taranaki Regional Council
A D McLay
Director - Resource Management

Discharge Permit Pursuant to the Resource Management Act 1991 a resource consent is hereby granted by the Taranaki Regional Council

Name of Cold Creek Community Water Supply Limited

Consent Holder: 2 Havelock Street

Opunake 4616

Decision Date: 7 June 2018

Commencement Date: 7 June 2018

Conditions of Consent

Consent Granted: To discharge filter backwash water and stormwater from the

Cold Creek water treatment plant into the Cold Stream

Expiry Date: 1 June 2030

Review Date(s): June 2019 and at 3-yearly intervals thereafter

Site Location: 620 Kiri Road, Te Kiri

Grid Reference (NZTM) 1686820E-5639648N

Catchment: Taungatara

Tributary: Cold Stream

For General, Standard and Special conditions pertaining to this consent please see reverse side of this document

General condition

a. The consent holder shall pay to the Taranaki Regional Council all the administration, monitoring and supervision costs of this consent, fixed in accordance with section 36 of the Resource Management Act 1991.

Special conditions

- 1. The consent holder shall at all times adopt the best practicable option, as defined in section 2 of the Resource Management Act 1991, to prevent or minimise any actual or likely adverse effect on the environment associated with the discharge of contaminants from the site.
- 2. The discharge rate shall not exceed 60 cubic metres per day.
- 3. That after allowing for reasonable mixing, within a mixing zone extending 25 metres below the discharge point, the discharge shall not give rise to any of the following effects in the Cold Stream:
 - (a) the production of any conspicuous oil or grease films, scums or foams, or floatable or suspended materials;
 - (b) any conspicuous change in the colour or visual clarity;
 - (c) any emission of objectionable odour;
 - (d) the rendering of fresh water unsuitable for consumption by farm animals;
 - (e) any significant adverse effects on aquatic life, habitats, or ecology.
- 4. Constituents of the discharge shall meet the standards shown in the following table.

<u>Constituent</u>	<u>Standard</u>
pH	Within the range 6.0 to 9.0
suspended solids	Concentration not greater than 20 gm ⁻³
Free available chlorine	Concentration not greater than 0.1 gm ⁻³

- 5. The consent holder shall sample the discharge at least once per month. The sample shall be analysed for:
 - Suspended solids;
 - Free available chlorine; and
 - pH.

The results of the sampling shall be provided to the Chief Executive Taranaki Regional Council upon request.

6. The consent holder shall notify the Chief Executive, Taranaki Regional Council, prior to making any changes to the processes or operations undertaken at the site. Any such change shall then only occur following receipt of any necessary approval under the Resource Management Act, 1991. Notification shall include the consent number, a brief description of the activity consented and an assessment of the environmental effects of any changes, and be emailed to consents@trc.govt.nz.

Consent 6077-2.0

7. In accordance with section 128 and section 129 of the Resource Management Act 1991, the Taranaki Regional Council may serve notice of its intention to review, amend, delete or add to the conditions of this resource consent by giving notice of review during the month of June 2019 and at 3-yearly intervals thereafter, for the purpose of ensuring that the conditions are adequate to deal with any adverse effects on the environment arising from the exercise of this resource consent, which were either not foreseen at the time the application was considered or which it was not appropriate to deal with at the time.

Signed at Stratford on 7 June 2018

For and on behalf of Taranaki Regional Council

A D McLay Director - Resource Management