Ample Group Ltd Monitoring Programme Annual Report 2017-2018

Technical Report 2018-40

ISSN: 1178-1467 (Online) Document: 2099086 (Word) Document: 2120757 (Pdf) Taranaki Regional Council Private Bag 713 STRATFORD November 2018

# **Executive summary**

Ample Group Ltd (the Company) operate an abattoir and rendering plant, located on Mountain Road at Stratford, in the Kahouri Stream catchment, a tributary of the Patea River. The Company currently processes only beef. Wastewater is treated in a two pond system, which is either irrigated to land when conditions allow, or to the Kahouri Stream during high flow conditions. This report for the period July 2017 to June 2018 describes the monitoring programme implemented by the Taranaki Regional Council (the Council) to assess the Company's environmental and consent compliance performance during the period under review. The report also details the results of the monitoring undertaken and assesses the environmental effects of the Company's activities.

The Company holds six resource consents, which include a total of 92 conditions setting out the requirements that the Company must satisfy. The Company holds one consent to allow it to take and use water, two consents to discharge effluent and stormwater into the Kahouri Stream, two consents to discharge wastewater and degenerating product to land, and one consent to discharge emissions into the air at this site.

# During the monitoring period, Ample Group Ltd demonstrated an overall good level of environmental performance.

The Council's monitoring programme for the year under review included four inspections, eight water samples collected for physicochemical analysis, four hydrological gauging's and two, three site biomonitoring surveys.

As in previous years, the monitoring indicated that environmental performance was generally of a good standard. There were processes in place to minimise the contamination of stormwater and to minimise the generation of wastewater, but this could be further improved. Water abstraction levels were well within consent limits. The discharge of wastewater into the Kahouri Stream did not cause any recorded impact on the macroinvertebrate communities of this stream, and the impact on water quality was minimal. The irrigation of wastewater onto land could be improved, with more irrigation to land as opposed to wastewater discharged to the Kahouri Stream, and better rotation of paddocks to prevent excessive amounts of wastewater being discharged onto the same paddock. Water quality monitoring indicated an increase in unionised ammonia and ammoniacal nitrogen in the unnamed tributary as it flowed through the western paddocks, although not to the extent that would likely have an impact on the stream biota. This increase was likely due to the historical over application of nitrogen to these paddocks by a previous company. The rendering plant did not operate during the period under review and this has significantly reduced odour issues with no odour complaints related to the site. Furthermore, disposal of dead stock/material is being achieved by sending all material offsite as opposed to burying waste. This would lessen the potential for odour as well as reduce the possibility of groundwater contamination.

There were two incidents regarding non-compliance in respect of this consent holder during the period under review. The lack of verification and maintenance of a flow meter used to assess water abstraction and lack of records involving wastewater discharges and river levels. This prevented some or all of the assessment of several consent conditions. The causes behind these issues were investigated and an infringement notice against the Company was issued.

During the year, the Company demonstrated a good level of environmental performance but improvement was required for administrative performance with the resource consents.

For reference, in the 2017-2018 year, consent holders were found to achieve a high level of environmental performance and compliance for 76% of the consents monitored through the Taranaki tailored monitoring programmes, while for another 20% of the consents, a good level of environmental performance and compliance was achieved.

In terms of overall environmental and compliance performance by the consent holder, this report shows that the consent holder's performance remains at a good level for environmental performance but administrative performance has further deteriorated in the year under review.

This report includes recommendations for the 2018-2019 year.

# Table of contents

					Page		
1		Introductio	on		1		
	1.1	Complia	nce monito	ring programme reports and the Resource Management Act 1991	1		
		1.1.1	Introducti	on	1		
		1.1.1	Structure	of this report	1		
		1.1.2	The Resou	arce Management Act 1991 and monitoring	2		
		1.1.3	Evaluatior	n of environmental and administrative performance	2		
	1.2	Process	description		3		
	1.3	Resource	e consents		6		
		1.3.1	Water abs	straction permit	6		
		1.1.4	Water dise	charge permits	8		
		1.1.5	Air discha	rge permit	10		
		1.1.6	Discharge	s of wastes to land	11		
	1.4	Monitoring programme					
		1.4.1	Introducti	on	12		
		1.4.2	Programn	ne liaison and management	12		
		1.4.3	Site inspe	ctions	12		
		1.4.4	Chemical	sampling	13		
		1.4.5	Biomonito	oring surveys	13		
2		Results			14		
	2.1	Water			14		
		2.1.1	Inspectior	าร	14		
		2.1.2	Results of	abstraction and discharge monitoring	15		
			2.1.2.1	Irrigated effluent & wastewater discharge to Kahouri Stream	16		
		2.1.3	Provision	of consent holder data	18		
			2.1.3.1	Abstraction data	18		
			2.1.3.2	Irrigated wastewater	19		
			2.1.3.3	Discharge to the Kahouri Stream	21		
			2.1.3.4	Provision of management/contingency plans	23		
		2.1.4	Results of	receiving environment monitoring	23		
		1.1.7	Water che	emistry – Synoptic survey	25		
			1.1.7.1	Biological monitoring	28		
	2.2	Investiga	ations, inter	ventions, and incidents	30		

3		Discussion	32
	3.1	Discussion of site performance	32
	3.2	Environmental effects of exercise of consents	32
	3.3	Evaluation of performance	33
	3.4	Recommendations from the 2016-2017 Annual Report	41
	3.5	Alterations to monitoring programmes for 2018-2019	41
	3.6	Exercise of optional review of consent	41
4		Recommendations	43
Glossary of common terms and abbreviations			
Biblio	Bibliography and references		

Appendix I Resource consents held by Ample Group Ltd

Appendix II Biomonitoring reports

# List of tables

Table 1	Detail for those sites monitored for discharge or receiving environment water quality	15
Table 2	Chemical monitoring results for the irrigated wastewater (site I1) for the 2017-2018 monitoring period	16
Table 3	Chemical monitoring results for the wastewater discharged to the Kahouri Stream (I1) for the 2017-2018 monitoring period	ne 17
Table 4	Total volume of wastewater and total nitrogen applied to land during the reported period	20
Table 5	Paddock size and application depth statistics for the paddocks that received irrigated wastewater during the reported period	21
Table 6	Wastewater discharge parameters	21
Table 7	Sample results for some parameters from the Kahouri Stream upstream and downstream of the wastewater discharge.	f 24
Table 8	Summary of unauthorised incidents in the last sixteen monitoring years	30
Table 9	Summary of performance for consent 7662-1	33
Table 10	Summary of performance for consent 6570-1	35
Table 11	Summary of performance for consent 5221-2	36
Table 12	Summary of performance for consent 7660-1	37
Table 13	Summary of performance for consent 4055-3.	37
Table 14	Summary of performance for consent 5176-2	38
Table 15	Evaluation of environmental performance over time	39

# List of figures

Figure 1	Annual kill for beef, sheep and pigs at the abattoir from 1994-95 to 2017-2018	4
Figure 2	Monthly kills at the abattoir in the 2017-18 period	5
Figure 3	Sites monitored for discharge or receiving environment water quality	15
Figure 4	Concentrations of total nitrogen and total phosphorus in the irrigated wastewater	17
Figure 5	Daily abstraction volume for the 2017-2018 period, with volumes from 2 March 2018, from t Kahouri Stream (compliance limit red dashed line)	the 18
Figure 6	Abstraction rate for the 2017-2018 period, with flow rates from 2 March 2018, from the Kahouri Stream (compliance limit red dashed line)	19
Figure 7	The irrigation areas, showing the cut and carry paddocks (green) and regular paddocks (blue (please note that the boundary lines are indicative only)	e) 20
Figure 8	The volume of wastewater irrigated to land and discharged to water, compared with the monthly rainfall totals	22
Figure 9	The percentage of wastewater irrigated to land over summer and winter since November 2011	23
Figure 10	Sample results from the Kahouri Stream upstream (KHI000297) and downstream (KHI000300 of the site's wastewater discharge	0) 25
Figure 11	Water quality sampling results for the first synoptic survey	27
Figure 12	Water quality sampling results for the second synoptic survey	28

# List of photos

Photo 1 The Company's site, including irrigation area

6

# 1 Introduction

# 1.1 Compliance monitoring programme reports and the Resource Management Act 1991

#### 1.1.1 Introduction

This report is for the period July 2016 to June 2017 by the Taranaki Regional Council (the Council) on the monitoring programme associated with resource consents held by Ample Group Ltd (the Company). The Company operates an abattoir and rendering plant situated on Mountain Road (SH3) at Stratford, in the Kahouri Stream catchment, a tributary of the Patea River. These resource consents were previously held by Gold International Meat Processors Ltd, but were transferred to the new owner on 18 January 2016.

The report includes the results and findings of the monitoring programme implemented by the Council in respect of the consents held by the Company that relate to abstractions and discharges of water within the Kahouri Stream catchment, and the air discharge permit to cover emissions to air from the site.

One of the intents of the *Resource Management Act 1991* (RMA) is that environmental management should be integrated across all media, so that a consent holder's use of water, air, and land should be considered from a single comprehensive environmental perspective. Accordingly, the Council generally implements integrated environmental monitoring programmes and reports the results of the programmes jointly. This report discusses the environmental effects of the Company's use of water, land and air, and is the third annual report by the Council for the Company. Previously, a single report was produced for Gold International Meat Processors Ltd (for the period 2014-2015) and Taranaki Abattoirs Ltd (for the period 2010-2014). Before 2010, monitoring of the site was reported in a Kahouri Stream Catchment report, which included a number of industries. All eighteen of these previous reports are included in the bibliography and references section at the end of this report as well as the reports for Gold International Meat Processors Ltd, Taranaki Abattoirs Ltd and the two previous Ample Group Ltd reports.

## 1.1.1 Structure of this report

Section 1 of this report is a background section. It sets out general information about:

- consent compliance monitoring under the RMA and the Council's obligations;
- the Council's approach to monitoring sites though annual programmes;
- the resource consents held by the Company/companies in the Kahouri Stream Catchment;
- the nature of the monitoring programme in place for the period under review; and
- a description of the activities and operations conducted in the Company's site/catchment.

**Section 2** presents the results of monitoring during the period under review, including scientific and technical data.

Section 3 discusses the results, their interpretations, and their significance for the environment.

Section 4 presents recommendations to be implemented in the 2018-2019 monitoring year.

A glossary of common abbreviations and scientific terms, and a bibliography, are presented at the end of the report.

#### 1.1.2 The Resource Management Act 1991 and monitoring

The RMA primarily addresses environmental 'effects' which are defined as positive or adverse, temporary or permanent, past, present or future, or cumulative. Effects may arise in relation to:

- a. the neighbourhood or the wider community around an activity, and may include cultural and socialeconomic effects;
- b. physical effects on the locality, including landscape, amenity and visual effects;
- c. ecosystems, including effects on plants, animals, or habitats, whether aquatic or terrestrial;
- d. natural and physical resources having special significance (for example recreational, cultural, or aesthetic); and
- e. risks to the neighbourhood or environment.

In drafting and reviewing conditions on discharge permits, and in implementing monitoring programmes, the Council is recognising the comprehensive meaning of 'effects' inasmuch as is appropriate for each activity. Monitoring programmes are not only based on existing permit conditions, but also on the obligations of the RMA to assess the effects of the exercise of consents. In accordance with Section 35 of the RMA, the Council undertakes compliance monitoring for consents and rules in regional plans, and maintains an overview of the performance of resource users and consent holders. Compliance monitoring, including both activity and impact monitoring, enables the Council to continually re-evaluate its approach and that of consent holders to resource utilisation, to move closer to achieving sustainable development of the region's resources.

## 1.1.3 Evaluation of environmental and administrative performance

Besides discussing the various details of the performance and extent of compliance by the Company, this report also assigns them a rating for their environmental and administrative performance during the period under review.

Environmental performance is concerned with <u>actual or likely effects</u> on the receiving environment from the activities during the monitoring year. Administrative performance is concerned with the Company's approach to demonstrating consent compliance <u>in site operations and management</u> including the timely provision of information to Council (such as contingency plans and water take data) in accordance with consent conditions.

Events that were beyond the control of the consent holder <u>and</u> unforeseeable (that is a defence under the provisions of the RMA can be established) may be excluded with regard to the performance rating applied. For example loss of data due to a flood destroying deployed field equipment.

The categories used by the Council for this monitoring period, and their interpretation, are as follows:

#### **Environmental Performance**

- **High**: No or inconsequential (short-term duration, less than minor in severity) breaches of consent or regional plan parameters resulting from the activity; no adverse effects of significance noted or likely in the receiving environment. The Council did not record any verified unauthorised incidents involving significant environmental impacts and was not obliged to issue any abatement notices or infringement notices in relation to such impacts.
- **Good**: Likely or actual adverse effects of activities on the receiving environment were negligible or minor at most. There were some such issues noted during monitoring, from self reports, or in response to unauthorised incident reports, but these items were not critical, and follow-up inspections showed they have been dealt with. These minor issues were resolved positively, co-operatively, and quickly. The Council was not obliged to issue any abatement notices or infringement notices in relation to the

minor non-compliant effects; however abatement notices may have been issued to mitigate an identified potential for an environmental effect to occur.

For example:

- High suspended solid values recorded in discharge samples, however the discharge was to land or to receiving waters that were in high flow at the time;
- Strong odour beyond boundary but no residential properties or other recipient nearby.
- **Improvement required**: Likely or actual adverse effects of activities on the receiving environment were more than minor, but not substantial. There were some issues noted during monitoring, from self reports, or in response to unauthorised incident reports. Cumulative adverse effects of a persistent minor non-compliant activity could elevate a minor issue to this level. Abatement notices and infringement notices may have been issued in respect of effects.
- **Poor**: Likely or actual adverse effects of activities on the receiving environment were significant. There were some items noted during monitoring, from self reports, or in response to unauthorised incident reports. Cumulative adverse effects of a persistent moderate non-compliant activity could elevate an 'improvement required' issue to this level. Typically there were grounds for either a prosecution or an infringement notice in respect of effects.

#### Administrative performance

- **High**: The administrative requirements of the resource consents were met, or any failure to do this had trivial consequences and were addressed promptly and co-operatively.
- **Good**: Perhaps some administrative requirements of the resource consents were not met at a particular time, however this was addressed without repeated interventions from the Council staff. Alternatively adequate reason was provided for matters such as the no or late provision of information, interpretation of 'best practical option' for avoiding potential effects, etc.
- **Improvement required**: Repeated interventions to meet the administrative requirements of the resource consents were made by Council staff. These matters took some time to resolve, or remained unresolved at the end of the period under review. The Council may have issued an abatement notice to attain compliance.
- **Poor**: Material failings to meet the administrative requirements of the resource consents. Significant intervention by the Council was required. Typically there were grounds for an infringement notice.

For reference, in the 2017-2018 year, consent holders were found to achieve a high level of environmental performance and compliance for 76% of the consents monitored through the Taranaki tailored monitoring programmes, while for another 20% of the consents, a good level of environmental performance and compliance was achieved.

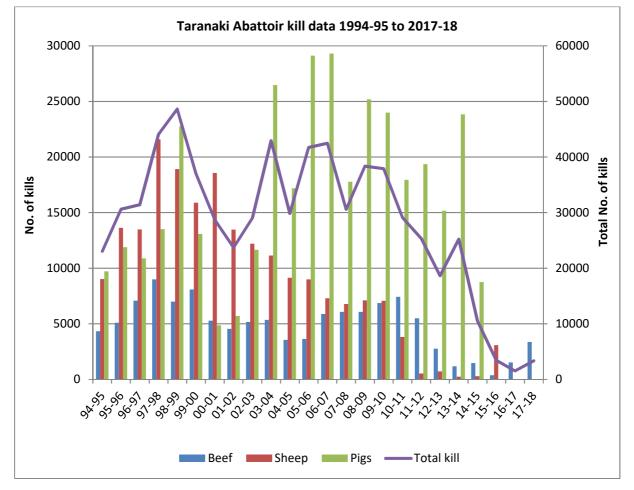
#### 1.2 Process description

The Company operates an abattoir and rendering plant situated beside State Highway 3 at the Kahouri Stream bridge, about one kilometre north of Stratford. The facility generally operates Monday to Friday and currently slaughters cattle and historically slaughtered sheep and pigs. Meat meal and tallow are also by-products that could be manufactured onsite through the rendering plant, but this was not operational during the monitoring period.

The facility has been upgraded and its capacity expanded significantly since 1995. Figure 1 shows the annual kill of beef, sheep and pigs for the years ending 30 June, since 1995.

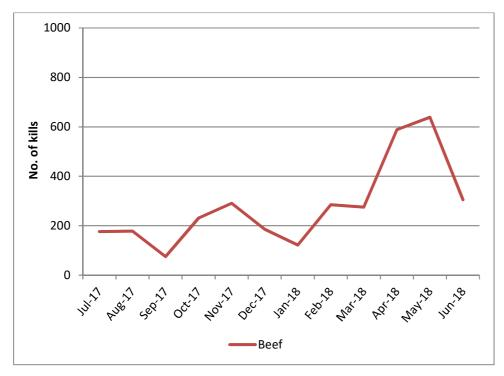
In the reported period ending 30 June 2018, the total number of stock processed was slightly higher than the preceding year but was still the second lowest total recorded to date at this site. This was primarily as a result of no pigs and sheep being processed and with beef numbers remaining relatively low (Figure 1). The total number of beef processed was the sixth lowest to date, but was higher than the preceding five years. Sheep kills have gradually decreased since 2000-2001 and this was the second year that no sheep have been processed at the plant. No pigs have been processed since the Company took ownership of the site in the 2015-2016 financial year. The Company intends to continue focussing solely on beef in the future with no plans to process pigs or sheep.

Figure 2 shows monthly kills over the reporting period. At the start of the monitoring year low numbers of stock were processed but since March there were steady numbers of beef processed. Overall, the number of animals processed at the factory was low. It is likely that this resulted in reduced nutrient loadings in the treatment system.





The rendering plant was not operating during the reported period and the Company has continued to signal its intention to discard rendering from its operation but this stance may change in the future. The rendering plant normally processes soft and hard offal from the adjacent abattoir. Material is processed in one of two batch cookers. Heating requirements are supplied from two package boilers. Cooked material is discharged into a percolator pan and the product centrifuged to remove surplus tallow. Solid material is milled and bagged. Tallow is refined and stored in bulk. The batch melter used has a capacity of 1,500 kg raw material. Cooker gases are routed to a trash cyclone, then to an indirect condenser, with non-condensable gases passed to a compost filter before discharge to atmosphere.

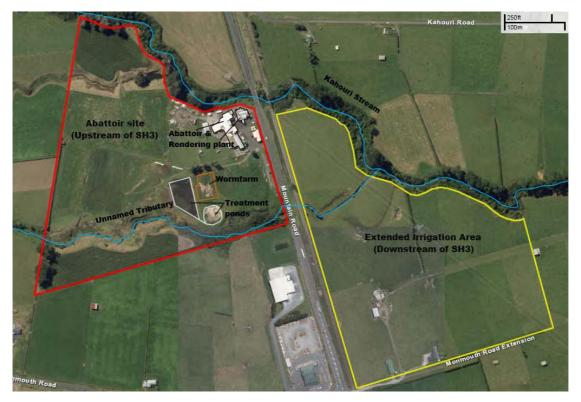


#### Figure 2 Monthly kills at the abattoir in the 2017-18 period

Water supply for the site comes from two sources. Water for stock and yard washing used to be drawn at a small weir on an unnamed tributary of the Kahouri Stream, but a variation to the consent in 2008 allowed the point of take to be from the Kahouri Stream proper, approximately 200 m upstream of the abattoir, whilst water for slaughter and process areas comes from the Stratford municipal supply.

The wastewater treatment system is a conventional two-pond system, which is essentially a scaled-up version of those used to treat farm dairy wastes. It consists of an anaerobic pond of approximately 2,000 cubic metres volume followed by an aerobic pond about of 3,200 square metres in area. In 2011, this system experienced a large upgrade. The treated wastewater, which was originally discharged to an unnamed tributary of the Kahouri Stream, was now being irrigated to land when conditions allowed, or discharged to the Kahouri Stream during high flows, when adequate dilution existed. Initially, only the land around the abattoir received irrigated wastewater, but in 2013 the irrigation area was expanded significantly, to include the area on the other side of Mountain Road (Photo 1).

Wastewater comes from three main sources, namely the slaughterhouse, stockyards and rendering plant. Slaughterhouse wastewater passes through a screening system that removes gross solids and then flows by gravity to the anaerobic pond. Drainage from the partially covered stockyards is also gravity-fed to the treatment system. Waste liquor and floor washings from the rendering process are pumped up to the drainage system. Boiler condensate is disposed of in a soak hole.



#### Photo 1 The Company's site, including irrigation area

The Company disposes of material unsuitable for rendering by composting in a paddock next to the effluent treatment system, an area commonly referred to as the worm farm. The composted material is then spread over pasture. Runoff from this area is also directed to the wastewater treatment system. The Company no longer buries material suitable for rendering onsite.

The site changed ownership to Ample Group Ltd from Gold International Meat Processors Ltd in the 2015-2016 monitoring year. The Council is currently liaising with the Company to ensure all associated wastes are dealt with and that adequate provisions are in place for any increase in throughput.

#### 1.3 Resource consents

The Company holds six resource consents the details of which are outlined in sections 1.3.1 to 1.6.1.

#### 1.3.1 Water abstraction permit

Section 14 of the RMA stipulates that no person may take, use, dam or divert any water, unless the activity is expressly allowed for by a resource consent or a rule in a regional plan, or it falls within some particular categories set out in Section 14.

The Company holds water permit **5176-2** to take water from the Kahouri Stream for stock and yard washing purposes. This permit was issued by the Council on 7 July 2016 under Section 87(e) of the RMA. It expires on 30 September 2021.

Special condition 1 requires the consent holder to adopt the best practical option.

Special condition 2 relates to abstraction limits.

Special condition 3 states that a flow meter and datalogger shall be installed and maintained.

Special condition 4 and 5 relates to having a suitably qualified person certify and repair the meter and logger mentioned in special condition 3.

Special conditions 6 and 7 related to the collection and supply of records.

Special condition 8 specifies the minimum flow in the Kahouri Stream, below which all abstraction must cease.

Special condition 9 states that the consent holder shall ensure the intake is screened to avoid the entrainment of fish.

Special condition 10 relates to the installation of a staff gauge to establish a low flow rating curve.

Special condition 12 relates to the review of the consent.

The proposed activity is in, adjacent to, or directly impacting on a statutory acknowledgement area of Ngati Ruanui and Ngaa Rauru. In accordance with legislation the Council sent a copy of the application to both Iwi and invited them to comment. Ngati Ruanui's raised some questions which the council responded to, while Ngaa Rauru did not comment.

The proposed activity is in the rohe of Ngāruahine and the Council has an agreement to send a copy of any application in the rohe to Te Korowai o Ngāruahine Trust (TKONT) for their information. TKNOT had questions about the application that have been addressed.

The TKONT submission is outlined below and the required information was largely contained within the last monitoring report which the Council provided a link to:

- On behalf of Te Korowai o Ngāruahine Trust (TKONT) thank you for the opportunity to provide a submission on the renewal application from Gold International Meat Processors Ltd. to take water from the Kahouri Stream. The applicant seeks to take 1246m<sup>3</sup> of water per day; this represents no change from the current consent.
- 2. There is very little information contained in the renewal application and so TKONT has a number of questions that would help us make a more considered response to the application:
  - a. When was the original consent to Gold International granted and for how long have they been taking water from the stream?
  - b. Have there been any consent breaches over the duration of the consent period? If yes, what and when, and what remediation and mitigations were put in place?
  - c. How much water has the applicant been taking? The application notes that the consented take has been sufficient, but how much water is taken on a daily basis? What is the variance in the take over the course of the year?
  - d. What is the MALF (mean average low flow) for the stream? Does / has the water dropped to this level? At what point is the applicant prohibited from taking water from the stream?
  - e. TKONT also wishes to understand the current health of the river.
  - f. What is the current Macroinvertebrate Community Index (MCI) Code grading for the stream?
  - g. What is the Periphyton Index Score for the stream?
  - h. What fish are present in the stream? At what level will the fish species be affected by any reduction in flow?
  - i. What recommendations do Fish and Game have in respect of fish passage and spawning areas?
  - j. What native riparian planting exists along the stream? (TKONT would welcome the opportunity to contribute some native plants to the applicant to support their planting of the stream).
  - k. How does the applicant monitor and measure the health of the stream? (TKONT would welcome the opportunity to share with the applicant the mataurganga Māori approach to assessing the mauri of the stream).

- f. In addition to the water take, is the applicant discharging into the stream?
- 3. TKONT considers that any new or renewal application for a water take must be first considered in relation to first understanding the nature of the awa, its macroinvertebrate and fish community, and its ability to cope with the water take. TKONT has a firm position that all of the region's rivers must have measures that secure te mana o te wai, that is the base levels at which the mana, health and viability of the river is able to function. From there, we can consider what water take may be sustainable. We need to sufficiently understand the need of this awa and its life forms.
- 4. Water is a precious commodity, and the cumulative effects of the many consented water takes across our community must be considered. We cannot continue to allow water to be taken without also understanding and requiring the applicants to improve their water efficiency systems. It is not appropriate for an applicant to solely rely on its ability to take water from our rivers to maintain its operations. TKONT would therefore also like to understand:
  - a. What water efficiency measures are in place? How does the applicant collect and store water for its usage? What measures has the applicant put in place to reduce the volume of water it takes from the river?
- 5. We have endeavoured to get this response to you well in advance of the twenty day period to allow the applicant sufficient time to be able to respond to this request for extra information.

The permit is attached to this report in Appendix I.

This summary of consent conditions may not reflect the full requirements of each condition.

The consent conditions in full can be found in the resource consent(s) which is/are appended to this report.

#### 1.1.4 Water discharge permits

Section 15(1)(a) of the RMA stipulates that no person may discharge any contaminant into water, unless the activity is expressly allowed for by a resource consent or a rule in a regional plan, or by national regulations.

The Company holds water discharge permit **7662-1** to discharge treated wastewater directly into the Kahouri Stream. This permit was issued by the Council on 7 November 2011 under Section 87(e) of the RMA. It expires on 1 June 2028.

Special conditions 1 and 2 relate to adopting the best practicable option and exercising the consent in accordance with the application, and notification requirements.

Special conditions 3 and 4 relate to pre activity requirements of the exercise of the consent, including how this consent relates to consent 0108, and requiring the installation of a flow meter.

Special condition 5 relates to flow meter requirements, and special conditions 6 and 7 relate to the installation, calibration and maintenance of a staff gauge.

Special conditions 8 and 9 relate to minimising the volume of wastewater created.

Special conditions 10 to 15 relate to managing the discharge in terms of meeting dilution rates, limiting instream impacts, and maintaining site access.

Special conditions 16 and 17 relate to activities intended to minimise the frequency of an after hours discharge from the aerobic pond.

Special condition 18 requires the consent holder to favour the irrigation of wastes to land when conditions allow, even if adequate dilution is available in the stream.

Special conditions 19, 20 and 21 relate to the quality of the treated wastewater, and enabling sampling.

Special condition 22 requires the consent holder to maintain records of the discharge.

Special condition 23 requires the consent holder to implement riparian fencing and planting.

Special condition 24 requires the consent holder to notify Council of any adverse environmental incidents.

Special conditions 25 and 26 relates to the lapse and review of the consent.

The Company holds water discharge permit **7660-1** to discharge uncontaminated stormwater to land, in association with meat processing, rendering and associated activities. This permit was issued by the Council on 7 November 2011 under Section 87(e) of the RMA. It expires on 1 June 2028.

Special condition 1 requires the consent holder to adopt the best practical option.

Special conditions 2 and 3 states the constituents the discharge must meet.

Special condition 4 relates to the review of the consent.

The Patea River is a statutory acknowledgement area. However, because the Kahouri Stream or the unnamed tributary were not included within the statutory acknowledgement area and because the proposed discharges will be fully assimilated prior to the Kahouri Stream converging with the Patea River, over 6 km downstream of the proposed discharge points, it was considered that Ngaa Rauru Kitahi and Ngati Ruanui are not adversely affected. In addition, there are no known sites of significance to tangata whenua within or surrounding the application sites. Both Department of Conservation and Fish and Game New Zealand were considered to be affected parties and had the following submissions:

The Director General of Conservation (DOC) submitted the following:

- The Kahouri Stream, being a tributary of the Patea River catchment, has not been recognised for its high natural, ecological and amenity values (as identified in Appendix IA of the Regional Freshwater Plan);
- The application failed to assess the environmental effects (including cumulative effects on the Patea catchment) of the existing discharge into the unnamed tributary of the Kahouri Stream and the proposed discharge into the Kahouri Stream proper;
- The application failed to outline the method by which stream flow will be monitored and evaluated prior to disposal of wastewater to dictate the rate, frequency and total discharge into both the tributary and Kahouri Stream;
- The application does not identify the distance downstream at which the discharge into the Kahouri Stream would be assimilated to ensure maximum dilution and protection of fish species and their habitat;
- Improved management of wastewater discharges from the site is required, through removing it from the unnamed tributary of the Kahouri Stream and discharging to land and/or exploring alternative options to transfer wastewater to the Stratford District Council Waste Water Treatment Plant. The current arrangement is inappropriate and inconsistent with the policies of the RFWP;
- The applicant should be required to protect the adjacent waterways and mitigate the effects of the discharge into the Kahouri Stream by financially supporting riparian restoration initiatives in the Patea catchment; and
- The biodiversity values of the Kahouri Stream are likely to increase with the proposed improved native fish transfer programme over the Patea dam. Small streams such as the Kahouri will provide valuable habitat for threatened fish species, such as short jaw kokopu.

DOC seeks that the applications be declined unless TAC provides further information and refinements to the applications and/or appropriate consent conditions, so as to ensure adverse effects of the activities are avoided, remedied or mitigated.

Fish and Game New Zealand (Taranaki Region) submitted that the discharge contains relatively high levels of nitrogen, phosphate and faecal coliforms; and therefore, the discharge has the potential to adversely affect the ecological, amenity and trout fishery values of Kahouri Stream and the Patea River downstream. Nutrients in the discharge also have the potential to adversely affect the trophic state of Lake Rotorangi, which is likely to be particularly sensitive to levels of phosphate.

Fish and Game consider that their submission would be satisfied by consent conditions being imposed which require the following:

- The discharge of effluent to land be maximised and the discharge to water be minimised, including through the acquisition of more land area for irrigation;
- A minimum dilution (e.g. 1:250) below which no discharge to water can occur;
- The maintenance of an adequate level of freeboard in the aerobic pond through irrigation to land, so that the discharge to the Kahouri Stream after hours and on the weekends is minimised;
- Investigation of ways to further reduce the nutrient, ammonia and faecal coliform concentrations in the discharge;
- Appropriate monitoring of the environment effects of the discharge; and
- Any other measures to ensure that any actual or potential adverse effects of the discharge on Kahouri Stream, Patea River catchment and Lake Rotorangi are avoided, remedied or mitigated.

A copy of each permit is attached to this report in Appendix I.

This summary of consent conditions may not reflect the full requirements of each condition. The consent conditions in full can be found in the resource consent(s) which is/are appended to this report.

#### 1.1.5 Air discharge permit

Section 15(1)(c) of the RMA stipulates that no person may discharge any contaminant from any industrial or trade premises into air, unless the activity is expressly allowed for by a resource consent, a rule in a regional plan, or by national regulations.

The Company holds air discharge permit **4055-3** to discharge emissions to air, in association with meat processing, rendering and associated activities. This permit was issued by the Council on 7 November 2011 under Section 87(e) of the RMA. It expires on 1 June 2028.

Special condition 1 states that the consent holder shall adopt the best practicable option to prevent or minimise adverse effects on the environment.

Special conditions 2 and 3 relate to a contingency plan. Operations shall be undertaken in accordance with the contingency plan and the contingency plan must be updated and submitted every two years.

Special conditions 4 requires the consent holder to notify Council of any changes to processes, operations or chemicals used or stored onsite that could alter the nature of the discharge.

Special condition 5 states no fish or fish parts shall be received or processed onsite while special condition 6 states that only offal from purpose killed animals shall be received and processed onsite, and no putrescible materials may be stored onsite, as per condition 7.

Special condition 8 states emissions must be extracted to the biofilter for treatment prior to discharge, and special condition 9 specifies that the emissions entering the biofilter must not exceed 35°C.

Special conditions 10 and 11 relate to the calibration of the temperature detector and recorder. It must be in working order at all times.

Special condition 12 states the consent holder must minimise emissions by ensuring the effective operation and maintenance of all equipment and processes.

Special conditions 13 and 14 state that there is to be no objectionable or offensive odour or dust beyond the boundary of the site.

Special condition 15 requires the consent holder to notify the Council of any adverse environmental incidents.

Special condition 16 relates to the review of the consent.

Only adjacent landowners were considered affected parties. No submissions were received in relation to the application.

The permit is attached to this report in Appendix I.

This summary of consent conditions may not reflect the full requirements of each condition. The consent conditions in full can be found in the resource consent(s) which is/are appended to this report.

#### 1.1.6 Discharges of wastes to land

Sections 15(1)(b) and (d) of the RMA stipulate that no person may discharge any contaminant onto land if it may then enter water, or from any industrial or trade premises onto land under any circumstances, unless the activity is expressly allowed for by a resource consent, a rule in a regional plan, or by national regulations.

The Company holds discharge permit **5221-2** to discharge treated wastewater from a treatment system onto and into land in the vicinity of an unnamed tributary of the Kahouri Stream. This permit was issued by the Council on 7 November 2011 under Section 87(e) of the RMA. It expires on 1 June 2028.

Special conditions 1 and 2 require the consent holder to adopt the best practical option and to notify Council upon any change in on-site processes.

Special conditions 3 and 4 relate to flow meter requirements.

Special conditions 5 to 8 require the consent holder to develop and adhere to a wastewater irrigation management plan.

Special conditions 9 to 16 relate to application restrictions, such as operating a stirrer in the aerobic pond during discharge, limiting the amount of nitrogen discharged to land, application rate and sodium adsorption ratio, and preventing any discharge to water, discharge across the boundary, or too close to any dwelling house.

Special condition 17 states that the consent holder shall minimise discharges to Kahouri Stream whenever possible.

Special condition 18 states that the consent holder when applying solids, vermicast and blood to land should avoid discharges to surface water.

Special condition 19 states the consent holder shall maintain records.

Special conditions 20 and 21 require the consent holder to notify Council of any adverse environmental incidents.

Special condition 22 relates to the review of the consent.

The Company holds discharge permit **6570-1** to cover the discharge of degenerating raw product onto and into land in the vicinity of an unnamed tributary of the Kahouri Stream. This permit was issued by the Council on 24 March 2005, under Section 87(e) of the RMA. It is due to expire on 1 June 2022.

Special conditions 1 to 4 relate to adopting the best practicable option, exercising the consent in accordance with the application, and notification requirements.

Special condition 5 defines the information to be included in a Waste Burial Management Plan, and that the disposal shall be in accordance with this plan.

Special conditions 6 and 7 define the type of product and circumstances (emergency) in which this consent should be used.

Special conditions 8 and 9 restrict the discharge of contaminants to surface water, or any adverse effects to groundwater.

Special conditions 10 requires records to be kept, while special conditions 11 to 14 specify how the covering of buried wastes is to be undertaken and also remediation of the land following burial.

Special conditions 15 and 16 are lapse and review provisions.

In regards to the proposed discharges to land (application 6513), it was considered that the effects of the discharge would be less than minor. No parties were adversely affected and therefore no submissions were received in relation to the applications.

A copy of each permit is attached to this report in Appendix I.

This summary of consent conditions may not reflect the full requirements of each condition. The consent conditions in full can be found in the resource consent(s) which is/are appended to this report.

# 1.4 Monitoring programme

#### 1.4.1 Introduction

Section 35 of the RMA sets obligations upon the Council to gather information, monitor and conduct research on the exercise of resource consents within the Taranaki region. The Council is also required to assess the effects arising from the exercising of these consents and report upon them.

The Council may therefore make and record measurements of physical and chemical parameters, take samples for analysis, carry out surveys and inspections, conduct investigations and seek information from consent holders.

The monitoring programme for the Company's abattoir and rendering plant site consisted of four primary components as set out in sections below. It should be noted that not all components of the monitoring programme were implemented, as the sites productivity was relatively low.

#### 1.4.2 Programme liaison and management

There is generally a significant investment of time and resources by the Council in:

- ongoing liaison with resource consent holders over consent conditions and their interpretation and application;
- in discussion over monitoring requirements;
- preparation for any consent reviews, renewals or new consent applications;
- advice on the Council's environmental management strategies and content of regional plans; and
- consultation on associated matters.

#### 1.4.3 Site inspections

The Company's abattoir and rendering plant site was visited eight times during the monitoring period. The site visits comprised of four compliance monitoring inspections and four hydrological inspections. With regard to consents for the abstraction of or discharge to water, the main points of interest were plant processes with potential or actual discharges to receiving watercourses, including contaminated stormwater and process wastewaters. Air inspections focused on plant processes with associated actual and potential emission sources and characteristics, including potential odour, dust, noxious or offensive emissions. Sources of data being

13

collected by the Company were accessed so that performance in respect of operation, internal monitoring, and supervision could be reviewed by the Council. The hydrological inspections were undertaken in order to maintain the rating curve for the staff gauge located at the Mountain Road Bridge and if required, download flow data from the datalogger.

## 1.4.4 Chemical sampling

The Council undertook sampling of the discharges from the site and the water quality upstream and downstream of the discharge point and mixing zone.

The irrigated wastewater discharge was sampled on two occasions. Four samples were programmed to be taken but due to the low level of irrigation to land this was not achievable. Furthermore, based on recent results, four samples are unnecessary to assess impacts and two samples will be programmed to be collected in the future. The samples were analysed for calcium, conductivity, potassium, potassium adsorption ratio, magnesium, sodium, ammoniacal nitrogen, nitrates, pH, sodium adsorption ratio, temperature, total nitrogen and total phosphorus.

The wastewater discharged to the Kahouri Stream was sampled on two occasions, with two receiving environment samples collected at the same time, upstream and downstream of the discharge. These samples were analysed for biological oxygen demand (carbonaceous (discharge only), total and filtered carbonaceous), chloride, conductivity, dissolved reactive phosphorus, *E.coli*, faecal coliforms, unionised ammonia, ammoniacal nitrogen, pH, suspended solids, temperature, total nitrogen, total phosphorus and turbidity.

In addition to sampling in relation to the point source discharges, additional sampling was undertaken when no point source discharge was occurring. This sampling was undertaken in an attempt to understand the degree of leaching that may be occurring, in relation to the irrigation of wastewater or burial of poor quality product. This sampling was undertaken on two occasions at four sites. These sites were located where site boundary crossed the upstream and downstream ends of the Kahouri Stream and unnamed tributary. These samples were analysed for conductivity, dissolved reactive phosphorus, faecal coliforms, unionised ammonia, ammoniacal nitrogen, nitrate, pH, suspended solids, temperature, total nitrogen and turbidity.

## 1.4.5 Biomonitoring surveys

A biological survey was performed on two occasions at three sites in the Kahouri Stream to determine whether the discharge of treated wastewater from the site has had a detrimental effect upon the macroinvertebrate communities of the stream.

# 2 Results

## 2.1 Water

#### 2.1.1 Inspections

On 11 October 2017 the first compliance monitoring inspection was undertaken. The worm farm was well grassed and not generating any odour. There was ample freeboard available at the aerobic pond. No discharge to the river or irrigation to land was occurring at the time of the inspection. The cut and carry paddocks had several dozen cattle grazing in them. Note that these areas are designated for cut and carry only unless a change in the irrigation management plan, which needs updating, occurs. It was also noted that there was evidence of stock accessing the unnamed, tributary on the southern border. On grass near the concreted area adjacent to the Kahouri Stream there were several pieces of product found that appeared to have been washed there via stormwater. At no time is product ever allowed to enter stormwater or the Kahouri Stream and its tributaries.

On 28 November 2017 the second compliance monitoring inspection was undertaken. The worm farm was well grassed and not generating any odour. There was ample freeboard available at the aerobic pond. Irrigation to land was occurring at the time of the inspection which was pleasing to note. A sample of wastewater irrigated to land was taken. This was an area that needed improvement on as addressed in the 2016-2017 annual compliance monitoring report. The cut and carry paddocks had some calves grazing in them. Note a change in the irrigation management plan, which still needs updating, has to occur indicating the change in landuse and therefore how much nitrogen can be applied to land. In general the site was neat and tidy.

On the 26 March 2018 the third compliance monitoring inspection was undertaken. The worm farm was well grassed and not generating any odour. The water level of the aerobic pond was low but the anaerobic pond which discharges into the aerobic pond had a very high water level and appeared to have recently overtopped. However, there was no evidence that any wastewater had reached the nearby unnamed tributary with pieces of tallow from the pond found up to one metre away from the pond edge. At the time of the inspection there was sufficient storage capacity in the aerobic pond and therefore this does not seem to be a factor in the high water level in the anaerobic pond. Possible issues could be a lack of capacity with the pipe connecting the two ponds or the anaerobic pond may need more capacity to cope with large rain events. In general the site was neat and tidy with no blood or product on any stormwater areas which was pleasing to note.

On the 3 May 2018 the forth compliance monitoring inspection was undertaken. The worm farm was well grassed and not generating any odour. There was limited freeboard available at the aerobic pond (staff gauge 2.0). Concreted areas were clean and tidy. There was a minor odour in the carpark but this was not noticeable beyond the boundary.

The first hydrological inspection was completed on 2 October 2017. A new flow meter and data logger had been installed at the point of abstraction. The flow meter had been booked to be verified by TIS but the booking was postponed. The flow of the Kahouri Stream measured was measured using a SonTek Flow Tracker P2954. Measurements were taken in line with staff gauge. Flow was 0.451m<sup>3</sup>/s +/- 0.0275 m<sup>3</sup>/s at 13:41 NZST. The staff gauge was cleaned to allow it to be readable at higher and lower flows.

The second hydrological inspection was completed on 25 January 2018. The flow was gauged at 13:20 NZST at 0.221 m<sup>3</sup>/s +/- 0.0145 m<sup>3</sup>/s.

The third hydrological inspection was completed on 2 March 2018. The flow gauged was 11:02 NZST at  $0.272 \text{ m}^3/\text{s} + /- 0.017 \text{ m}^3/\text{s}$ . The data logger for water abstraction was inspected and the setting were found to be incorrect. The settings were changed to ensure correct logging.

The forth hydrological inspection was completed on 22 June 2018. Flow gauged at 14:11 NZST was 0.542 m<sup>3</sup>/s +/- 0.036 m<sup>3</sup>/s.

## 2.1.2 Results of abstraction and discharge monitoring

Various sites are monitored for discharge or receiving environment water quality monitoring. The site locations are summarised in Table 1 and shown in Figure 3.

Sample source	Site	Site code	Site Description			
Discharge to Kahouri Stream	D1	IND003002	Wastewater discharge pumped to Kahouri Stream			
Irrigated effluent	11	IND004008	Effluent irrigated to land			
	K1	KHI000295	Upstream property boundary			
	K2	KHI000297	Approx. 150 m upstream of SH3			
Kahouri Stream	K3	KHI000300	Downstream property boundary and approx. 90 m downstream of wastewater discharge (SH3)			
	K4	KHI000307	50 m downstream of confluence with unnamed tributary			
Unnamed	T1	KHI000294	Upstream property boundary			
tributary	T2	KHI000302	Approx. 50 m downstream of previous wastewater discharge			

Table 1 Detail for those sites monitored for discharge or receiving environment water quality



Figure 3 Sites monitored for discharge or receiving environment water quality

## 2.1.2.1 Irrigated effluent & wastewater discharge to Kahouri Stream

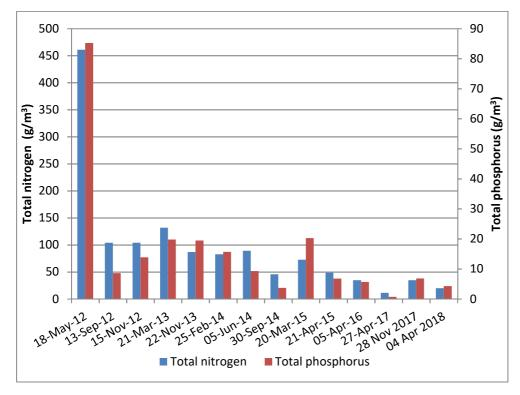
The irrigated effluent was sampled on two occasions by the Council (site 11). This sampling was undertaken for two reasons, to estimate the nutrients (total nitrogen and phosphorus) being discharged to land (and consequently not directly to the Kahouri Stream), and to determine compliance with consent conditions, specifically the restriction on the sodium adsorption ratio (SAR) of the discharge, which is intended to prevent soil losing its structure. If irrigation water with a high SAR is applied to soil the sodium in the water can displace the calcium and magnesium in the soil. This will cause a decrease in the ability of the soil to form stable aggregates and results in a loss of soil structure. This will also lead to a decrease in infiltration and permeability of the soil to water leading to problems with crop production.

Table 2 shows that the SAR consent limit of 15 was complied with both samples recording a ratio of less than two. These were similar results to the preceding monitoring period which at the time also had low ratios.

Table 2	Chemical monitoring results for the irrigated wastewater (site I1) for the 2017-2018 monitoring
	period

Descender		Summary	2017-2018			
Parameter	Ν	Median	Min	Max	28/11/17	4/04/18
Total Nitrogen (g/m <sup>3</sup> )	12	84.8	11.5	461	34.8	20.1
Total phosphorus (g/m <sup>3</sup> )	12	11.6	0.7	20.3	6.9	4.3
Ammoniacal nitrogen (g/m <sup>3</sup> )	12	66.8	2.5	123.0	26.6	14.6
Sodium absorption ratio (SAR)	12	1.7	0.8	2.6	1.5	1.3

The nutrient concentrations in the irrigated effluent are presented in Table 2 and Figure 4. The results were low for both total nitrogen and total phosphorus which is in keeping with previous results since the current Company took over operations in 2016. This is presumably due to the low kill volume and better management of wastewater. Overall, the quality of wastewater to land has been high over recent years.



#### Figure 4 Concentrations of total nitrogen and total phosphorus in the irrigated wastewater

Table 3 presents the results for selected parameters contained in the wastewater discharged to the Kahouri Stream. The two samples collected during the reported period contained nutrients concentrations that were lower than historic medians. This lower concentration of nutrients is most likely related to the reduced throughput at the plant. However, it is possible that at this time there was increased ingress of stormwater to the ponds, diluting the wastewater. It should be noted that as effluent is primarily pumped to the river during wet weather, the proportion of effluent sourced as stormwater will be higher. It is possible that future site upgrades, such as roofing all stockyards, or retiring the worm farm, could reduce this stormwater ingress.

In terms of compliance with consent conditions, the wastewater discharges to the Kahouri Stream sampled on 16 April 2018 and 29 May 2018 were well under the consent condition for total carbonaceous  $BOD_5$  of less than 110 g/m<sup>3</sup> (Table 3).

		Summary of	2017-2018			
Parameter	Number of previous samples	Median	Min	Max	16/04/18	29/05/18
Total nitrogen (g/m <sup>3</sup> )	9	37.1	7.7	134.0	21.3	28.3
Total phosphorus (g/m <sup>3</sup> )	9	4.4	0.6	19.0	3.2	3.1
Ammoniacal nitrogen (g/m <sup>3</sup> )	9	27.8	2.1	130.0	15.6	23.5
Dissolved reactive phosphorus (g/m <sup>3</sup> )	9	2.7	0.2	16.0	1.2	1.7
Carbonaceous BOD (g/m <sup>3</sup> )	9	31.0	7.6	35.0	19.0	9.4

Table 3	Chemical monitoring results for the wastewater discharged to the Kahouri Stream (I1) for the
	2017-2018 monitoring period

## 2.1.3 Provision of consent holder data

The consent holder has provided data on abstraction rates, the discharge of effluent to water, irrigation of effluent to land, and the discharge of any other nitrogenous wastes to land. This data is presented in the summaries.

#### 2.1.3.1 Abstraction data

The Company abstracts water from the Kahouri Stream, under consent 5176-2. Under this consent, they are required to maintain a verified flow meter and datalogger at the point of abstraction and make these records available to the Council. Council staff have downloaded data from the onsite datalogger. The datalogger records data at 15 minute intervals and provides data on volume and flow rate. The results are presented in Figure 5 and Figure 6. Downloaded data was only available from 2 March 2018 when a hydrology inspection found incorrect settings. The flowmeter and datalogger were also not verified, as required by a consent condition.

The rate of abstraction is limited to a rate of 3.25 L/s continuous flow and 178 m<sup>3</sup>/day, with no abstraction allowed when the Kahouri Stream flow is less than 55 L/s immediately downstream of the intake point. Figure 5 shows that the Company has complied with the maximum daily rate restriction for the period when records were available, assuming volumes are correct. The highest daily volume abstracted was 32 m<sup>3</sup>, which is less than one fifth of the daily maximum limit. Figure 6 shows that the Company has complied with the maximum continuous flow rate limit for the period when records were available, assuming flow rates are correct. The highest that the Company has complied with the maximum continuous flow rate limit for the period when records were available, assuming flow rates are correct. The highest recorded flow rate was 2.41 L/s, which was less than three quarters of the flow rate limit.

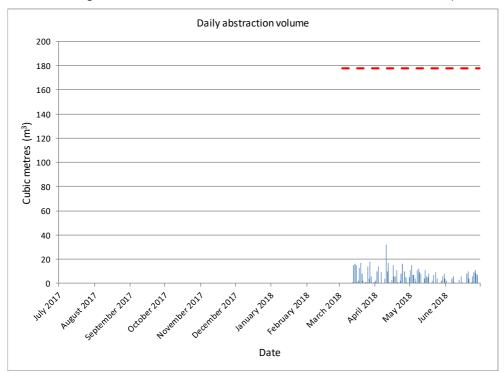


Figure 5 Daily abstraction volume for the 2017-2018 period, with volumes from 2 March 2018, from the Kahouri Stream (compliance limit red dashed line)

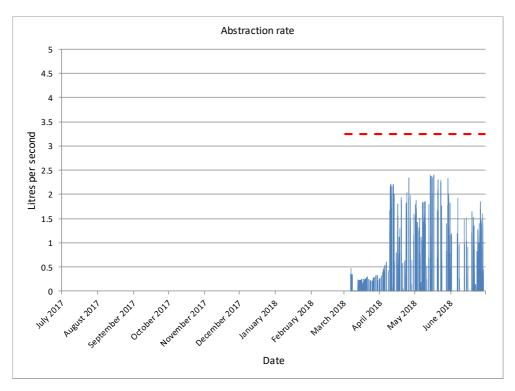


Figure 6 Abstraction rate for the 2017-2018 period, with flow rates from 2 March 2018, from the Kahouri Stream (compliance limit red dashed line)

#### 2.1.3.2 Irrigated wastewater

The irrigation of wastewater has occurred over two areas in the past, but in the 2017-2018 period, the majority of the irrigation occurred on land west of Mountain Rd (SH3), paddocks 1, 3, 4, 6, 8 and 9, with one single occurrence of irrigation on the eastern side at site J2 (Figure 7). The Wastewater Irrigation Management Plan relevant to the 2017-2018 period identified the land surrounding the abattoir as cut and carry. This means that the land was not to be stocked, and the feed grown on this land was to be harvested and removed, to be fed to stock off site. With no stock contributing nitrogen in the form of urine and faeces to land a higher nitrogen application rate can be applied. The consent allows for the application of up to 600 kg of nitrogen to be applied per hectare per year to cut and carry paddocks, while a limit of 200 kg applies to the land east of SH3. The land east of SH3 is also used by the landowner to run stock. During inspections it has been noted that limited stock grazing has been occurring on the cut and carry paddocks and therefore the lower nitrogen rate of 200 kg per ha will be applied. The Wastewater Irrigation Management Plan needs to be updated and this should reflect the new designation of the paddocks.

There has been a hiatus for irrigation to land at the western paddocks as these paddocks received significant amounts of nitrogen in the 2011-2012 monitoring period. It was considered appropriate at the time to temporarily halt any further application of nitrogen to reduce the potential for groundwater contamination.

Table 4 presents both the volume of wastewater and estimated total nitrogen applied to land in the 2017-2018 period. The total nitrogen loading has been estimated using the nitrogen concentration from the irrigated wastewater samples. Only seven paddocks were used with discharges to the Kahouri Stream the main method of disposal of wastewater, contrary to the requirements of the Company's resource consent conditions, which states that disposal of wastewater to land should take precedence over discharges to the Kahouri Stream. Due to a combination of low wastewater volumes and low nitrogen content from the irrigated wastewater, nitrogen volumes that paddocks received were far below the 200 kg/hectare/year limit. It should be noted that the quality of this wastewater can vary both between occasions, and throughout the day. In addition, the sporadic use of the stirrer will also influence the nitrogen content of the effluent. This suggests that the figures provided in Table 4 are indicative only, and possibly conservative.



- Figure 7 The irrigation areas, showing the cut and carry paddocks (green) and regular paddocks (blue) (please note that the boundary lines are indicative only)
- Table 4Total volume of wastewater and total nitrogen applied to land during the<br/>reported period

<b>.</b> .	Paddock number								
Parameter	1	3	4	6	7	8	J2		
Total volume (m <sup>3</sup> )	150	190	2130	200	800	730	240		
Total N (kg/ha)	4.54	3.14	60.03	9.92	25.11	12.07	1.23		

There is also a restriction on the application depth within any area of irrigation, which is not to exceed 24 mm over any 15 day period. Table 5 presents a summary of the application depth for the reported period. Of the seven paddocks that received wastewater two exceeded the maximum application depth of 24 mm over a 15 day period, paddocks 4 and 6. Essentially, every 240 m<sup>3</sup> of wastewater needs to be irrigated over one hectare of land in a 15 day period in order to comply with this condition. The large exceedance for paddock 4 may not be real as there is evidence that paddocks 4 and 5 have merged but the Company has not responded to an information request to update paddock areas. If paddocks 4 and 5 were merged the amount would be approximately half the stated amount, which would still be in exceedance of the resource consent condition.

The intention of this condition, which is consistent with appendix VIIA of the Regional Freshwater Plan, is to avoid surface ponding, runoff into waterways, leaching and groundwater contamination. Exceeding this limit may also lead to damaged pasture. Although inspections of the irrigation area did not note any runoff, nor was there any excessive ponding, the consent holder does need to manage the irrigation system with this condition in mind. In essence, there needs to be better management of the rotation system to ensure that the appropriate amount of wastewater is irrigated to each paddock to be compliant with the resource consent condition and to minimise any environmental harm.

irrigated wastewater during t	he repor	ted perio	bc			
			Pad	dock nu	mber	
Application depth		_		_	_	

Table 5 Paddock size and application depth statistics for the paddocks that received

A suffraction de sub-	Paddock number									
Application depth	1	3	4	6	7	8	J2			
Paddock size (ha)	0.82	1.5	0.88	0.5	0.79	1.5	3.02			
Max 15 day application depth (mm)	9.75	9.33	80.68	36	21.52	12	7.95			

#### Other nitrogenous wastes

From time to time the consent holder may discharge vermicast from the wormfarm to land and blood from the abattoir. A record of each discharge must be kept, and these have been provided to Council. No vermicast was spread during the reported period and the consent holder has indicated that blood is now transported to an offsite rendering plant.

#### 2.1.3.3 Discharge to the Kahouri Stream

When the discharge consent was originally applied for, the applicant committed to restricting the discharge rate to 3.3 L/s. Although this was not included as a consent condition, the consent did require that no discharge was to occur when flows in the Kahouri Stream were less than 330 L/s to enable compliance with the 1:100 dilution ratio also required by consent. Unfortunately no staff heights have been recorded for the current monitoring year and therefore there is no flow data for the Kahouri Stream. Furthermore, there was a large gap in the monitoring records of approximately four months over predominately summer. In addition, where data was supplied, there were a number of gaps in the record with missing information regarding the start or finish time of pumping and whether the discharge was to a paddock or the Kahouri Stream.

The discharge was never at the proposed rate of 3.3 L/s though the lowest rate discharged did come close to the proposed level (Table 6). Although this is not non-compliant with the consent, as the consent does not specify a maximum discharge rate, the relatively high discharge rates make complying with the 1:100 dilution difficult as the Kahouri Stream would need to be at very high flows in order to achieve the required dilution factor.

As no staff levels were taken it cannot be determined whether the Company complied with the 1:100 dilution ratio condition. Based on the discharge rates and past non-compliance with the consent the Company still needs to decrease the wastewater flow rate to the Kahouri stream, or only discharge when the stream is in flood (e.g. >1,420 L/s) based on current median discharge levels (Table 6). In practise both decreasing the discharge rate and only discharging when the stream is in flood needs to occur.

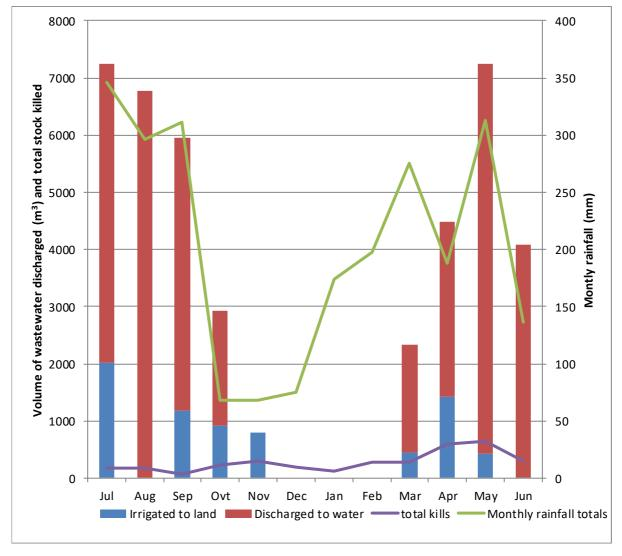
When the discharge figures are assessed, it was possible to calculate statistics for the discharge rates. The statistics are based on each discharge event, as opposed to daily statistics, as some discharges occurred continuously for a number of days. These statistics are in Table 6. Discharges averaged 15 L/s.

Parameter	Discharge rate (L/s)
Minimum	3.39
Maximum	22.86
Average	14.67
Median	14.20

#### Table 6 Wastewater discharge parameters

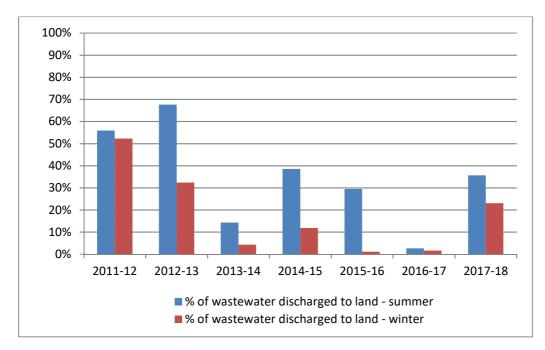
Another important consent condition requires that as far as practicable, discharge to the Kahouri Stream should be minimised and discharges to land are maximised. This means that even at times when adequate dilution is present in the Kahouri Stream, wastewater shall be irrigated to land, unless the land is saturated, and consequently is incapable of accepting the discharge. Figure 8 shows that the majority of wastewater was discharged to water where records are available, except for the month of November (note rainfall data was obtained from unaudited data). It was noted in the two previous monitoring reports that improvement was required from the Company in this area with more emphasis needing to be placed on increasing the proportion of wastewater irrigated to land.

Figure 8 also shows a relationship with monthly rainfall (from the rainfall recorder located at Cloten Rd, Stratford) and the volume of wastewater. There was little relationship between the volume of wastewater generated and the throughput at the plant. This indicates that a significant proportion of the wastewater is sourced from stormwater, most likely through runoff from unroofed areas of the yard, and also runoff from the wormfarm. It is also likely that shallow groundwater is entering the treatment ponds, as has been observed from time to time in the second pond. The Company has indicated that it has tried to minimise stormwater ingress but the current results indicate that further improvements could be undertaken.



# Figure 8 The volume of wastewater irrigated to land and discharged to water, compared with the monthly rainfall totals

Figure 9 presents a summary of the proportion of wastewater irrigated to land since November 2011. It shows a general decrease in the proportion of wastewater irrigated to land from the 2012-2013 period though levels have increased from the preceding two monitoring periods which was a positive result. However, this still needs further attention.





#### 2.1.3.4 Provision of management/contingency plans

Various consents held by the Company include requirements for the preparation of contingency or management plans. Some of these plans are required to be revised every few years. The consent that licenses the irrigation of wastewater to land requires the provision of a Wastewater Irrigation Management Plan, and that this plan be reviewed every two years. The Company has a contingency plan, which is intended to meet the requirements of resource consent 4055-3 (special condition 3) and resource consent 6570-1 (special condition 5). The most recent version of this plan was received in November 2013 from a previous consent holder, and is still in draft form, and it needs to be updated by the current consent holder.

#### 2.1.4 Results of receiving environment monitoring

The activity of discharging treated wastewater directly to the Kahouri Stream began in December 2011, under a consent issued in the same year. This consent places restrictions on how this discharge may affect water quality of the Kahouri Stream. Specifically, this discharge is not to give rise to the following effects in the Kahouri Stream, beyond a mixing zone of 50 m:

- a. a level of filtered carbonaceous BOD<sup>5</sup> of more than 2.00 g m<sup>3</sup>;
- b. a level of unionised ammonia of greater than 0.025 g m<sup>3</sup>;
- c. the production of any conspicuous oil or grease films, scums or foams, or floatable or suspended materials;
- d. any conspicuous change in the colour or visual clarity;
- e. any emission of objectionable odour;
- f. the rendering of fresh water unsuitable for consumption by farm animals;
- g. any significant adverse effects on aquatic life; and
- h. the generation of undesirable heterotrophic growths [sewage fungus].

Furthermore, after allowing for reasonable mixing, within a mixing zone extending 50 m downstream of the discharge point, the discharge is not to give rise to either of the following effects in the receiving waters of the Kahouri Stream:

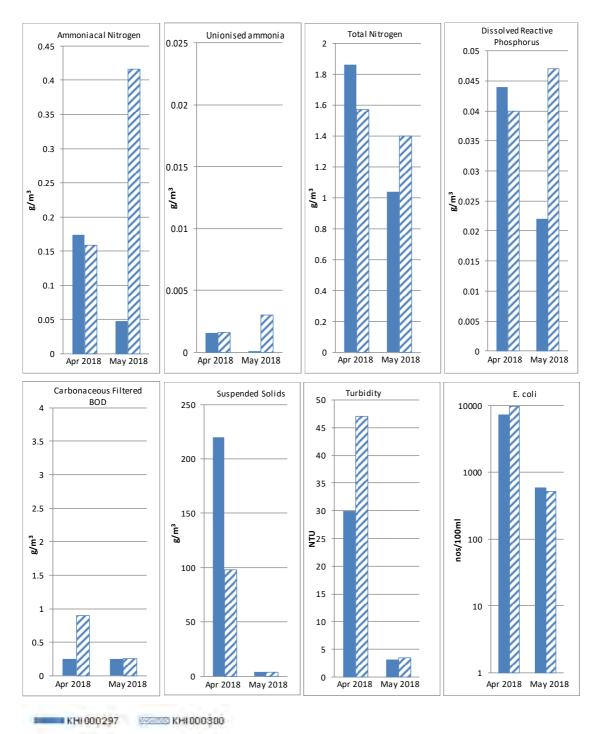
- an increase in suspended solids concentration in excess of 5 g m<sup>3</sup>, when the stream turbidity as measured upstream of the discharge point is equal or less than 5 NTU [nephelometric turbidity units]; or
- j. an increase in turbidity of more than 50% when the stream turbidity as measured upstream of the discharge point is greater than 5 NTU.

Table 7Sample results for some parameters from the Kahouri Stream upstream and downstream of the<br/>wastewater discharge.

	Summary of previous results since 1 July 2011							2017-2018				
Parameter	N		Median		Minimum		Maximum		16/04/18		29/05/18	
	U/S	D/S	U/S	D/S	U/S	D/S	U/S	D/S	U/S	D/S	U/S	D/S
Filtered Carbonaceous BOD (g/m³)	9	10	0.80	0.90	0.25	0.25	2.1	2.2	0.90	0.25	0.25	0.25
Un-ionised ammonia (mg/m <sup>3</sup> )	9	10	0.74	0.87	0.09	0.07	1.60	6.19	1.60	1.61	0.10	3.00
Suspended solids (g/m <sup>3</sup> )	10	11	8	9	1	1	200	240	98	220	4	4
Turbidity (NTU)	10	11	6	6	2	2	110	150	47	30	3	4

Table 7 presents the results of the sampling undertaken in relation to the discharge of wastewater to the Kahouri Stream, and some results are also displayed graphically (Figure 10). Note that the consent condition for un-ionised ammonia is in g/m<sup>3</sup> while the table displays un-ionised ammonia as mg/m<sup>3</sup> for conciseness. Table 7 shows that the discharge complied with the filtered carbonaceous BOD<sup>5</sup>, unionised ammonia and suspended solids limits, but there was a minor breach in turbidity on 16<sup>th</sup> April 2018. The turbidity limit was 45 NTU based on a maximum allowable increase of 50% from the upstream site (30 NTU) but instead the downstream site recorded a value of 47 NTU.

In terms of impacts on water quality, Figure 10 shows that for most parameters there was no influence from wastewater discharged into the Kahouri Stream by the Company. Limits for un-ionised ammonia, and carbonaceous BOD were always complied with. There were some increases in two nitrogen species and dissolved reactive phosphorus for the May 2018 sample but in general, there was little difference between the upstream and downstream sites. This indicates that the discharge was generally meeting the requirements of the consent relating to instream effects on water quality.





## 1.1.7 Water chemistry – Synoptic survey

Two synoptic surveys were carried out the 14 December 2017 on 3 May 2018 in an attempt to quantify the impacts of any potential diffuse discharge(s) from the site, sourced from (for example) the irrigation of effluent to land or by burial of poor quality product that was not suitable for rendering. Sites K1, K3, T1 and T3 were sampled (Figure 3). The results indicate that any diffuse seepage from the site is having very little influence on the Kahouri Stream, with very little change in the parameters tested from the upstream site (K1) to the downstream site (K3) (Figure 11 and Figure 12).

The unnamed tributary shows increases in unionised ammonia and ammoniacal nitrogen from upstream to downstream (Figure 11). There is no indication that these increases are due to a point source discharge, as there is no concurrent increase in faecal coliform concentration which would be expected of a point source discharge. Therefore, it indicates the presence of diffuse discharges, which is most likely related to the historic, excessive, irrigation of wastewater by Taranaki Abattoirs, a company formally located at the site and prior to the Company taking control of the site, resulting in too much nitrogen being applied to land. The burial of poor quality product too close to the stream could also cause the observed results, though the Company has made assurance that any burial pit will be located well away from any waterways. Both activities have the potential to contaminate the shallow groundwater, which could flow to the unnamed tributary.

For the 2014-2015, 2015-2016 and 2016-2017 periods no irrigation occurred in the western paddock area located adjacent on the Company's land. There was limited irrigation for the 2017-2018 period. It can take some time for the effects of contaminated groundwater to fully manifest in surface water, due to the slow rate that groundwater is replaced by clean water. The unionised ammonia concentration at site T2 on both occasions was well below 0.025 g/m<sup>3</sup>, indicating that there were no toxic impacts on the stream.

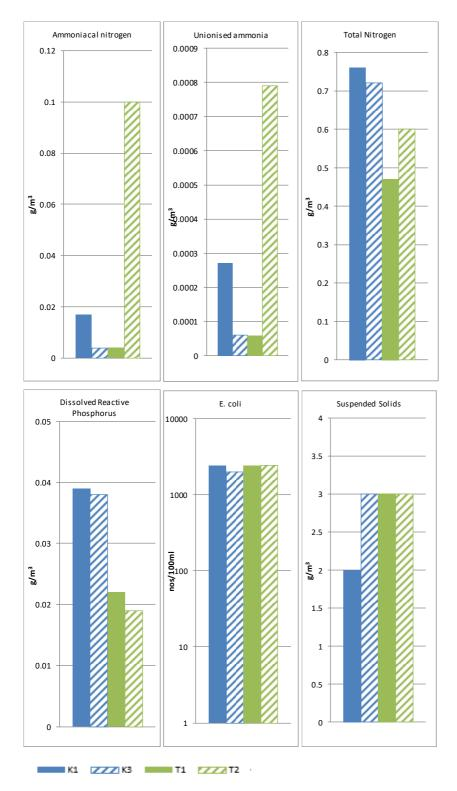
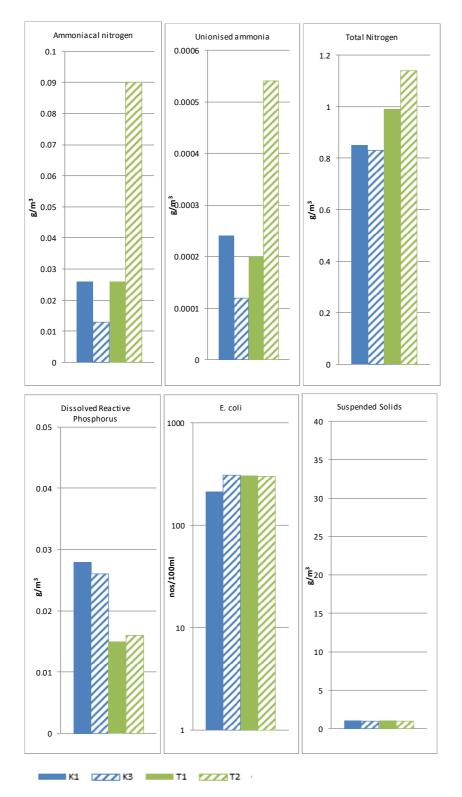


Figure 11 Water quality sampling results for the first synoptic survey





#### 1.1.7.1 Biological monitoring

Spring and summer macroinvertebrate surveys were undertaken for the purpose of monitoring the health of the macroinvertebrate communities of the Kahouri Stream in relation to wastewater management at the site, primarily the discharge of treated wastewater to the stream.

The Council's standard 'kick-sampling' technique was used to collect streambed macroinvertebrates from three sites in the Kahouri Stream on 28 November 2017. Samples were sorted and identified to provide the number of taxa (richness), MCI and SQMCI scores for each site. EPT values were also calculated.

The MCI is a measure of the overall sensitivity of the macroinvertebrate community to the effects of organic pollution in stony streams. It is based on the presence/absence of taxa with varying degrees of sensitivity to environmental conditions. The SQMCI takes into account taxa abundance as well as sensitivity to pollution, and may reveal more subtle changes in communities. It may be the more appropriate index if non-organic impacts are occurring. EPT taxa quantifies the number of mayflies, stoneflies and caddisflies present in the sample, and this can also be expressed as a proportion of the total number of taxa (%EPT).

Significant differences in either MCI or SQMCI between sites indicate the degree of adverse effects (if any) of discharges being monitored.

It should be noted that special condition 13 of the relevant consent (7662-1) includes the following statement:

"The difference in macroinvertebrate community between the upstream control site and the potential impact site immediately below the mixing zone will be examined in order to determine if the discharge has resulted in a 'significant adverse effect on aquatic life'. This will include examining any change in the Semi-Quantitative Macroinvertebrate Community Index [SQMCI], overall composition of the community [including %EPT] and Macroinvertebrate Community Index [MCI]. Should this examination identify a significant adverse effect caused by the discharge, this will constitute a breach of this condition."

The analysis of results was undertaken with this statement in mind.

During this spring survey, the three sites sampled in the Kahouri Stream recorded no significant variation in taxa richness, MCI scores and SQMCI scores except for a decrease in MCI score at site 3. In addition, these sites were largely dominated by the same taxa (e.g. the mayfly *Deleatidium*).

This survey indicates that there was no significant deterioration in community health in a downstream direction, and any changes to the macroinvertebrate communities appear largely natural, and not related to any discharge from the abattoir site. This was supported by the absence of sewage fungus, as determined by microscopic inspection of the samples.

Overall, the Kahouri Stream was in good condition, and with regards to the statement in the consent, an examination of the MCI, SQMCI scores and the %EPT found no indication of a significant adverse effect caused by the discharge, and as such, there was no breach of condition 13 of consent 7662-1 by Ample Group Ltd.

The Council's standard 'kick-sampling' technique was used to collect streambed macroinvertebrates from three sites in the Kahouri Stream on 4 April 2018.

During this summer survey, the three sites sampled in the Kahouri Stream recorded no significant variation in taxa richness, MCI scores and SQMCI scores. In addition, these sites were largely dominated by the same taxa (e.g. the mayflies *Deleatidium*, *Nesameletus* and *Coloburiscus*).

This survey indicates that there was no significant deterioration in community health in a downstream direction. This was supported by the absence of sewage fungus, as determined by microscopic inspection of the samples.

Overall, the Kahouri Stream was in good condition, and with regards to the statement in the consent, an examination of the MCI, SQMCI scores and the %EPT found no indication of a significant adverse effect caused by the discharge, and as such, there was no breach of condition 13 of consent 7662-1 by Ample Group Ltd.

A copy of the reports which discusses these surveys is included in Appendix II.

# 2.2 Investigations, interventions, and incidents

The monitoring programme for the year was based on what was considered to be an appropriate level of monitoring, review of data, and liaison with the Company. During the year matters may arise which require additional activity by the Council, for example provision of advice and information, or investigation of potential or actual causes of non-compliance or failure to maintain good practices. A pro-active approach that in the first instance avoids issues occurring is favoured.

The Council operates and maintains a register of all complaints or reported and discovered excursions from acceptable limits and practices, including non-compliance with consents, which may damage the environment. The incident register includes events where the Company concerned has itself notified the Council. The register contains details of any investigation and corrective action taken.

Complaints may be alleged to be associated with a particular site. If there is potentially an issue of legal liability, the Council must be able to prove by investigation that the identified company is indeed the source of the incident (or that the allegation cannot be proven).

In the 2017-2018 period, the Council was required to record two incidents in relation to lack of verification of a data logger and flow meter and issues with staff gauge and wastewater records, in association with the Company's conditions in resource consents. The Council, after analysing the responses from the Company in regards to the two incidents, intends to issue an infringement notice regarding the lack of staff gauging and wastewater records.

Monitoring year	Total number of unauthorised incidents	Number of incidents related to objectionable odours	Number of non-odour related incidents	Comments
2017-2018	2	0	2	Two incidents relating to the lack of verification of a water meter and data logger and provision of staff gauge and wastewater records
2016-2017	1	0	1	One incident relating to the lack of installation of a water meter and data logger by September 2016 as required by the renewed water take consent.
2015-2016	0	0	0	No recorded incidents
2014-2015	0	0	0	No recorded incidents
2013-2014	2	2	0	Two odour complaints, one of which was associated with confirmed offensive odour beyond the boundary. However due to the consent condition terminology, it was not deemed non-compliant
2012-2013	4	2	2	Two odour complaints, neither of which was substantiated. Two incidents relating to implementation and compliance with new consent conditions – resolved
2011-2012	1	1	0	One odour related incident that did not note any non-compliance
2010-2011	0	0	0	No recorded incidents

Table 8	Summarv	of unauthorised	incidents in	the last sixteen	monitoring years

Monitoring year	Total number of unauthorised incidents	Number of incidents related to objectionable odours	Number of non-odour related incidents	Comments
2009-2010	3	1	2	No substantiated discharges of objectionable odour, one incident relating to 'sewage fungus' in the Kahouri Stream and one technical non-compliance incident.
2008-2009	3	3	0	One substantiated incident relating to objectionable odour.
2007-2008	5	4	1	No substantiated discharges of objectionable odour, one complaint regarding material being carried off site by birds.
2006-2007	5	5	0	One instance of objectionable odour, and one in which non-condensable gases were vented direct to air.
2005-2006	27	25	2	Nine instances of objectionable odour; Odours mainly sourced from cooking of off- spec product, and discharge of inadequately treated cooking gases. Tallow spill and breach of consent condition regarding BOD <sub>5</sub> in receiving water.
2004-2005	19	18	1	11 odours found to be objectionable; Odours mainly sourced from out of spec product; Some odours from worm farm (in summer). Tallow spill.
2003-2004	5	5	-	Odours from prolonged loading and venting of cooker, and problems with condenser/bio-filter. Receiving water quality BOD breach of consent.
2002-2003	1	1	-	Lack of water during cooking resulted in burning.
2001-2002	4	3	1	Odours due to worm farm paunch being moved. Two odour complaints were unsubstantiated.
2000-2001	3	1	2	Odour from out of spec product. Discharge of untreated effluent to stream due to blocked pipe; BOD exceeded in receiving water

# 3 Discussion

# 3.1 Discussion of site performance

In general, the Company's facilities were adequately managed. It should be noted that the number of animals processed by the abattoir was the second lowest number recorded to date at the site and this has probably made it easier for the Company to comply with consent conditions. In terms of compliance with conditions on the air discharge consent, the most concerning issue in previous years was the processing of soft offal outside of the timeframe as defined by the consent. However, over more recent monitoring periods, compliance in this regard has improved markedly as the rendering plant is not in operation. In the 2017-2018 period no odour complaints were received.

Biological sampling has found that discharges have complied with conditions relating to instream effects. Water quality discharges met the requirements of the consent. However, review of the data indicates that the discharge rate has been significantly higher than was signalled during the consent renewal process and this has the potential to result in a dilution rate less than that required by consent.

A review of the irrigation records indicates that there has been an improvement in the amount of nitrogen applied to land, with no paddocks receiving more than the consented limit. Irrigation predominately occurred on the area west of Mountain Road. Of the seven paddocks that received wastewater, two experienced an application depth that exceeded the limit of 24 mm and better paddock rotation is required.

The discharge records also indicated that the majority of the wastewater was discharged to the Kahouri Stream. More wastewater needs to be irrigated to land with less discharges to the Kahouri Stream. Furthermore, more care needs to be taken to ensure that there is adequate capacity in the wastewater ponds so as to avoid wastewater entering the unnamed tributary of the Kahouri Stream.

Record keeping urgently needs to be significantly improved. In particular, staff gauge readings were not recorded and there was a large gap of approximately four months pertaining to wastewater records, as well as numerous missing data values throughout the year.

The water meter needs to be verified to be compliant with a consent condition.

Housekeeping was found to be good through most of the plant during inspections, with the yards kept clean and tidy. Contaminants were usually contained within the wastewater catchment (as opposed to the stormwater catchment) though it was noted on one inspection that there was a small amount of product in an area where it was likely to be washed into the Kahouri Stream.

The spreading of biosolids on land, with regular addition of lime and trace minerals, has been successful. The current consent holder no longer disposes of blood onsite. The worm farm has the potential to cause some odours to occur off site and this area needs to be managed carefully to reduce the likelihood of this particularly during the summer months. This area also needs to be managed, so as to prevent birds from accessing material, and carrying it off site. The Company notifies the Council when disturbance in the worm farm area is planned, as the disturbance has the potential to increase the discharge of odour.

Council has a Wastewater Management Plan (2010), as required by consent 5221-2 and a contingency plan (2013), as required by consent 4055-3. Both plans are well out of date and need to be reviewed by the Company as they both refer to a previous consent holder and the Company may wish to operate differently, such as changing the designation of the western paddocks from cut and carry to grazing.

# 3.2 Environmental effects of exercise of consents

The discharge of wastewater to the Kahouri Stream has not caused any recorded impact on the macroinvertebrate communities of this stream, and the impact on water quality was minimal. There were

increases recorded for some parameters tested with a minor breach in turbidity for one sample. Discharges to the Kahouri Stream should occur only during high flow conditions to allow adequate dilution and assimilation of the discharge.

The irrigation of wastewater was undertaken with no significant adverse effects on the environment. Water quality monitoring continued to indicate an increase in ionised ammonia and ammoniacal nitrogen in the unnamed tributary as it flows through these cut and carry paddocks. This increase is not such that it would have any negative effect on the stream biota.

In relation to air emissions, there were no incidents related to odours beyond the site boundary. The fact that the rendering plant has closed is likely to reduce the number of odour complaints related to the site. It is noted that paunch processed onsite may result in the generation of odour. Odour was noted during one inspection, but no odour was noted outside the boundary and it was not considered likely to cause any off-site effects.

The continuous and maximum daily abstraction rates did not exceed the consent limit for the period where data was available.

## 3.3 Evaluation of performance

A tabular summary of the consent holder's compliance record for the period under review is set out in Table 9 to Table 14.

#### Table 9 Summary of performance for consent 7662-1

Pur	Purpose: To discharge treated wastewater directly into the Kahouri Stream.			
	Condition requirement	Means of monitoring during period under review	Compliance achieved?	
1.	Best practicable option	Inspections	Yes	
2.	Notification prior to any changes to processes	Council notified	N/A	
3.	Prohibits the consent to be exercised while consent 0108- 4 is current	Inspections	Yes	
4.	Install flow meter	Inspections	Yes	
5.	Meter verification documentation submitted	Liaising with consent holder	Yes	
6.	Install staff gauge in Kahouri Stream	Inspections	Yes	
7.	Maintain staff gauge rating curve	Inspections	Yes	
8.	Minimise clean water entering treatment system	Inspections	Yes	
9.	Manage worm bed to minimise discharge to treatment system	Inspections	Yes	
10.	Prohibits the operation of aerators and stirrer while discharge occurs	Inspections	Yes	

	Condition requirement	Means of monitoring during period under review	Compliance achieved?
11.	Discharge shall only occur when flow rates are 330 L/s or greater	Review of records, inspections	Unable to assess no records provide
12.	Minimum dilution ratio of 1 part wastewater to 100 parts receiving water	Review of records, water quality sampling	Unable to assess no records provide
13.	Effects on receiving water beyond the 50 m mixing zone	Water quality sampling, inspections	Yes
14.	Suspended solids and turbidity limits	Water quality sampling	Yes
15.	Safe site access	Inspections	Yes
16.	At least 200 mm of freeboard available	Inspections	Yes
17.	Install and maintain a permanent marker within the aerobic pond	Inspections	Yes
18.	Preference given to discharge to land	Inspections, review of records	No
19.	Manage wastewater treatment system to maximise quality	Inspections	Yes
20.	Total BOD limit	Discharge quality sampling	Yes
21.	Install and maintain a tap on the wastewater line	Inspections	Yes
22.	Monitor and record the discharge	Liaison with consent holder, review of records	No
23.	Riparian management plan	Liaison with consent holder, inspections	Yes
24.	Notification of environmental incidents	Liaison with consent holder, inspections	N/A
25.	Lapse of consent	Consent exercised within lapse period	N/A
26.	Optional review of consent	Not exercised	N/A
	erall assessment of consent comp pect of this consent	bliance and environmental performance in	Good
		e performance in respect of this consent	Improvement required

N/A = not applicable

#### Table 10 Summary of performance for consent 6570-1

Purpose: To discharge degenerating raw product onto and into land in the vicinity of an unnamed tributary of the Kahouri Stream. Means of monitoring during period under Compliance **Condition requirement** review achieved? Best practicable option Inspections Yes 1. Exercise of consent shall be 2. undertaken in accordance Inspections Yes with application documentation 3. Notification prior to exercise Council notified Yes of consent 4. Notification prior to burials Council notified N/A 5. Supply burial management Contingency plan received No plan 6. Only raw material to be Inspections Yes disposed of in burial pits 7. Emergency circumstances Inspections Yes discharges to land 8. No contaminants to enter Inspections and water quality sampling Yes surface water 9. Prohibits adverse effects on Inspections Yes groundwater 10. Consent holder to maintain Request by Council for data Yes and keep records 11. Discharge to be covered Inspections Yes within four hours 12. Minimum of 800mm of compacted soil to be placed Inspections Yes on discharge wastes 13. Site contoured Inspections Yes 14. Pasture re-established Inspections Yes N/A 15. Lapse of consent Consent exercised within lapse period 16. Optional review of consent Not exercised N/A High Overall assessment of consent compliance and environmental performance in respect of this consent Overall assessment of administrative performance in respect of this consent Good

N/A = not applicable

## Table 11 Summary of performance for consent 5221-2

Purpose: To discharge treated wastewater from a treatment system onto and into land in the vicinity of an unnamed tributary of the Kahouri Stream.			
	Condition requirement	Means of monitoring during period under review	Compliance achieved?
1.	Best practicable option	Inspections	Yes
2.	Notification prior to any changes to processes	Council notified	N/A
3.	Install flow meter	Inspections	Yes
4.	Meter verification documentation submitted	Liaising with consent holder	Yes
5.	Follow wastewater irrigation management plan	Inspections	Yes
6.	Update wastewater irrigation management plan	Liaising with consent holder	No
7.	Review wastewater irrigation management plan	Liaising with consent holder	No
8.	Designate a person to manage the irrigation system	Liaising with consent holder, inspections	Yes
9.	Operation of aerator and stirrer	Inspections	Yes
10.	Restrictions on nitrogen levels	Liaising with consent holder, inspections	Yes
11.	Wastewater irrigation management plan submitted prior to nitrogen loading	Liaising with consent holder, inspections	Yes
12.	Wastewater application must not exceed 24 mm	Review of records	No
13.	Sodium absorption ratio shall not exceed 15	Irrigated wastewater quality sampling	Yes
14.	Prohibits discharge to water from irrigation	Inspections	Yes
15.	Restrictions on the wastewater discharge spray zone	Inspections	Yes
16.	Prohibits discharge beyond the boundary of the property	Inspections	Yes
17.	Preference given to discharge to land	Inspections, review of records	No
18.	Application of pond solids to avoid discharge to water	Inspections	Yes
19.	Daily discharge records	Review of records	No
20.	Notification of any environmental incidents	Liaising with consent holder, inspections	Yes
21.	Notification information	Liaising with consent holder, inspections	Yes

Purpose: To discharge treated wastewater from a treatment system onto and into land in the vicinity of an unnamed tributary of the Kahouri Stream.				
Condition requirement	Means of monitoring during period under review	Compliance achieved?		
22. Optional review of consent	Not exercised	N/A		
Overall assessment of consent comp respect of this consent Overall assessment of administrative	Good Improvement required			

#### N/A = not applicable

## Table 12 Summary of performance for consent 7660-1

Purpose: To discharge uncontaminated stormwater to land, in association with meat processing, rendering and associated activities.

	Condition requirement	Means of monitoring during period under review	Compliance achieved?
1.	Best practicable option	Inspections	Yes
2.	Prevent discharge from contamination	Inspections	Yes
3.	Constituents of the discharge	Inspections, water quality sampling	Yes
4.	Optional review of consent	Not exercised	N/A
res	erall assessment of consent comp pect of this consent erall assessment of administrative	Good Good	

#### N/A = not applicable

#### Table 13 Summary of performance for consent 4055-3.

	Purpose: To discharge emissions to air, in association with meat processing, rendering and associated activities				
	Condition requirement	Means of monitoring during period under review	Compliance achieved?		
1.	Best practicable option	Inspections	Yes		
2.	Consent holder to maintain a contingency plan	Inspections	Yes		
3.	Submit contingency plan	Liaising with consent holder	No		
4.	Notification of any changes to plant processes	Liaising with consent holder	Yes		
5.	Prohibits fish being received or processed onsite	Inspections	Yes		
6.	Only offal from purpose killed animals shall be received and processed onsite	Inspections	Yes		

	Condition requirement	Means of monitoring during period under review	Compliance achieved?
7.	Prohibits putrescible materials to be stored onsite	Inspections	Yes
8.	Emissions must be extracted to the biofilter	Inspections	N/A
9.	Discharge temperature must not exceed 35°C	Data review	N/A
10.	Calibration of the temperature detector	Liaising with consent holder	N/A
11.	Record the non-condensable gas line	Liaising with consent holder, inspections	N/A
12.	Minimise emissions	Inspections	Yes
13.	Prohibits objectionable or offensive odour beyond the boundary of the site to the extent where this odour causes an adverse effect	Inspections	Yes
14.	Prohibits objectionable or offensive dust beyond the boundary of the site	Inspections	Yes
15.	Consent holder to notify Council of any adverse environmental incidents.	Liaising with consent holder, inspections	Yes
16.	Optional review of consent	Not exercised	N/A
resp	bect of this consent	pliance and environmental performance in	High

Purpose: To discharge emissions to give in association with meat processing rendering and associated

## N/A = not applicable

## Table 14 Summary of performance for consent 5176-2

Pu	Purpose: To take water from the Kahouri Stream for stock and yard washing purposes.				
Co	ndition requirement	Means of monitoring during period under review	Compliance achieved?		
1.	Best practicable option	Inspections	Yes		
2.	Abstraction rates	Data review	Partial		
3.	Water meter and datalogger installed and maintained	Council notified, inspections	No		
4.	Documentation from a suitably qualified person certifying water measuring and recording equipment	Council notified	No		

Pur	Purpose: To take water from the Kahouri Stream for stock and yard washing purposes.			
Соі	ndition requirement	Means of monitoring during period under review	Compliance achieved?	
5.	Advise Council of broken down or non operational equipment	Council notified, inspections	No	
6.	Accessible and retrievable records	Inspections	Yes	
7.	Abstraction records	Data review	Partial	
8.	Minimum flow in Kahouri Stream	Inspections	Yes	
9.	Intake screened	Inspections	Yes	
10.	Staff gauge	Inspection	Yes	
11.	Consent given effect	Council notified, data review	Yes	
12.	Optional review of consent	Not exercised	N/A	
res	erall assessment of consent com pect of this consent erall assessment of administrativ	Good Improvement required		

#### N/A = not applicable

During the year, the Company demonstrated a good level of environmental performance and improvement was required for administrative performance with the resource consents as defined in Section 1.1.4. During the year under review there were two incidents recorded that related to the companies activities. The previous monitoring report indicated that the consent holder needed to give a higher priority to administrative performance and consent compliance. The results of the monitoring undertaken in the 2017-18 period indicates that improvement is still needed.

#### Table 15 Evaluation of environmental performance over time

Year	Consent no	High	Good	Improvement required	Poor
2010	0108-4		1		
	4055-3		1		
	5176-1		1		
	5221-2	1			
	6570-1		1		
2011	0108-4		1		
	4055-3		1		
	5176-1		1		
	5221-2	1			
	6570-1		1		
2012	0108-4		1		
	4055-3		1		

Year	Consent no	High	Good	Improvement required	Poor
	5176-1		1		
	5221-2		1		
	6570-1		1		
	4055-3		1		
	5176-2		1		
2012	5221-1			1	
2013	6570-1			1	
	7660-1		1		
	7662-1		1		
	4055-3	1			
	5176-2	1			
	5221-1		1		
2014	6570-1		1		
	7660-1	1			
	7662-1		1		
	4055-3	1			
	5176-2	1			
	5221-1		1		
2015	6570-1		1		
	7660-1	1			
	7662-1		1		
	4055-3	1			
	5176-2	1			
	5221-1		1		
2016	6570-1	1			
	7660-1	1			
	7662-1		1		
	4055-3	1			
2017	5176-2			1	
	5221-2		1		
	6570-1		1		
	7660-1		1		
	7662-1		1		
2018	4055-3	1			
	5176-2		1		
	5221-2		1		

Year	Consent no	High	Good	Improvement required	Poor
	6570-1	1			
	7660-1		1		
	7662-1		1		
Totals		15	33	3	0

## 3.4 Recommendations from the 2016-2017 Annual Report

In the 2016-2017 Annual Report, it was recommended:

- 1. THAT monitoring of consented activities at Ample Group Ltd in the 2017-2018 year continue at the same level as in 2016-2017.
- 2. THAT the option for a review of resource consents in June 2018, as provided for by conditions of consents 5221-2, 7662-1 and 4055-3, not be exercised, on the grounds that the consents are adequate to deal with the activities currently undertaken.

# 3.5 Alterations to monitoring programmes for 2018-2019

In designing and implementing the monitoring programmes for air/water discharges in the region, the Council has taken into account:

- the extent of information made available by previous authorities;
- its relevance under the RMA;
- its obligations to monitor emissions/discharges and effects under the RMA; and
- to report to the regional community.

The Council also takes into account the scope of assessments required at the time of renewal of permits, and the need to maintain a sound understanding of industrial processes within Taranaki emitting to the atmosphere/discharging to the environment.

It is proposed that for 2017-2018 monitoring is maintained at the same level as the 2016-2017 year.

Although it is recommended that monitoring continue to be on a limited scale compared with previous years, if an increase in throughput at the plant sees an increase in the amount of nitrogen applied to land, it may be necessary to increase sampling of the irrigated wastewater, wastewater to the Kahouri Stream, and to expand the current synoptic survey to include sites east of Mountain Road. Previously, sampling of irrigated wastewater was on six occasions instead of four and wastewater and receiving environment sampling to the Kahouri Stream was on three occasions instead of two.

## 3.6 Exercise of optional review of consent

Resource consents 5221-2, 7662-1 and 4055-3 provide for an optional review of the consent in June of any year. Conditions of these consents allow the Council to review the consent, if there are grounds. For consent 5221-2, these grounds are as follows:

a. Ensuring that the conditions are adequate to deal with any adverse effects on the environment arising from the exercise of this resource consent, and in particular to address any more than minor adverse effects relating to water quality issues; and

b. To determine any measures that may be appropriate to comply with condition 1 of this consent, and which are necessary to address any adverse effects relating to the wastewater discharges from the site.

For consent 7662-1, these grounds are as follows:

- a. Ensuring that the conditions are adequate to deal with any adverse effects on the environment arising from the exercise of this resource consent, and in particular to address any more than minor adverse effects relating to water quality issues;
- b. To take into account any Act of Parliament, regulation, national policy statement [including the National Policy Statement for Freshwater Management 2011], regional policy statement or regional rule which relates to limiting, recording, mitigating, setting or amending any limits or other criteria relating to nutrients, ecological health or other water quality parameters; and
- c. To determine any measures that may be appropriate to comply with condition 1 of this consent, and which are necessary to address any adverse effects relating to the wastewater discharges from the site.

In considering whether to initiate a review of consent 7662-1, the Council will take into account any views received from the DOC and Fish and Game New Zealand (Taranaki Region).

For consent 4055-3, these grounds are as follows:

- a. Ensuring that the conditions are adequate to deal with any adverse effects on the environment arising from the exercise of this resource consent, and in particular to address any more than minor adverse effects relating to odour discharges from the site; and
- b. To determine any measures that may be appropriate to comply with condition 1 of this consent and which are necessary to address any adverse effects of odour from the site.

For all consents, there is reference to condition 1, which relates to the consent holder adopting the best practicable option to prevent or minimise any adverse effects on the environment from the exercise of these consents.

Based on the results of monitoring in the year under review, and in previous years as set out in earlier annual compliance monitoring reports, it is considered that there are no grounds that require a review to be pursued or grounds to exercise the review option.

A recommendation to this effect is presented in Section 4 of this report. However, it should be noted that the consent holder may initiate the review process, to ensure the consents adequately cover change in processes, especially with regard to wastewater management.

## 4 Recommendations

- 1. THAT monitoring of consented activities at Ample Group Ltd in the 2018-2019 year be altered by:
  - a. Reducing the number of wastewater to land samples from four to two; and
  - b. Removing dissolved oxygen sampling.
- 2. THAT should there be issues with environmental or administrative performance in 2018-2019, monitoring may be adjusted to reflect any additional investigation or intervention as found necessary.
- 3. THAT the Council works closely with the Company in the 2018-2019 monitoring year to ensure administrative performance, particularly in regard to recording hydrological and wastewater data.
- 4. THAT the Council works closely with the Company in the 2018-2019 monitoring year to ensure environmental performance, particularly in regard to wastewater discharge volumes to the Kahouri Stream and paddocks.
- 5. THAT the option for a review of resource consents in June 2019, as provided for by conditions of consents 5221-2, 7662-1 and 4055-3, not be exercised, on the grounds that the consents are adequate to deal with the activities currently undertaken.

# Glossary of common terms and abbreviations

The following abbreviations and terms may be used within this report:

Biomonitoring	Assessing the health of the environment using aquatic organisms.
BOD	Biochemical oxygen demand. A measure of the presence of degradable organic matter, taking into account the biological conversion of ammonia to nitrate.
BODF	Biochemical oxygen demand of a filtered sample.
Bund	A wall around a tank to contain its contents in the case of a leak.
CBOD	Carbonaceous biochemical oxygen demand. A measure of the presence of degradable organic matter, excluding the biological conversion of ammonia to nitrate.
COD	Chemical oxygen demand. A measure of the oxygen required to oxidise all matter in a sample by chemical reaction.
Conductivity	Conductivity, an indication of the level of dissolved salts in a sample, usually measured at 20°C and expressed in mS/m.
Cumec	A volumetric measure of flow- 1 cubic metre per second (1 $m^3s^{-1}$ ).
DO	Dissolved oxygen.
DRP	Dissolved reactive phosphorus.
E.coli	Escherichia coli, an indicator of the possible presence of faecal material and pathological micro-organisms. Usually expressed as colony forming units per 100 millilitre sample.
Ent	Enterococci, an indicator of the possible presence of faecal material and pathological micro-organisms. Usually expressed as colony forming units per 100 millilitre of sample.
FC	Faecal coliforms, an indicator of the possible presence of faecal material and pathological micro-organisms. Usually expressed as colony forming units per 100 millilitre sample.
Fresh	Elevated flow in a stream, such as after heavy rainfall.
g/m²/day	grams/metre²/day.
g/m³	Grams per cubic metre, and equivalent to milligrams per litre (mg/L). In water, this is also equivalent to parts per million (ppm), but the same does not apply to gaseous mixtures.
Incident	An event that is alleged or is found to have occurred that may have actual or potential environmental consequences or may involve non-compliance with a consent or rule in a regional plan. Registration of an incident by the Council does not automatically mean such an outcome had actually occurred.
Intervention	Action/s taken by Council to instruct or direct actions be taken to avoid or reduce the likelihood of an incident occurring.
Investigation	Action taken by Council to establish what were the circumstances/events surrounding an incident including any allegations of an incident.

Incident Register	The Incident Register contains a list of events recorded by the Council on the basis that they may have the potential or actual environmental consequences that may represent a breach of a consent or provision in a Regional Plan.
L/s	Litres per second.
m <sup>2</sup>	Square Metres.
MCI	Macroinvertebrate community index; a numerical indication of the state of biological life in a stream that takes into account the sensitivity of the taxa present to organic pollution in stony habitats.
mS/m	Millisiemens per metre.
Mixing zone	The zone below a discharge point where the discharge is not fully mixed with the receiving environment. For a stream, conventionally taken as a length equivalent to 7 times the width of the stream at the discharge point.
NH <sub>4</sub>	Ammonium, normally expressed in terms of the mass of nitrogen (N).
NH₃	Unionised ammonia, normally expressed in terms of the mass of nitrogen (N).
NO <sub>3</sub>	Nitrate, normally expressed in terms of the mass of nitrogen (N).
NTU	Nephelometric Turbidity Unit, a measure of the turbidity of water.
O&G	Oil and grease, defined as anything that will dissolve into a particular organic solvent (e.g. hexane). May include both animal material (fats) and mineral matter (hydrocarbons).
рН	A numerical system for measuring acidity in solutions, with 7 as neutral. Numbers lower than 7 are increasingly acidic and higher than 7 are increasingly alkaline. The scale is logarithmic i.e. a change of 1 represents a ten-fold change in strength. For example, a pH of 4 is ten times more acidic than a pH of 5.
Physicochemical	Measurement of both physical properties (e.g. temperature, clarity, density) and chemical determinants (e.g. metals and nutrients) to characterise the state of an environment.
Resource consent	Refer Section 87 of the RMA. Resource consents include land use consents (refer Sections 9 and 13 of the RMA), coastal permits (Sections 12, 14 and 15), water permits (Section 14) and discharge permits (Section 15).
RMA	Resource Management Act 1991 and including all subsequent amendments.
SS	Suspended solids.
SQMCI	Semi quantitative macroinvertebrate community index.
Temp	Temperature, measured in °C (degrees Celsius).
Turb	Turbidity, expressed in NTU.
UI	Unauthorised Incident.

\*an abbreviation for a metal or other analyte may be followed by the letters 'As', to denote the amount of metal recoverable in acidic conditions. This is taken as indicating the total amount of metal that might be solubilised under extreme environmental conditions. The abbreviation may alternatively be followed by the letter 'D', denoting the amount of the metal present in dissolved form rather than in particulate or solid form.

For further information on analytical methods, contact a Science Services Manager.

# **Bibliography and references**

- Taranaki Regional Council (2017): Ample Group Limited Monitoring Programme Report 2016-2017. Technical Report 2017-71.
- Taranaki Regional Council (2016): *Ample Group Limited Monitoring Programme Report 2015-2016*. Technical Report 2016-116.
- Taranaki Regional Council (2015): Gold International Meat Processors Limited Monitoring Programme Report 2014-2015. Technical Report 2015-22.
- Taranaki Regional Council (2014): *Taranaki Abattoirs Limited Monitoring Programme Report 2010-2014*. Technical Report 2014-57.
- Taranaki Regional Council (2011): *Kahouri Stream Monitoring Programme Annual Report 2009-2010*. Technical Report 10-99.
- Taranaki Regional Council (2010): *Kahouri Stream Monitoring Programme Annual Report 2008-2009*. Technical Report 09-99.
- Taranaki Regional Council (2009b): *Kahouri Stream Monitoring Programme Annual Report 2007-2008*. Technical Report 08-93.
- Taranaki Regional Council (2009a): *Kahouri Stream Monitoring Programme Annual Report 2006-2007*. Technical Report 07-118.
- Taranaki Regional Council (2006a): *Kahouri Stream Monitoring Programme Annual Report 2005-2006*. Technical Report 06-69.
- Taranaki Regional Council (2005): *Kahouri Stream Monitoring Programme Annual Report 2004-2005*. Technical Report 05-73.
- Taranaki Regional Council (2004): *Kahouri Stream Monitoring Programme Annual Report 2003-2004*. Technical Report 04-66.
- Taranaki Regional Council (2003): *Kahouri Stream Monitoring Programme Annual Report 2002-2003*. Technical Report 03-26.
- Taranaki Regional Council (2002): *Kahouri Stream Monitoring Programme Annual Report 2001-2002*. Technical Report 02-27.
- Taranaki Regional Council (2001): Kahouri Stream Discharge Permits Annual Monitoring Report 2000-2001. Technical Report 01-20.
- Taranaki Regional Council (2000): Kahouri Stream Discharge Permits Annual Monitoring Report 1999-2000. Technical Report 00-39.
- Taranaki Regional Council (1999): Kahouri Stream Discharge Permits Annual Monitoring Report 1998-99. Technical Report 99-60.
- Taranaki Regional Council (1998): Kahouri Stream Discharge Permits Annual Monitoring Report 1997-98. Technical Report 98-89.
- Taranaki Regional Council (1997): Kahouri Stream Discharge Permits Annual Monitoring Report 1996-97. Technical Report 97-42.
- Taranaki Regional Council (1996): Kahouri Stream Discharge Permits Annual Monitoring Report 1995-96. Technical Report 96-37.

- Taranaki Regional Council (1995): Kahouri Stream Discharge Permits Annual Monitoring Report 1994-95. Technical Report 95-75.
- Taranaki Regional Council (1994): Kahouri Stream Discharge Permits Annual Monitoring Report 1993-94. Technical Report 94-48.
- Taranaki Regional Council (1993): Kahouri Stream Discharge Permits Annual Monitoring Report 1993-94. Technical Report 93-17.

# Appendix I

# Resource consents held by Ample Group Ltd

(For a copy of the signed resource consent please contact the TRC Consents department)

## Discharge Permit Pursuant to the Resource Management Act 1991 a resource consent is hereby granted by the Taranaki Regional Council

Name of	Gold International Meat Processors Limited
Consent Holder:	PO Box 12
	Inglewood 4347

- Decision Date: 07 November 2011
- Commencement Date: 07 November 2011

## **Conditions of Consent**

- Consent Granted: To discharge emissions to air, namely odour and dust, in association with meat processing, rendering and associated activities including waste treatment and disposal activities
- Expiry Date: 01 June 2028
- Review Date(s): June of any year
- Site Location: 3326 Mountain Road and 17 Monmouth Extension, Stratford
- Legal Description: Sec 62 Manganui Dist Blk XIII Huiroa SD, Pt Sec 12 Blk XIII Huiroa SD and Pt Sec 2-4 Blk I Ngaere SD
- Grid Reference (NZTM) 1709506E-5647939, 1709815E-5647783N, 1709874E-5647570N, 1709423E-5647438N and between 1709871E-5647776N, 1710911E-5647381N, 1710905E-5647127N, 1710301E-5647038N, 1710241E-5647326N, 1710019E-5647280N

#### **General condition**

a. The consent holder shall pay to the Taranaki Regional Council all the administration, monitoring and supervision costs of this consent, fixed in accordance with section 36 of the Resource Management Act 1991.

#### **Special conditions**

#### **General conditions**

- 1. The consent holder shall at all times adopt the best practicable option, as defined in section 2 of the Resource Management Act 1991, to prevent or minimise any adverse effects on the environment from the exercise of this consent.
- 2. On-site operations shall be undertaken in accordance with the *Contingency Plan for Taranaki Abattoir Co. (1992) Ltd and Stratford By Products Ltd,* submitted with the application (which details the management procedures to be undertaken on site to mitigate adverse odour effects), or any subsequent reviews.

Note: Where there may be inconsistencies between the information provided within the Plan and conditions of this consent, the conditions apply.

- 3. The consent holder shall update and submit to the Taranaki Regional Council, the *Contingency Plan for Taranaki Abattoir Co. (1992) Ltd and Stratford By Products Ltd* every two years so that, to the satisfaction of the Chief Executive of the Taranaki Regional Council, the Plan details how discharges to air from the site will be managed to ensure compliance with conditions 13 and 14 of this consent. The Plan shall include but not necessarily be limited to:
  - a) A description of the environmental effects being managed;
  - b) The identification of key personnel responsible for managing and implementing the management system for mitigating adverse effects;
  - c) A description of the activities on site and describe the main potential sources of odour emissions;
  - d) A description of storage and treatment procedures(including specification of storage times and preservative dosing concentrations) for ensuring that only high quality raw material is processed;
  - e) The identification and description of the odour and dust mitigation measures in place;
  - f) The identification and description of relevant operating procedures and parameters that need to be controlled to minimise emissions;
  - g) A description of contingency procedures for addressing emergency situations at the plant (such as equipment failure or spillage of raw material or chemicals) which could result in a discharge to air of odorous emissions that are offensive and objectionable beyond the boundary of the plant;

- h) A description of monitoring and maintenance procedures for managing the odour mitigation measures including record keeping of control parameters and maintenance checks; and
- i) Details of staff training proposed to enable staff to appropriately manage the odour mitigation measures.
- 4. The consent holder shall notify the Chief Executive, Taranaki Regional Council, prior to undertaking any alterations to the plant, operations or processes which may significantly change the nature or quantity of contaminants discharged to air from the site. Any such change shall then only occur following receipt of any necessary approvals under the Resource Management Act 1991.

#### **Process control**

- 5. No fish or fish parts shall be received or processed on site.
- 6. Only offal derived from purpose killed animals shall be received and processed on site.
- 7. No putrescible materials shall be stored or left in any manner on site which causes them to putrefy and create an odour nuisance.
- 8. Emissions produced during and on the release of all rendering cooks shall be extracted to the biofilter for treatment prior to discharge.
- 9. The inlet temperature of the extracted air at the duct ahead of the biofilter shall not exceed 35°C for more than 15 minutes continuously at any one time.
- 10. The consent holder shall calibrate the temperature detector and recorder on the noncondensable gas line on a yearly basis. The calibration results shall be provided to the Chief Executive, Taranaki Regional Council.
- 11. The consent holder shall maintain the temperature detector and recorder on the noncondensable gas line so that it is in effective working order at all times.
- 12. The consent holder shall minimise the emissions and impacts of contaminants discharged into air from the site by the proper and effective operation, supervision, maintenance and control of all equipment and processes.

#### Odour

13. There shall be no objectionable or offensive odour to the extent that it causes an adverse effect at or beyond the boundary of the site.

Notes: For the purposes of this condition:

- The site is defined as Sec 62 Manganui Dist Blk XIII Huiroa SD (Consent holder's site), and Pt Sec 12 Blk XIII Huiroa SD and Pt Secs 2-4 Blk I Ngaere SD (Gilbert Farms' site); and
- Assessment under this condition shall be in accordance with the *Good Practice Guide for Assessing and Managing Odour in New Zealand, Air Quality Report 36, Ministry for the Environment, 2003.*

#### Dust

- 14. The discharges authorised by this consent shall not give rise to suspended or deposited dust at or beyond the boundary of the site that, in the opinion of at least one enforcement officer of the Taranaki Regional Council, is offensive or objectionable. For the purpose of this condition, discharges in excess of the following limits are deemed to be offensive or objectionable:
  - a) dust deposition rate of  $0.13 \text{ g/m}^2/\text{day}$ ; and/or
  - b) suspended dust level of  $3 \text{ mg/m}^3$ .

Note: For the purposes of this condition the site is defined as Sec 62 Manganui Dist Blk XIII Huiroa SD

#### **Incident notification**

15. Any incident related to this consent that results, or could result, in an adverse effect on the environment shall be notified to the Taranaki Regional Council as soon as practicable, together with the reasons for the incident, and measures taken to mitigate the effects of the incident and prevent a recurrence.

Note: For notification purposes, at the grant date of this consent, the Taranaki Regional Council's phone number is 0800 736 222 (24 hour service).

#### Review

- 16. In accordance with section 128 and section 129 of the Resource Management Act 1991, the Taranaki Regional Council may serve notice of its intention to review, amend, delete or add to the conditions of this resource consent by giving notice of review during the month of June in any year for any of the following purposes:
  - a) Ensuring that the conditions are adequate to deal with any adverse effects on the environment arising from the exercise of this resource consent, and in particular to address any more than minor adverse effects relating to odour discharges from the site; and
  - b) To determine any measures that may be appropriate to comply with condition 1 of this consent, and which are necessary to address any adverse effects of odour from the site.

Transferred at Stratford on 13 October 2014

For and on behalf of Taranaki Regional Council

A D McLay **Director - Resource Management** 

## Water Permit Pursuant to the Resource Management Act 1991 a resource consent is hereby granted by the Taranaki Regional Council

Name of	Ample Group Limited
Consent Holder:	PO Box 193
	Stratford 4352

- Decision Date: 7 July 2016
- Commencement Date: 7 July 2016

## **Conditions of Consent**

Consent Granted:	To take water from the Kahouri Stream for stock and yard washing purposes
Expiry Date:	1 June 2034
Review Date(s):	June 2019 and every 3 years thereafter
Site Location:	3396 Mountain Road, Stratford
Grid Reference (NZTM)	1709640E-5647873N

Catchment: Patea

Tributary: Kahouri

For General, Standard and Special conditions pertaining to this consent please see reverse side of this document

Page 1 of 3

### **General condition**

a. The consent holder shall pay to the Taranaki Regional Council all the administration, monitoring and supervision costs of this consent, fixed in accordance with section 36 of the Resource Management Act 1991.

### **Special conditions**

- 1. At all times the consent holder shall adopt the best practicable option to prevent or minimise any actual or likely adverse effect on the environment associated with the abstraction of water from the Kahouri Stream, including, but not limited to, the efficient and conservative use of water.
- 2. The rate of taking shall not exceed 3.25 litres per second, and the volume taken in any 24 hour period ending at midnight (New Zealand Standard Time) shall not exceed 178 cubic metres.
- 3. Before 1 September 2016 the consent holder shall install, and thereafter maintain a water meter and a datalogger at the site of taking (or a nearby site in accordance with Regulation 10 of the *Resource Management (Measurement and Reporting of Water Takes) Regulations 2010.* The water meter and datalogger shall be tamper-proof and shall measure and record the rate and volume of water taken to an accuracy of ± 5%. Records of the date, the time and the rate and volume of water taken at intervals not exceeding 15 minutes, shall be made available to the Chief Executive, Taranaki Regional Council at all reasonable times.

Note: Water meters and dataloggers must be installed, and regularly maintained, in accordance with manufacturer's specifications in order to ensure that they meet the required accuracy. Even with proper maintenance water meters and dataloggers have a limited lifespan.

- 4. The consent holder shall provide the Chief Executive, Taranaki Regional Council with a document from a suitably qualified person certifying that water measuring and recording equipment required by the conditions of this consent ('the equipment'):
  - a. has been installed and/or maintained in accordance with the manufacturer's specifications; and/or
  - b. has been tested and shown to be operating to an accuracy of  $\pm 5\%$ .

The documentation shall be provided:

- a) within 30 days of the installation of a water meter or datalogger;
- b) at other times when reasonable notice is given and the Chief Executive, Taranaki Regional Council has reasonable evidence that the equipment may not be functioning as required by this consent; and
- c) no less frequently than once every five years.
- 5. If any measuring or recording equipment breaks down, or for any reason is not operational, the consent holder shall advise the Chief Executive, Taranaki Regional Council immediately. Any repairs or maintenance to this equipment must be undertaken by a suitably qualified person and a maintenance report provided to the Chief Executive, Taranaki Regional Council within 30 days of the work occurring.

- 6. Any water meter or datalogger shall be accessible to Taranaki Regional Council officers at all reasonable times for inspection and/or data retrieval. In addition the data logger shall be designed and installed so that Taranaki Regional Council officers can readily verify that it is accurately recording the required information.
- 7. The records of water taken:
  - a. be in a format that, in the opinion of the Chief Executive, Taranaki Regional Council, is suitable for auditing;
  - b. specifically record the water taken as 'zero' when no water is taken; and
  - c. for each 12-month period ending on 30 June, be provided to the Chief Executive, Taranaki Regional Council within one month after end of that period.
- 8. No taking shall occur when the flow in the Kahouri Stream immediately downstream of the intake point is less than 55 litres per second.
- 9. The consent holder shall ensure that the intake is screened to avoid fish (in all stages of their life-cycle) entering the intake or being trapped against the screen.
- 10. A staff gauge shall be installed and a low flow rating curve established and maintained that determines the flow in the Kahouri Stream immediately downstream of the take site. The cost of the installation, and the establishment and maintenance of the rating shall be met by the consent holder.
- 11. This consent shall lapse on 30 September 2021, unless the consent is given effect to before the end of that period or the Taranaki Regional Council fixes a longer period pursuant to section 125(1)(b) of the Resource Management Act 1991.
- 12. In accordance with section 128 and section 129 of the Resource Management Act 1991, the Taranaki Regional Council may serve notice of its intention to review, amend, delete or add to the conditions of this resource consent by giving notice of review during the month of June 2019 and at 3 yearly intervals thereafter for the purposes of:
  - a. ensuring that the conditions are adequate to deal with any adverse effects on the environment arising from the exercise of this resource consent, which were either not foreseen at the time the application was considered or which it was not appropriate to deal with at the time; and/or
  - b. requiring continuous measuring and recording of the flow immediately downstream of the take site; and/or
  - c. requiring any data collected in accordance with the conditions of this consent to be transmitted directly to the Taranaki Regional Council's computer system, in a format suitable for providing a 'real time' record over the internet.

Signed at Stratford on 7 July 2016

For and on behalf of Taranaki Regional Council

A D McLay Director - Resource Management

## Discharge Permit Pursuant to the Resource Management Act 1991 a resource consent is hereby granted by the Taranaki Regional Council

Name of Consent Holder:	Ample Group Limited 3396 Mountain Road RD 24 Stratford 4394
Decision Date:	7 November 2011

Commencement Date: 7 November 2011

## **Conditions of Consent**

- Consent Granted: To discharge treated wastewater, pond solids from a wastewater treatment system, vermicast and blood onto and into land
- Expiry Date: 1 June 2028
- Review Date(s): June of any year
- Site Location: 3326 Mountain Road and 17 Monmouth Road Extension, Stratford
- Legal Description: Sec 62 Manganui Dist Blk XIII Huiroa SD, Pt Sec 12 Blk XIII Huiroa SD and pt Sec 2-4 Blk I Ngaere SD
- Grid Reference (NZTM) Between 1709506E-5647939, 1709815E-5647783N, 1709874E-5647570N, 1709423E-5647438N and between 1709871E-5647776N, 1710911E-5647381N, 1710905E-5647127N, 1710301E-5647038N, 1710241E-5647326N, 1710019E-5647280N
- Catchment: Patea

Tributary: Kahouri

For General, Standard and Special conditions pertaining to this consent please see reverse side of this document

Page 1 of 6

#### **General condition**

a. The consent holder shall pay to the Taranaki Regional Council all the administration, monitoring and supervision costs of this consent, fixed in accordance with section 36 of the Resource Management Act 1991.

#### **Special conditions**

#### **General conditions**

- 1. The consent holder shall at all times adopt the best practicable option, as defined in section 2 of the Resource Management Act 1991, to prevent or minimise any adverse effects on the environment from the exercise of this consent.
- 2. The consent holder shall notify the Chief Executive, Taranaki Regional Council, prior to making any changes to the processes or operations undertaken at the site, or chemicals used or stored on site that could alter the nature of the discharge. Any such change shall then only occur following receipt of any necessary approvals under the Resource Management Act 1991.

#### **Pre-activity requirements**

3. Before exercising this consent the consent holder shall install, and thereafter maintain, a flow meter. The flow meter shall measure the volume of the discharge to land to an accuracy of  $\pm$  5%.

Notes: Flow meters must be installed, and regularly maintained, in accordance with the manufacturer's specifications in order to ensure that they meet the required accuracy. Even with proper maintenance flow meters have a limited lifespan.

A single flow meter may be installed for the purposes of meeting this condition and condition 4 of consent 7662-1 provided that the records submitted in accordance with condition 19 of this consent and condition 22 of consent 7662-1 clearly differentiate between the two receiving environments.

#### Flow meter certification

- 4. The consent holder shall provide the Chief Executive, Taranaki Regional Council with documentation from a suitably qualified person certifying that the flow meter:
  - a) has been installed and/or maintained in accordance with the manufacturers' specifications; and/or
  - b) has been tested and shown to be operating to an accuracy of  $\pm 5\%$ .

The documentation shall be provided:

- (i) within 30 days of the installation of a flow meter;
- (ii) at other times when reasonable notice is given and the Chief Executive, Taranaki Regional Council has reasonable evidence that the flow meter may not be functioning as required by this consent; and
- (iii) no less frequently than once every five years.

#### Management plan

- 5. The consent shall be exercised in accordance with the procedures set out in the Wastewater Irrigation Management Plan (submitted as further information to the application). In the case of any contradiction between the Plan and the conditions of this resource consent, the conditions of this resource consent shall prevail.
- 6. Within one month of the grant date of this consent, the consent holder shall amend and re-submit the Wastewater Irrigation Management Plan described in condition 5 of this consent so that, to the satisfaction of the Chief Executive, Taranaki Regional Council, the Plan details how the discharge will be managed to ensure that the conditions of this consent will be met. The Plan shall be amended to include, but not necessarily be limited to, the following details:
  - a) how the irrigation areas will be identified [e.g. paddock numbering system or large land areas broken down into 1 ha lots and numbered] and a plan/drawing showing the location and extent of each identified area. This system shall be used for record keeping purposes under condition 19;
  - b) the surface area of each irrigation area identified under clause a) above;
  - c) identification of the location and extent of irrigation main lines and hydrant locations on an aerial plan/drawing; and
  - d) the surface area of land required for a range of wastewater discharge volume scenarios, or a calculation which shows how the required land area will be worked out each time irrigation is initiated, to ensure that condition 10 will be met.
- 7. The Wastewater Irrigation Management Plan described in condition 5 of this consent shall be subject to review by the consent holder every two years from the commencement of consent, or upon two months notice by either the consent holder or the Taranaki Regional Council so that, to the satisfaction of the Chief Executive Taranaki Regional Council, the Plan details how discharges to land will be managed to ensure that the conditions of this consent are complied with. The Plan shall include but not necessarily be limited to:
  - a) the results of investigating the practicalities of increasing the land area available for irrigation and/or increasing wastewater application loading rates through implementing cut and carry areas, including the provision of supporting evidence for the outcome of the investigation;
  - b) designated application areas and buffer zones for streams and the property boundaries;
  - c) selection of appropriate irrigation methods for different types of terrain;
  - d) application rate and duration;
  - e) application frequency and nitrogen loading rate;
  - f) farm management and operator training;
  - g) soil and herbage management;
  - h) prevention of runoff and ponding;
  - i) minimisation and control of offsite odour and spray drift effects;
  - j) operational control and maintenance of the spray irrigation system;
  - k) monitoring of the effluent [physicochemical];
  - 1) monitoring of soils and herbage [physicochemical];
  - m) monitoring of groundwater beneath and beyond the irrigated area [physicochemical] (if required in accordance with condition 11 of this consent);
  - n) monitoring of local water supplies and remediation;
  - o) mitigation measures, including riparian planting and fencing;

- p) reporting monitoring data;
- q) monitoring of the tributaries draining the property;
- r) procedures for responding to complaints;
- s) notification to the council of non-compliance with the conditions of this consent;
- t) procedures for recording maintenance and repairs;
- u) procedures for draining and flushing the irrigation mainlines and laterals to prevent anaerobic conditions.

The objective of the plan shall be to minimise discharges to the Kahouri Stream under consent 7662-1 and maximise discharges to land.

A copy of the reviewed Plan shall be provided to the Department of Conservation and Fish and Game New Zealand (Taranaki Region), and the Taranaki Regional Council will take into account any comments received (within a two week timeframe from when the Plan was provided).

Note: For ease of assessment, the consent holder shall highlight the areas of the reviewed Plan where changes have been made from the previous Plan.

8. The consent holder shall designate a person with the necessary qualifications and/or experience to manage the wastewater irrigation system. This person shall be regularly trained on the content and implementation of the Wastewater Irrigation Management Plan, and shall be advised immediately of any revision or additions to the wastewater irrigation management plan.

#### **Application restrictions**

- 9. The aerator and stirrer shall be operated within the final pond of the wastewater treatment system while wastewater is being irrigated to land.
- 10. Over any 12 month period the Total Nitrogen applied to any hectare of land as a result of the wastewater, pond solids, blood and/or vermicast discharges and any other nitrogen inputs [e.g. urea] shall be no more than:
  - a) 200 kg for areas used for grazing; and
  - b) 600 kg for areas used for cut and carry, subject to condition 11 below.
- 11. Prior to applying a Total Nitrogen loading that exceeds 200 kg/ha/year in accordance with condition 10 (b) above, the consent holder shall amend and re-submit the Wastewater Irrigation Management Plan described in condition 5 so that, to the satisfaction of the Chief Executive, Taranaki Regional Council, the Plan details how the discharge will be managed to ensure that the conditions of this consent will be met. The Plan shall be amended to include, but not necessarily be limited to, procedures for monitoring and reporting on soil and groundwater quality.
- 12. The wastewater application depth within any area of irrigation shall not exceed 24 mm over any 15 day period.
- 13. The sodium absorption ratio [SAR] of the wastewater shall not exceed 15.

- 14. There shall be no discharge to water as a result of irrigating wastewater to land. In order to ensure there is no such discharge:
  - a) no irrigation shall occur closer than 25 m to any surface water body;
  - b) the discharge shall not result in surface ponding that remains for more than three hours after the discharge has ceased;
  - c) the discharge shall not occur on land with a slope that is likely to result in runoff; and
  - d) notwithstanding condition 12, the discharge shall not occur at a rate at which it cannot be assimilated by the soil/pasture system.
- 15. The extent of the wastewater discharge spray zone shall be at least:
  - a) 25 metres away from the bank of any surface waterbody;
  - b) 50 metres away from any bore, well or spring used for water supply;
  - c) 150 metres away from any dwellinghouse situated off the site, unless the written approval of the owner/occupier has been obtained to allow the discharge at a closer distance; and
  - d) 15 metres from State Highway 3.
- 16. No discharges, including spray drift, shall occur at or beyond the boundary of any property on which the discharge is occurring.
- 17. As far as practicable, discharges to the Kahouri Stream shall be minimised and discharges to land under consent 5221-2 maximised. This means that even at times when 1:100 dilution can be achieved in the Kahouri Stream, discharges shall be irrigated to land unless the land is saturated and consequently is incapable of accepting the discharge.
- 18. The application of pond solids, vermicast and/or blood to land shall be undertaken in a manner which avoids a discharge to surface water.

#### Records

- 19. The consent holder shall record the following information on a daily basis in association with irrigating the wastewater to land:
  - a) the date and pumping hours;
  - b) the volume of discharge [as measured in association with the flow meter required under condition 3];
  - c) the surface area of land irrigated;
  - d) the location[s] irrigated, using the system identified and approved under the Wastewater Irrigation Management Plan;
  - e) the application depth over the location[s] irrigated; and
  - f) the volume of Total Nitrogen applied over the location[s] irrigated [kg/ha] on any day, and a running total for each irrigation location for each calendar year.

This record shall be in an electronic format and submitted to the Taranaki Regional Council. The record format and frequency that the records are to be submitted is to be undertaken as advised by the Chief Executive, Taranaki Regional Council.

In addition, the consent holder will record the date, time and volume of other materials discharged to the irrigation area, including pond solids, blood and/or vermicast discharges and any other nitrogen inputs [e.g. urea], and will provide such records to the Chief Executive, Taranaki Regional Council, by 1 June of each year.

#### Incident notification

- 20. Any incident related to this consent that results, or could result, in an adverse effect on the environment shall be notified to the Taranaki Regional Council as soon as practicable, together with the reasons for the incident, and measures taken to mitigate the effects of the incident and prevent a recurrence.
- 21. Note: For notification purposes, at the grant date of this consent, the Taranaki Regional Council's phone number is 0800 736 222 [24 hour service].

#### Review

- 22. In accordance with section 128 and section 129 of the Resource Management Act 1991, the Taranaki Regional Council may serve notice of its intention to review, amend, delete or add to the conditions of this resource consent by giving notice of review during the month of June in any year for any of the following purposes:
  - a) Ensuring that the conditions are adequate to deal with any adverse effects on the environment arising from the exercise of this resource consent, and in particular to address any more than minor adverse effects relating to water quality issues; and
  - b) To determine any measures that may be appropriate to comply with condition 1 of this consent, and which are necessary to address any adverse effects relating to the wastewater discharges from the site.

Transferred at Stratford on 18 January 2016

For and on behalf of Taranaki Regional Council

A D McLay Director - Resource Management

# Discharge Permit Pursuant to the Resource Management Act 1991 a resource consent is hereby granted by the Taranaki Regional Council

Name of Consent Holder:	Ample Group Limited 3396 Mountain Road RD 24 Stratford 4394
	Stratford 4394

- Decision Date: 24 March 2005
- Commencement Date: 24 March 2005

# **Conditions of Consent**

- Consent Granted: To discharge degenerating raw product onto and into land in the vicinity of an unnamed tributary of the Kahouri Stream in the Patea catchment
- Expiry Date: 1 June 2022
- Review Date(s): June 2016
- Site Location: 3396 Mountain Road, Stratford
- Legal Description: Sec 62 Manganui Dist Blk XIII Huiroa SD
- Grid Reference (NZTM) 1709720E-5647640N
- Catchment: Patea
- Tributary: Kahouri

#### **General conditions**

- a) On receipt of a requirement from the Chief Executive, Taranaki Regional Council the consent holder shall, within the time specified in the requirement, supply the information required relating to the exercise of this consent.
- b) Unless it is otherwise specified in the conditions of this consent, compliance with any monitoring requirement imposed by this consent must be at the consent holder's own expense.
- c) The consent holder shall pay to the Council all required administrative charges fixed by the Council pursuant to section 36 in relation to:
  - i) the administration, monitoring and supervision of this consent; and
  - ii) charges authorised by regulations.

#### **Special conditions**

- 1. The consent holder shall at all times adopt the best practicable option, as defined in section 2 of the Resource Management Act 1991, to prevent or minimise any adverse effects on the environment from the exercise of this consent.
- 2. The exercise of this consent shall be undertaken generally in accordance with the documentation submitted in support of application 3576. In the case of any contradiction between the documentation submitted in support of application 3576 and the conditions of this consent, the conditions of this consent shall prevail.
- 3. The consent holder shall notify the Chief Executive, Taranaki Regional Council, prior to the exercise of this consent.
- 4. The consent holder shall notify the Chief Executive, Taranaki Regional Council as soon as practicable in advance of all burials.
- 5. By 1 June 2005, the consent holder shall provide a waste burial management plan, to the approval of the Chief Executive, Taranaki Regional Council, outlining the management of the system, which shall demonstrate the ability of the consent holder to comply with consent conditions and shall address the following matters:
  - a) nature of wastes discharged;
  - b) discharge control;
  - c) waste cover;
  - d) addition of hydrated lime to stabilise the wastes;
  - e) minimisation and control of odour effects offsite;
  - f) stormwater control;
  - g) site re-instatement and after care (including maintaining the integrity of the cover material);
  - h) site contouring;
  - i) procedures for responding to complaints;
  - j) notification to the Council of non-compliance with the conditions of this consent.
- 6. Only raw degenerating material shall be disposed of to the burial pit(s).
- 7. Raw degenerating material shall only be discharged onto and into land at the site in an emergency situation and only after other options, such as diversion to an alternative site, have been pursued to the satisfaction of the Chief Executive, Taranaki Regional Council.
- 8. The exercise of this consent, including the design and management of the burial site and system, shall not lead to or be liable to lead to contaminants entering a surface water body.

- 9. No adverse effects shall occur to groundwater in the vicinity of the discharge, as a result of this consent
- 10. The consent holder shall keep records of quantities and types of wastes discharged, and the dates of exercising this consent and shall make such records available to the Chief Executive, Taranaki Regional Council upon request.
- 11. The discharged material shall be covered within a period of four hours or less so as to avoid the generation of offensive offsite odours.
- 12. At the completion of the disposal operation a low permeability, clean, compacted soil cover with a minimum thickness of 800 millimetres shall be placed over the discharged wastes.
- 13. The cover material and surrounding land shall be contoured such that all stormwater is directed away from the disposal area to the satisfaction of the Chief Executive, Taranaki Regional Council.
- 14. The disposal area shall be rehabilitated and pasture re-established to the satisfaction of the Chief Executive, Taranaki Regional Council.
- 15. This consent shall lapse on the expiry of five years after the date of issue of this consent, unless the consent is given effect to before the end of that period or the Taranaki Regional Council fixes a longer period pursuant to section 125(1)(b) of the Resource Management Act 1991.
- 16. In accordance with section 128 and section 129 of the Resource Management Act 1991, the Taranaki Regional Council may serve notice of its intention to review, amend, delete or add to the conditions of this resource consent by giving notice of review during the month of June 2005 and/or 2006 and/or 2007 and/or 2008 and/or 2010 and/or June 2016, for the purpose of ensuring that the conditions are adequate to deal with any adverse effects on the environment arising from the exercise of this resource consent, which were either not foreseen at the time the application was considered or which it was not appropriate to deal with at the time.

Transferred at Stratford on 18 January 2016

For and on behalf of Taranaki Regional Council

A D McLay Director - Resource Management

# Discharge Permit Pursuant to the Resource Management Act 1991 a resource consent is hereby granted by the Taranaki Regional Council

Name of Consent Holder:	Ample Group Limited 3396 Mountain Road RD 24 Stratford 4394
Decision Date:	7 November 2011

Commencement Date: 7 November 2011

# **Conditions of Consent**

- Consent Granted: To discharge uncontaminated stormwater from a site used for meat processing and rendering onto and into land in a manner where it may enter the Kahouri Stream
- Expiry Date: 1 June 2028
- Review Date(s): June 2016, June 2022
- Site Location: 3326 Mountain Road, Stratford
- Legal Description: Sec 62 Manganui Dist Blk XIII Huiroa SD
- Grid Reference (NZTM) Between 1709729E-5647762N, 1709817E-5647767N, 1709834E-5647703N and 1709781E-5647688N
- Catchment: Patea
- Tributary: Kahouri

#### **General condition**

a. The consent holder shall pay to the Taranaki Regional Council all the administration, monitoring and supervision costs of this consent, fixed in accordance with section 36 of the Resource Management Act 1991.

#### **Special conditions**

#### **General condition**

1. The consent holder shall at all times adopt the best practicable option, as defined in section 2 of the Resource Management Act 1991, to prevent or minimise any adverse effects on the environment from the exercise of this consent.

#### Water quality

- 2. Stormwater discharged under this consent shall be prevented from becoming contaminated from onsite processes, including by ensuring that contaminants from the rendering and/or abattoir processes do not enter the 'clean' areas of the site [being areas which do not discharge to the wastewater treatment system].
- 3. Constituents of the discharge shall meet the following standards shown in the following table:

Constituent	Standard			
pН	Within the range of 6.0 to 9.0			
Suspended solids	Concentration not greater than 100 gm <sup>-3</sup>			
Total recoverable oil and grease	Concentration not greater than 15 gm <sup>-3</sup>			

This condition shall apply before entry of the uncontaminated stormwater into a stormwater pipe and/or into or onto land at a designated sampling point[s] approved by the Chief Executive, Taranaki Regional Council.

#### **Review dates**

- 4. In accordance with section 128 and section 129 of the Resource Management Act 1991, the Taranaki Regional Council may serve notice of its intention to review, amend, delete or add to the conditions of this resource consent by giving notice of review during the month of June 2016 and/or 2022 for any of the following purposes:
  - a) Ensuring that the conditions are adequate to deal with any adverse effects on the environment arising from the exercise of this resource consent, and in particular to address any more than minor adverse effects relating to water quality issues; and
  - b) To determine any measures that may be appropriate to comply with condition 1 of this consent, and which are necessary to address any adverse effects relating to the wastewater discharges from the site.

Transferred at Stratford on 18 January 2016

For and on behalf of Taranaki Regional Council

A D McLay Director - Resource Management

# Discharge Permit Pursuant to the Resource Management Act 1991 a resource consent is hereby granted by the Taranaki Regional Council

Name of Consent Holder:	Ample Group Limited 3396 Mountain Road RD 24 Stratford 4394
Decision Date:	7 November 2011
Commencement Date:	7 November 2011

# **Conditions of Consent**

Consent Granted:	To discharge treated wastewater directly into the Kahouri Stream
Expiry Date:	1 June 2028
Review Date(s):	June of any year
Site Location:	3326 Mountain Road, Stratford
Legal Description:	Sec 62 Manganui Dist Blk XIII Huiroa SD
Grid Reference (NZTM)	1709705E-5647806N
Catchment:	Patea
Tributary:	Kahouri

#### **General condition**

a. The consent holder shall pay to the Taranaki Regional Council all the administration, monitoring and supervision costs of this consent, fixed in accordance with section 36 of the Resource Management Act 1991.

#### **Special conditions**

#### **General conditions**

- 1. The consent holder shall at all times adopt the best practicable option, as defined in section 2 of the Resource Management Act 1991, to prevent or minimise any adverse effects on the environment from the exercise of this consent.
- 2. The consent holder shall notify the Chief Executive, Taranaki Regional Council, prior to making any changes to the processes or operations undertaken at the site, or chemicals used or stored on site that could alter the nature of the discharge. Any such change shall then only occur following receipt of any necessary approvals under the Resource Management Act 1991.

#### **Pre-activity requirements**

3. This consent shall not be exercised while consent 0108-4 (which authorises the discharge of wastewater to an unnamed tributary of the Kahouri Stream) is still current.

Note: this condition does not apply during the testing phase of commissioning the system that will be used for discharging under this consent.

4. Before exercising this consent the consent holder shall install, and thereafter maintain, a flow meter. The flow meter shall measure the volume of the discharge to the Kahouri Stream to an accuracy of  $\pm 5\%$ .

Notes: Flow meters must be installed, and regularly maintained, in accordance with the manufacturer's specifications in order to ensure that they meet the required accuracy. Even with proper maintenance flow meters have a limited lifespan.

A single flow meter may be installed for the purposes of meeting this condition and condition 3 of consent 5221-2 provided that the records submitted in accordance with condition 22 of this consent and condition 19 of consent 5221-2 clearly differentiate between the two receiving environments.

#### Flow meter certification

- 5. The consent holder shall provide the Chief Executive, Taranaki Regional Council with documentation from a suitably qualified person certifying that the flow meter :
  - a) has been installed and/or maintained in accordance with the manufacturers' specifications; and/or
  - b) has been tested and shown to be operating to an accuracy of  $\pm 5\%$ .

The documentation shall be provided:

- (i) within 30 days of the installation of a flow meter;
- (ii) at other times when reasonable notice is given and the Chief Executive, Taranaki Regional Council has reasonable evidence that the flow meter may not be functioning as required by this consent; and
- (iii) no less frequently than once every five years.

#### Staff gauge installation and flow curve establishment

- 6. The consent holder shall ensure that a staff gauge is installed and maintained to effectively display the water level in the Kahouri Stream at or around the point of discharge to an accuracy of 0.005 m.
- 7. The consent holder shall, as soon as practicable, ensure that sufficient stream flow measurements are undertaken to maintain a 'rating curve' that accurately translates the water level, as displayed on the staff gauge referenced in condition 6, to stream flow at or around the point of discharge.

Note: Work required by conditions 6 and 7 will be undertaken by the Taranaki Regional Council and all reasonable costs will be recovered from the consent holder through the annual compliance monitoring programme that is in place for the activity.

#### Minimisation of wastewater

- 8. All uncontaminated stormwater shall be prevented from entering the wastewater treatment ponds as far as practicable.
- 9. The worm bed area shall be managed to minimise leachate discharges to the pond treatment system as far as practicable (e.g. by covering the worm beds and/or vegetating land surfaces between worm bed rows) to the satisfaction of the Chief Executive, Taranaki Regional Council.

#### Discharges to the Kahouri Stream (at all times)

- 10. The aerator and stirrer shall not be operated within the wastewater treatment system while discharging to the Kahouri Stream.
- 11. Notwithstanding conditions 12 and 18 below, discharges to the Kahouri Stream shall only occur when stream flows are 330 L/s or greater.
- 12. A minimum dilution ratio of 1 part wastewater to 100 parts receiving water shall be maintained at all times in the receiving waters of the Kahouri Stream at the point of discharge.

- 13. Discharges into the Kahouri Stream shall not give rise to the following effects in the Kahouri Stream, beyond a mixing zone of 50 m:
  - a) a level of filtered carbonaceous BOD<sub>5</sub> of more than 2.00 gm<sup>-3</sup>;
  - b) a level of unionised ammonia of greater than 0.025 gm<sup>-3</sup>;
  - c) the production of any conspicuous oil or grease films, scums or foams, or floatable or suspended materials;
  - d) any conspicuous change in the colour or visual clarity;
  - e) any emission of objectionable odour;
  - f) the rendering of fresh water unsuitable for consumption by farm animals;
  - g) any significant adverse effects on aquatic life; and
  - h) the generation of undesirable heterotrophic growths (sewage fungus).

Note: The difference in macroinvertebrate community between the upstream control site and the potential impact site immediately below the mixing zone will be examined in order to determine if the discharge has resulted in a 'significant adverse effect on aquatic life'. This will include examining any change in the Semi-Quantitative Macroinvertebrate Community Index (SQMCI), overall composition of the community (including %EPT) and Macroinvertebrate Community Index (MCI) . Should this examination identify a significant adverse effect caused by the discharge, this will constitute a breach of this condition.

- 14. After allowing for reasonable mixing, within a mixing zone extending 50 m downstream of the discharge point, the discharge shall not give rise to either of the following effects in the receiving waters of the Kahouri Stream:
  - a) an increase in suspended solids concentration in excess of 5 gm<sup>-3</sup>, when the stream turbidity as measured upstream of the discharge point is equal or less than 5 NTU (nephelometric turbidity units); or
  - b) an increase in turbidity of more than 50% when the stream turbidity as measured upstream of the discharge point is greater than 5 NTU (nephelometric turbidity units).
- 15. The consent holder shall establish and maintain a safe access way to the Kahouri Stream to enable water quality samples to be taken at the compliance point stated in conditions 13 and 14 above, and at a suitable control site upstream, the location of which is to be advised by the Chief Executive, Taranaki Regional Council.

#### Discharges to the Kahouri Stream after hours

- 16. At least 200 mm (426 m<sup>3</sup>) of freeboard must be made available within the aerobic pond at 5 pm of each working/operational day.
- 17. The consent holder shall install and maintain a permanent marker within the aerobic pond to show the level where the wastewater should be at or below in order to achieve the required freeboard stated under condition 16 above.

#### **Restrictions on times of discharge**

18. As far as practicable, discharges to the Kahouri Stream shall be minimised and discharges to land under consent 5221-2 maximised. This means that even at times when 1:100 dilution can be achieved in the Kahouri Stream, discharges shall be irrigated to land unless the land is saturated and consequently is incapable of accepting the discharge.

Note: This condition to minimise discharges to water does not apply to discharges outside of operational hours. Notwithstanding this, a 1:100 dilution must be met at all times, including outside of operational hours, in accordance with condition 12.

#### **Treated wastewater quality**

- 19. The wastewater treatment system shall be managed to maximise the quality of the wastewater discharged to the Kahouri Stream.
- 20. After treatment in the wastewater treatment system, the discharge shall not have a concentration of total carbonaceous BOD5 greater than 110 gm-3.

This condition shall apply before the discharge enters the Kahouri Stream at a designated sampling point(s) approved by the Chief Executive, Taranaki Regional Council.

21. The consent holder shall install a tap on the wastewater line, between the aerobic pond and the discharge point, to allow for the taking of samples in association with condition 20 above.

#### Records

- 22. The consent holder shall monitor and record the following information on a daily basis in association with discharging wastewater to the Kahouri Stream:
  - a) the date, the time, pumping hours and the rate of discharge for when discharges are manually initiated and halted, or the date or dates (when over a weekend) and the rate of discharge for automated discharges after hours;
  - b) the volume of discharge (as measured in association with the flow meter required under condition 4); and
  - c) the staff gauge reading, stream flow rate and dilution ratio (wastewater : receiving water) for when discharges are manually initiated and halted (i.e. not including automated discharges after hours). The stream flow rate shall be based on the rating curve established under condition 7.

This record shall be in an electronic format and submitted to the Taranaki Regional Council. The record format and frequency that the records are to be submitted is to be undertaken as advised by the Chief Executive, Taranaki Regional Council.

Note: if the discharge rate is varied on any day, then the records shall record the above information for each discharge event.

#### Mitigation

- 23. For the mitigation purposes of this consent and consent 0108-4, the consent holder shall undertake the following:
  - a) ensure that Taranaki Regional Council riparian management plan LM10/73 is reviewed by a Taranaki Regional Council Land Management Officer within one month of the grant date of this consent;
  - b) complete riparian planting and fencing on both sides of all watercourses on the site in accordance with the riparian management plan reviewed under clause (a) above by 30 September 2013; and
  - c) maintain the areas of riparian planting and fencing undertaken in accordance with clause (b) above for the duration of this consent, by ensuring the ongoing replacement of plants which do not survive, the eradication of weeds until the plants are well established, and the exclusion of stock from the planted areas.

#### Incident notification

24. Any incident related to this consent that results, or could result, in an adverse effect on the environment shall be notified to the Taranaki Regional Council as soon as practicable, together with the reasons for the incident, and measures taken to mitigate the effects of the incident and prevent a recurrence.

Note: For notification purposes, at the grant date of this consent, the Taranaki Regional Council's phone number is 0800 736 222 (24 hour service).

#### Lapse and review dates

- 25. This consent shall lapse on 7 November 2016, unless the consent is given effect to before the end of that period.
- 26. In accordance with section 128 and section 129 of the Resource Management Act 1991, the Taranaki Regional Council may serve notice of its intention to review, amend, delete or add to the conditions of this resource consent by giving notice of review during the month of June in any year for any of the following purposes:
  - a) Ensuring that the conditions are adequate to deal with any adverse effects on the environment arising from the exercise of this resource consent, and in particular to address any more than minor adverse effects relating to water quality issues;
  - b) to take into account any Act of Parliament, regulation, national policy statement (including the National Policy Statement for Freshwater Management 2011), regional policy statement or regional rule which relates to limiting, recording, mitigating, setting or amending any limits or other criteria relating to nutrients, ecological health or other water quality parameters; and

c) To determine any measures that may be appropriate to comply with condition 1 of this consent, and which are necessary to address any adverse effects relating to the wastewater discharges from the site.

In considering whether to initiate a review, the Taranaki Regional Council will take into account any views received from the Department of Conservation and Fish and Game New Zealand (Taranaki Region).

Transferred at Stratford on 18 January 2016

For and on behalf of Taranaki Regional Council

A D McLay Director - Resource Management

Appendix II

**Biomonitoring reports** 

То	Darin Sutherland, Job Manager
From	Darin Sutherland, Environmental Scientist
Document	2039596
Report No	DS084
Date	17 April 2018

# Biomonitoring of the Kahouri Stream in relation to Ample Group Ltd meat processors, November 2017

# Introduction

This was the first of two biomonitoring surveys scheduled for the 2017-2018 year for the Ample Group Ltd site. This survey was performed to monitor the health of the macroinvertebrate community of the Kahouri Stream in relation to wastewater management at the Ample Group Ltd site. Wastewater from the site is directed to a two pond treatment system, and is either irrigated to land when soil conditions allow, or discharged to the Kahouri Stream at a time of high flow and adequate dilution. The Kahouri Stream was monitored to determine whether the direct discharge of wastewater which should occur only during high flows has affected the macroinvertebrate communities of the stream.

The results of surveys previously conducted in relation to this site are discussed in the references at the end of this report. Included is a baseline survey of the Kahouri Stream, undertaken in September 2011. The upstream 'control' site at site KHI000297 was shifted further upstream to site KHI000295 to allow for better site access in December 2016.

It should be noted that the relevant consent (7662-1) includes the following statement:

"The difference in macroinvertebrate community between the upstream control site and the potential impact site immediately below the mixing zone will be examined in order to determine if the discharge has resulted in a 'significant adverse effect on aquatic life'. This will include examining any change in the Semi-Quantitative Macroinvertebrate Community Index [SQMCI], overall composition of the community [including %EPT] and Macroinvertebrate Community Index [MCI]. Should this examination identify a significant adverse effect caused by the discharge, this will constitute a breach of this condition."

This report will undertake the examination of results as stipulated by this consent.

# Methods

The standard '400 ml kick-sampling' technique was used to collect streambed macroinvertebrates from three sites in the Kahouri Stream (Table 1 and Figure 1) on 28 November 2017. This 'kick-sampling' technique is very similar to Protocol C1 (hard-bottomed, semi-quantitative) of the New Zealand Macroinvertebrate Working Group (NZMWG) protocols for macroinvertebrate samples in wadeable streams (Stark et al, 2001).

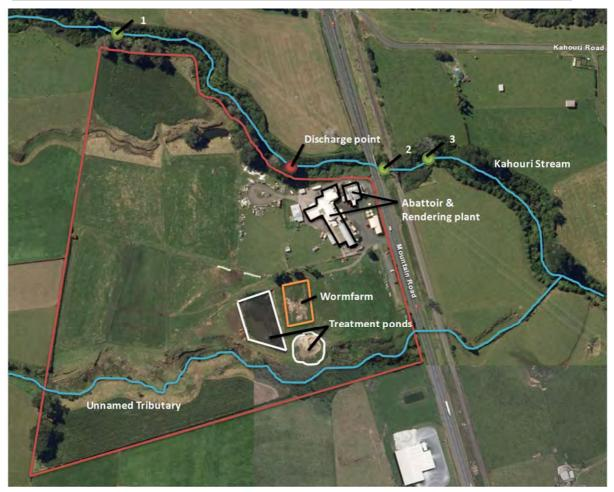
Samples were preserved with Kahle's Fluid for later sorting and identification under a stereomicroscope according to Taranaki Regional Council methodology using protocol P1 of NZMWG protocols for sampling macroinvertebrates in wadeable streams (Stark et al. 2001). Macroinvertebrate taxa abundances were scored based on the categories presented in Table 3.

#### Table 1 Macroinvertebrate abundance categories

Abundance category	Number of individuals
R (rare)	1-4
C (common)	5-19
A (abundant)	20-99
VA (very abundant)	100-499
XA (extremely abundant)	500+

#### Table 2 Biomonitoring sites in the Kahouri Stream sampled in relation to Ample Group Ltd abattoir

Site No	Site code	Location				
1	KHI000295	Kahouri Stream, U/s boundary of abattoir site				
2	KHI000300	Kahouri Stream, SH3, approx. 95m downstream of discharge point				
3	KHI000305	Kahouri Stream, 85 m d/s of site 2				



# Figure 1 Ample Group Ltd meat processors site layout and biomonitoring sites, in relation to the discharge point

Stark (1985) developed a scoring system for macroinvertebrate taxa according to their sensitivity to organic pollution in stony New Zealand streams. Highly 'sensitive' taxa were assigned the highest scores of 9 or 10, while the most 'tolerant' forms scored 1. Sensitivity scores for certain taxa have been modified in accordance with Taranaki experience. Averaging the scores assigned to the taxa found at a site, and

multiplying the average by a scaling factor of 20 produces a Macroinvertebrate Community Index (MCI) value. A difference of 10.83 units or more in MCI values is considered significantly different (Stark 1998).

Table 3	Macroinverbrate health based on MCI and SQMCIs ranges
	which has been adapted for Taranaki streams and rivers (TRC,
	2013) from Stark's classification (Stark, 1985 and Boothroyd and
	Stark, 2000)

TRC Grading	MCI	SQMCIs		
Excellent	>140	>7.00		
Very Good	120-140	6.00-7.00		
Good	100-119	5.00-5.99		
Fair	80-99	4.00-4.99		
Poor	60-79	3.00-3.99		
Very Poor	<60	<3.00		

The MCI was designed as a measure of the overall sensitivity of macroinvertebrate communities to the effects of organic pollution. MCI results can also reflect the effects of warm temperatures, slow current speeds and low dissolved oxygen levels, because the taxa capable of tolerating these conditions generally have low sensitivity scores. Usually more 'sensitive' communities (with higher MCI values) inhabit less polluted waterways. The use of this index in non-stony streams is possible if results are related to physical habitat (good quality muddy/weedy sites tend to produce lower MCI values than good quality stony sites).

A semi-quantitative MCI value (SQMCI<sub>s</sub>) has also been calculated for the taxa present at each site by multiplying each taxon score by a loading factor (related to its abundance), totalling these products, and dividing by the sum of the loading factors (Stark, 1998 and 1999). The loading factors were 1 for rare (R), 5 for common (C), 20 for abundant (A), 100 for very abundant (VA) and 500 for extremely abundant (XA). Unlike the MCI, the SQMCI<sub>s</sub> is not multiplied by a scaling factor of 20, therefore SQMCI<sub>s</sub> values range from 1 to 10, while MCI values range from 20 to 200. A difference of 0.83 units or more in SQMCI<sub>s</sub> values is considered significantly different (Stark 1998).

In addition to assessing these indices, the numbers of Ephemopterans (mayflies), Plecopterans (stoneflies) and Trichopterans (caddisflies) in the community were taken into account when considering any differences between communities. These are referred to as EPT taxa.

Sub-samples of periphyton (algae and other micro flora) taken from the macroinvertebrate samples were scanned under 40-400x magnification to determine the presence or absence of any mats, plumes or dense growths of bacteria, fungi or protozoa ('undesirable biological growths') at a microscopic level. The presence of masses of these organisms can be an indicator of organic enrichment within a stream.

# Results

#### Site habitat characteristics and hydrology

This spring survey was performed under low flow conditions, 20 days after a fresh in excess of 3 and 7 times median flow (flow gauge at the Patea River at Skinner Road). The survey followed a dry late spring period with only two significant river fresh recorded over the preceding month though the winter/ early spring period was quite wet with a number of significant freshes occurring. Water temperature ranged between 14.2-14.3°C. Sites had low, swift flows. Sites 1, 2 and 3 had uncoloured, clear water.

Substrate comprised predominantly boulders and cobbles at site 1, and cobbles with smaller proportions of other substrates at sites 2 and 3. Periphyton was present as a slippery film at all sites with no site supporting any filamentous algae, owing primarily to the partial or complete shading enjoyed by these sites. All sites had patchy moss and leaves.

No sewage fungus was observed on the bed of the stream at any of the three sites and the absence of sewage fungus was confirmed through microscopic examination of the macroinvertebrate samples collected for the survey.

#### Macroinvertebrate communities

Previous surveys performed in the vicinity of the abattoir have indicated that the macroinvertebrate communities of the Kahouri Stream are generally in good condition with relatively high numbers of taxa and MCI values. Results of previous surveys performed in the vicinity of this site are summarised in Table 4, together with current results and the full results are shown in Table 5.

# Table 4Summary of the numbers of taxa, MCI and SQMCIs values recorded previously in the Kahouri<br/>Stream, together with current results. Included for reference are summary statistics for site C1<br/>(KHI000295) the original control site located approximately 190m upstream of the discharge point

		No of taxa		MCI value			SQMCI <sub>s</sub> value			
Site No.	N	Median	Range	Current Survey	Median	Range	Current Survey	Median	Range	Current Survey
C1	30	25	17-35	-	115	106-134	-	6.8	5.5-7.4	-
1	2	21	19-23	18	106	101-110	114	6.5	6.0-6.9	7.7
2	13	22	13-28	17	118	100-123	116	7.1	5.8-7.7	7.0
3	10	24	18-28	17	113	98-121	102	7.0	5.6-7.6	7.6

	Site Number		1	2	3
Taxa List	Site Code	MCI score	KHI000295	KHI000300	KHI000305
	Sample Number	score	FWB17420	FWB17421	FWB17422
ANNELIDA (WORMS)	Oligochaeta	1	С	С	С
MOLLUSCA	Potamopyrgus	4	-	-	R
EPHEMEROPTERA (MAYFLIES)	Austroclima	7	R	R	-
	Coloburiscus	7	А	С	С
	Deleatidium	8	ХА	VA	ХА
	Nesameletus	9	R	-	-
	Zephlebia group	7	С	R	С
PLECOPTERA (STONEFLIES)	Acroperla	5	С	R	-
	Zelandobius	5	-	R	-
	Zelandoperla	8	-	R	-
COLEOPTERA (BEETLES)	Elmidae	6	С	С	А
	Hydraenidae	8	R	-	R
	Ptilodactylidae	8	-	R	R
MEGALOPTERA (DOBSONFLIES)	Archichauliodes	7	С	С	с
TRICHOPTERA (CADDISFLIES)	Costachorema	7	-	R	-
	Hydropsyche (Orthopsyche)	9	R	-	R
	Plectrocnemia	8	-	R	-
	Psilochorema	6	R	-	-
DIPTERA (TRUE FLIES)	Aphrophila	5	С	А	А
	Hexatomini	5	R	-	-
	Chironomus	1	-	-	R
	Maoridiamesa	3	-	-	R
	Orthocladiinae	2	С	С	С
	Polypedilum	3	R	-	С
	Tanypodinae	5	R	R	-
	Austrosimulium	3	С	R	R
ACARINA (MITES)	Acarina	5	-	-	R
	No	of taxa	18	17	17
		MCI	114	116	102
	5	SQMCIs	7.7	7.0	7.6
	EP	T (taxa)	8	9	4
	%EP	T (taxa)	44	53	24
'Tolerant' taxa	'Moderately sensitive' taxa		'Highly	sensitive' taxa	

 Table 5
 Macroinvertebrate fauna of the Kahouri Stream for the current survey

R = Rare C =

C = Common A

A = Abundant VA = Ver

VA = Very Abundant XA = Extremely Abundant

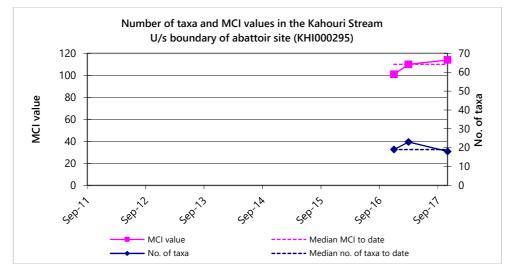
# Site 1 (KHI000295)

A moderate macroinvertebrate community richness of 18 taxa was found at site 1 at the time of this spring survey. This was seven taxa lower than the historical median for site C1, and five taxa lower than the previous survey on March 2017 (23 taxa) (Table 4 and Figure 2).

The MCI score of 114 units indicated a community of 'good' biological health which was not significantly different (Stark, 1998) to the historical median MCI score for site C1 (115 units) and to the preceding survey score (110 units) (Table 4 and Figure 2).

The SQMCI<sub>s</sub> score of 7.7 units was significantly higher (Stark, 1998) than the historical median SQMCI<sub>s</sub> score for site C1 of 6.8 units and to the previous survey (6.0 units) (Stark, 1998) (Table 4).

The community was characterised by one 'moderately sensitive' taxon [mayfly (*Coloburiscus*)] and one 'highly sensitive' taxon [mayfly (*Deleatidium*)]. The community comprised eight EPT taxa which made up 44% of the total taxa which was slightly lower than the previous survey (48%) (Table 5).





# Site 2 (KHI000300)

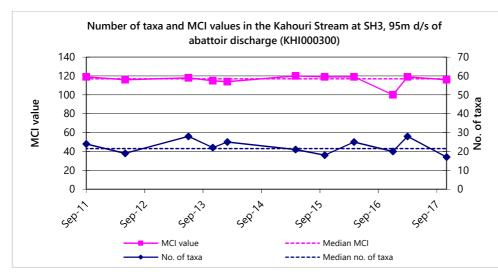
This site was sampled for the tenth time since the discharge of wastewater began upstream. Located at State Highway 3, approximately 95m downstream of the discharge point, this site would be expected to show the greatest impact (if any) of the discharge of wastewater to the Kahouri Stream.

A moderate macroinvertebrate community richness of 17 taxa was found at site 2 ('primary impact' site). This was five taxa lower than the historical median for this site (22 taxa) and eleven taxa lower than the previous survey (28 taxa) (Table 4 and Figure 3).

The MCI score of 116 units indicated a community of 'good' biological health which was not significantly different (Stark, 1998) to the historical median MCI score (118 units) and to the preceding survey (119 units) (Table 4 and Figure 3).

The SQMCI<sub>s</sub> score of 7.0 units was not significantly different (Stark, 1998) to the historical median SQMCI<sub>s</sub> score of 7.1 units and to the previous survey (6.4 units) (Table 4).

The community was characterised by one 'moderately sensitive' taxon [cranefly (*Aphrophila*)] and one 'highly sensitive' taxon [mayfly (*Deleatidium*)]. The community comprised nine EPT taxa which made up 53% of the total taxa which was slightly higher than the previous survey (50%) (Table 5).





# Site 3 (KHI000305)

A moderate macroinvertebrate community richness of 17 taxa was found at site 3 ('secondary impact' site). This was seven taxa lower than the historical median for this site (24 taxa) and eleven taxa lower than the previous survey (28 taxa) and the lowest recorded at this site to date (Table 4 and Figure 4).

The MCI score of 102 units indicated a community of 'good' biological health which was significantly lower (Stark, 1998) than the historical median MCI score (113 units) but not to the preceding survey score (108 units) (Table 4 and Figure 4).

The SQMCI<sub>s</sub> score of 7.6 units was not significantly different (Stark, 1998) to the historical median SQMCI<sub>s</sub> score of 7.0 units and was significantly higher than the previous survey (5.6 units) (Stark, 1998) (Table 4).

The community was characterised by two 'moderately sensitive' taxa [mayfly (elmid beetles and cranefly (*Aphrophila*)] and one 'highly sensitive' taxon [mayfly (*Deleatidium*)]. The community comprised four EPT taxa which made up 24% of the total taxa, substantially lower than the previous survey (43%) (Table 5).

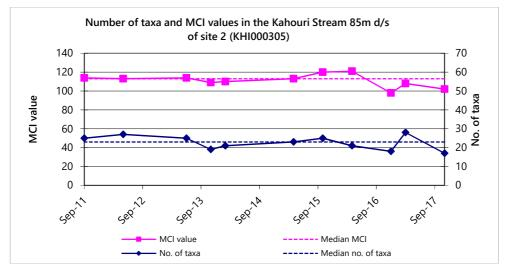


Figure 4 Number of taxa and MCI values in the Kahouri Stream at site 3 (KHI000305) since September 2011

# Discussion and conclusions

The Kahouri Stream sites had moderate macroinvertebrate community richnesses with no to very little variation among sites (0-1 taxon). This indicates that there was no evidence of toxic discharges negatively affecting macroinvertebrate communities recently. Taxa richness is the most robust index when ascertaining whether a macroinvertebrate community has been exposed to toxic discharges. Macroinvertebrates when exposed to toxic chemicals may die or deliberately drift downstream thus potentially lowering taxa richness at a site. Taxa richnesses were consistently lower than historical medians (by 3-7 taxa) at all three sites though this would be unrelated to discharges from the meat processors and possibly due to the wet winter/ early spring period which featured frequent freshes and floods scouring the streambed.

MCI scores indicated that the macroinvertebrate communities present were all in 'good' health with no significant difference between the control site and the primary impact site, although there was a significant decrease in MCI score between the primary and secondary impact sites. Current MCI scores were similar to those of the previous survey with no significant differences between sites. However, the bottom site had a slightly lower score than the previous survey by six units and significantly lower than the median value, indicating lower than usual macroinvertebrate community health.

SQMCl<sub>s</sub> scores are generally more sensitive than MCl values as they take into account abundances as well as tolerance values when calculating the index. The SQMCl<sub>s</sub> scores indicated very healthy macroinvertebrate communities which were all in 'excellent' health, mostly due to the 'highly sensitive' mayfly *Deleatidium* being 'very abundant' to 'extremely abundant' at all three sites; numerically dominating the macroinvertebrate communities present there. There were no significant differences in SQMCl<sub>s</sub> scores among sites and SQMCl<sub>s</sub> scores were largely congruent with MCl scores and EPT percentages for sites 1 and 2. Site 3 had a lower MCl score and EPT percentage compared with the SQMCl<sub>s</sub> score.

Given that the 'primary impact' site was in 'very good' to 'excellent' health with over 53% of the taxa being EPT taxa, the lower MCI score at the 'secondary impact' site was highly unlikely to be due to discharges from the abattoir site and was probably due to habitat differences. The lack of sewage fungus at any of the sites also indicates little enrichment downstream of the discharge.

Overall, this survey indicates that there was no significant deterioration in community health in a downstream direction, and any changes to the macroinvertebrate communities are subtle and appear largely natural, and not related to any discharge from the abattoir site.

# Summary

The Council's standard 'kick-sampling' technique was used to collect streambed macroinvertebrates from three sites in the Kahouri Stream in relation to the Ample Group Ltd (formerly Gold International Meat Processors and before that Taranaki Abattoirs) abattoir on 28 November 2017. This survey was performed to monitor the health of the macroinvertebrate community of the Kahouri Stream in relation to wastewater management at the site. Since late 2011, wastewater has been irrigated to land when soil conditions allow, or discharged to the Kahouri Stream at a time of high flow and adequate dilution. Samples were sorted and identified to provide the number of taxa (richness), MCI and SQMCI<sub>S</sub> scores for each site. EPT values were also calculated.

The MCI is a measure of the overall sensitivity of the macroinvertebrate community to the effects of organic pollution in stony streams. It is based on the presence/absence of taxa with varying degrees of sensitivity to environmental conditions. The SQMCI<sub>s</sub> takes into account taxa abundance as well as sensitivity to pollution, and may reveal more subtle changes in communities. It may be the more appropriate index if non-organic impacts are occurring. EPT taxa quantifies the number of mayflies, stoneflies and caddisflies present in the sample, and this can also be expressed as a proportion of the total number of taxa (%EPT).

Significant differences in either MCI or SQMCI<sub>s</sub> between sites indicate the degree of adverse effects (if any) of discharges being monitored.

It should be noted that special condition 13 of the relevant consent (7662-1) includes the following statement:

"The difference in macroinvertebrate community between the upstream control site and the potential impact site immediately below the mixing zone will be examined in order to determine if the discharge has resulted in a 'significant adverse effect on aquatic life'. This will include examining any change in the Semi-Quantitative Macroinvertebrate Community Index [SQMCI], overall composition of the community [including %EPT] and Macroinvertebrate Community Index [MCI]. Should this examination identify a significant adverse effect caused by the discharge, this will constitute a breach of this condition."

The analysis of results was undertaken with this statement in mind.

During this spring survey, the three sites sampled in the Kahouri Stream recorded no significant variation in taxa richness, MCI scores and SQMCI<sub>S</sub> scores except for a decrease in MCI score at site 3. In addition, these sites were largely dominated by the same taxa (e.g. the mayfly *Deleatidium*).

This survey indicates that there was no significant deterioration in community health in a downstream direction, and any changes to the macroinvertebrate communities appear largely natural, and not related to any discharge from the abattoir site. This was supported by the absence of sewage fungus, as determined by microscopic inspection of the samples.

Overall, the Kahouri Stream was in good condition, and with regards to the statement in the consent, an examination of the MCI, SQMCI<sub>S</sub> scores and the %EPT found no indication of a significant adverse effect caused by the discharge, and as such, there was no breach of condition 13 of consent 7662-1 by Ample Group Ltd.

### References

- Dunning K, 2002: Biomonitoring of the Kahouri Stream and an unnamed tributary, March 2002. TRC report KD124.
- Fowles C & Moore S, 2004: Biomonitoring of the Kahouri Stream and an unnamed tributary, March 2004. TRC report CF332.
- Fowles C & Hope K, 2006: Biomonitoring of the Kahouri Stream and an unnamed tributary, February 2006. TRC report CF405.
- Hope K, 2005: Biomonitoring of the Kahouri Stream and an unnamed tributary, March 2005. TRC report KH035.
- Jansma, B, 2009a: Biomonitoring of the Kahouri Stream and an unnamed tributary, April 2007. TRC report BJ052.
- Jansma, B, 2009b: Biomonitoring of the Kahouri Stream and an unnamed tributary, May 2008. TRC report BJ053.
- Jansma, B, 2010: Biomonitoring of the Kahouri Stream and an unnamed tributary, April 2009. TRC report BJ088.
- Jansma, B, 2011: Biomonitoring of the Kahouri Stream and an unnamed tributary, April 2010. TRC report BJ142.
- Jansma, B 2014: Biomonitoring of the Kahouri Stream and an unnamed tributary, April 2011. TRC report BJ233.

- Jansma, B, 2014: Baseline biomonitoring of the Kahouri Stream in relation to Taranaki Abattoirs, September 2011. TRC Report BJ234.
- Jansma, B, 2014: Biomonitoring of the Kahouri Stream and an unnamed tributary in relation to Taranaki Abattoirs, May 2012. TRC Report BJ235.
- Jansma, B, 2014: Biomonitoring of the Kahouri Stream and an unnamed tributary in relation to Taranaki Abattoirs, June 2013. TRC Report BJ236.
- Jansma, B, 2014: Biomonitoring of the Kahouri Stream in relation to Taranaki Abattoirs, November 2013. TRC Report BJ237.
- Jansma, B, 2014: Biomonitoring of the Kahouri Stream in relation to Taranaki Abattoirs, February 2014.TRC Report BJ238.
- Jansma, B, 2015: Biomonitoring of the Kahouri Stream in relation to Gold International Meat Processors, April 2015. TRC Report BJ269.
- Jansma, B, 2016: Biomonitoring of the Kahouri Stream in relation to Gold International Meat Processors, October 2015. TRC Report BJ282.
- McWilliam H, 2000: Biomonitoring of the Kahouri Stream and an unnamed tributary, March 2000. TRC report HM225.
- McWilliam H, 2001: Biomonitoring of the Kahouri Stream and an unnamed tributary, March 2001. TRC report HM242.
- Moore S, 2003: Biomonitoring of the Kahouri Stream and an unnamed tributary, 24 March 2003. TRC report SM583.
- Stark JD, 1985: A macroinvertebrate community index of water quality for stony streams. Water and Soil Miscellaneous Publication No. 87.
- Stark JD, 1998: SQMCI: a biotic index for freshwater macroinvertebrate coded abundance data. New Zealand Journal of Marine and Freshwater Research 32(1): 55-66.
- Stark JD, 1999: An evaluation of Taranaki Regional Council's SQMCI biomonitoring index. Cawthron Institute, Nelson. Cawthron Report No. 472.
- Stark JD, Boothroyd IKG, Harding JS, Maxted JR, Scarsbrook MR, 2001: Protocols for sampling macroinvertebrates in wadeable streams. New Zealand Macroinvertebrate Working Group Report No. 1. Prepared for the Ministry for the Environment. Sustainable Management Fund Project No. 5103. 57p.
- Stark, JD and Maxted, JR. 2007. A biotic index for New Zealand's soft-bottomed streams. *New Zealand Journal of Marine and Freshwater Research 41*: 43-61.
- Sutherland, DL, 2016: Biomonitoring of the Kahouri Stream in relation to Taranaki Abattoirs, April 2016. TRC Report DS055.
- Sutherland, DL, 2016: Biomonitoring of the Kahouri Stream in relation to Taranaki Abattoirs, December 2016. TRC Report DS058.
- Sutherland, DL, 2017: Biomonitoring of the Kahouri Stream in relation to Taranaki Abattoirs, March 2017. TRC Report DS062.
- TRC, 1999: Some statistics from the Taranaki Regional Council database (FWB) of freshwater macroinvertebrate surveys performed during the period from January 1980 to 31 December 1998. Technical Report 99-17.

То	Darin Sutherland, Job Manager				
From Darin Sutherland, Environmental Sci					
Document	2091484				
Report No	DS103				
Date	20 July 2018				

# Biomonitoring of the Kahouri Stream in relation to Ample Group Ltd meat processors, April 2018

# Introduction

This was the second of two biomonitoring surveys scheduled for the 2017-2018 year for the Ample Group Ltd site. This survey was performed to monitor the health of the macroinvertebrate community of the Kahouri Stream in relation to wastewater management at the Ample Group Ltd site. Wastewater from the site is directed to a two pond treatment system, and is either irrigated to land when soil conditions allow, or discharged to the Kahouri Stream at a time of high flow and adequate dilution. The Kahouri Stream was monitored to determine whether the direct discharge of wastewater, which should occur only during high flows, has affected the macroinvertebrate communities of the stream.

The results of surveys previously conducted in relation to this site are discussed in the references at the end of this report. Included is a baseline survey of the Kahouri Stream, undertaken in September 2011. The upstream 'control' site at site KHI000297 was shifted further upstream to site KHI000295 to allow for better site access in December 2016.

It should be noted that the relevant consent (7662-1) includes the following statement:

"The difference in macroinvertebrate community between the upstream control site and the potential impact site immediately below the mixing zone will be examined in order to determine if the discharge has resulted in a 'significant adverse effect on aquatic life'. This will include examining any change in the Semi-Quantitative Macroinvertebrate Community Index [SQMCI], overall composition of the community [including %EPT] and Macroinvertebrate Community Index [MCI]. Should this examination identify a significant adverse effect caused by the discharge, this will constitute a breach of this condition."

This report will undertake the examination of results as stipulated by this consent.

# Methods

The standard '400 ml kick-sampling' technique was used to collect streambed macroinvertebrates from three sites in the Kahouri Stream (Table 1and Figure 1) on 4 April 2018. This 'kick-sampling' technique is very similar to Protocol C1 (hard-bottomed, semi-quantitative) of the New Zealand Macroinvertebrate Working Group (NZMWG) protocols for macroinvertebrate samples in wadeable streams (Stark et al, 2001).

Samples were preserved with Kahle's Fluid for later sorting and identification under a stereomicroscope according to Taranaki Regional Council methodology using protocol P1 of NZMWG protocols for sampling macroinvertebrates in wadeable streams (Stark et al. 2001). Macroinvertebrate taxa abundances were scored based on the categories presented in Table 2.

Site No	Site code	Location		
1 KHI000295 Kahouri Stream, U/s boundary of abattoir site				
2 KHI000300 Kahouri Stream, SH3, approx. 95m downstream of discharge		Kahouri Stream, SH3, approx. 95m downstream of discharge point		
3 KHI000305		Kahouri Stream, 85 m d/s of site 2		

 Table 1
 Biomonitoring sites in the Kahouri Stream sampled in relation to Ample Group Ltd abattoir

#### Table 2 Macroinvertebrate abundance categories

Abundance category	Number of individuals
R (rare)	1-4
C (common)	5-19
A (abundant)	20-99
VA (very abundant)	100-499
XA (extremely abundant)	500+

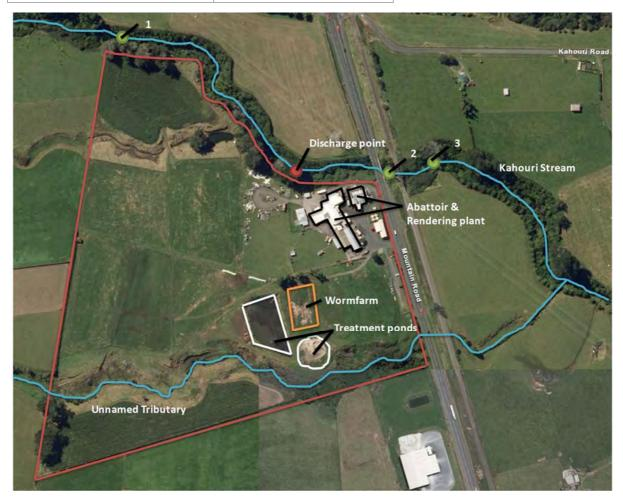


Figure 1 Ample Group Ltd meat processors site layout and biomonitoring sites, in relation to the discharge point

Stark (1985) developed a scoring system for macroinvertebrate taxa according to their sensitivity to organic pollution in stony New Zealand streams (Table 3). Highly 'sensitive' taxa were assigned the highest scores of 9 or 10, while the most 'tolerant' forms scored 1. Sensitivity scores for certain taxa have been modified in accordance with Taranaki experience. Averaging the scores assigned to the taxa found at a site, and

multiplying the average by a scaling factor of 20 produces a Macroinvertebrate Community Index (MCI) value. A difference of 10.83 units or more in MCI values is considered significantly different (Stark 1998).

Table 3	Macroinverbrate health based on MCI and SQMCIs ranges which
	has been adapted for Taranaki streams and rivers (TRC, 2013)
	from Stark's classification (Stark, 1985 and Boothroyd and Stark,
	2000)

TRC Grading	MCI	SQMCIs		
Excellent	>140	>7.00		
Very Good	120-140	6.00-7.00		
Good	100-119	5.00-5.99		
Fair	80-99	4.00-4.99		
Poor	60-79	3.00-3.99		
Very Poor	<60	<3.00		

The MCI was designed as a measure of the overall sensitivity of macroinvertebrate communities to the effects of organic pollution. MCI results can also reflect the effects of warm temperatures, slow current speeds and low dissolved oxygen levels, because the taxa capable of tolerating these conditions generally have low sensitivity scores. Usually more 'sensitive' communities (with higher MCI values) inhabit less polluted waterways. The use of this index in non-stony streams is possible if results are related to physical habitat (good quality muddy/weedy sites tend to produce lower MCI values than good quality stony sites).

A semi-quantitative MCI value (SQMCI<sub>s</sub>) has also been calculated for the taxa present at each site by multiplying each taxon score by a loading factor (related to its abundance), totalling these products, and dividing by the sum of the loading factors (Stark, 1998 and 1999). The loading factors were 1 for rare (R), 5 for common (C), 20 for abundant (A), 100 for very abundant (VA) and 500 for extremely abundant (XA). Unlike the MCI, the SQMCI<sub>s</sub> is not multiplied by a scaling factor of 20, therefore SQMCI<sub>s</sub> values range from 1 to 10, while MCI values range from 20 to 200. A difference of 0.83 units or more in SQMCI<sub>s</sub> values is considered significantly different (Stark 1998).

In addition to assessing these indices, the numbers of Ephemopterans (mayflies), Plecopterans (stoneflies) and Trichopterans (caddisflies) in the community were taken into account when considering any differences between communities. These are referred to as EPT taxa.

Sub-samples of periphyton (algae and other micro flora) taken from the macroinvertebrate samples were scanned under 40-400x magnification to determine the presence or absence of any mats, plumes or dense growths of bacteria, fungi or protozoa ('undesirable biological growths') at a microscopic level. The presence of masses of these organisms can be an indicator of organic enrichment within a stream.

# Results

# Site habitat characteristics and hydrology

This summer survey was performed under moderate flow conditions (approximately three quarters of median flow), ten days after a fresh in excess of 3 times median flow and 27 days after a fresh in excess of 7 times median flow (flow gauge at the Patea River at Skinner Road). Water temperature ranged between 13.4-13.6°C. Sites had moderate, swift flows and uncoloured, clear water.

Substrate comprised predominantly boulders and cobbles at site 1, and cobbles with smaller proportions of other substrates at sites 2 and 3. Periphyton was present as a slippery film at all sites with no site

supporting any filamentous algae, owing primarily to the partial or complete shading enjoyed by these sites. All sites had patchy moss and leaves.

No sewage fungus was observed on the bed of the stream at any of the three sites and the absence of sewage fungus was confirmed through microscopic examination of the macroinvertebrate samples collected for the survey.

# Macroinvertebrate communities

Previous surveys performed in the vicinity of the abattoir have indicated that the macroinvertebrate communities of the Kahouri Stream are generally in good condition with relatively high numbers of taxa and MCI values. Results of previous surveys performed in the vicinity of this site are summarised in Table 4, together with current results and the full results are shown in Table 5.

Table 4Summary of the numbers of taxa, MCI and SQMCIs values recorded previously in the Kahouri<br/>Stream, together with current results. Included for reference are summary statistics for site C1<br/>(KHI000297) the original control site located approximately 190m upstream of the discharge point

	Site No.	N	No of taxa		MCI value			SQMCIs value			
			Median	Range	Current Survey	Median	Range	Current Survey	Median	Range	Current Survey
	C1	30	25	17-35	-	115	106-134	-	6.8	5.5-7.4	-
	1	3	21	19-23	18	110	101-114	108	6.9	6.0-7.7	6.6
	2	14	22	13-28	21	117	100-123	118	7.0	5.8-7.7	7.4
	3	10	23	17-28	20	113	98-121	116	7.1	5.6-7.6	7.2

		Site Number	MCI	1	2	3
Taxa List		Site Code		KHI000295	KHI000300	KHI000305
		Sample Number	score	FWB18206	FWB18207	FWB18208
ANNELIDA (W	ORMS)	Oligochaeta	1	С	R	-
MOLLUSCA		Potamopyrgus	mopyrgus 4 R R		-	
CRUSTACEA		Ostracoda	1	-	-	R
		Paracalliope	5	R	R	-
EPHEMEROPT	ERA (MAYFLIES)	Austroclima	7	С	С	С
		Coloburiscus	7	VA	VA	А
		Deleatidium	8	VA	VA	VA
		Ichthybotus	8	-	R	-
		Nesameletus	9	R	VA	А
		Zephlebia group	7	С	С	R
PLECOPTERA (	(STONEFLIES)	Zelandoperla	8	-	-	R
COLEOPTERA	(BEETLES)	Elmidae	6	А	А	А
		Hydraenidae	8	R	С	С
		Ptilodactylidae	8	-	R	R
MEGALOPTER	A (DOBSONFLIES)	Archichauliodes	7	С	A	C
TRICHOPTERA	(CADDISFLIES)	Hydropsyche (Aoteapsyche)			А	С
		Costachorema	7	-	-	R
		Hydrobiosis	5	R	R	-
		Psilochorema	6	-	-	R
		Beraeoptera	8	-	R	-
		Oxyethira	2	R	-	-
		Pycnocentria	7	R	С	С
DIPTERA (TRU	E FLIES)	Aphrophila	5	А	A	А
		Orthocladiinae	2	С	-	R
		Polypedilum	3	С	R	R
		Empididae	3	-	-	R
		Austrosimulium	3	-	R	R
		Tanyderidae	4	-	R	-
		No	of taxa	18	21	20
			MCI	108	118	116
			5QMCIs	6.6	7.4	7.2
		EP	T (taxa)	8	10	10
		%EP	T (taxa)	44	48	50
'Tole	rant' taxa	'Moderately sensitive' taxa		'Highly	sensitive' taxa	
R = Rare	C = Common	A = Abundant VA =	= Very At	oundant	XA = Extremel	v Abundant

 Table 5
 Macroinvertebrate fauna of the Kahouri Stream for the current survey

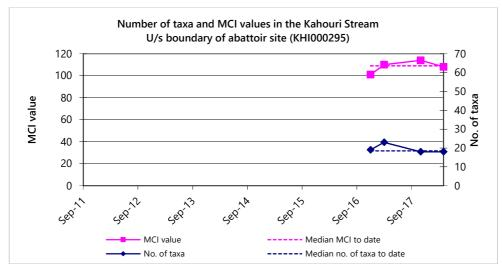
# Site 1 (KHI000295)

A moderate macroinvertebrate community richness of 18 taxa was found at site 1 at the time of this summer survey. This was seven taxa lower than the historical median for site C1 (25 taxa), and the same as the previous survey on November 2017 (18 taxa) (Table 4 and Figure 2).

The MCI score of 108 units indicated a community of 'good' biological health which was not significantly different (Stark, 1998) to the historical median MCI score for site C1 (115 units) and to the preceding survey score (114 units) (Table 4 and Figure 2).

The SQMCI<sub>S</sub> score of 6.6 units was not significantly different (Stark, 1998) to the historical median SQMCI<sub>S</sub> score for site C1 of 6.8 units but was significantly lower than the previous survey (7.7 units) (Stark, 1998) (Table 4).

The community was characterised by one 'tolerant' taxon [caddisfly (*Hydropsyche-Aoteapsyche*)], three 'moderately sensitive' taxa [mayfly (*Coloburiscus*), elmid beetles and cranefly (*Aphrophila*)] and one 'highly sensitive' taxon [mayflies (*Deleatidium*)]. The community comprised eight EPT taxa, making up 44% of the total taxa which was exactly the same as the previous survey (44%) (Table 5).





# Site 2 (KHI000300)

This site was sampled for the twelfth time since the discharge of wastewater began upstream. Located at State Highway 3, approximately 95m downstream of the discharge point, this site would be expected to show the greatest impact (if any) of the discharge of wastewater to the Kahouri Stream.

A moderate macroinvertebrate community richness of 21 taxa was found at site 2 ('primary impact' site). This was one taxon lower than the historical median for this site (22 taxa) and four taxa higher than the previous survey (17 taxa) (Table 4 and Figure 3).

The MCI score of 118 units indicated a community of 'good' biological health which was not significantly different (Stark, 1998) to the historical median MCI score (117 units) and to the preceding survey (116 units) (Table 4 and Figure 3).

The SQMCI<sub>s</sub> score of 7.4 units was not significantly different (Stark, 1998) to the historical median SQMCI<sub>s</sub> score of 7.0 units and to the previous survey (7.0 units) (Table 4).

The community was characterised by one 'tolerant' taxon [caddisfly (*Hydropsyche-Aoteapsyche*)], four 'moderately sensitive' taxa [mayfly (*Coloburiscus*), elmid beetles, dobsonfly (*Archichauliodes*) and cranefly

(*Aphrophila*)] and two 'highly sensitive' taxa [mayflies (*Deleatidium* and *Nesameletus*)]. The community comprised ten EPT taxa which made up 48% of the total taxa which was slightly lower than the previous survey (53%) (Table 5).

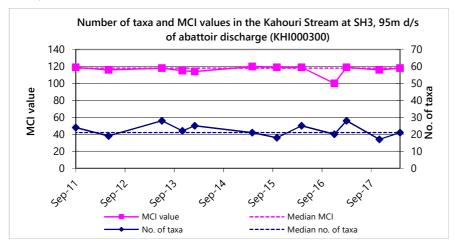


Figure 3 Number of taxa and MCI values in the Kahouri Stream at site 2 (KHI000300) since September 2011

# Site 3 (KHI000305)

A moderate macroinvertebrate community richness of 18 taxa was found at site 3 ('secondary impact' site). This was five taxa lower than the historical median for this site (23 taxa) and one taxon higher than the previous survey (17 taxa), and the second lowest richness recorded at this site to date (Table 4 and Figure 4).

The MCI score of 116 units indicated a community of 'good' biological health which was not significantly different (Stark, 1998) though/than (?) the historical median MCI score (113 units) and significantly higher than the preceding survey score (102 units) (Table 4 and Figure 4).

The SQMCI<sub>s</sub> score of 7.2 units was not significantly different (Stark, 1998) to the historical median SQMCI<sub>s</sub> score of 7.0 units or to the previous survey (7.6 units) (Stark, 1998) (Table 4).

The community was characterised three 'moderately sensitive' taxa [mayfly (*Coloburiscus*), elmid beetles, and cranefly (*Aphrophila*)] and two 'highly sensitive' taxa [mayflies (*Deleatidium* and *Nesameletus*)]. The community comprised ten EPT taxa which made up 50% of the total taxa, substantially higher than the previous survey (24%) (Table 5).

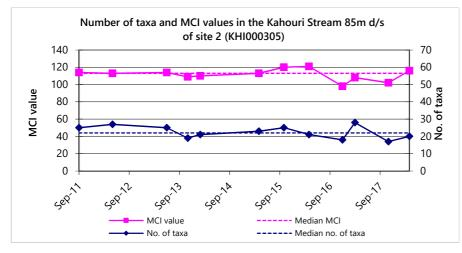


Figure 4 Number of taxa and MCI values in the Kahouri Stream at site 3 (KHI000305) since September 2011

# Discussion and conclusions

The Kahouri Stream sites had moderate macroinvertebrate community richnesses with very little variation among sites (up to 3 taxa). This indicates that there was no evidence of toxic discharges negatively affecting macroinvertebrate communities recently. Taxa richness is the most robust index when ascertaining whether a macroinvertebrate community has been exposed to toxic discharges. Macroinvertebrates when exposed to toxic chemicals may die or deliberately drift downstream thus potentially lowering taxa richness at a site. Taxa richnesses were slightly lower than historical medians (by 1-3 taxa) at all three sites, though the 'control' site was a further seven taxa lower than site C1, but this would be unrelated to discharges and was probably due to slight habitat variation between the old and new 'control' sites.

MCI scores indicated that the macroinvertebrate communities present were all in 'good' health with no significant difference between the control site and the impact sites. Current MCI scores were similar to those of previous surveys with no significant differences between current scores and historic medians.

SQMCI<sub>s</sub> scores are generally more sensitive than MCI values as they take into account abundances as well as tolerance values when calculating the index. The SQMCI<sub>s</sub> scores indicated very healthy macroinvertebrate communities with the two 'impact' sites in 'excellent' health, mostly due to the 'sensitive' mayflies *Deleatidium, Nesameletus* and *Coloburiscus* being 'abundant' to 'very abundant'; numerically dominating the macroinvertebrate communities present there. There were no significant differences in SQMCI<sub>s</sub> scores among sites and SQMCI<sub>s</sub> scores were largely congruent with MCI scores and EPT percentages.

The lack of sewage fungus at any of the sites also indicates little enrichment downstream of the discharge.

Overall, this survey indicates that there was no significant deterioration in community health in a downstream direction.

# Summary

The Council's standard 'kick-sampling' technique was used to collect streambed macroinvertebrates from three sites in the Kahouri Stream in relation to the Ample Group Ltd (formerly Gold International Meat Processors and before that Taranaki Abattoirs) abattoir on 4 April 2018. This survey was performed to monitor the health of the macroinvertebrate community of the Kahouri Stream in relation to wastewater management at the site. Since late 2011, wastewater has been irrigated to land when soil conditions allow, or discharged to the Kahouri Stream at a time of high flow and adequate dilution. Samples were sorted and identified to provide the number of taxa (richness), MCI and SQMCI<sub>S</sub> scores for each site. EPT values were also calculated.

The MCI is a measure of the overall sensitivity of the macroinvertebrate community to the effects of organic pollution in stony streams. It is based on the presence/absence of taxa with varying degrees of sensitivity to environmental conditions. The SQMCI<sub>S</sub> takes into account taxa abundance as well as sensitivity to pollution, and may reveal more subtle changes in communities. It may be the more appropriate index if non-organic impacts are occurring. EPT taxa quantifies the number of mayflies, stoneflies and caddisflies present in the sample, and this can also be expressed as a proportion of the total number of taxa (%EPT).

Significant differences in either MCI or SQMCI<sub>s</sub> between sites indicate the degree of adverse effects (if any) of discharges being monitored.

It should be noted that special condition13 of the relevant consent (7662-1) includes the following statement:

"The difference in macroinvertebrate community between the upstream control site and the potential impact site immediately below the mixing zone will be examined in order to determine if the discharge has resulted in a 'significant adverse effect on aquatic life'. This will include examining any change in the Semi-

Quantitative Macroinvertebrate Community Index [SQMCI], overall composition of the community [including %EPT] and Macroinvertebrate Community Index [MCI]. Should this examination identify a significant adverse effect caused by the discharge, this will constitute a breach of this condition."

The analysis of results was undertaken with this statement in mind.

During this summer survey, the three sites sampled in the Kahouri Stream recorded no significant variation in taxa richness, MCI scores and SQMCI<sub>S</sub> scores. In addition, these sites were largely dominated by the same taxa (e.g. the mayflies *Deleatidium*, *Nesameletus* and *Coloburiscus*).

This survey indicates that there was no significant deterioration in community health in a downstream direction. This was supported by the absence of sewage fungus, as determined by microscopic inspection of the samples.

Overall, the Kahouri Stream was in good condition, and with regards to the statement in the consent, an examination of the MCI, SQMCI<sub>S</sub> scores and the %EPT found no indication of a significant adverse effect caused by the discharge, and as such, there was no breach of condition 13 of consent 7662-1 by Ample Group Ltd.

# References

- Dunning K, 2002: Biomonitoring of the Kahouri Stream and an unnamed tributary, March 2002. TRC report KD124.
- Fowles C & Moore S, 2004: Biomonitoring of the Kahouri Stream and an unnamed tributary, March 2004. TRC report CF332.
- Fowles C & Hope K, 2006: Biomonitoring of the Kahouri Stream and an unnamed tributary, February 2006. TRC report CF405.
- Hope K, 2005: Biomonitoring of the Kahouri Stream and an unnamed tributary, March 2005. TRC report KH035.
- Jansma, B, 2009a: Biomonitoring of the Kahouri Stream and an unnamed tributary, April 2007. TRC report BJ052.
- Jansma, B, 2009b: Biomonitoring of the Kahouri Stream and an unnamed tributary, May 2008. TRC report BJ053.
- Jansma, B, 2010: Biomonitoring of the Kahouri Stream and an unnamed tributary, April 2009. TRC report BJ088.
- Jansma, B, 2011: Biomonitoring of the Kahouri Stream and an unnamed tributary, April 2010. TRC report BJ142.
- Jansma, B 2014: Biomonitoring of the Kahouri Stream and an unnamed tributary, April 2011. TRC report BJ233.
- Jansma, B, 2014: Baseline biomonitoring of the Kahouri Stream in relation to Taranaki Abattoirs, September 2011. TRC Report BJ234.
- Jansma, B, 2014: Biomonitoring of the Kahouri Stream and an unnamed tributary in relation to Taranaki Abattoirs, May 2012. TRC Report BJ235.
- Jansma, B, 2014: Biomonitoring of the Kahouri Stream and an unnamed tributary in relation to Taranaki Abattoirs, June 2013. TRC Report BJ236.
- Jansma, B, 2014: Biomonitoring of the Kahouri Stream in relation to Taranaki Abattoirs, November 2013. TRC Report BJ237.

- Jansma, B, 2014: Biomonitoring of the Kahouri Stream in relation to Taranaki Abattoirs, February 2014.TRC Report BJ238.
- Jansma, B, 2015: Biomonitoring of the Kahouri Stream in relation to Gold International Meat Processors, April 2015. TRC Report BJ269.
- Jansma, B, 2016: Biomonitoring of the Kahouri Stream in relation to Gold International Meat Processors, October 2015. TRC Report BJ282.
- McWilliam H, 2000: Biomonitoring of the Kahouri Stream and an unnamed tributary, March 2000. TRC report HM225.
- McWilliam H, 2001: Biomonitoring of the Kahouri Stream and an unnamed tributary, March 2001. TRC report HM242.
- Moore S, 2003: Biomonitoring of the Kahouri Stream and an unnamed tributary, 24 March 2003. TRC report SM583.
- Stark JD, 1985: A macroinvertebrate community index of water quality for stony streams. Water and Soil Miscellaneous Publication No. 87.
- Stark JD, 1998: SQMCI: a biotic index for freshwater macroinvertebrate coded abundance data. New Zealand Journal of Marine and Freshwater Research 32(1): 55-66.
- Stark JD, 1999: An evaluation of Taranaki Regional Council's SQMCI biomonitoring index. Cawthron Institute, Nelson. Cawthron Report No. 472.
- Stark JD, Boothroyd IKG, Harding JS, Maxted JR, Scarsbrook MR, 2001: Protocols for sampling macroinvertebrates in wadeable streams. New Zealand Macroinvertebrate Working Group Report No. 1. Prepared for the Ministry for the Environment. Sustainable Management Fund Project No. 5103. 57p.
- Stark, JD and Maxted, JR. 2007. A biotic index for New Zealand's soft-bottomed streams. *New Zealand Journal of Marine and Freshwater Research 41*: 43-61.
- Sutherland, DL, 2016: Biomonitoring of the Kahouri Stream in relation to Taranaki Abattoirs, April 2016. TRC Report DS055.
- Sutherland, DL, 2016: Biomonitoring of the Kahouri Stream in relation to Taranaki Abattoirs, December 2016. TRC Report DS058.
- Sutherland, DL, 2017: Biomonitoring of the Kahouri Stream in relation to Taranaki Abattoirs, March 2017. TRC Report DS062.
- Sutherland, DL, 2017: Biomonitoring of the Kahouri Stream in relation to Taranaki Abattoirs, November 2017. TRC Report DS084.
- TRC, 1999: Some statistics from the Taranaki Regional Council database (FWB) of freshwater macroinvertebrate surveys performed during the period from January 1980 to 31 December 1998. Technical Report 99-17.