### Taranaki Galvanizers Monitoring Programme Annual Report 2014-2015

Technical Report 2015-42

ISSN: 1178-1467 (Online) Document: 1563755 (Word) Document: 1566901 (Pdf) Taranaki Regional Council Private Bag 713 STRATFORD

November 2015

#### **Executive summary**

Taranaki Galvanizers Limited (the Company) operate a zinc galvanising plant located on Monmouth Road, approximately 1 kilometre north of Stratford in the Kahouri Stream catchment. The Company utilises a hot-dip galvanising process to provide a protective coating for steel materials. This annual report for the period July 2014 to June 2015 describes the monitoring programme implemented by the Taranaki Regional Council (the Council) to assess the Company's environmental performance during the period under review, and the results and environmental effects of the Company's activities.

The Company holds two resource consents, which include a total of 16 conditions setting out the requirements that the Company must satisfy. The two resource consents authorise the discharge of stormwater into an unnamed tributary of the Kahouri Stream, and to discharge emissions into the air at this site.

### During the monitoring period the Company demonstrated an 'improvement desirable' overall level of environmental performance.

The Council's monitoring programme for the period under review included two inspections and one investigation. A total of nine water samples were collected for physicochemical analyses during the reported period.

Stormwater was managed to avoid contact with chemicals stored on-site. All wastewater was either disposed of directly to trade waste or temporarily stored in the bunded area of the site before being removed off-site for disposal or recycling at an approved facility.

During the spring survey sampling was limited due to dry weather conditions. Both sites were sampled during the second sampling occasion.

During routine monitoring, upstream and downstream of the industrial discharge was sampled. Physicochemical sampling of the receiving waters showed compliance with consent limits for most of the major constituents of the discharge including zinc, hydrocarbon concentrations and pH. However, there was significant non-compliance for suspended solids at the stormwater discharge site for a sample taken as part of an investigation into suspended solid non-compliance. The result of the investigation showed a significant non-compliance and resulted in an abatement notice for non-compliance with special condition 4 of resource consent 4657-2. A sand trap was installed to reduce suspended solid concentrations as a result of the abatement notice but a further sample taken at the site showed the Company to still be in non-compliance for suspended solids and in breach of their abatement notice. An improvement in the Company's environmental performance is therefore desirable due to non-compliance issues. Additional work at the site is anticipated to remedy this situation before the next sampling in spring 2015.

Elevated zinc concentrations were recorded in the receiving waters upstream and downstream of the Company's discharge. However, zinc concentrations recorded complied with consent limits. The historical disposal of galvanising waste materials into a bore on the Company's site is considered to be the most likely source of zinc contamination in the unnamed tributary. Results from the current monitoring period suggest that zinc level continue to remain relatively stable.

In the reported period, no effect of emissions to air from the galvanising site was detected at or beyond the boundary of the site during inspections.

No complaints were received by Council in relation to the discharges to water and to air from the Company's site over the period under review. In addition, there were no incidents recorded by Council in relation to the galvanising plant during the reported period.

This report makes recommendations for the 2015-2016 year, including a recommendation that the monitoring programme continue on the same basis as that in the previous monitoring period though the stormwater drain site may need to be moved depending on how potential work to improve sediment control occurs. It is recommended that deposition gauging only occur if circumstances warrant it such as complaints from neighbours or visible smoke extending beyond the Company's boundary.

#### **Table of contents**

					Page
1.	Intro	oduction	า		1
	1.1	_		onitoring programme reports and the Resource	
			gement A		1
		1.1.1	Introduc		1
				re of this report	1
		1.1.3		ource Management Act (1991) and monitoring	2
		1.1.4		ion of environmental performance	2
	1.2		escription		4
	1.3		ss descrip		6
	1.4			oring of discharge to water	8
	1.5				8
		1.5.1		ischarge permit	8
		1.5.2		harge permit	9
	1.6		oring pro		9
			Introduc		9
		1.6.2	_	nme liaison and management	10
		1.6.3	Site insp		10
		1.6.4	•	chemical sampling	10
		1.6.5	Air qual	lity monitoring	11
2.	Rest	ılts			12
	2.1	Water	•		12
		2.1.1	Inspection	ons	12
		2.1.2	Pysio-ch	nemical results	12
			2.1.2.1	Upstream sites (KHI000352 and KHI000353)	12
			2.1.2.2 2.1.2.3	Industrial discharge site (IND005014)	14
			2.1.2.3	Stormwater discharge site (STW001140)  Downstream site (KHI000356)	16 17
	2.2	Air			19
		2.2.1	Inspection	ons	19
		2.2.2	•	of receiving environment monitoring	19
		_,_,_	2.2.2.1	Deposition gauging	19
	2.3	Invest		interventions, and incidents	20
3.		cussion	280020213)	2102 ( 0212018) (0210 210200110	21
٥.	3.1		ssion of si	ite performance	21
	3.2	Discussion of site performance Environmental effects of exercise of consents			
	3.3	Evaluation of performance			21 21
	3.4		•	ons from the 2013-2014 Report	23
	3.5			nonitoring programme for 2015-2016	23
	3.6			ional review of consent	24
4.		ommen	_		25

•	f common terms and abbreviations	26
0 1	ny and references  I Resource consents held by Taranaki Galvanizers Limited	28
	List of tables	
Table 1	Location of the physicochemical sampling points associated with the Company's discharge to water	11
Table 2	Results of the two sampling surveys at the two upstream sites (KHI000352 and KHI000353).	13
Table 3	Historical results of the discharge of stormwater/groundwater seepage (IND005014) for the period 24 October 1991 to 17 May 2012 and current	
Table 4	results.  Results of the investigation and current sampling survey at the stormwater discharge site (STW001140) and the previous survey	14
Table 5	conducted for the 2013-2014 monitoring period.  Results of the two current sampling surveys at the downstream site	16
Table 6	(KHI000356). Summary of performance for Consent 4657-2	17 21
Table 7	Summary of performance for Consent 4064-3	22
	List of figures	
Figure 1	Taranaki Galvanizers site layout	5
Figure 2 Figure 3	Hot-dip galvanising process undertaken at Taranaki Galvanizers Zinc concentrations in the unnamed tributary of the Kahouri Stream immediately upstream of the Company's industrial discharge since 1994	7
Figure 4	(site KHI000353). pH levels recorded in the discharge (IND005014) from the Company's	14
Figure 5	site between October 1991 and May 2015 Zinc concentrations recorded in the discharge sample (IND005014) from the Company's site between June 1992 and May 2015	15 16
Figure 6	Dissolved zinc concentrations in the unnamed tributary of the Kahouri Stream upstream and downstream of the site on two survey occasions	
Figure 7	in 2014-2015.  Zinc concentrations in the unnamed tributary of the Kahouri Stream downstream of the Taranaki Galvanizers industrial discharge since 1991	18 19
	List of photos	
Photo 1	The view down menhale	,

#### 1. Introduction

## 1.1 Compliance monitoring programme reports and the Resource Management Act 1991

#### 1.1.1 Introduction

This report is for the period July 2014 to June 2015 by the Taranaki Regional Council (the Council), on the monitoring programme<sup>1</sup> associated with the resource consents held by Taranaki Galvanizers Limited (the Company). The Company operates a galvanising plant near Stratford.

The report includes the results and findings of the monitoring programme implemented by the Council in respect of the consents held by the Company that relate to discharges to water within the Kahouri catchment, and the air discharge permit held to cover emissions to air from the site.

One of the intents of the *Resource Management Act* 1991 (RMA) is that environmental management should be integrated across all media, so that a consent holder's use of water, air, and land should be considered from a single comprehensive environmental perspective. Accordingly, the Council generally implements integrated environmental monitoring programmes and reports the results of the programmes jointly. This report discusses the environmental effects of the Company's use of water, land and air, and is the forth combined annual report by the Council for the Company.

This report covers results and findings of the 2014-2015 monitoring period.

#### 1.1.2 Structure of this report

Section 1 of this report is a background section. It sets out general information about compliance monitoring under the RMA and the Council's obligations and general approach to monitoring sites through annual programmes, the resource consents held by the Company, the nature of the monitoring programme in place for the period under review, and a description of the activities and operations conducted in Kahouri Stream catchment.

Section 2 presents the results of monitoring during the period under review, including scientific and technical data.

Section 3 discusses the results, their interpretation, and their significant for the environment.

<sup>&</sup>lt;sup>1</sup> Prior to July 2010, compliance monitoring for the Taranaki Galvanizers consents was incorporated into a Kahouri Stream Annual Monitoring Programme which included the monitoring of eight industries in the catchment (TRC, 2002). In the 2009-2010 Kahouri Stream Monitoring Programme Annual Report (TRC, 2011), it was recommended that monitoring of the Company be undertaken as a stand-alone monitoring programme in the 2010-2011 monitoring period.

Section 4 presents recommendations to be implemented in the 2014-2015 monitoring year.

A glossary of common abbreviations and scientific terms, and a bibliography, are presented at the end of the report.

#### 1.1.3 The Resource Management Act (1991) and monitoring

The RMA primarily addresses environmental 'effects' which are defined as positive or adverse, temporary or permanent, past, present or future, or cumulative. Effects may arise in relation to:

- (a) the neighbourhood or the wider community around an activity, and may include cultural and social-economic effects;
- (b) physical effects on the locality, including landscape, amenity and visual effects;
- (c) ecosystems, including effects on plants, animals, or habitats, whether aquatic or terrestrial;
- (d) natural and physical resources having special significance (for example recreational, cultural, or aesthetic);
- (e) risks to the neighbourhood or environment.

In drafting and reviewing conditions on discharge permits, and in implementing monitoring programmes, the Council is recognising the comprehensive meaning of 'effects' inasmuch as is appropriate for each activity. Monitoring programmes are not only based on existing permit conditions, but also on the obligations of the RMA to assess the effects of the exercise of consents. In accordance with section 35 of the RMA, the Council undertakes compliance monitoring for consents and rules in regional plans, and maintains an overview of the performance of resource users and consent holders. Compliance monitoring, including both activity and impact monitoring, enables the Council to continually re-evaluate its approach and that of consent holders to resource management and, ultimately, through the refinement of methods and considered responsible resource utilisation, to move closer to achieving sustainable development of the region's resources.

#### 1.1.4 Evaluation of environmental performance

Besides discussing the various details of the performance and extent of compliance by the consent holder during the period under review, this report also assigns a rating as to the Company's environmental and administrative performance.

**Environmental performance** is concerned with <u>actual or likely effects</u> on the receiving environment from the activities during the monitoring year. **Administrative performance** is concerned with the Company's approach to demonstrating consent compliance <u>in site operations and management</u> including the timely provision of information to Council (such as contingency plans and water take data) in accordance with consent conditions.

Events that were beyond the control of the consent holder <u>and</u> unforeseeable (that is a defence under the provisions of the RMA can be established) may be excluded with regard to the performance rating applied. For example loss of data due to a flood destroying deployed field equipment.

The categories used by the Council for this monitoring period, and their interpretation, are as follows:

#### **Environmental Performance**

- **High:** No or inconsequential (short-term duration, less than minor in severity) breaches of consent or regional plan parameters resulting from the activity; no adverse effects of significance noted or likely in the receiving environment .The Council did not record any verified unauthorised incidents involving significant environmental impacts and was not obliged to issue any abatement notices or infringement notices in relation to such impacts.
- Good: Likely or actual adverse effects of activities on the receiving environment were negligible or minor at most. There were some such issues noted during monitoring, from self reports, or in response to unauthorised incident reports, but these items were not critical, and follow-up inspections showed they have been dealt with. These minor issues were resolved positively, co-operatively, and quickly. The Council was not obliged to issue any abatement notices or infringement notices in relation to the minor noncompliant effects; however abatement notices may have been issued to mitigate an identified potential for an environmental effect to occur.

#### For example:

- High suspended solid values recorded in discharge samples, however the discharge was to land or to receiving waters that were in high flow at the time;
- Strong odour beyond boundary but no residential properties or other recipient nearby.
- Improvement required: Likely or actual adverse effects of activities on the receiving environment were more than minor, but not substantial. There were some issues noted during monitoring, from self reports, or in response to unauthorised incident reports. Cumulative adverse effects of a persistent minor non-compliant activity could elevate a minor issue to this level. Abatement notices and infringement notices may have been issued in respect of effects.
- **Poor:** Likely or actual adverse effects of activities on the receiving environment were significant. There were some items noted during monitoring, from self reports, or in response to unauthorised incident reports. Cumulative adverse effects of a persistent moderate non-compliant activity could elevate an 'improvement required' issue to this level. Typically there were grounds for either a prosecution or an infringement notice in respect of effects.

#### Administrative performance

 High: The administrative requirements of the resource consents were met, or any failure to do this had trivial consequences and were addressed promptly and co-operatively.

- Good: Perhaps some administrative requirements of the resource consents were not met at a particular time, however this was addressed without repeated interventions from the Council staff. Alternatively adequate reason was provided for matters such as the no or late provision of information, interpretation of 'best practical option' for avoiding potential effects, etc.
- **Improvement required:** Repeated interventions to meet the administrative requirements of the resource consents were made by Council staff. These matters took some time to resolve, or remained unresolved at the end of the period under review. The Council may have issued an abatement notice to attain compliance.
- **Poor**: Material failings to meet the administrative requirements of the resource consents. Significant intervention by the Council was required. Typically there were grounds for an infringement notice.

For reference, in the 2014-2015 year, 75% of consent holders in Taranaki monitored through tailored compliance monitoring programmes achieved a high level of environmental performance and compliance with their consents, while another 22% demonstrated a good level of environmental performance and compliance with their consents.

#### 1.2 Site description

The galvanising plant owned and operated by the Company is situated at the corner of State Highway 3 and Monmouth Road, approximately 1 km north of Stratford (Figure 1). Road access to the site is via Monmouth Road.

The galvanising plant is positioned in the central part of the site and houses a series of treatment tanks involved in the galvanising process (Figure 1). Two exhaust fans, one positioned at either end of the main building, are used to extract fumes from the building during galvanising operations. Large doors positioned on the northern and eastern sides of the main building provide access for the receipt and dispatching of materials at the site.

The area immediately surrounding the galvanising buildings is concreted. The concrete and metal yard located on the northern side of plant is used as laydown area for materials waiting to be processed or dispatched.

Effluent tanks collecting wastewater from the plant are housed within a concrete bunded area situated on the south-eastern corner of the galvanizing plant (Figure 1).

Stormwater from the roofs of the galvanising plant is collected for use on site.

Stormwater from the northern part of the site is directed to a stormwater drain located on the north-eastern side of the site and then enters a road side drain along SH3. This roadside drain discharges into the manhole beside the entranceway to the neighboring property owned by Taranaki Steelformers (manhole 2 in Figure 1).

An unnamed tributary of the Kahouri Stream originally ran close to the southern boundary of the galvanising site. This stream is now piped from its origin, through two manholes (Figure 1), to where it appears as an open channel on the other side of SH3. The piped tributary is also thought to receive groundwater seepage from a disused bore on site which was in the past contaminated with waste from the galvanising plant. Further discussion of this event is given in section 1.4 of this report.

5

Stormwater from the southern side of the site either flows overland to a grated manhole (manhole 1 in Figure 1) on the southeastern corner of the site or via a yellow nova flow pipe that then discharges into this same manhole. The yellow novaflow pipe conveys both site stormwater and some groundwater seepage from the southern end of the site and is therefore referred to as an industrial discharge as opposed to only a stormwater discharge. The piped unnamed tributary enters manhole 1 immediately above the point of discharge from the yellow novaflow pipe (Photo 1).



Figure 1 Taranaki Galvanizers site layout

6



Photo 1 The view down manhole<sup>2</sup>

#### 1.3 Process description

The galvanising plant was owned and operated by Union Galvanizers 1995 Limited until September 1998, at which time that company ceased to operate. The plant operations remained suspended until May 1999, when Taranaki Galvanizers (2003) Limited took over ownership of the site (TRC, 2004). During the 2006–2007 monitoring period ownership changed once again, to Taranaki Galvanizers Limited.

The Company utilise a hot-dip galvanising process which protects steel from corrosion by providing a thick, tough metallic zinc alloy coating. The process consists of various stages of preparation and treatment prior to completion of the process. A brief description of the process is given in Figure 2.

Articles of steel to be galvanised are initially immersed in a hot sodium hydroxide degreasing or stripping bath to remove any oil or grease contaminants. Oils removed from the surface of the steel remain on the surface of the degreasing bath. After degreasing, the articles are rinsed in a water bath to reduce the carry-over of caustic solution into the next phase of the process.

The next stage of the process involves the removal of mill scale, rust, paint and other oxides from the article being galvanised by 'pickling', or acid treatment, in

<sup>2</sup> including outlet of the unnamed tributary, the yellow novaflow pipe from the Company's site (IND005014) and the tributary immediately downstream of the discharge (KHI000358)

-

hydrochloric acid. Again, the article is rinsed in water to remove any excess acid and to minimise the amount of acid carried over to the next stage in the process.

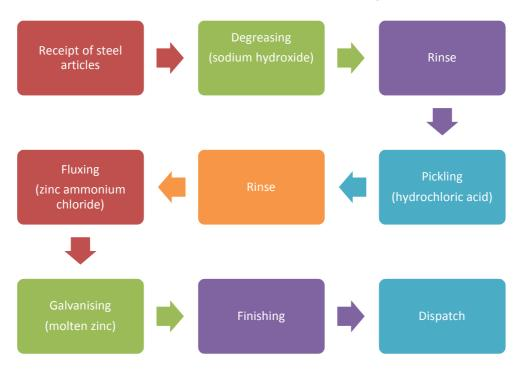


Figure 2 Hot-dip galvanising process undertaken at Taranaki Galvanizers

The acid-cleaned steel is then immersed in a flux solution containing zinc ammonium chloride to remove the oxide film which forms on the highly reactive steel surface after acid cleaning and prevents further oxidation prior to galvanising. The fluxing treatment also assists with the adhesion of the molten zinc to the steel, thereby providing a more uniform coating.

Fluxed steel articles are then galvanised by immersion in a hot bath of molten zinc. On completion of the galvanising process articles may be filed or sanded down to remove excess zinc prior to dispatch.

Particular care is taken to ensure that the flux solution dries on articles before they are dipped into the zinc bath. This minimises fume generation and spluttering. In the 2003-2004 monitoring period the Company switched from the hosing of articles after caustic and acid treatment, to using a rinse tank which resulted in a decrease in the volumes going to the trade waste tanks.

Wastewater produced during the galvanising process can be divided into two main categories: a concentrated wastewater stream comprising largely of spent caustic cleaning and acid pickling liquids, and a dilute wastewater stream consisting of washings from the rinsing of articles and cleaning of floors as well as condensation from steam-jacketed vessels. These wastewater streams are disposed of separately.

All dilute wastewater is directed to a series of concrete tanks set within a concrete bunded area. Stormwater collected inside the bund is also pumped into these tanks. These tanks are used to pH neutralise and settle the wastewaters. This wastewater is then transported by road tanker from the galvanising plant to the Stratford oxidation

ponds after testing for zinc and pH under the supervision of the Stratford District Council.

The more concentrated wastewater is either recycled or directed to trade waste but is rarely stored on site. Plastic tanks situated in a bunded area lined with acid/caustic resistant resin are utilised entirely for emergency storage and have not been required for this purpose since 1995.

#### 1.4 Previous monitoring of discharge to water

The unnamed tributary of the Kahouri Stream had been monitored at two sites (manhole 1- KHI000358 and manhole 2- KHI000368) downstream of the Company's site on an intermittent basis since it was discovered that spent acid containing a high concentration of zinc was disposed of in a bore on the galvanising plant site in mid-1987. Periodically, samples had also been taken from the unnamed tributary upstream of the Company's site (KHI000353). Zinc leached through the ground and appeared in the piped unnamed tributary parallel to the boundary of the galvanising plant site from Monmouth Road. The then Regional Water Board decided to monitor the tributary regularly and take action if there was a risk to biota of the Kahouri Stream, rather than dig the area up and risk the release of a large amount of zinc into the Kahouri system. The zinc concentration in the tributary appeared to be decreasing during the 1990's and then remained relatively stable.

#### 1.5 Resource consents

#### 1.5.1 Water discharge permit

Section 15(1) (a) of the RMA stipulates that no person may discharge any contaminant into water, unless the activity is expressly allowed for by a resource consent or a rule in a regional plan, or by national regulations.

The Company hold water discharge permit 4657-2 authorises discharge of stormwater from the galvanising plant premises into an unnamed tributary of the Kahouri Stream. This permit was issued by the Council on 17 June 2010 under Section 87(e) of the RMA and is due to expire on 1 June 2028. A copy of the renewed consent is attached as Appendix I.

Special condition 1 requires the consent holder to adopt the best practicable option.

Special condition 2 limits the area from which the stormwater discharge could originate.

Special condition 3 requires the appropriate storage of hazardous substances onsite to minimise potential for stormwater contamination.

Special condition 4 specifies contaminants and limits for the discharge of stormwater.

Special condition 5 defines the mixing zone and limits on adverse effects in the receiving waters.

Special conditions 6 and 7 require the maintenance of a spill contingency plan and stormwater management plan, detailing measures and procedures to prevent spillages or unauthorised discharges, and to minimise the potential for stormwater contamination.

Special condition 8 requires notification to Council of any changes to processes or operations that could alter the nature of the discharge, and condition 9 is a review condition.

#### 1.5.2 Air discharge permit

Section 15(1)(c) of the RMA stipulates that no person may discharge any contaminant from any industrial or trade premises into air, unless the activity is expressly allowed for by a resource consent, a rule in a regional plan, or by national regulations.

The Company hold air discharge permit 4064-3 to cover the discharge of emissions to air from the operation of a hot-dip galvanising plant and associated processes. This permit was issued by the Council on 17 June 2010 under Section 87(e) of the RMA and expires on 1 June 2028. A copy of this consent is included in Appendix I.

Special condition 1 requires the consent holder to adopt the best practicable option.

Special condition 2 requires that offensive or objectionable odours shall not pass the property boundary.

Special condition 3 specifies a limit on the deposition of zinc immediately beyond the boundary of the site.

Special conditions 4 and 5 define the processes that should be used in galvanising and cleanliness requirements to minimise adverse effects.

Special condition 6 requires notification to Council of any changes to processes or operations that could alter the nature of the discharge, and condition 7 is a review condition.

#### 1.6 Monitoring programme

#### 1.6.1 Introduction

Section 35 of the RMA sets out obligations upon the Council to gather information, monitor, and conduct research on the exercise of resource consents, and the effects arising, within the Taranaki region and report upon these.

The Council may therefore make and record measurements of physical and chemical parameters, take samples for analysis, carry out surveys and inspections, conduct investigations, and seek information from consent holders.

The monitoring programme for the site consisted of three primary components.

#### 1.6.2 Programme liaison and management

There is generally a significant investment of time and resources by the Council in:

- ongoing liaison with resource consent holders over consent conditions and their interpretation and application;
- in discussion over monitoring requirements;
- preparation for any reviews;
- · renewals;
- new consents;
- advice on the Council's environmental management strategies and content of regional plans and;
- consultation on associated matters.

#### 1.6.3 Site inspections

The galvanising plant was visited two times over the period under review (i.e. two site inspections per monitoring year). In respect to the discharge to water, the main points of interest were plant processes with potential or actual discharges to the unnamed tributary, including contaminated stormwater and process wastewaters. Air inspections focused on plant processes with associated actual and potential emission sources and characteristics, including potential odour, dust, noxious or offensive emissions.

#### 1.6.4 Physicochemical sampling

In late December 2012, a small scale investigation was carried out to determine the suitability of the existing physicochemical sampling sites in monitoring the effects of the stormwater discharges from the Company's site into the unnamed tributary of the Kahouri Stream. The investigation involved the use of fluorescein dye to determine the exact flow path of the piped section of the unnamed tributary adjacent to the Company's site. In light of the information gathered, three new sites, two upstream and one downstream of the site were established. Three downstream sites (KHI000368, KHI000369 and KHI000358) were removed from the Company's monitoring programme. Table 1 summarises current sampling sites related to the Company's discharge to water, and they are presented in Figure 1.

**Table 1** Location of the physicochemical sampling points associated with the Company's discharge to water

Site	Location	GPS location	Site code	Sampling date/s
Unnamed tributary of the Kahouri Stream (existing site)	Immediately upstream of Company's industrial discharge	1709995E-5647129N	KHI000353*	9/12/2014 21/05/2015
Industrial discharge (stormwater and ground water seepage) (existing site)	Stormwater and groundwater leachate from the southern end of the site	1709995E-5647129N	IND005014*	21/05/2015
Unnamed tributary of the Kahouri Stream (new site)	200 m downstream of Company's	1710232E-5647063N	KHI000356	9/12/2014 21/05/2015
Stormwater discharge point (new site)	Laydown area from the northern side of the site	1709977E-5647210N	STW001140	18/09/2014** 21/05/2015
Unnamed tributary of the Kahouri Stream (new site)	Approximately 75 m u/s of SH3	1709926E-5647120N	KHI000352	9/12/2014 21/05/2015

<sup>\*</sup> These sites are given the same GPS point as they are all located in the same manhole (1)

The industrial discharge from the yellow novaflow pipe (IND005014) was not sampled during the inspection undertaken on 9 December 2014 as there was no discharge of leachate occurring at the time of inspection.

The stormwater discharge point (STW001140) located on the north-eastern side of the site was sampled on 18 September 2014 as part of an investigation looking into noncompliance for suspended solids at the site. The site was not sampled during the inspection undertaken on 9 December 2014, as there was no discharge occurring at the time of the inspection. On 21 May 2015 the stormwater drain was discharging and a sample was taken.

Sampling was undertaken at three receiving water sites associated with the stormwater discharge during both of the inspections carried out on 9 December 2014 and 21 May 2015. The three sites sampled included the unnamed tributary immediately above the Company's industrial discharge as it entered manhole 1 (KHI000353), an open channel of the unnamed tributary approximately 200 m downstream of the Company's industrial discharge (KHI000356), the unnamed tributary approximately 75 m upstream of SH3 (KHI000352).

Samples were analysed for conductivity, pH, water temperature, ammonia, chromium, turbidity, suspended solids and zinc (dissolved).

#### 1.6.5 Air quality monitoring

Air monitoring in the 2014-2015 period comprised visual inspections during December 2014 and May 2015.

<sup>\*\*</sup> This was a special one off survey to specifically investigate suspended sediment issues at this site

#### 2. Results

#### 2.1 Water

#### 2.1.1 Inspections

Two routine inspections of the Company's site were conducted over the 2014-2015 monitoring period. The inspections focused on stormwater and wastewater management at the site.

During an inspection carried out on 9 December 2014, it was found that areas of the site were generally clear of any chemicals with the potential to contaminate stormwater. No stormwater was observed to be discharging from the north-eastern side of the site and there were no solid flecks of zinc visible around this stormwater drain. Solid flecks of zinc were visible on a small area of gravel and concreted areas around the building and it was advised that these should be picked up on a regular basis. At the time of sampling, the groundwater discharge pipe was also not discharging.

During an inspection carried out on 21 May 2014, stormwater was observed to be discharging from the north-eastern end of the site and a sample was collected. The discharge that filled the stormwater drain was cloudy and grey in colour. Galvanised items were laid out around the perimeter of the yard on wooden pellets, some of which were close to the stormwater drain and there were zinc flecks evident around these objects which had the potential to contaminate stormwater. Some large flecks of zinc were also found on a small area of concrete pad near the northeast door. It was advised that zinc flecks be removed from both the yard and around the stormwater drain.

#### 2.1.2 Pysio-chemical results

On two occasions during the reported period (9 December 2014 and 21 May 2015), sampling was undertaken at two upstream sites (KHI000352 and KHI000353) and a downstream site (KHI000356). On one occasion during the reported period (21 May 2014) sampling was undertaken at the 'yellow novaflow pipe' (IND005014) and stormwater drain (STW001140) situated on the north-east corner of the Company's building (Table 4). Samples were analysed for conductivity, chromium, pH, temperature, ammonia, hydrocarbons, turbidity, suspended solids and zinc. An additional sample was also taken at the stormwater drain (STW001140) on 18 September 2014 as part of an investigation looking at high suspended solids at this site. This sample was analysed for suspended solids only.

#### 2.1.2.1 Upstream sites (KHI000352 and KHI000353)

The Australian and New Zealand Guidelines for Fresh and Marine Water Quality (ANZECC, 2000) propose that for protection of 95% of species (the default value for ecological protection), zinc in fresh water should be less than  $0.008 \text{ g/m}^3$  (at a hardness  $30 \text{ g/m}^3$  CaCO³). For protection of 80% of species (the lowest level of ecological protection in the guideline), zinc in freshwater should be less than  $0.031 \text{ g/m}^3$ . These numbers refer to chronic (on-going) exposure. Zinc concentrations recorded upstream of the Company's site by the two surveys were indicative of zinc contamination (Table 2). The level of contamination was lower than the resource consent limit of  $5 \text{ g/m}^3$ .

Seepage from the contaminated bore under the Company's site is the most likely source of this contamination recorded upstream of the industrial and stormwater discharges.

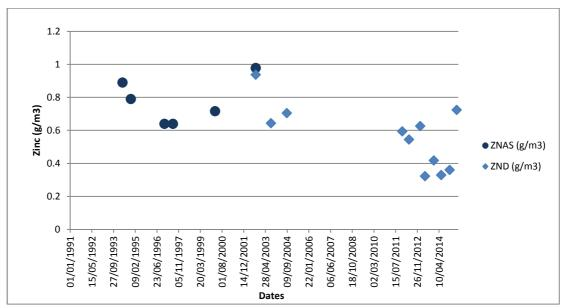
The results of the 9 December 2014 survey (Table 2) showed an increase in zinc concentration of  $0.113~g/m^3$  between site upstream 1 ( $0.247~g/m^3$ ) and the site upstream 2 ( $0.360~g/m^3$ ) which was situated immediately above the Company's discharge point. The results of the 21 May 2014 survey (Table 2) showed a decrease in zinc concentration of  $0.263~g/m^3$  between site upstream 1 ( $0.987~g/m^3$ ) and site upstream 2 ( $0.724~g/m^3$ ). The reason why there was an increase in zinc concentration for the December survey from site upstream 1 to site upstream 2 and a subsequent decrease in zinc concentration from site upstream 1 to site upstream 2 during the May survey is probably related to rainfall. The spring survey is a 'dry run' where no rainfall can occur three days prior to sampling while the summer survey is a 'wet run' and occurs during heavy rain.

The site upstream 1 had a low pH for the 9 December survey which was below the resource consent limit of pH 6.0 for the discharges but the pH had risen to 6.5 at the site upstream 2.

**Table 2** Results of the two sampling surveys at the two upstream sites (KHI000352 and KHI000353).

Parameter	Unit	Survey 9/12/2014		Survey 21/5/2015	
T di difficiel	Orne	Upstream 1 (KHI000352)	Upstream 2 (KHI000353)	Upstream 1 (KHI000352)	Upstream 2 (KHI000353)
Time	NZST	15:00	14:10	15:25	14:35
Temperature	g/m³	13.1	13.3	13.5	13.9
рН	рН	5.8	6.5	6.4	6.4
Conductivity at 20°C	mS/m	9.5	11.1	8.9	9.1
Ammonia	g/m³N	0.074	0.564	1.37	0.717
Chromium-acid soluble	g/m³	<0.03	<0.03	<0.03	<0.03
Hydrocarbons	g/m³	<0.5	<0.5	<0.5	<0.5
Turbidity	NTU	2.6	27	380	100
Suspended solids	g/m³	<2	27	64	53
Zinc-dissolved	g/m³	0.247	0.360	0.987	0.724

Discharge sampling undertaken in the reported period, at site upstream 2 (KHI000353) showed that the latest concentrations of dissolved zinc (0.360 g/m $^3$  and 0.724 g/m $^3$ ) were well below or slightly higher than median of historical dissolved zinc concentrations (0.640 g/m $^3$ ) (Figure 3).



**Figure 3** Zinc concentrations in the unnamed tributary of the Kahouri Stream immediately upstream of the Company's industrial discharge since 1994 (site KHI000353).

#### 2.1.2.2 Industrial discharge site (IND005014)

Historical and current results from the industrial discharge from the yellow novaflow pipe (IND005014) samples are presented in Table 3. Due to a lack of flow there are no results for the 2012-2013 and 2013-2014 monitoring periods.

**Table 3** Historical results of the discharge of stormwater/groundwater seepage (IND005014) for the period 24 October 1991 to 17 May 2012 and current results.

Parameter	Unit Consent		Historical data 24/10/1991-17/05/2012			Current data 21/05/2014
i arameter	Onit	limit	No. of samples	Range	Median	
Time						14:45
Temperature	°C	-	18	8.7-17.0	13.3	14.0
рН	рН	6.0-9.0	27	3.5-6.9	4.4	6.3
Conductivity at 20°C	mS/m	-	26	5.8-150	38.0	16.1
Ammonia-N	g/m³N	-	11	<0.003-68.0	1.1	0.564
Chromium-acid soluble	g/m³					<0.03
Hydrocarbons	g/m³		2	0.5-0.05	0.5	<0.5
Turbidity	NTU					27
Suspended solids	g/m³	100	3	2-2	2.0	21
Dissolved zinc	g/m³	5	9	0.2-39.2	5.4	4.30

Special condition 4 of consent 4657-2 has specified limits on certain constituents of the discharges including; pH, hydrocarbons, suspended solids and zinc. Although historical discharges do not relate to this consent, these conditions can be a useful guide, to which comparisons can be made. Previous sampling records have shown that pH levels have increased markedly since the 1990's to within the lower end of the consented pH range in the last few years (Figure 4).

15

The concentrations of suspended solids have consistently fallen within the specified consent limits at the industrial discharge site (IND005014) (Table 2).

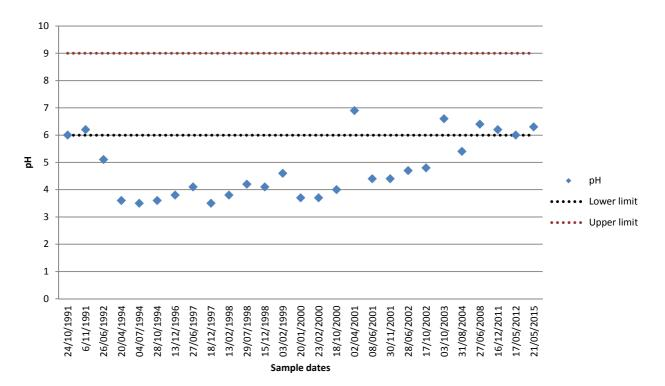


Figure 4 pH levels recorded in the discharge (IND005014) from the Company's site between October 1991 and May 2015<sup>3</sup>

Dissolved zinc concentrations have fallen within the consent limit of 5 g/m $^3$  (consent conditions granted June 2010) and have decreased considerably in the last 12 years though the current result (4.3 g/m $^3$ ) was a reverse in the trend of falling values at the site (Figure 5).

<sup>&</sup>lt;sup>3</sup> Sampling was not undertaken in the 2012-2013 and 2013-2014 monitoring periods due to lack of discharge.

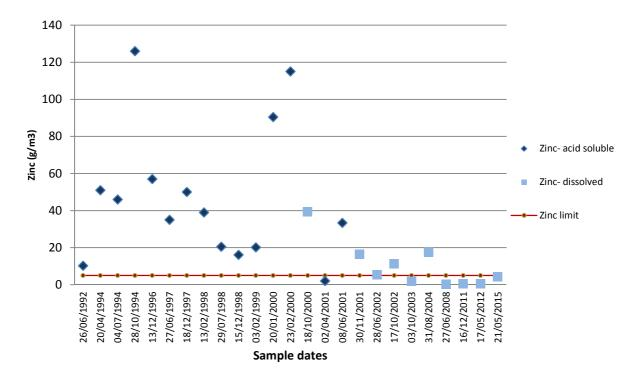


Figure 5 Zinc concentrations recorded in the discharge sample (IND005014) from the Company's site between June 1992 and May 2015 <sup>4</sup>

#### 2.1.2.3 Stormwater discharge site (STW001140)

The results of the surveys on 18 September 14 and 21 May 14 are presented in Table 4.

**Table 4** Results of the investigation and current sampling survey at the stormwater discharge site (STW001140) and the previous survey conducted for the 2013-2014 monitoring period⁵.

Parameter	Units	Survey date			
Parameter	UIIIIS	29/05/2014	18/09/2014	21/05/2015	
Time	NZST	13:50	14:35	15:05	
Temperature	g/m³	14.8		13.3	
рН	рН	7.5		7.1	
Conductivity at 20°C	mS/m	10.0		5.4	
Ammonia	g/m³N	0.224		0.178	
Chromium-acid soluble	g/m³	<0.03		<0.03	
Hydrocarbons	g/m³	<0.5		<0.5	
Turbidity	NTU	240		720	
Suspended solids	g/m³	150	650	440	
Zinc-dissolved	g/m³	2.27		1.96	

<sup>&</sup>lt;sup>4</sup> Sampling was not undertaken in the 2012-2013 and 2013-2014 monitoring periods due to lack of discharge.

<sup>&</sup>lt;sup>5</sup> The non-compliant results are highlighted in bold.

The stormwater drain at the north-eastern corner of the Company's building was discharging at the time of the 21 May 2015 survey. A very low and slow flow was sampled. Physicochemical analysis of this discharge showed compliance with consent limits for most of the major constituents of the discharge including zinc concentration, pH level, and hydrocarbon concentrations though a relatively high zinc concentration  $(1.96 \text{ g/m}^3)$  was recorded.

Suspended solid concentrations showed a non-compliance with levels 50 mg/m³ above the consented limit of  $100~\rm g/m³$  during the 2013-2014 monitoring period (Table 4). Despite this breech of consent condition, no enforcement action was taken as there was no likely detrimental impact to the receiving environment. A follow-up sample for suspended solids was taken on 18 September 2014 for suspended solids only. This result also showed significant non-compliance, being  $550~\rm g/m³$  over the  $100~\rm g/m³$  consent limit and resulted in an abatement notice (EAC-20459) issued on 1 October 2014 for non-compliance of special condition 4 of resource consent 4657-2. The abatement notice gave the Company till 9 January 2015 to become compliant. A sand trap was installed in the north-eastern corner to reduce suspended solids in the stormwater discharge. However, the survey on 21 May 2015 showed significant non-compliance for suspended solids at the site with the sample being  $340~\rm g/m³$  over the consent limit. This was an improvement by  $210~\rm g/m³$  on the 9 December 2014 survey result but the improvement may be related to other factors such as rainfall rather than the sandtrap.

#### 2.1.2.4 Downstream site (KHI000356)

The results of the surveys on 9 December 2014 and 21 May 2015 are presented in Table 5.

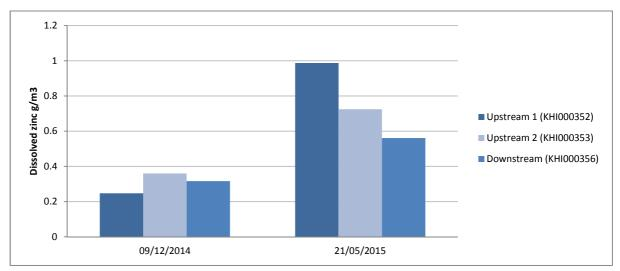
**Table 5** Results of the two current sampling surveys at the downstream site (KHI000356).

Parameter	Units	Surve	Survey date		
Parameter	UIIIIS	9/12/2014	21/05/2015		
Time	NZST	13:25	14:18		
Temperature	g/m³	13.3	14.2		
рН	рН	6.4	6.6		
Conductivity at 20°C	mS/m	8.9	8.9		
Ammonia	g/m³N	0.935	0.532		
Chromium-acid soluble	g/m³	< 0.03	<0.03		
Hydrocarbons	g/m³	<0.5	<0.5		
Turbidity	NTU	60	63		
Suspended solids	g/m³	64	31		
Zinc-dissolved	g/m³	0.316	0.561		

There was a decrease of zinc by  $0.044~\rm g/m^3$  between site upstream 2 and the downstream site ( $0.316~\rm g/m^3$ ) during the 9 December 2014 survey (Figure 6). Typically, freshwater waterbodies do not naturally have zinc concentrations above  $0.060~\rm g/m^3$ . As there was no industrial (IND005014) or stormwater discharge (STW001140) at the time of survey it was assumed the elevated zinc concentrations at the downstream site

18

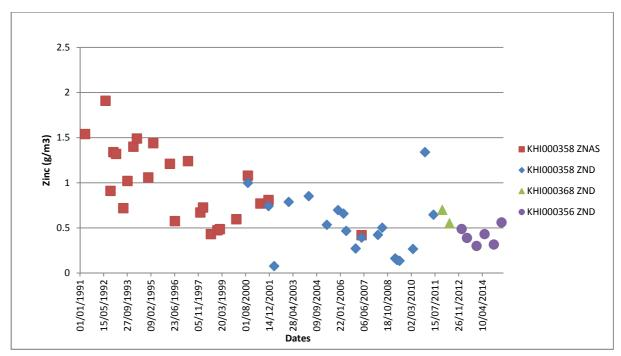
was due to the contaminated bore underneath the Company's site. There was a decrease of zinc by  $0.163~g/m^3$  between site upstream 2 and the downstream site (0.561 g/m³) (Figure 6) during the 21 May 2015 survey despite elevated zinc concentrations from the industrial discharge and stormwater site discharges. The reduction in zinc concentration may have been a result of dilution due to the high rainfall which occurred at the time of the survey and was also a reflection of the low discharge volumes occurring at the industrial and stormwater discharges.



**Figure 6** Dissolved zinc concentrations in the unnamed tributary of the Kahouri Stream upstream and downstream of the site on two survey occasions in 2014-2015.

Monitoring of the unnamed tributary of the Kaouri Stream began after the discovery of the contaminated bore on the Company's site. This monitoring has shown that zinc concentrations in the tributary decreased during the 1990's, then remained relatively constant , varying between the detection limit of  $0.005~g/m^3$  and  $1~g/m^3$ . Recent monitoring data suggest that zinc concentrations are still relatively stable with an average of  $0.414~g/m^3$  recorded at the site (KHI000356). Results for the downstream sites previously sampled (KHI00058 (1991-2010) and KHI000368 (2010-2012), and the current downstream site (KHI000356) show a decline over time (Figure 7). It is considered likely that it will take some years before the zinc concentrations in the tributary are reduced significantly due to the level of contamination (from the bore) under the Company's site.

19



**Figure 7** Zinc concentrations in the unnamed tributary of the Kahouri Stream downstream of the Taranaki Galvanizers industrial discharge since 1991<sup>6</sup>

Despite the high suspended solid concentration in the stormwater discharge (440 g/m³) during the 21 May 2015 survey the downstream site (KHI000356) had a much a much lower suspended solid concentration (31 g/m³).

#### 2.2 Air

#### 2.2.1 Inspections

Air monitoring inspections were undertaken on two occasions during the monitoring period under review.

On 09 December 2014 an inspection was carried out. At the time of the inspection there was evidence of a discharge to air from the building (smoke), however there were no associated odours and discharges dissipated before the boundary.

On 21 May 2015 a second inspection was carried out. At the time of this inspection there was evidence of discharges to air from the building; however there was no associated odour and the discharges dissipated at the boundary.

#### 2.2.2 Results of receiving environment monitoring

#### 2.2.2.1 Deposition gauging

Many industries emit dust from various sources during operational periods. In order to assess the effects of the emitted dust, industries have been monitored using deposition gauges.

<sup>&</sup>lt;sup>6</sup> downstream sites KHI000358, KHI000368 and KHI000356.

Deposition gauges are essentially buckets elevated on a stand to about 1.6 m. The buckets have a solution in them to ensure that any dust that settles out of the air is not resuspended by wind.

During the 2014-2015 monitoring period no depositional surveys were scheduled. Depositional gauging will now be done on a provisional basis when circumstances warrant it such as complaints from neighbours or visible smoke extending beyond the Company's boundary.

#### 2.3 Investigations, interventions, and incidents

The monitoring programme for the year was based on what was considered to be an appropriate level of monitoring, review of data, and liaison with the consent holder. During the year matters may arise which requires additional activity by the Council, for example; provision of advice and information, or investigation of potential or actual causes of non-compliance or failure to maintain good practices. A pro-active approach that in the first instance avoids issues occurring is favoured.

The Council operates and maintains a register of all complaints or reported and discovered excursions from acceptable limits and practices, including non-compliance with consents, which may damage the environment. The Incident Register (IR) includes events where the company concerned has itself notified the Council. The register contains details of any investigation and corrective action taken.

Complaints may be alleged to be associated with a particular site. If there is potentially an issue of legal liability, the Council must be able to prove by investigation that the identified company is indeed the source of the incident (or that the allegation cannot be proven).

In the 2014-2015 monitoring period, there was an investigation examining suspended solid concentrations at the stormwater discharge site (STW001140). This investigation was undertaken on 18 September 2014 due to a non-compliant suspended solid concentration at the site recorded in the 2013-2014 monitoring period. The result of the investigation showed a significant non-compliance ( $650~g/m^3$ ) and resulted in an abatement notice (EAC-20459) issued on 1 October 2014 for non-compliance of special condition 4 of resource consent 4657-2. The abatement notice gave the Company till 9 January 2015 to become compliant. A sand trap was installed in the north-eastern corner to reduce suspended solids in the stormwater discharge. However, the survey on 21 May 2015 again showed significant non-compliance for suspended solids at the site (440 g/m³). After the 21 May 2015 non-compliant result a letter was requested from the Company by the Council asking to explain why the Company continued to be in breach of the abatement notice.

A letter was received from the Company on 13 July 2015 and it was decided to accept the Company's explanation and no further enforcement action was taken. The Company has stated that additional work will be completed at the site that will rectify the problem.

#### 3. Discussion

#### 3.1 Discussion of site performance

The Company's site achieved an improvement desirable (environmental) level of performance over the 2014-2015 monitoring period.

This rating was considered appropriate considering the continued non-compliance of the Company's resource consent and breach of abatement notice due to elevated suspended solid concentrations at one site.

In general, the stormwater catchment area was kept clear of contaminants, and wastewater was adequately bunded and managed. Fragments of zinc found on the laydown areas of the site could be removed from stormwater areas on a more regular basis by staff.

#### 3.2 Environmental effects of exercise of consents

Physicochemical water quality monitoring over previous monitoring periods indicated that elevated zinc levels were continuing to occur from the discharges of stormwater and groundwater leachate from the galvanizing site, as a result of historical disposal of spent acid to a bore on the property. However, the results have also shown that in general zinc concentrations have continued to decline over time. Sampling undertaken in this period showed that the latest concentrations of zinc were below the resource consent condition.

There was non-compliance of their resource consent due to elevated suspended solid concentrations at site STW001140.

#### 3.3 Evaluation of performance

A tabular summary of the Company's compliance record for the year under review is set out in Table 6 and Table 7.

**Table 6** Summary of performance for Consent 4657-2

Purpose: To discharge stormwater from the galvanising plant premises into an unnamed tributary of the Kahouri Stream.					
Condition requirement Means of monitoring during period under review Compliance achieved					
1.	Adopt best practicable option	Inspections	Yes		
2.	Limit on stormwater catchment area	Inspections	Yes		
3.	Requirements for storage and containment facilities for hazardous substances	Inspections	Yes		
4.	Defines discharge contaminant limits	Water quality monitoring	No		

	Purpose: To discharge stormwater from the galvanising plant premises into an unnamed tributary of the Kahouri Stream.					
	Condition requirement	Compliance achieved?				
5.	Defines no adverse effects on receiving waters after reasonable mixing	Water quality monitoring and inspections	Yes			
6.	Requirement to maintain a spill or emergency contingency plan	Yes				
7.	Requirement to maintain a stormwater management plan	Review by Council	Yes			
8.	Requirement to notify Council of any significant changes that may alter nature of the discharge	N/A				
9.	9. Optional review of consent Not exercised N/A					
	erall assessment of consent compliance erall assessment of administrative performance or administrative performance.	Improvement desirable High				

N/A = not applicable

 Table 7
 Summary of performance for Consent 4064-3

Purpose: To discharge emissions into the air from the operation of a hot dip galvanising plant and associated processes				
Со	ndition requirement	Compliance achieved		
1.	Adopt best practicable option	Inspections	Yes	
2.	Discharge shall not result in offensive or objectionable odours beyond the site boundary	Inspections	Yes	
3.	Limit on zinc deposition rate near the property boundary	Deposition gauging	N/A	
4.	Requires galvanising process to be dry flux as far as practicable	Inspections; Records from company	Yes	
5.	Wet fluxing or flux dusting prohibited from occurring on site	Inspections	Yes	
6.	Requirement to notify Council of any significant changes that may alter nature of the discharge	Notify Council (no notification)	N/A	
7.	Optional review of consent	N/A		
	erall assessment of consent compliance erall assessment of administrative perfo	High		

N/A = not applicable

In the 2014-2015 monitoring period, the Company could improve upon their environmental performance in respect to their resource consents (Table 6 and Table 7).

During the monitoring period under review two inspections were conducted and an investigation completed, which indicated that the site had issues with elevated suspended solid concentrations in the stormwater discharge but wastewater was well managed, and operations were undertaken in a manner that minimised environmental effects.

It is noted that the factory is located in a rural area and is isolated from residences or other commercial premises. Accordingly, there is no evidence of aerial emissions from galvanising activities causing adverse effects off-site.

Leachate discharged from the site, as a result of past activities, to the unnamed tributary of the Kahouri Stream continues to show significant concentrations of zinc. However, trends over time suggest that zinc levels are continuing to decrease as pH of the leachate improves.

#### 3.4 Recommendations from the 2013-2014 Report

In the 2013-2014 Annual Report, it was recommended;

- 1. THAT monitoring is continued for the 2014-2015 period, similar in format to the 2013-2014 programme.
- 2. THAT monitoring of air emissions from the galvanising plant of Taranaki Galvanizers in the 2013-2014 year continue at the same level as in 2012-2013, with biennial air deposition gauge monitoring to be conducted during the 2013-2014 monitoring year.

These recommendations were implemented in the 2014-2015 monitoring programme.

#### 3.5 Alterations to monitoring programme for 2015-2016

In designing and implementing the monitoring programmes for air/water discharges in the region, the Council has taken into account the extent of information made available by previous authorities, its relevance under the RMA, the obligations of the RMA in terms of monitoring emissions/discharges and effects, and subsequently reporting to the regional community, the scope of assessments required at the time of renewal of permits, and the need to maintain a sound understanding of industrial processes within Taranaki emitting to the atmosphere/discharging to the environment.

In the case of the Company, it is proposed that the programme for 2015-2016 year continue at the same level as the 2014-2015 year.

#### 3.6 Exercise of optional review of consent

There are no consents held by the Company that allow for an optional review of consent in this period under review.

#### 4. Recommendations

As a result of this annual report for the Company's consents, the following recommendations are made:

- 1. THAT monitoring is continued for the 2015-2016 period, similar in format to the 2014-2015 programme.
- 2. THAT monitoring of air emissions from the galvanising plant in the 2015-2016 year continue at the same level as in 2014-2015.

#### Glossary of common terms and abbreviations

The following abbreviations and terms may have been used within this report:

Condy Conductivity, an indication of the level of dissolved salts in a sample,

usually measured at 20°C and expressed in mS/m.

Fresh Elevated flow in a stream, such as after heavy rainfall.

 $g/m^3$  Grams per cubic metre, and equivalent to milligrams per litre (mg/L). In

water, this is also equivalent to parts per million (ppm), but the same

does not apply to gaseous mixtures.

Incident An event that is alleged or is found to have occurred that may have

actual or potential environmental consequences or may involve noncompliance with a consent or rule in a regional plan. Registration of an incident by the Council does not automatically mean such an outcome

had actually occurred.

Intervention Action/s taken by Council to instruct or direct actions be taken to avoid

or reduce the likelihood of an incident occurring.

Investigation Aaction taken by Council to establish what were the

circumstances/events surrounding an incident including any

allegations of an incident.

IR Incident Register – contains a list of events recorded by the Council on

the basis that they may have the potential or actual environmental consequences that may represent a breach of a consent or provision in a

Regional Plan.

Mixing zone The zone below a discharge point where the discharge is not fully mixed

with the receiving environment. For a stream, conventionally taken as a length equivalent to 7 times the width of the stream at the discharge

point.

O&G

NH<sub>4</sub> Ammonium, normally expressed in terms of the mass of nitrogen (N).
NTU Nephelometric Turbidity Unit, a measure of the turbidity of water.

Oil and grease, defined as anything that will dissolve into a particular organic solvent (e.g. hexane). May include both animal material (fats) and

mineral matter (hydrocarbons).

pH A numerical system for measuring acidity in solutions, with 7 as neutral.

Numbers lower than 7 are increasingly acidic and higher than 7 are increasingly alkaline. The scale is logarithmic i.e. a change of 1 represents a ten-fold change in strength. For example, a pH of 4 is ten times more

acidic than a pH of 5.

Physicochemical Measurement of both physical properties (e.g. temperature, clarity,

density) and chemical determinants (e.g. metals and nutrients) to

characterise the state of an environment.

Resource consents Refer Section 87 of the RMA. Resource consents include land use consents

(refer Sections 9 and 13 of the RMA), coastal permits (Sections 12, 14 and

15), water permits (Section 14) and discharge permits (Section 15).

RMA Resource Management Act 1991 and including all subsequent

amendments.

SS Suspended solids.

Temp Temperature, measured in °C (degrees Celsius).

Turb Turbidity, expressed in NTU.

UI Unauthorised Incident.

Zn\* Zinc.

\*an abbreviation for a metal or other analyte may be followed by the letters 'As', to denote the amount of metal recoverable in acidic conditions. This is taken as indicating the total amount of metal that might be solubilised under extreme environmental conditions. The abbreviation may alternatively be followed by the letter 'D', denoting the amount of the metal present in dissolved form rather than in particulate or solid form.

For further information on analytical methods, contact the Council's laboratory.

#### Bibliography and references

- ANZECC (2000) Australian and New Zealand Guidelines for Fresh and Marine Water Quality 2000. Australian and New Zealand Environment and Conservation Council, October 2000.
- Department of Health (1992). Public health guidelines for the safe use of sewage effluent and sludge on land.
- Taranaki Regional Council (2002): Kahouri Stream Monitoring Programme Annual Report 2001-2002. Technical Report 02-27.
- Taranaki Regional Council (2004): Kahouri Stream Monitoring Programme Annual Report 2003-2004. Technical Report 04-66.
- Taranaki Regional Council (2005): Kahouri Stream Monitoring Programme Annual Report 2004-2005. Technical Report 05-73.
- Taranaki Regional Council (2006a): Kahouri Stream Monitoring Programme Annual Report 2005-2006. Technical Report 06-69.
- Taranaki Regional Council (2009a): Kahouri Stream Monitoring Programme Annual Report 2006-2007. Technical Report 07-118.
- Taranaki Regional Council (2009b): Kahouri Stream Monitoring Programme Annual Report 2007-2008. Technical Report 08-93.
- Taranaki Regional Council (2010): Kahouri Stream Monitoring Programme Annual Report 2008-2009. Technical Report 09-99.
- Taranaki Regional Council (2011): Kahouri Stream Monitoring Programme Annual Report 2009-2010. Technical report 09-10.
- Taranaki Regional Council (2012): Taranaki Galvanizers Monitoring Programme Annual Report2010-2012. Technical report 2012-14.
- Taranaki Regional Council (2013): Taranaki Galvanizers Monitoring Programme Annual Report 2012-2013. Technical report 2013-57.
- Taranaki Regional Council (2014): Taranaki Galvanizers Monitoring Programme Annual Report 2013-2014. Technical report 2014-31.

# Appendix I Resource consents held by Taranaki Galvanizers Limited

## Discharge Permit Pursuant to the Resource Management Act 1991 a resource consent is hereby granted by the Taranaki Regional Council

Name of Taranaki Galvanizers Limited

Consent Holder: R D 23

STRATFORD 4393

**Consent Granted** 

Date:

17 June 2010

#### **Conditions of Consent**

Consent Granted: To discharge stormwater from the galvanising plant

premises into an unnamed tributary of the Kahouri Stream

in the Patea catchment at or about (NZTM)

1709996E-5647129N

Expiry Date: 1 June 2028

Review Date(s): June 2016, June 2022 and/or within 3 months of receiving a

notification under special condition

Site Location: Corner Monmouth Road and State Highway 3, Stratford

Legal Description: Lot 2 DP 19286 Blk I Ngaere SD

Catchment: Patea

Tributary: Kahouri

#### **General condition**

a. The consent holder shall pay to the Taranaki Regional Council [the Council] all the administration, monitoring and supervision costs of this consent, fixed in accordance to section 36 of the Resource Management Act.

#### **Special conditions**

- 1. The consent holder shall at all times adopt the best practicable option, as defined in section 2 of the Resource Management Act 1991, to prevent or minimise any adverse effects on the environment from the exercise of this consent.
- 2. The stormwater discharged shall be from a catchment area not exceeding 0.735 hectares.
- 3. Any significant volumes of hazardous substances [e.g. hydrochloric acid, zinc ammonium chloride, sodium hydroxide] on site shall be:
  - a) contained in a double skinned tank, or
  - b) stored in a dedicated bunded area with drainage to sumps, or to other appropriate recovery systems, and not directly to the site stormwater system.
- 4. Constituents of the discharge shall meet the standards shown in the following table.

Constituent	<u>Standard</u>
рН	Within the range 6.0 to 9.0
suspended solids	Concentration not greater than 100 gm <sup>-3</sup>
total recoverable hydrocarbons	Concentration not greater than 15 gm <sup>-3</sup>
zinc	Concentration not greater than 5 gm <sup>-3</sup>

This condition shall apply before entry of the treated stormwater into the receiving waters at a designated sampling point approved by the Chief Executive, Taranaki Regional Council.

- 5. After allowing for reasonable mixing, within a mixing zone extending 5 metres downstream of the discharge point, the discharge shall not, either by itself or in combination with other discharges, give rise to any or all of the following effects in the receiving water:
  - the production of any conspicuous oil or grease films, scums or foams, or floatable or suspended materials;
  - b) any conspicuous change in the colour or visual clarity;
  - c) any emission of objectionable odour;
  - d) the rendering of fresh water unsuitable for consumption by farm animals;
  - e) any significant adverse effects on aquatic life.

- 6. The consent holder shall maintain a contingency plan. The contingency plan shall be adhered to in the event of a spill or emergency and shall, to the satisfaction of the Chief Executive, Taranaki Regional Council, detail measures and procedures to be undertaken to prevent spillage or accidental discharge of contaminants not authorised by this consent and measures to avoid, remedy or mitigate the environmental effects of such a spillage or discharge.
- 7. The consent holder shall maintain a stormwater management plan. This plan shall be adhered to at all times and shall, to the satisfaction of the Chief Executive, Taranaki Regional Council document how the site is to be managed in order to minimise the contaminants that become entrained in the stormwater. The plan shall include but not necessarily be limited to:
  - a) the loading and unloading of materials;
  - b) maintenance of conveyance systems;
  - c) general housekeeping; and
  - d) management of the interceptor system.

A Stormwater Management Plan template is available in the Environment section of the Taranaki Regional Council's web site <a href="www.trc.govt.nz">www.trc.govt.nz</a>.

- 8. The consent holder shall notify the Chief Executive, Taranaki Regional Council, prior to making any changes to the processes or operations undertaken at the site, or the chemicals used or stored on site, that could alter the nature of the discharge. Any such change shall then only occur following receipt of any necessary approval under the Resource Management Act. Notification shall include the consent number, a brief description of the activity consented and an assessment of the environmental effects of any changes, and be emailed to <a href="worknotification@trc.govt.nz">worknotification@trc.govt.nz</a>.
- 9. In accordance with section 128 and section 129 of the Resource Management Act 1991, the Taranaki Regional Council may serve notice of its intention to review, amend, delete or add to the conditions of this resource consent by giving notice of review:
  - a) during the month of June 2016 and/or June 2022; and/or
  - b) within 3 months of receiving a notification under special condition 8 above;

for the purpose of ensuring that the conditions are adequate to deal with any adverse effects on the environment arising from the exercise of this resource consent, which were either not foreseen at the time the application was considered or which it was not appropriate to deal with at the time.

Signed at Stratford on 17 June 2010

For and on behalf of	
Taranaki Regional Council	
0	
Chief Executive	

## Discharge Permit Pursuant to the Resource Management Act 1991 a resource consent is hereby granted by the Taranaki Regional Council

Name of Taranaki Galvanizers Limited

Consent Holder: R D 23

STRATFORD 4393

**Consent Granted** 

Date:

17 June 2010

#### **Conditions of Consent**

Consent Granted: To discharge emissions into the air from the operation of a

hot dip galvanising plant and associated processes at or

about (NZTM) 1709953E-5647196N

Expiry Date: 1 June 2028

Review Date(s): June 2016, June 2022

Site Location: Corner Monmouth Road and State Highway 3, Stratford

Legal Description: Lot 2 DP 19286 Blk I Ngaere SD

#### **General condition**

a. The consent holder shall pay to the Taranaki Regional Council [the Council] all the administration, monitoring and supervision costs of this consent, fixed in accordance to section 36 of the Resource Management Act.

#### **Special conditions**

- 1. The consent holder shall at all times adopt the best practicable option, as defined in section 2 of the Resource Management Act 1991, to prevent or minimise any adverse effects on the environment from the exercise of this consent.
- 2. The discharges authorised by this consent shall not give rise to an odour at or beyond the boundary of the site that is offensive or objectionable.
- 3. The zinc deposition rate near the property boundary, at sampling locations as agreed to by the Chief Executive, Taranaki Regional Council, shall be less than 8.2 milligrams of zinc per square metre per day  $[mg/m^2/day]$ . The agreed locations are to be indicative of the zinc deposition rate immediately beyond the boundary.
- 4. The consent holder shall ensure that all items to be dry flux galvanised shall be clean and dry as far as practicable before hot dipping.
- 5. No wet fluxing or flux dusting will be undertaken on site.
- 6. The consent holder shall notify the Chief Executive, Taranaki Regional Council, prior to making any changes to the processes or operations undertaken at the site, that could alter the nature of the discharge. Any such change shall then only occur following receipt of any necessary approval under the Resource Management Act. Notification shall include the consent number, a brief description of the activity consented and an assessment of the environmental effects of any changes, and be emailed to <a href="worknotification@trc.govt.nz">worknotification@trc.govt.nz</a>. Notification by fax or post is acceptable if the consent holder does not have access to email.
- 7. In accordance with section 128 and section 129 of the Resource Management Act 1991, the Taranaki Regional Council may serve notice of its intention to review, amend, delete or add to the conditions of this resource consent by giving notice of review during the month of June 2016 and/or June 2022, for the purpose of ensuring that the conditions are adequate to deal with any adverse effects on the environment arising from the exercise of this resource consent, which were either not foreseen at the time the application was considered or which it was not appropriate to deal with at the time.

For and on behalf of

Signed at Stratford on 17 June 2010

Гаranaki Regional	Council	
O		
Chief Executive		