ANZCO Foods Eltham Ltd Monitoring Programme Annual Report 2019-2020

Technical Report 2020-87

Taranaki Regional Council Private Bag 713 Stratford

ISSN: 1178-1467 (Online) Document: 2497215 (Word) Document: 2668722 (Pdf) March 2021

Executive summary

ANZCO Foods Eltham Ltd (the Company) operates a meat processing plant located at Eltham, in the Waingongoro catchment. Until May 2014, the site was known as Riverlands Eltham. The plant has an associated wastewater treatment system from which treated effluent is disposed of either to land or to surface water. This report covers the Company's processing season from October 2019 to September 2020 and describes the monitoring programme implemented by the Taranaki Regional Council (the Council) to assess the Company's environmental performance during the period under review. The report also details the results of the monitoring undertaken and assesses the environmental effects of the Company's activities.

During the monitoring period, the Company demonstrated an overall good level of environmental performance.

The Company held eight resource consents during the review period, which included a total of 91 conditions setting out the requirements that the Company must satisfy. The Company held one consent to allow it to take and use water, two consents to discharge effluent and stormwater into the Waingongoro River, two consents to discharge effluent and solids to land, two consents for structures in watercourses, and one consent to discharge emissions into the air at the plant site.

Monitoring is carried out by both the Company and the Council. The Company monitors water abstraction rate, effluent flow rate and composition, receiving water quality, odour at the plant boundaries, effluent loadings and soil and herbage for irrigation areas. The Council undertakes inspections of the plant site and irrigation areas. Monitoring includes effluent quality checks and inter-laboratory comparisons, water quality, air quality and biological monitoring.

The Council's monitoring programmes for the period under review included four inspections, 50 groundwater and 22 surface water samples collected for physicochemical analysis and two biomonitoring surveys of receiving waters.

The abstraction of water from the Waingongoro River was not found to have any adverse effect on the river and the physicochemical monitoring of the river showed compliance with consent conditions.

The biomonitoring surveys did not find any detrimental impact on the river caused by discharges from the meat processing plant to water.

The report required to assess the impacts, if any, on dissolved reactive phosphorus (DRP) concentrations in the Waingongoro River was reviewed and was found to only partially meet the requirements of the consent condition. The additional information required was submitted on 19 February 2021.

The groundwater monitoring programme indicates that irrigation of effluent by the Company has had an observable effect on localised groundwater quality over time.

During the 2019-2020 monitoring period 73% (307,192 m³) of the total plant effluent (421,696 m³) was sprayed onto grazed pasture. The irrigation period lasted 32 weeks from 1 October 2019 to 22 June 2020. The limit on nitrogen loading was not exceeded in any paddock during the irrigation season.

With regard to emissions to air over the 2019-2020 period, no incidents were recorded.

During the period under review, the Company demonstrated a good level of environmental performance while an improvement is required in their administrative performance.

Some improvement is required in regard to nitrate concentrations in groundwater in compliance with the requirements of discharge to land consent 5569-1.

For reference, in the 2019-2020 year, consent holders were found to achieve a high level of environmental performance and compliance for 81% of the consents monitored through the Taranaki tailored monitoring

programmes, while for another 17% of the consents, a good level of environmental performance and compliance was achieved.

In terms of overall environmental and compliance performance by the Company over the last few years, this report shows that the Company's performance has remained at a good level, with improvement required in their administrative performance.

This report includes recommendations to be implemented during the 2020–2021 monitoring period.

Table of contents

				Page
1		Introduct	ion	1
	1.1	Complia	ance monitoring programme reports and the Resource Management Act 1991	1
		1.1.1	Introduction	1
		1.1.2	Structure of this report	1
		1.1.3	The Resource Management Act 1991 and monitoring	1
		1.1.4	Evaluation of environmental and administrative performance	2
	1.2	Process	description	3
	1.3	Resourc	ce consents	6
	1.4	Monito	ring programme	6
		1.4.1	Introduction	6
		1.4.2	Monitoring by the Company	6
		1.4.3	Monitoring by Taranaki Regional Council	7
2		Results		11
	2.1	Inspect	ions	11
		2.1.1	Provision of consent holder data	11
		2.1.2	Results of receiving environment monitoring	13
		2.1.3	Biological surveys	30
		2.1.4	Air	33
	2.2	Investig	gations, interventions and incidents	34
3		Discussio	n	36
	3.1	Discuss	ion of site performance	36
	3.2	Environ	mental effects of exercise of consents	37
	3.3	Evaluati	ion of performance	37
	3.4	Recomr	mendations from the 2018-2019 Annual Report	46
	3.5	Alterati	ons to monitoring programmes for 2020-2021	46
4		Recomme	endations	48
Gloss	ary of o	common te	erms and abbreviations	49
Biblic	graphy	/ and refere	ences	51

Appendix I Resource consents held by ANZCO Foods Eltham Ltd

i

List of tables

Table 1	Summary of resource consents held by the Company	6
Table 2	Surface water monitoring site details	8
Table 3	Groundwater monitoring site details	8
Table 4	Biomonitoring site details	9
Table 5	Surface water quality results 2019	15
Table 6	Surface water quality results 2020	17
Table 7	A comparison between low flow and high flow river quality	20
Table 8	Inter-laboratory comparison results June 2020 and September 2020	20
Table 9	Surface water quality results WGG000657	23
Table 10	Surface water quality results WGG000660	23
Table 11	Surface water quality results WGG000663	23
Table 12	Groundwater sampling undertaken by the Council at GND1196	25
Table 13	Groundwater sampling undertaken by the Council at GND1197	25
Table 14	Groundwater sampling undertaken by the Council at GND1198	26
Table 15	Groundwater sampling undertaken by the Council at GND1344	26
Table 16	Groundwater sampling undertaken by the Council at GND1345	27
Table 17	Groundwater sampling undertaken by the Council at GND0849 (control site)	27
Table 18	Groundwater sampling undertaken by the Council at GND1187	27
Table 19	Groundwater sampling undertaken by the Council at GND1188	28
Table 20	Groundwater sampling undertaken by the Council at GND1189	28
Table 21	Groundwater sampling undertaken by the Council at GND1306	28
Table 22	Nitrogen loadings October 2019 to October 2020	30
Table 23	Herbage sampling results September 2020	32
Table 24	Results from soil samples taken between 75-150 mm below ground September 2020	32
Table 25	Incidents, investigations, and interventions summary table	35
Table 26	Summary of performance for consent 1968-4	38
Table 27	Summary of performance for consent 2039-4.1	38
Table 28	Summary of performance for consent 4644-3	39
Table 29	Summary of performance for consent 5437-3.1	40
Table 30	Summary of performance for consent 5569-1	41
Table 31	Summary of performance for consent 5736-2	42
Table 32	Summary of performance for consent 5739-2	43
Table 33	Summary of performance for consent 6455-1	44

Table 34	Evaluation of environmental performance since 2014	44
	List of figures	
Figure 1	The Company's meat processing plant location	5
Figure 2	Groundwater and surface water monitoring locations	10
Figure 3	River abstraction and municipal water supply volumes	12
Figure 4	Effluent discharged to land and to the river October 2019 to September 2020	13
Figure 5	Dissolved reactive phosphorus concentrations	19
Figure 6	Dissolved oxygen concentrations downstream of discharge 2019-2020	21

Stable or slightly decreasing nitrate and nitrite as N concentrations in groundwater

21

24

29

29

33

Ammonium and pH concentrations downstream of discharge 2019-2020

Nitrate and nitrite as N concentrations in surface water 1999-2020

Increasing nitrate and nitrite as N concentrations in groundwater

Soil nitrogen and sodium loadings since 2001

Figure 7

Figure 8

Figure 9

Figure 10

Figure 11

1 Introduction

1.1 Compliance monitoring programme reports and the Resource Management Act 1991

1.1.1 Introduction

This report is for the period October 2019 to September 2020 by the Taranaki Regional Council (the Council) on the monitoring programme associated with resource consents held by ANZCO Foods Eltham Ltd (the Company). The Company operates a meat processing plant situated on London Street, Eltham within the Waingongoro catchment. The period being reviewed in this report coincides with the killing season and the Company's financial year.

The Company held eight resource consents relating to the Company's surface water take and discharges to water, land, and air during the reporting period. The consents include a number of special conditions which set out specific requirements the Company must satisfy.

This report covers the results and findings of the monitoring programme implemented by the Council in respect of the consents held by the Company.

One of the intents of the *Resource Management Act 1991* (RMA) is that environmental management should be integrated across all media, so that a consent holder's use of water, air, and land should be considered from a single comprehensive environmental perspective. Accordingly, the Council generally implements integrated environmental monitoring programmes and reports the results of the programmes jointly. This report is the 28th combined annual report and the 31st water-related report by the Council and its predecessors for the Company.

1.1.2 Structure of this report

Section 1 of this report is a background section. It sets out general information about:

- consent compliance monitoring under the RMA and the Council's obligations;
- the Council's approach to monitoring sites though annual programmes;
- the resource consents held by the Company;
- the nature of the monitoring programme in place for the period under review; and
- a description of the activities and operations conducted by the Company at the Eltham site.

Section 2 presents the results of monitoring during the period under review, including scientific and technical data.

Section 3 discusses the results, their interpretations, and their significance for the environment.

Section 4 presents recommendations to be implemented in the 2020-2021 monitoring year.

A glossary of common abbreviations and scientific terms, and a bibliography, are presented at the end of the report.

1.1.3 The Resource Management Act 1991 and monitoring

The RMA primarily addresses environmental 'effects' which are defined as positive or adverse, temporary or permanent, past, present or future, or cumulative. Effects may arise in relation to:

a. the neighbourhood or the wider community around an activity, and may include cultural and socialeconomic effects;

- b. physical effects on the locality, including landscape, amenity and visual effects;
- c. ecosystems, including effects on plants, animals, or habitats, whether aquatic or terrestrial;
- d. natural and physical resources having special significance (for example recreational, cultural, or aesthetic); and
- e. risks to the neighbourhood or environment.

In drafting and reviewing conditions on discharge permits, and in implementing monitoring programmes, the Council is recognising the comprehensive meaning of 'effects' inasmuch as is appropriate for each activity. Monitoring programmes are not only based on existing permit conditions, but also on the obligations of the RMA to assess the effects of the exercise of consents. In accordance with Section 35 of the RMA, the Council undertakes compliance monitoring for consents and rules in regional plans, and maintains an overview of the performance of resource users and consent holders. Compliance monitoring, including both activity and impact monitoring, enables the Council to continually re-evaluate its approach and that of consent holders to resource utilisation, to move closer to achieving sustainable development of the region's resources.

1.1.4 Evaluation of environmental and administrative performance

Besides discussing the various details of the performance and extent of compliance by the Company, this report also assigns them a rating for their environmental and administrative performance during the period under review.

Environmental performance is concerned with <u>actual or likely effects</u> on the receiving environment from the activities during the monitoring year. Administrative performance is concerned with the Company's approach to demonstrating consent compliance in site operations and <u>management</u> including the timely provision of information to Council (such as contingency plans and water take data) in accordance with consent conditions.

Events that were beyond the control of the consent holder <u>and</u> unforeseeable (that is a defence under the provisions of the RMA can be established) may be excluded with regard to the performance rating applied. For example loss of data due to a flood destroying deployed field equipment.

The categories used by the Council for this monitoring period, and their interpretation, are as follows:

Environmental Performance

- **High:** No or inconsequential (short-term duration, less than minor in severity) breaches of consent or regional plan parameters resulting from the activity; no adverse effects of significance noted or likely in the receiving environment. The Council did not record any verified unauthorised incidents involving environmental impacts and was not obliged to issue any abatement notices or infringement notices in relation to such impacts.
- **Good:** Likely or actual adverse effects of activities on the receiving environment were negligible or minor at most. There were some such issues noted during monitoring, from self reports, or during investigations of incidents reported to the Council by a third party but these items were not critical, and follow-up inspections showed they have been dealt with. These minor issues were resolved positively, co-operatively, and quickly. The Council was not obliged to issue any abatement notices or infringement notices in relation to the minor non-compliant effects; however abatement notices may have been issued to mitigate an identified potential for an environmental effect to occur.

For example:

- High suspended solid values recorded in discharge samples, however the discharge was to land or to receiving waters that were in high flow at the time;
- Strong odour beyond boundary but no residential properties or other recipient nearby.
- **Improvement required**: Likely or actual adverse effects of activities on the receiving environment were more than minor, but not substantial. There were some issues noted during monitoring, from self reports, or during investigations of incidents reported to the Council by a third party. Cumulative adverse effects of a persistent minor non-compliant activity could elevate a minor issue to this level. Abatement notices and infringement notices may have been issued in respect of effects.
- **Poor:** Likely or actual adverse effects of activities on the receiving environment were significant. There were some items noted during monitoring, from self reports, or during investigations of incidents reported to the Council by a third party. Cumulative adverse effects of a persistent moderate non-compliant activity could elevate an 'improvement required' issue to this level. Typically there were grounds for either a prosecution or an infringement notice in respect of effects.

Administrative performance

- **High:** The administrative requirements of the resource consents were met, or any failure to do this had trivial consequences and were addressed promptly and co-operatively.
- **Good:** Perhaps some administrative requirements of the resource consents were not met at a particular time, however this was addressed without repeated interventions from the Council staff. Alternatively adequate reason was provided for matters such as the no or late provision of information, interpretation of 'best practical option' for avoiding potential effects, etc.
- **Improvement required:** Repeated interventions to meet the administrative requirements of the resource consents were made by Council staff. These matters took some time to resolve, or remained unresolved at the end of the period under review. The Council may have issued an abatement notice to attain compliance.
- **Poor:** Material failings to meet the administrative requirements of the resource consents. Significant intervention by the Council was required. Typically there were grounds for an infringement notice.

For reference, in the 2019-2020 year, consent holders were found to achieve a high level of environmental performance and compliance for 81% of the consents monitored through the Taranaki tailored monitoring programmes, while for another 17% of the consents, a good level of environmental performance and compliance was achieved.¹

1.2 Process description

The meat processing plant is situated in the Waingongoro catchment, on the outskirts of Eltham in South Taranaki (Figure 1). There has been a meat processing plant on the site since about 1894.

The meat processing plant has the capacity to process about 200,000 beef units and 120,000 calves per year. The beef season runs from early October to mid-July, peaking between January and May depending on livestock availability. Generally, peak kill occurs earlier and is higher in dry seasons owing to the reduced availability of stock feed. Calves are slaughtered between July and September. The majority of the processed

¹ The Council has used these compliance grading criteria for 15 years. They align closely with the 4 compliance grades in the MfE Best Practice Guidelines for Compliance, Monitoring and Enforcement, 2018

output is exported. There are no fellmongery or rendering facilities. Blood and renderable material are taken off-site for processing.

Water for plant operation is abstracted from the Waingongoro River and also taken from the Eltham town supply. The river abstraction point is situated at the upstream boundary of the site, immediately above the confluence with a small tributary that runs past the stockyards. The water taken from the river augments the supply of potable water from the municipal system.

Wastewater is derived from four sources: killing, gutting (paunch material), processing, and the stockyards. On-site wastewater treatment comprises of solids separation, followed by biological degradation.

Paunch contents are segregated by 'dry dumping' into hoppers, dewatered, and trucked off-site for use in vermiculture. Liquid effluent from paunch opening areas and the stockyards is passed through a 0.5 mm rotary screen. The screened solids are disposed of with the paunch material. All red meat streams are discharged to a sump through a coarse bar screen and pumped through a rotary screen. The separated solids are de-watered in a press and removed daily to an off-site rendering plant. The remaining liquid is then combined with the screened paunch/stockyard effluent and is discharged to the lagoon system. All blood is transported off-site to Taranaki-By-Products for processing.

The on-site treatment system consists eight lagoons in series with a total volume of about 40,000 m³. The first five (ponds 1, 2, 3, 3A and 4), about 20,000 m³ in volume, are anaerobic. The sixth (pond 5) is an aerated facultative lagoon, about 3 metres in depth, with aeration capacity of 44 kW. The seventh (pond 6), about 4.8 m in depth, is for settling and allows some denitrification. The final lagoon (pond 7) is shallow, with a maximum depth of 1.5 m and an area of 0.76 ha.

Effluent from the final lagoon is discharged either to land by irrigation or to the Waingongoro River during times of high flow. The disposal system is managed so as to maximise discharge to land, thereby minimising any potential adverse effects on the river.

The irrigation area is a dairy farm immediately across the river from the plant that is accessed from Lower Stuart Road. The area irrigated increased progressively, from 60 ha when the reticulation system was commissioned in January 2001, to 265 ha in 2012-2013. An additional area (Paulwell Farm) is also currently being equipped and should be ready to receive irrigation during the 2020-2021 monitoring year.

When effluent is discharged to the river, it is through a variable-rate pump via a pipe that projects over the river by about one third of its width. Flow is measured at a v-notch weir above the pipe inlet and is recorded electronically.

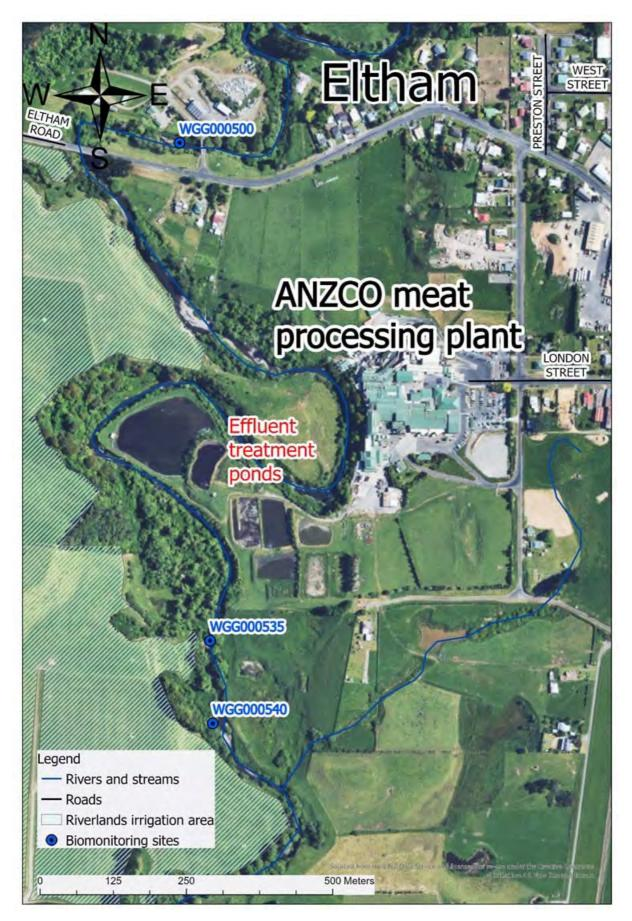


Figure 1 The Company's meat processing plant location

1.3 Resource consents

The Company holds eight resource consents, the details of which are summarised in Table 1 below. Summaries of the conditions attached to each permit are set out in Section 3 of this report.

A summary of the various consent types issued by the Council is included in Appendix I, as are copies of all permits held by the Company during the period under review.

Consent number	Purpose of consent	Granted	Next review	Expires
1968-4	To discharge stormwater into the Waingongoro River	09/07/2012	June 2023	01/06/2029
2039-4.1	To discharge treated wastewater into the Waingongoro River	13/10/2017	June 2023	01/06/2029
4644-3	To discharge emissions to air	05/05/2016	June 2023	01/06/2035
5437-3.1	To take and use water from the Waingongoro River	13/10/2017	June 2023	01/06/2029
5569-1	To discharge up to 3,500 m ³ of treated wastewater by irrigation onto and into land (Stuart Road)	23/12/1999	June 2018	01/06/2026
5736-2	To discharge up to 3,500 m ³ of treated wastewater by irrigation onto and into land (Eltham Road)	09/07/2012	June 2023	01/06/2026
5739-2	To erect, place and maintain a pipeline under the bed of the Waingongoro River	02/05/2017	June 2023	01/06/2035
6455-1	To erect, place and maintain a culvert in and to realign, an unnamed tributary of the Waingongoro River	20/09/2004	-	01/06/2023

 Table 1
 Summary of resource consents held by the Company

1.4 Monitoring programme

1.4.1 Introduction

Section 35 of the RMA sets obligations upon the Council to gather information, monitor, and conduct research on the exercise of resource consents within the Taranaki region. The Council is also required to assess the effects arising from the exercising of these consents and report upon them.

The Council may therefore make and record measurements of physical and chemical parameters, take samples for analysis, carry out surveys and inspections, conduct investigations, and seek information from consent holders.

Monitoring in relation to the meat processing plant is undertaken by the Company and the Council and is outlined below.

1.4.2 Monitoring by the Company

Monitoring undertaken by the Company consists of four primary components outlined below.

1.4.2.1 Water abstraction

The volume of water abstracted from the Waingongoro River is monitored continuously and is provided directly to the Council electronically. A record is kept of the volume of water taken from the Eltham town supply.

1.4.2.2 Discharge to Waingongoro River

Wastewater discharge rate to the river is monitored continuously and is provided directly to the Council electronically. The chemical composition of the discharge and the receiving water upstream and downstream is monitored as prescribed by the Council. The frequency of chemical monitoring is at least weekly.

The chemical composition of wastewater is monitored at several points within the wastewater treatment system, as part of the management of that system. The Company makes a financial contribution to Council for riparian planting and management in the Waingongoro catchment, which aids in the ongoing protection and enhancement of the water course and its ecosystems.

1.4.2.3 Discharge to land

Wastewater discharge rate to land is monitored continuously and provided to the Council upon request. The chemical composition of the discharge and the soil, herbage and adjacent surface waters of the irrigation areas are monitored as prescribed by the Council, or as required in the Company's Effluent Management Plan. An assessment of the results is also provided in the Company's annual environmental monitoring report.

1.4.2.4 Odour surveys

Odour surveys are carried out at four points around the plant boundary at approximately weekly intervals. The frequency may be increased if significant odour is detected.

1.4.3 Monitoring by Taranaki Regional Council

The consent monitoring programme for the Company's site undertaken by the Council consists of six primary components as described below.

1.4.3.1 Programme liaison and management

There is generally a significant investment of time and resources by the Council

- ongoing liaison with resource consent holders over consent conditions and their interpretation and application;
- discussion over monitoring requirements;
- preparation for any consent reviews, renewals or new consent applications;
- advice on the Council's environmental management strategies and content of regional plans; and
- consultation on associated matters.

1.4.3.2 Review of the Company's monitoring data

The monitoring data gathered by the Company is provided to the Council and reviewed to determine compliance with resource consent conditions, and to assess trends in water usage, in wastewater discharge volume and composition and effects on the Waingongoro River, land irrigation areas, and in odour generation.

1.4.3.3 Site inspections

An officer of the Council visits the plant at quarterly intervals. The main points of interest are the water abstraction system, plant processes with potential or actual discharges to receiving watercourses, including contaminated stormwater and process wastewaters, and sources of emission to air. The land used for

irrigation is also inspected for any signs of ponding or adverse effects from the discharge and the neighbourhood is surveyed for environmental effects, particularly odour.

1.4.3.4 Water quality monitoring

1.4.3.4.1 Surface water

Routine monitoring by the Council is undertaken on at least two occasions annually at four sites in relation to river discharge consent conditions. Inter-laboratory comparison exercises are generally carried out concurrently. Additional monitoring may be carried out if any breach of consent conditions occurs, or if there is a significant difference between the inter-laboratory results provided by the Company and the Council's surface water monitoring results.

Stormwater discharge sampling is also undertaken from a stormwater drain located directly above the weir on the Waingongoro River, to ensure any stormwater discharged meets consent requirements.

Surface water sampling is undertaken quarterly at three stream sites in relation to the wastewater irrigation consent. The location of surface water monitoring sites are displayed on Figure 2. A description of each site is summarised in Table 2.

Site	Eastings	Northings	Description	Location
IND004001	1710611	5634427	Sampled from the pond sump prior to discharging to the river.	Discharge
STW002005	1710939	5634565	Culvert situated upstream of weir, 5-10 m before entering the receiving waters.	Stormwater
WGG000510	1710574	5634444	Approximately 50 m upstream of the discharge location.	Upstream
WGG000540	1710727	5634084	400 m downstream of discharge location.	Downstream
WGG000620	1710708	5632961	2.5 km downstream of discharge location.	Downstream
WGG000657	1709599	5634635	Lower Stuart Road culvert.	Northern
WGG000660	1709984	5634044	800 m upstream of Lower Stuart Road culvert.	Central
WGG000663	1709513	5633289	1.8 km downstream of WGG000657.	Southern

Table 2 Surface water monitoring site details

1.4.3.4.2 Groundwater

Groundwater in the vicinity of the wastewater irrigation area on Lower Stuart Road is monitored quarterly at 10 sites for any effects on the aquifer and nearby shallow surface water resources. Details of each site are summarised below in Table 3 and locations are displayed on Figure 2.

Site	Eastings	Northings	bore/well depth	type
GND1189	1709868	5634097	6.3	Old supply well
GND1196	1709272	5634442	8.5	Monitoring bore
GND0849	1709130	5636145	14.9	Control site
GND1187	1710269	5633127	6.7	Supply well
GND1188	1709623	5633310	27.0	Supply well

Table 3 Groundwater monitoring site details

Site	Eastings	Northings	bore/well depth	type
GND1197	1709520	5633783	9.1	Monitoring bore
GND1198	1710088	5634327	8.6	Monitoring bore
GND1306	1709547	5634072	7.2	Old supply well
GND1344	1710054	5633834	8.8	Monitoring bore
GND1345	1709444	5632453	8.8	Monitoring bore

1.4.3.5 Biomonitoring surveys

Surveys of streambed macroinvertebrates and algae collected from several sampling sites in the Waingongoro River are carried out on a biannual basis, during spring and during summer/autumn under low flow conditions. An additional survey may be carried out if a particularly low receiving water flow coincides with high kill rate at the plant.

Biological surveys determine whether or not the discharge of stormwater and treated wastewater from the site has had a detrimental effect upon the communities of the stream. Biomonitoring site details are summarised in Table 4 and locations are displayed on Figure 1.

Table 4 Biomonitoring site details

Site No	Site code	Grid reference	Location
1	WGG000500	E1710576 N5634824	Eltham road bridge (upstream of discharge)
2	WGG000535	E1710725 N5634193	Approximately 300 m downstream of the discharge
3	WGG000540	E1710727 N5634084	Approximately 200 m downstream of rail bridge; approximately 400 m downstream of discharge

1.4.3.6 Water level monitoring station

The Council maintains a water level monitoring station on the Waingongoro River at Eltham Road, about 900 m above the river discharge point. Data from the station includes river level, river flow and temperature. Data is telemetered to the Council offices at Stratford.

The information from flow is useful in the management of the Company's discharge to the river in terms of estimating available dilution.

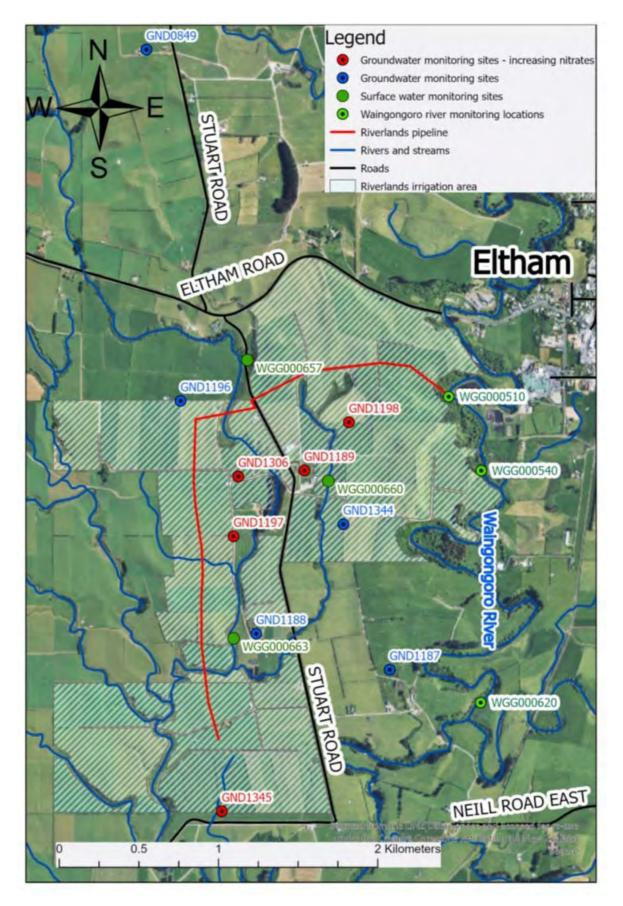


Figure 2 Groundwater and surface water monitoring locations

2 Results

2.1 Inspections

During the period under review, the Council carried out four inspections in relation to the Company's activities. Inspections were carried out on 24 October 2019, 21 May 2020, 26 July 2020 and 25 September 2020.

No significant odour was detected during any inspection or at any designated monitoring site beyond the plant boundary. There were no ponding issues noted at the irrigation sites.

All storm water drains, swales and collection sumps inspected were found to be running clear.

The blood, offal and paunch areas was surveyed during each inspection and found to be tidy.

The Council Officer undertook all four inspections in conjunction with a Company employee. No significant issues were identified during inspections and the facilities appeared tidy and well-managed.

2.1.1 Provision of consent holder data

The consent holder provides data on abstraction volumes, discharge rates and effluent quality on a regular basis as laid out in the various management plans, or at the request of the Council. Any changes to the irrigation and discharge systems, are also provided. During the monitoring period the following changes to the discharge systems or related issues were reported:

- Sampling access to the nominated stormwater collection point has now been updated to improve access for sampling.
- Eight new irrigators were purchased, six to replace the old irrigators operating under consent 5569-4.1 and two for installation at Paulwell Farms, which is currently being set up to receive irrigation under consent 5736-2.
- Site works are underway at Paulwell Farms. The irrigation pond system and pump shed have been erected and monitoring bores have been installed.

The data provided by the Company and the data collected by the Council is summarised below.

2.1.1.1 Abstraction data

Abstraction of water from the Waingongoro River is permitted under consent 5437-3.1. Data is recorded electronically at 15 minute intervals and is provided daily to the Council for assessment.

The Company also provide the volumes of water taken from the municipal supply. Monthly abstraction volumes from the river and the town supply are displayed in Figure 3.

During the October 2019 to September 2020 monitoring year 256,204 m³ of water use on-site was sourced from the Waingongoro River under consent 5437-4 and 173,942 m³ was sourced from the Eltham town water supply.

The Company also provided a water use report under the requirements of Consent 5437. The report summarises the results of data collected and provides the details of any water conservation measures undertaken during the previous year. The report is required for submission prior to 31 May each year and was submitted eight weeks late on 28 July 2020. The late submission was a consequence of administrative delays resulting from the COVID 19 pandemic plant shutdown.

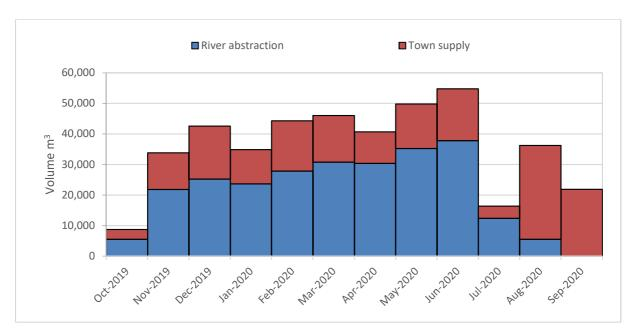


Figure 3 River abstraction and municipal water supply volumes

2.1.1.2 Discharge data

2.1.1.2.1 Discharge of treated wastewater to the river Consent 2039-4

Discharge to the river preferentially occurs during periods of high flow in the river, to provide adequate dilution of the discharge. During low flow periods discharge occurs to land via the irrigation system.

Routine monitoring by the Council was undertaken on 26 June 2020 and 25 September 2020 in relation to river discharge consent conditions. Inter-laboratory comparison were also carried out concurrently. During the monitoring period average river flows were lower than the mean flows recorded historically from 1974 to date (Figure 4).

A total of 114,504 m³ of treated wastewater was discharged to the Waingongoro River under consent 2039-4.1 from 2 October 2019 to 30 September 2020. The volume of wastewater discharged to the river equates to 27% of the total effluent (421,696 m³) discharged during the period. The maximum daily discharge of 1,948 m³ was recorded on 19 June 2020 and the maximum average rate over a 15 minute interval of 28 L/s was recorded on 16 August 2020.

2.1.1.2.2 Discharge of stormwater to the river Consent 1968-4

Stormwater is discharged directly to the river. Restrictions on the quality of the stormwater and any consequential impacts on the river are covered by consent conditions. During the monitoring period the stormwater discharged was sampled twice as part of the surface water monitoring programme to ensure it met the requirements of the consent.

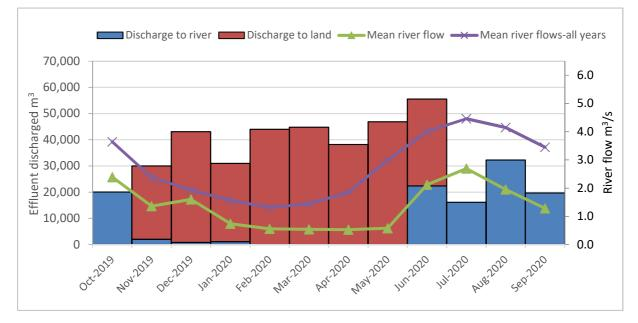
2.1.1.2.3 Discharge of treated wastewater to land data Consent 5736-2 and 5569-1

No discharge occurred under consent 5736-2. All discharge to land occurred under consent 5569-1. Discharge data was provided by the Company when requested.

Between December 2019 and May 2020 the Company predominantly discharged to land. During October 2019, and between July 2020 and September 2020, the Company solely discharged to the river. During the remaining months, discharge occurred to both the river and to land (Figure 4).

On two occasions during the irrigation season the Company were required to undertake the unscheduled discharge of treated wastewater to the river. The emergency discharge was undertaken due to mechanical issues with the irrigation pump coinciding with high treatment pond levels and the risk of potential rainfall.

In summary, a total of 307,192 m³ or 73% of total discharge was irrigated to land during the monitoring period and a total of 114,504 m³ or 27% of the total discharge of 421,696 m³ was discharged to the river.





2.1.2 Results of receiving environment monitoring

To monitor for any significant impacts downstream of the river discharge site, water quality parameters are monitored at various locations along the river. Groundwater and surface water monitoring is also undertaken at and around any site receiving discharge to land. Inspections are undertaken at the site, adjoining areas and any discharge locations where impacts could potentially occur.

2.1.2.1 Surface water monitoring undertaken by the Council

Surface water quality sampling in relation to the river discharge for the period was undertaken on 26 June 2020 and 25 September 2020 at five sites.

Two sites located upstream of the discharge (WGG000500 and WGG000510), one site at the discharge location (IND00400) and two sites located downstream (WGG000540 and WGG000620) of the discharge. Black disc measurements were also taken upstream and downstream of the discharge in compliance with the requirements of consent 2039-4.1.

Stormwater sampling was undertaken by the Council, during the two sampling rounds. Sampling was not undertaken during or immediately following any heavy rainfall periods when stormwater runoff would be at its highest.

The results of surface water sampling undertaken by the Council are included in Table 5 and Table 6 and are presented against results undertaken during the previous reporting period on 19 June 2019 and 30 August 2019.

Water quality is also undertaken weekly by the Company during periods of discharge to the river and is discussed in Section 2.1.2.2. As a quality assurance measure surface water quality monitoring by the Council

is undertaken in conjunction with the weekly surface water monitoring undertaken by the Company. A comparison of the data is discussed in Section 2.1.3.3 and data is displayed in Table 6.

Limits have been set on some water quality parameters in the river after adequate mixing has occurred. A summary of these limits are as follows:

- Filtered carbonaceous biological oxygen demand (CBOD) must not exceed 2 g/m³;
- Dissolved oxygen (DO) must remain above 6 g/m³; and
- Maximum total ammonium concentration for a given pH must remain below the concentrations indicated in Table 1 of the discharge consent 2039-4.1.

The monitoring programme was carried out as per the requirements of the consent conditions and associated discharge management plans. Results indicate that phosphorus, nitrogen and ammonium have all been significantly diluted by the time they reach the downstream monitoring location. Dissolved reactive phosphorus (DRP) concentrations are significantly higher downstream of the site in comparison to those upstream (Figure 5). All water quality limits were met during the period. Inspections undertaken by Council officers downstream of the discharge site indicated that there were no visible impacts on the river from the discharge.

A reduced suite of parameters were also analysed as part of the Council's scheduled State of Environment Monitoring (SEM) programme for the Waingongoro River during both low and high flow conditions.

The SEM low flow sample undertaken in January fortuitously coincided with the Company's emergency discharge to the river. This has allowed for a comparison of downstream water quality between low and high flow conditions to be made. The results of the Council's SEM monitoring programme and the Company's compliance monitoring programme for the Waingongoro River are presented in Table 7. The magnitude of DRP concentrations recorded downstream during the Company's emergency low flow discharge in January was significantly higher than was recorded during periods of discharge during high flows. This highlights the benefits of restricting discharge of effluent to land during low flow conditions.

2.1.2.2 Surface water monitoring undertaken by the Company

Monitoring of a reduced suite of analytes is undertaken by the Company weekly and analysed in their onsite laboratory. Downstream dissolved oxygen (DO) concentrations are displayed in Figure 6 and indicate that DO remained above the 6 g/m³ limit during periods of discharge. Downstream ammonium (NH₃) and pH are displayed in Figure 7. The highest ammonium concentrations can be seen downstream between late May and September 2020. Concentrations increase as river flows increase within the catchment and during periods of discharge to the river. The increases are likely a result of a combination of both the increased runoff from the surrounding catchment, which is predominantly rural in nature, due to winter rainfall and the commencement of discharge to the river by the Company.

Results from the inter-laboratory comparisons undertaken on 26 June 2020 and 25 September 2020 are displayed in Table 8. There are some minor differences (>5%) seen between results reported by the Company's on-site laboratory and the Council. These differences seen between soluble analytes may be a result of the heterogeneity of the fluids sampled, which are collected at the same time but side by side. The discrepancies in temperature readings indicate that either the Council's or Company's temperature probes may require calibration. The small discrepancies between pH (which is time sensitive parameter) may be a consequence of samples being analysed outside of recommended laboratory holding times. Samples collected by the Council are sent off-site for analysis and therefore can easily exceed the recommended maximum holding time eight hours. The differences between results are not environmentally significant.

Table 5Surface water quality results 2019

			Discharge	Stormwater	Upst	ream	Down	stream	Discharge	Stormwater	Upst	tream	Downstream	
Surface water monitoring 2018-2019	Site	Limit	IND004001	STW002005	WGG000500	WGG000510	WGG000540	WGG000620	IND004001	STW002005	WGG000500	WGG000510	WGG000540	WGG000640
	Sample		TRC193033	TRC192374	TRC192369	TRC192371	TRC192373	TRC192375	TRC193033	TRC193035	TRC193030	TRC193032	TRC193034	TRC193036
	Date	-			19 Jur	2019					30 Aug	g 2019		
Parameter	Time	-	9:30	10:15	10:25	9:40	10:00	11:15	9:20	9:50	10:15	9:25	9:40	10:50
Total alkalinity	g/m³ as CaCO₃	-	750	-	-	-	-	-	102	-	-	-	-	-
Electrical conductivity	μS/cm	-	2,090	248	130	130	154	150	1,100	263	129	131	139	52
PH	рН	-	7.8	7.1	7.5	7.5	7.5	7.6	7.3	7.1	7.7	7.7	7.7	7.7
Temperature	° C	-	8.3	13.9	7.2	7.2	7.6	7.4	13.2	12.1	10.2	10.0	10.1	10.6
Dissolved oxygen	g/m³	<6	5.38	-	12.04	12.05	11.83	11.76	8.14	-	11.35	11.32	11.2	11.16
Dissolved oxygen saturation	%	-	46.9	-	-	100.6	99.2	98.8	79.2	-	102.6	101.7	100.9	101.5
Dissolved calcium	g/m ³	-	25	-	-	-	-	-	18.6	-	-	-	-	-
Total calcium	g/m ³	-	24	-	-	-	-	-	19.2	-	-	-	-	-
Chloride	g/m³	-	92.0	-	12.5	12.4	12.2	12.3	58.0	-	12.3	12.5	12.7	14.4
Dissolved potassium	g/m ³	-	57	-	-	-	-	-	22	-	-	-	-	-
Total potassium	g/m³	-	56	-	-	-	-	-	22	-	-	-	-	-
Dissolved magnesium	g/m ³	-	7.8	-	-	-	-	-	4.7	-	-	-	-	-
Total magnesium	g/m³	-	6.7	-		-	-	-	4.3	-	-	-	-	-
Dissolved sodium	g/m ³	-	182	-		-	-	-	104	-	-	-	-	-
Nitrate and nitrite as N (NNN)	g/m³ N	-	34	-	1.8	1.81	2.1	2.2	75	-	1.77	1.77	2.1	2.1
Nitrite	g/m³ N	-	32	-	0.004	0.004	0.26	0.24	71	-	0.006	0.005	0.27	0.157
Nitrate	g/m³ N	-	-	-	1.80	1.80	1.84	1.92	-	-	1.77	1.76	1.83	1.92
Total kjeldahl nitrogen	g/m³ N	-	153	-	-	-	-	-	47	-	-	-	-	-
Total nitrogen	g/m ³	-	186	-	-	-	-	-	121	-	-	-	-	-
Free Ammonia as N	g/m³	-	1.6	0.00145	0.00007	0.00014	0.0068	0.0064	0.184	0.00117	0.00015	0.00027	0.0017	0.00104
Total Ammoniacal-N	g/m³	-	156	0.48	0.014	0.034	1.31	1.12	41	0.47	0.015	0.027	0.2	0.11
Dissolved reactive phosphorus	g/m³ P	-	23	<0.004	0.016	0.015	0.191	0.175	6.7	< 0.004	0.014	0.011	0.037	0.027
Total phosphorus	g/m³	-	24	-	-	-	-	-	10.4	-	-	-	-	-

ل

	Site		Discharge	Stormwater	Upst	ream	Down	stream	Discharge	Stormwater	Upst	ream	Downs	stream
Surface water monitoring 2018-2019	Site	Limit	IND004001	STW002005	WGG000500	WGG000510	WGG000540	WGG000620	IND004001	STW002005	WGG000500	WGG000510	WGG000540	WGG000640
	Sample		TRC193033	TRC192374	TRC192369	TRC192371	TRC192373	TRC192375	TRC193033	TRC193035	TRC193030	TRC193032	TRC193034	TRC193036
	Date	-			19 Jun	2019					30 Aug	2019		
Parameter	Time	-	9:30	10:15	10:25	9:40	10:00	11:15	9:20	9:50	10:15	9:25	9:40	10:50
Sulphate	g/m³	-	16.1	-	-	-	-	-	18.8	-	-	-	-	-
Total biochemical oxygen demand (BOD)	g O ₂ /m ³	-	27	1.9	<2	<0.8	<0.8	<0.8	35	4.4	<2	0.8	<0.8	1.0
Dissolved C-biochemical oxygen demand (CBOD)	g O ₂ /m ³	>2	<5	-	-	-	<1.0	<1.0	1.4	-	-	-	<1.0	<1.0
Chemical oxygen demand (COD)	g O ₂ /m ³	-	320	-	-	-	-	-	158	-	-	-	-	-
Escherichia coli	/100ml	-	70,000	<10	180	220	400	730	260	<10	<10	220	220	220
Enterococci	/100ml	-	5,300	10	30	20	40	30	150	<10	<10	20	<10	60
Faecal coliforms	/100ml	-	-	-	-	-	-	-	-	-	-	-	-	-
Suspended solids	g/m³	-	109	10	3	3	3	3	91	38	7	4	3	4
Turbidity	NTU	-	77	14.8	1.91	1.82	2.2	2.2	61	24	1.84	1.37	1.6	2
Black disc	m	-	-	-	1.53	1.53	1.43	1.43	-	-	-	-	-	-
Oil and grease	g/m³	-	7	<4	-	-	-	-	<8	<4	-	-	-	-
Sodium absorption ratio (dissolved)	-	-	8.2	-	-	-	-	-	5.6	-	-	-	-	-
Potassium absorption ratio	(mmol/L)0.5	-	1.5	-	-	-	-	-	0.7	-	-	-	-	-
Free chlorine	g/m ³	-	-	<0.05	-	-	-	-	-	< 0.05	-	-	-	-
Total/combined chlorine	g/m³	-	-	<0.08	-	-	-	-	-	< 0.08	-	-	-	-

Table 6Surface water quality results 2020

c c .	C'II		Discharge	Stormwater	Upst	ream	Down	stream	Discharge	Stormwater	Ups	tream	Downs	stream
Surface water	Site	Limit	IND004001	STW002005	WGG000500	WGG000510	WGG000540	WGG000620	IND004001	STW002005	WGG000500	WGG000510	WGG000540	WGG000620
monitoring 2019- 2020	Sample		TRC201757	TRC201759	TRC201754	TRC201756	TRC201758	TRC201760	TRC202995	TRC202997	TRC202993	TRC202994	TRC202996	TRC202998
2020	Date	-			26 Ji	un 2020					25 Sep	2020		
Parameter	Time	-	9:11	10:08	10:35	9:28	9:45	11:30	9:15	10:15	11:25	9:25	9:47	11:55
Total alkalinity	g/m ³ as CaCO ₃	-	460	-	-	-	-	-	66	-	-	-	-	-
Electrical conductivity	μS/cm	-	1,478	269	131	132	140	142	653	238	108	107	110	110
PH	рН	-	7.9	7.7	7.5	7.0	7.4	7.2	7.9	7.5	7.1	7.4	6.9	7.4
Temperature	°C	-	10.5	-	-	-	-	-	13	19.3	11.4	10.6	10.7	11.8
Dissolved oxygen	g/m³	<6	5.13		11.13	11.13	11.12	11.03	7.08	-	11.33	11.26	11.22	11.15
Dissolved oxygen saturation	%	-	46.5		99.6	98.3	99	98.8	81.5	-	103.7	101.2	101.1	103
Dissolved calcium	g/m³	-	17.2	-	-	-	-	-	14.4	-	-	-	-	-
Total calcium	g/m³	-	17.9	-	-	-	-	-	15.2	-	-	-	-	-
Chloride	g/m³	-	80	-	12.3	11.4	13.2	13.3	45	-	10.6	10.6	10.7	10.9
Dissolved potassium	g/m³	-	48	-	-	-	-	-	16.7	-	-	-	-	-
Total potassium	g/m ³	-	46	-	-	-	-	-	17.8	-	-	-	-	-
Dissolved magnesium	g/m³	-	5.7	-	-	-	-	-	3.6	-	-	-	-	-
Total magnesium	g/m ³	-	5.7	-	-	-	-	-	4	-	-	-	-	-
Dissolved sodium	g/m³	-	137	-	-	-	-	-	63	-	-	-	-	-
Nitrate and nitrite as N (NNN)	g/m³ N	-	23	-	1.74	1.73	1.87	1.87	36	-	1.09	1.07	1.09	1.17
Nitrite	g/m³ N	-	22	-	0.005	0.005	0.116	0.112	28	-	0.007	0.007	0.007	0.048
Nitrate	g/m³ N	-	-	-	1.74	1.73	1.87	1.75	-	-	1.08	1.06	1.08	1.13
Total kjeldahl nitrogen	g/m³ N	-	74	-	-	-	-	-	20	-	-	-	-	-
Total nitrogen	g/m ³	-	97	-	-	-	-	-	56	-	-	-	-	-
Free Ammonia as N	g/m ³	-	1.01	0.0036	< 0.00006	0.000036	0.00194	0.00107	0.41	0.0059	0.00004	0.00018	0.000085	0.00028
Total Ammoniacal-N	g/m ³	-	71	0.47	< 0.010	0.02	0.4	0.35	21	0.5	0.0017	0.041	0.049	0.056
Dissolved reactive phosphorus	g/m³ P	-	16.5	< 0.004	0.013	0.014	0.078	0.071	7.1	<0.004	0.015	0.017	0.016	0.032
Total phosphorus	g/m³	-	21.0	-	-	-	-	-	8.2	-	-	-	-	-
Sulphate	g/m³	-	12.8	-	-	-	-	-	6.0	-	-	-	-	-
Total biochemical														
oxygen demand (BOD)	g O ₂ /m ³	-	27	<0.4	< 0.4	<0.8	0.9	1	12	3	0.5	<0.8	1.1	<0.8

Curfo co unator	Site		Discharge	Stormwater	Upst	ream	Down	stream	Discharge	Stormwater	Ups	tream	Downstream	
Surface water monitoring 2019-	Site	Limit	IND004001	STW002005	WGG000500	WGG000510	WGG000540	WGG000620	IND004001	STW002005	WGG000500	WGG000510	WGG000540	WGG000620
2020	Sample		TRC201757	TRC201759	TRC201754	TRC201756	TRC201758	TRC201760	TRC202995	TRC202997	TRC202993	TRC202994	TRC202996	TRC202998
2020	Date	-			26 J	un 2020					25 Sep	2020		
Parameter	Time	-	9:11	10:08	10:35	9:28	9:45	11:30	9:15	10:15	11:25	9:25	9:47	11:55
Dissolved C-														
biochemical oxygen	g O₂/m³	>2	11	-	-	<1.0	<1.0	<1.0	1.3	-	-	<1.0	<1.0	<1.0
demand (CBOD)														
Chemical oxygen demand (COD)	g O ₂ /m ³	-	120	-	-	-	-	-	104	-	-	-	-	-
Escherichia coli	/100ml	-	160,000	30	400	320	1,000	800	800	80	280	300	280	600
Enterococci	/100ml	-	5,600	30	30	10	40	70	60	190	30	10	20	10
Faecal coliforms	/100ml	-	-	-	-	-	-	-	-	-	-	-	-	-
Suspended solids	g/m³	-	187	10	10.4	10.1	10.2	3	35	20	<3	3	<3	<3
Turbidity	FNU	-	-	-	-	-	-	-	20	13.4	1.62	1.36	1.84	1.69
Black disc	m	-	-	-	1.32	-	-	1.27	-	-	1.2	-	-	1.25
Oil and grease	g/m³	-	7	<5	-	-	-	-	<4	<4	-	-	-	-
Sodium absorption ratio (dissolved)	-	-	7.3	-	-	-	-	-	3.8	-	-	-	-	-
Potassium absorption ratio	(mmol/L)0.5	-	1.4	-	-	-	-	-	0.6	-	-	-	-	-
Free chlorine	g/m³	-	-	< 0.05	-	-	-	-	-	< 0.05	-	-	-	-
Total/combined chlorine	g/m³	-	-	<0.08	-	-	-	-	-	<0.08	-	-	-	-

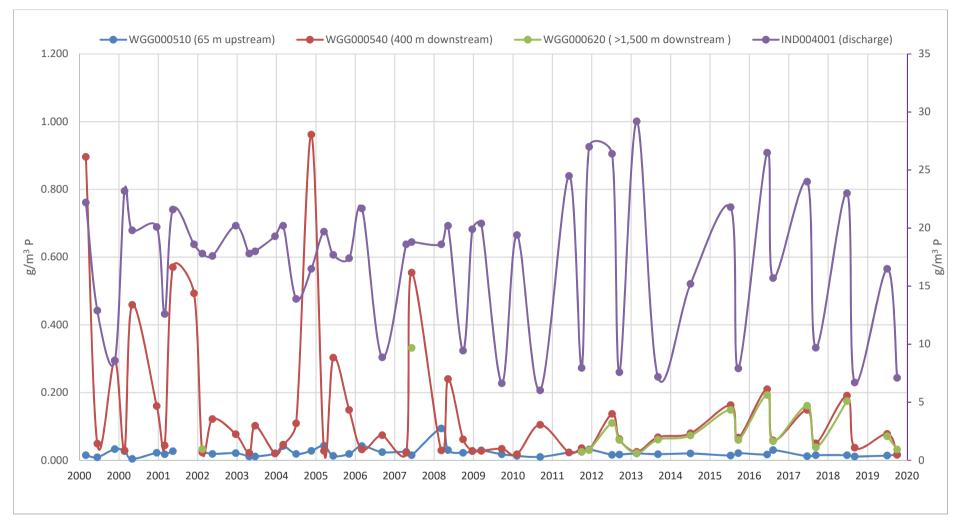


Figure 5 Dissolved reactive phosphorus concentrations

Table 7 A comparison between low flow and high flow river quality

	Site	Discharging	Not discharging	Discharging	Not discharging	Discharging	Not discharging			
Surface water monitoring 2019-2020		Low flow - summer			High flow - winter					
	Sample	TRC200049	TRC200671	TRC201760	TRC202057	TRC202996	TRC202842			
	Date	08 Jan 2020	12 Feb 2020	26 Jun 2020	08 Jul 2020	25 Sep 2020	09 Sep 2020			
Parameter	Time	12:53	11:49	11:30	13:04	11:55	12:20			
Electrical conductivity	μS/cm	149	152	142	101	110	131			
РН	рН	8.1	8.0	7.2	7.3	7.4	7.7			
Chloride	g/m³	14.1	13.4	13.3	10.2	10.9	12.1			
Nitrate and nitrite as N (NNN)	g/m³ N	1.22	0.66	1.87	1.33	1.17	1.82			
Nitrite	g/m³ N	0.03	0.0128	0.112	0.0061	0.048	0.09			
Dissolved reactive phosphorus	g/m³ P	0.30	0.021	0.071	0.0175	0.032	0.04			

Table 8 Inter-laboratory comparison results June 2020 and September 2020

Surface water	Site		harge 04001	•	ream 000510		stream)00540		harge 04001	•	ream)00510		stream)00540
monitoring 2019-2020	Sample	TRC	ANZCO	TRC	ANZCO	TRC	ANZCO	TRC	ANZCO	TRC	ANZCO	TRC	ANZCO
	Date		26 Jun 2020					25 Sep 2020					
Parameter	Time	9:	:11	9:	28	9:	45	9:	15	9:	25	9:	47
РН	рН	7.9	7.6	7.0	7.7	7.4	7.7	7.9	8.1	7.1	7.5	6.9	7.5
Temperature	°C	10.8	11.4	10.1	10.8	10.2	10.8	13.0	14.7	10.6	11.3	10.7	11.7
Total Ammoniacal-N	g/m³	71	81	0.02	0.04	0.4	0.4	21	14	0.0017	0.01	0.049	<0.01
Chemical oxygen demand	g O ₂ /m ³	120	231	-	-	-	-	104	109	-	-	-	-
Suspended solids	g/m³	187	120	10.1	-	10.2	-	35	30	<3	-	<3	-

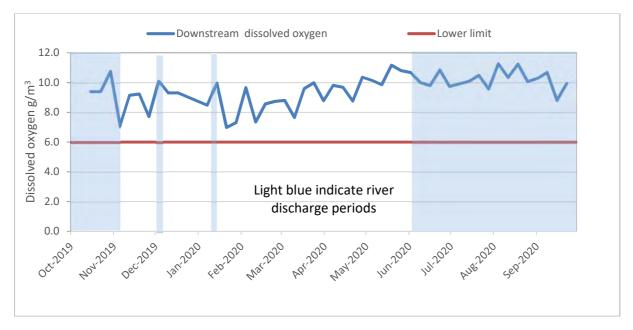


Figure 6 Dissolved oxygen concentrations downstream of discharge 2019-2020

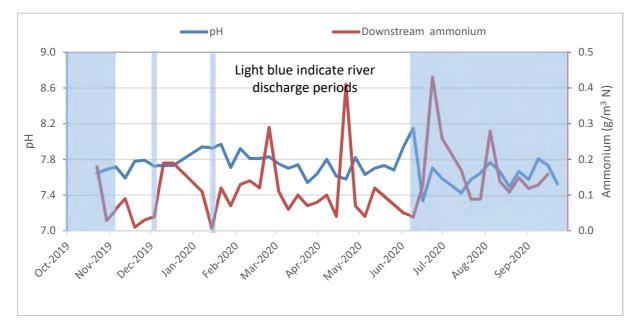


Figure 7 Ammonium and pH concentrations downstream of discharge 2019-2020

2.1.2.3 Discharge to land

Discharge to land by irrigation is permitted under consent 5569-1 and 5736-2. Limits have been set on the daily rate of discharge and the effects of odour and spray drift on the land irrigated and surrounding the activity. The Company are also required to provide a management plan that details how the discharge and any effects will be monitored and where feasible minimised. Consent 5736-2 was not exercised during the period. All discharges to land during the review period occurred under consent 5569-1.

Water quality monitoring is undertaken by the Council at quarterly intervals at 10 groundwater monitoring sites and three shallow surface water monitoring sites. The sampling is undertaken to assess any impacts from irrigation on shallow water resources. Results from sampling undertaken between August 2019 and September 2020 for surface water monitoring sites are displayed in Table 8 to Table 10 and for groundwater monitoring sites in Table 11 to Table 20.

During the period under review irrigation to land occurred for 32 weeks from 2 October 2019 to 22 June 2020 with the greatest volume of discharge occurring between February and May 2020. The total volume of effluent irrigated to land was 307,192 m³ accounting for 73% of the total effluent (421,696 m³) discharged during the monitoring period.

2.1.2.3.1 Surface water quality monitoring

Surface water monitoring is undertaken at three sites WG000657, GW000660 and WG000663 in the vicinity of the irrigation discharge site. Results are displayed in Table 9, Table 10 and Table 11. Highlighted columns are for the period irrigation was to land. Results indicate there have been no significant changes in surface water quality during the review period.

Historically an increase in nitrate and nitrite concentrations can be observed in WGG000657 and WGG000660, located to the east and in the centre of the irrigation site respectively (Figure 8). Results indicate there are no significant seasonal changes in nitrogen concentrations at the site. The local shallow groundwater resources, which have also been shown to be impacted, are the primary source of baseflow to the streams. Therefore the slight increase seen historically in WGG000657 and the more significant increase observed in WGG000660 over time, are likely a direct response to irrigation at the site.

More recently since 2017, the nitrate and nitrite as N concentrations in WGG000657 and WGG00663 are exhibiting a slight decreasing trend whilst concentrations in WGG00660 continue to increase slightly. These changes may be a response to measures undertaken by the Company to reduce the nitrogen concentrations in the wastewater discharged.

2.1.2.3.2 Groundwater quality monitoring

Groundwater monitoring was undertaken at quarterly intervals at 10 sites. Results are displayed in Table 12 to Table 21 and indicate that there are no significant observable differences between the concentrations of analytes reported during periods of irrigation to land (highlighted columns) and periods of discharge to the river. Concentrations of all analytes appear to have remained relatively stable over the review period.

Comula dataila	Units			WGG0	00657	
Sample details	Units	TRC192984	TRC193711	TRC200726	TRC201306	TRC202766
Date	Collected	27-Aug-19	21-Oct-19	20-Feb-20	14-May-20	08-Sep-20
Time	Time	13:20	13:15	13:33	12:30	13:50
PH	рН	7.3	7.3	7.5	7.5	7.0
Electrical conductivity	µS/cm@25°	217	217	217	220	214
Temperature	°C	12.8	13.8	14.7	12.3	12.6
Turbidity	NTU	4.3	1.5	3.8	5.2	4.2
Dissolved reactive phosphorus	g/m³ P	0.004	0.007	0.011	0.009	0.007
Total ammoniacal-N	g/m ³	< 0.010	0.00006	<0.010	<0.010	0.017
Free ammonia as N	g/m³ N	< 0.00005	0.00006	<0.0008	< 0.00007	0.00004
Nitrate and nitrite as N	g/m³ N	4.1	3.8	4.0	3.8	3.8
Nitrate	g/m³ N	4.1	3.8	4.0	3.8	3.8
Nitrite	g/m³ N	0.004	0.003	< 0.002	0.003	0.005

Table 9Surface water quality results WGG000657

Table 10 Surface water quality results WGG000660

Comula dataila	Unite			WGG000660		
Sample details	Units	TRC192974	TRC193701	TRC200716	TRC201296	TRC202756
Date	Collected	27-Aug-19	21-Oct-19	20-Feb-20	14-May-20	08-Sep-20
Time	Time	10:50	10:50	9:25	10:00	9:40
PH	рН	7.1	7.2	7.5	7.2	7.0
Electrical conductivity	µS/cm@25°	238	229	260	244	245
Temperature	°C	11.2	12.5	17.3	12.3	11.0
Turbidity	NTU	2.2	1.6	1.3	2.1	2.3
Dissolved reactive phosphorus	g/m³ P	< 0.004	< 0.004	0.008	0.007	<0.004
Total ammoniacal-N	g/m ³	0.028	0.054	0.028	0.029	0.046
Free ammonia as N	g/m³ N	0.00008	0.00021	0.0003	0.00011	0.0001
Nitrate and nitrite as N	g/m³ N	4.3	3.5	1.9	2.1	4.0
Nitrate	g/m³ N	4.3	3.5	1.8	2.1	4.0
Nitrite	g/m³ N	0.007	0.008	0.007	0.008	0.011

Table 11 Surface water quality results WGG000663

Comula dataila	11 14		WGG000663			
Sample details	Units	TRC192982	TRC193709	TRC200724	TRC201304	TRC202764
Date	Collected	27-Aug-19	21-Oct-19	20-Feb-20	14-May-20	08-Sep-20
Time	Time	12:35	12:20	12:30	13:40	12:05
PH	рН	7.4	7.5	7.4	7.4	7.1
Electrical conductivity	µS/cm@25°	199	209	218	224	195
Temperature	°C	11.7	13.2	17.8	12.5	11.5
Turbidity	NTU	5.4	4.8	2.4	4.0	7.8
Dissolved reactive phosphorus	g/m³ P	< 0.004	0.008	0.007	0.006	<0.004
Total ammoniacal-N	g/m³	0.018	0.013	0.065	0.035	0.019
Free ammonia as N	g/m³ N	0.0001	0.0001	0.00054	0.0018	0.00005
Nitrate and nitrite as N	g/m³ N	3.4	2.9	2.6	2.6	2.9
Nitrate	g/m³ N	3.4	2.9	2.5	2.6	2.9
Nitrite	g/m³ N	0.003	0.003	0.03	0.009	0.003

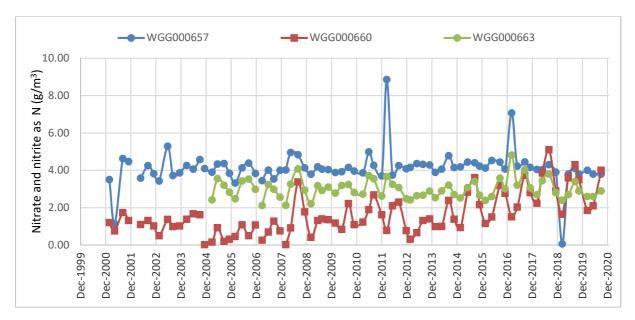


Figure 8 Nitrate and nitrite as N concentrations in surface water 1999-2020

2.1.2.3.3 Nitrogen in groundwater

An increase in the concentration of nitrate and nitrite as N can be seen in some bores over time (Figure 9). The up-gradient control bore GND0849, which provides an indication of concentrations outside the area of effects, has exhibited a decrease in concentrations since monitoring commenced (Figure 10). In contrast, GND1187 which is located <500 m down-gradient of the irrigation area shows a slight increase in concentrations over time. GND1189, GND1197, GND1198 and GND1306 located near the centre of the irrigation area, and GND1345 located at the southernmost point of the irrigation area, all show significant increases in nitrate over time (Figure 9). The remaining bores GND1196 in the south and GND1344, GND1187 and GND1188 located to the south east fluctuate, but have remained relatively stable (Figure 10).

GND1344 located in the east of the irrigation site although exhibiting significantly lower concentrations of nitrogen than the other bores has also been impacted by the discharge. The high chemical oxygen demand (COD) at this site, which is a measure of the capacity of the groundwater to consume oxygen during the decomposition of organic matter, indicates that GND1344 is undergoing denitrification due to anoxic groundwater conditions (redox).

More recently, since 2016 a slight improvement in nitrate and nitrate as N concentrations can be seen in some bores (GND1344, GND1345, GND1198, GND1197 and GND1187) whilst others (GND1306, GND1189 and GND1188) continue to increase or appear to have stabilised (GND1196 and GND1306). The up-gradient control bore GND0849 although exhibiting an overall decline since monitoring commenced also shows a slight increasing trend since 2016, which is likely a response to the overall land use, which is predominantly dairy, in the vicinity of the bore. The slight improvements seen may be a response to measures undertaken by the Company to reduce the concentration of nitrogen in the discharge and the volume of wastewater discharged to each paddock. Nitrate concentrations in GND1345, GND1197, GND1306 and GND1189 all currently exceed the recommended limit of 11.3 mg/L (as N) for drinking water. GND1189 which has reported the highest concentrations to date, is a wide diameter well previously used to supply water to a nearby dwelling. Due to the high nitrates in the well this supply is no longer utilised and all pumping equipment has been removed from the well. As a result of the pumping equipment being removed and the well no longer being utilised for supply, it will no longer be sampled as part of the groundwater monitoring programme.

				GND1196		
Sample details	Units	TRC192980	TRC193707	TRC200722	TRC201302	TRC202762
Date	-	27 Aug 2019	21-Oct-19	20-Feb-20	14-May-20	08-Sep-20
Time	-	11:40	11:45	11:45	11:40	11:30
PH	рН	6.8	6.8	7.1	6.6	6.8
Electrical conductivity	µS/cm@25°	195	194	196	203	199
Temperature	°C	13.5	13.8	14.6	13.8	14.2
COD	g/m ³	< 6	<6	<6	<6	<6
Calcium	g/m ³	10.0	9.7	9.9	11.2	10.3
Magnesium	g/m ³	4.0	4.3	4.4	4.9	4.4
Potassium	g/m ³	7.0	5.8	5.8	6.8	6.2
Chloride	g/m ³	18	19	19	23	19
Sodium	g/m ³	18	20	19	20	19
Total ammoniacal-N	g/m ³	0.087	0.015	0.019	<0.010	0.021
Free ammonia as N	g/m³ N	0.000126	0.000025	0.00006	<0.000010	0.000031
Nitrate and nitrite as N	g/m³ N	2.6	2.8	2.8	3.2	2.7
Nitrate	g/m³ N	2.6	2.8	2.8	3.2	2.7
Nitrite	g/m³ N	< 0.002	< 0.002	<0.002	<0.002	<0.002

 Table 12
 Groundwater sampling undertaken by the Council at GND1196

Table 13 Groundwater sampling undertaken by the Council at GND1197

Constant of the	11.11.			GND1197		
Sample details	Units	TRC192981	TRC193708	TRC200723	TRC201303	TRC202763
Date	-	27-Aug-19	21-Oct-19	20-Feb-20	14-May-20	08-Sep-20
Time	-	12:25	12:15	12:10	12:15	11:50
PH	рН	6.4	6.4	6.5	6.3	6.3
Electrical conductivity	µS/cm@25°	352	346	347	358	351
Temperature	°C	14.3	13.8	14.7	14.5	14.3
COD	g/m ³	< 6	<6	6	<6	<6
Calcium	g/m ³	19.0	18.6	10.8	19.7	19.5
Magnesium	g/m ³	8.0	7.8	8.3	8.9	8.1
Potassium	g/m ³	11.0	8.7	7.2	7.7	8.4
Chloride	g/m ³	31	30	23	30	31
Sodium	g/m ³	29	30	29	30	29
Total ammoniacal-N	g/m ³	< 0.010	<0.010	<0.010	<0.010	<0.010
Free ammonia as N	g/m³ N	< 0.000010	< 0.000010	<0.00001	<0.000010	<0.000010
Nitrate and nitrite as N	g/m³ N	14.9	14.9	14.1	17.8	15.7
Nitrate	g/m³ N	14.9	14.9	14.1	17.8	15.7
Nitrite	g/m³ N	< 0.002	< 0.002	<0.002	<0.002	<0.002

Constant of the line	11.1.1.			GND1198		
Sample details	Units	TRC192976	TRC193703	TRC200718	TRC201298	TRC202758
Date	-	27-Aug-19	21-Oct-19	20-Feb-20	14-May-20	08-Sep-20
Time	-	11:10	11:15	10:20	11:00	10:40
PH	рН	6.6	6.6	6.7	6.5	6.7
Electrical conductivity	µS/cm@25°	219	217	213	210	236
Temperature	°C	13.6	13.3	15.7	14.4	13.8
COD	g/m ³	< 6	<6	6	6	>6
Calcium	g/m ³	12	11	10.8	11.3	12.7
Magnesium	g/m ³	5.0	5.6	5.5	5.7	6.3
Potassium	g/m ³	< 5	4.2	3.8	3.9	4.5
Chloride	g/m ³	22	23	23	23	25
Sodium	g/m ³	20	22	20	23	22
Total ammoniacal-N	g/m ³	< 0.010	< 0.010	<0.010	<0.010	<0.010
Free ammonia as N	g/m³ N	< 0.000010	<0.000011	< 0.000016	<0.000010	<0.000014
Nitrate and nitrite as N	g/m³ N	5.6	5.5	5.3	5.5	8.3
Nitrate	g/m³ N	5.6	5.5	5.3	5.5	8.3
Nitrite	g/m³ N	< 0.002	<0.002	<0.002	<0.002	<0.002

 Table 14 Groundwater sampling undertaken by the Council at GND1198

Table 15 Groundwater sampling undertaken by the Council at GND1344

Constant and the	11.214			GND1344		
Sample details	Units	TRC192973	TRC193700	TRC200715	TRC201295	TRC202755
Date	-	27-Aug-19	21 Oct 2019	20 Feb 2020	14 May 2020	08-Sep-20
Time	-	10:40	10:30	0.375	9:30	9:15
PH	рН	6.9	6.9	7.1	6.7	7.2
Electrical conductivity	µS/cm@25°	254	246	250	258	257
Temperature	°C	13.9	13.5	15.2	14.3	13.7
COD	g/m ³	16	<6	20	16	23
Calcium	g/m ³	12	12	13.4	13.3	13
Magnesium	g/m ³	7.0	6.8	7.8	7.4	7.2
Potassium	g/m ³	8.0	8.1	7.2	8.0	8.1
Chloride	g/m ³	22	22	24	23	22
Sodium	g/m ³	23	24	23	23	24
Total ammoniacal-N	g/m ³	1.56	1.18	1.04	1.14	1.16
Free ammonia as N	g/m³ N	0.0032	0.0023	0.0034	0.00159	0.0044
Nitrate and nitrite as N	g/m³ N	0.005	0.025	0.3	0.086	0.078
Nitrate	g/m³ N	< 0.002	0.01	0.29	0.049	0.059
Nitrite	g/m³ N	0.006	0.015	0.015	0.037	0.018

Constant of the	11.11.			GND1345		
Sample details	Units	TRC192978	TRC193705	TRC200720	TRC201300	TRC202760
Date	-	27-Aug-19	21-Oct-19	20-Feb-20	14-May-20	08-Sep-20
Time	-	13:05	12:35	12:55	13:10	13:20
РН	рН	6.3	6.3	6.3	6.2	6.3
Electrical conductivity	µS/cm@25°	330	308	351	358	344
Temperature	°C	14.1	14.0	14.6	14.9	14.8
COD	g/m ³	< 6	<6	<6	8	<6
Calcium	g/m ³	16.0	15.2	14.6	18.2	17.0
Magnesium	g/m ³	9.0	9.2	10.3	11.1	10.1
Potassium	g/m³	6.0	5.8	6.0	6.4	6.4
Chloride	g/m³	31	29	31	31	32
Sodium	g/m ³	27	27	29	29	29
Total ammoniacal-N	g/m ³	< 0.010	<0.010	<0.010	<0.010	<0.010
Free ammonia as N	g/m³ N	< 0.000010	<0.000010	< 0.000010	<0.000010	<0.000010
Nitrate and nitrite as N	g/m³ N	13.1	12.5	15.7	18.2	16.1
Nitrate	g/m³ N	13.1	12.5	15.7	18.2	16.1
Nitrite	g/m³ N	< 0.002	<0.002	<0.002	<0.002	<0.002

 Table 16
 Groundwater sampling undertaken by the Council at GND1345

Table 17 Groundwater sampling undertaken by the Council at GND0849 (control site)

Comula dataila	Units			GND0849	l.	
Sample details	Units	TRC192985	TRC193712	TRC200727	TRC201307	TRC202767
Date	-	27-Aug-19	21-Oct-19	20 Feb 2020	14 May 2020	08-Sep-20
Time	-	13:30	13:20	13:30	14:00	14:15
PH	рН	6.5	6.6	6.7	6.5	6.8
Electrical conductivity	µS/cm@25°	175	163	176	197	168
Temperature	°C	13.5	13.3	15.8	14.5	13.8
Total ammoniacal-N	g/m ³	< 0.010	< 0.010	<0.010	<0.010	< 0.010
Free ammonia as N	g/m³	< 0.000010	< 0.000010	<0.000014	<0.000010	<0.000017
Nitrate and nitrite as N	g/m³ N	4.4	3.8	3.8	2.3	4.3
Nitrate	g/m³ N	4.4	3.8	3.8	2.3	4.3
Nitrite	g/m³ N	< 0.002	< 0.002	<0.002	<0.002	< 0.002

Table 18 Groundwater sampling undertaken by the Council at GND1187

Sample details	l Inite	GND1187							
	Units	TRC192977	TRC193704	TRC200719	TRC201299	TRC202759			
Date	-	27-Aug-19	21-Oct-20	20- Feb-20	14-May-20	08-Sep-20			
Time	-	12:50	13:05	13:15	12:45	13:00			
PH	рН	6.9	6.8	6.9	6.7	6.7			
Electrical conductivity	µS/cm@25°	253	262	263	277	254			
Temperature	°C	13.5	13.5	14.8	14.3	14.8			
Total ammoniacal-N	g/m ³	< 0.010	<0.010	<0.010	<0.010	<0.010			
Free ammonia as N	g/m ³	< 0.000019	<0.000016	< 0.00003	<0.000015	<0.000014			

Sample details	Units	GND1187					
		TRC192977	TRC193704	TRC200719	TRC201299	TRC202759	
Date	-	27-Aug-19	21-Oct-20	20- Feb-20	14-May-20	08-Sep-20	
Time	-	12:50	13:05	13:15	12:45	13:00	
Nitrate and nitrite as N	g/m³ N	4.6	4.9	5.8	6.0	4.9	
Nitrate	g/m³ N	4.6	4.9	5.8	6.0	4.9	
Nitrite	g/m³ N	< 0.002	<0.002	<0.002	<0.002	< 0.002	

Table 19 Groundwater sampling undertaken by the Council at GND1188

Sample details	Units	GND1188					
		TRC192983	TRC193710	TRC200725	TRC201305	TRC202765	
Date	-	27-Aug-19	21-Oct-19	20-Feb-20	14-May-20	08-Sep-20	
Time	-	12:40	12:30	12:30	12:40	12:15	
РН	рН	6.6	6.6	6.9	6.5	6.4	
Electrical conductivity	µS/cm@25°	273	277	196	281	288	
Temperature	°C	14	15.1	15.6	14.9	14.8	
Total ammoniacal-N	g/m ³	< 0.010	<0.010	<0.010	<0.010	<0.010	
Free ammonia as N	g/m ³	< 0.000010	<0.00013	0.00006	<0.000010	<0.000010	
Nitrate and nitrite as N	g/m³ N	10.6	11.5	11.5	11.0	11.7	
Nitrate	g/m³ N	10.6	11.5	11.5	11.0	11.7	
Nitrite	g/m³ N	< 0.002	<0.002	<0.002	<0.002	<0.002	

Table 20 Groundwater sampling undertaken by the Council at GND1189

Sample details	Units	GND1189					
		TRC192975	TRC193702	TRC200717	TRC201297	TRC202757	
Date	-	27-Aug-19	21-Oct-19	20-Feb-20	14-May-20	08-Sep-20	
Time	-	10:55	11:00	10:00	10:30	10:10	
PH	рН	6.4	6.5	6.6	6.3	6.3	
Electrical conductivity	µS/cm@25°	503	531	398	375	482	
Temperature	°C	13.3	13.7	14.5	14.4	13.8	
Total ammoniacal-N	g/m ³	0.013	0.055	0.061	<0.010	0.023	
Free ammonia as N	g/m ³	< 0.000010	0.000041	0.000058	<0.000010	<0.000010	
Nitrate and nitrite as N	g/m³ N	23.0	24.0	15.4	13.6	20.0	
Nitrate	g/m³ N	23.0	24.0	15.4	13.6	20.0	
Nitrite	g/m³ N	0.005	0.027	0.011	< 0.002	0.005	

Table 21 Groundwater sampling undertaken by the Council at GND1306

Sample details	Units	GND1306					
		TRC192979	TRC193706	TRC200721	TRC201301	TRC202761	
Date	-	27-Aug-19	21-Oct-19	20-Feb-20	14-May-20	08-Sep-20	
Time	-	11:25	11:30	11:00	11:20	11:10	
РН	рН	6.5	6.5	6.4	6.5	6.3	
Electrical conductivity	µS/cm@25°	386	365	365	364	386	
Temperature	°C	13.3	14.3	15.8	13.7	14.0	

Comple dataile	Units	GND1306					
Sample details	Units	TRC192979	TRC193706	TRC200721	TRC201301	TRC202761	
Date	-	27-Aug-19	21-Oct-19	20-Feb-20	14-May-20	08-Sep-20	
Time	-	11:25	11:30	11:00	11:20	11:10	
Total ammoniacal-N	g/m³	< 0.010	<0.010	<0.010	<0.010	<0.010	
Free ammonia as N*	g/m³	< 0.000010	<0.000010	<0.000010	<0.000010	<0.000010	
Nitrate and nitrite as N	g/m³ N	14.2	14.6	15.4	16.5	16.6	
Nitrate	g/m³ N	14.2	14.6	15.4	16.5	16.6	
Nitrite	g/m³ N	0.003	<0.002	<0.002	<0.002	<0.002	

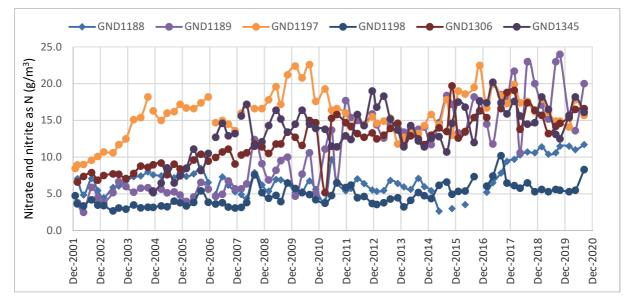


Figure 9 Increasing nitrate and nitrite as N concentrations in groundwater

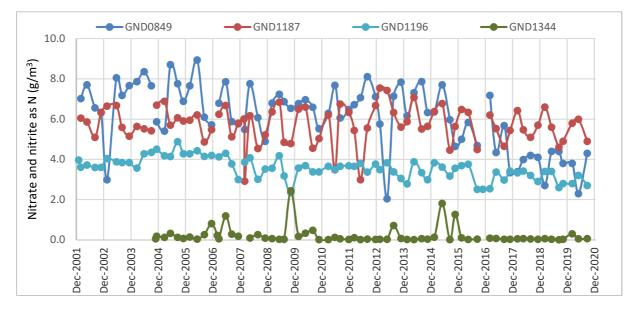


Figure 10 Stable or slightly decreasing nitrate and nitrite as N concentrations in groundwater

2.1.2.3.4 Hydraulic and nitrogen application rates

The Company monitors the volume of effluent pumped from the plant for discharge to land and uses this to calculate the volume of effluent irrigated to each paddock, using the area of the paddock and an assumed standard application depth of 45 mm. Nitrogen loadings are then calculated using the weekly total nitrogen value per hectare.

The consent requires that effluent application rates not exceed 300 kg per hectare per year. The calculated nitrogen rates per hectare indicate no exceedances of the limit occurred during the review period (Table 22).

Irrigation to land was undertaken from October 2019 to June 2020 for a period of 32 weeks. A total of 307,192 m³ of effluent was irrigated, which accounted for 73% of the total effluent discharged over the review period. This represents a total of 30,294 kg of nitrogen, which is slightly lower than was applied last year. During the last two years the total nitrogen discharged has decreased significantly. The significant reduction in nitrogen is a result of blood now being transported off-site for processing rather than being treated on-site through the settlement pond system. During the 2019-2020 irrigation period the average nitrogen loading per hectare of paddock irrigated was 117.9 kg.

	Nitrogen loadings from irrigation to Stuart Road Block 2019-2020 season										
Paddock	kg/ha	Paddock	kg/ha	Paddock	kg/ha	Paddock	kg/ha	Paddock	kg/ha	Paddock	kg/ha
B1	97.7	Y1	0.0	P1	125.1	01	80.6	G1	70.7	G23	106.2
B2	131.0	Y2	0.0	P2	0.0	02	145.8	G2	134.1	G24	58.1
B3	149.4	Y3	0.0	P3	180.5	O3	125.1	G3	100.8	G25	80.1
B4	147.2	Y4	68.4	P4	138.6	04	114.8	G4	137.7	G26	139.5
B5	113.9	Y5	135.0	P5	192.2	O5	131.0	G5	103.1	G27	144.9
B6	102.6	Y6	0.0	P6	181.8	O6	132.3	G6	131.4	G28	97.7
B7	135.5	Y7	115.7	P7	157.1	07	128.7	G7	131.4	G29	122.0
B8	91.4	Y8	70.2	P8	167.0	O8	120.2	G8	113.9	-	-
B9	136.4	Y9	118.8	P9	148.5	O9	153.9	G9	97.7	-	-
B10	81.9	Y10	143.6	P10	140.0	O10	109.4	G10	115.2	-	-
B11	123.3	Y11	141.3	-	-	O11	139.1	G11	91.4	-	-
B12	0.0	Y12	125.1	-	-	O12	103.5	G12	117.0	-	-
B13	75.6	Y13	110.3	-	-	O13	125.6	G13	133.7	-	-
B14	140.0	Y14	119.3	-	-	O14	97.2	G14	138.6	-	-
B15	134.1	Y15	171.5	-	-	O15	130.5	G15	121.1	-	-
B16	117.9	Y16	143.1	-	-	-	-	G16	86.0	-	-
B17	53.6	Y17	146.3	-	-	-	-	G17	149.9	-	-
B18	123.3	Y18	126.5	-	-	-	-	G18	122.9	-	-
B19	181.8	Y19	122.0	-	-	-	-	G19	100.8	-	-
-	-	Y20	135.0	-	-	-	-	G20	94.5	-	-
-	-	Y21	0.0	-	-	-	-	G21	0.0	-	-
-	-	Y22	0.0	-	-	-	-	G22	79.2	-	-

Table 22Nitrogen loadings October 2019 to October 2020

2.1.3 Biological surveys

The Council's standard 'kick-sampling' technique was used at three established sites to collect streambed macroinvertebrates from the Waingongoro River. Samples were processed to provide number of taxa (richness), MCI and SQMCI_s scores, and EPT taxa for each site.

The MCI is a measure of the overall sensitivity of the macroinvertebrate community to the effects of organic pollution in stony streams. It is based on the presence/absence of taxa with varying degrees of sensitivity to environmental conditions. The SQMCI_s takes into account taxa abundance as well as sensitivity to pollution,

and may reveal more subtle changes in communities. It may be the more appropriate index if non-organic impacts are occurring.

Significant differences in either the MCI or the SQMCI_s between sites indicate the degree of adverse effects (if any) of the discharges being monitored.

December 2019 (Spring Survey)

Macroinvertebrate richness were moderate for all three sites. Sites 1 and 2 had the same taxa richness while site 3 had a slightly lower taxa richness. Sites 1 and 2 had a fairly typical richness while site 3 was six taxa lower than the historical median.

The MCI scores indicated 'fair' health at site 1 and 'good' health at sites 2 and 3 though it should be noted that site 1 was only one unit below the 'good' health category. There was a significant increase between sites 1 and 2 and a non-significant increase between sites 1 and 3. SQMCI scores indicated that sites 1 and 3 were in 'very good' health and site 2 was in 'excellent' health with no significant differences between sites. This was due to the taxa dominating the three communities being comprised of the same pollution sensitive taxa indicating that there was very little difference between the three sites.

No heterotrophic growths were recorded, indicating that discharges from ANZCO were not causing high levels of dissolved organic compounds in the Waingongoro River downstream of the discharge. This was consistent with the macroinvertebrate indices.

Overall, the results of this December 2019 macroinvertebrate survey indicated that the discharge of waste from the Company's meat processing plant had not had any recent significant detrimental effects on the macroinvertebrate communities of the Waingongoro River.

February 2020 (Summer Survey)

Macroinvertebrate richness were moderate for all three sites. Sites 1 and 2 had the same taxa richness while site 3 had five less taxa. Sites 1 and 2 had a fairly typical richness while site 3 was six taxa lower than the historical median but the same number as the previous survey. The MCI scores indicated 'good' health at all the sites with no significant differences between sites indicating little change in stream health below the discharge point.

The SQMCI takes into account abundances as well as tolerance values and is therefore more sensitive than the MCI. SQMCI scores indicated that sites 1 was in 'very good' health and sites 2 and 3 were in 'excellent' health. There was a significant increase in SQMCI score between site 1 and sites 2 and 3. This was largely due to pollution sensitive *Deleatidium* mayfly being more abundant at sites 2 and 3. Therefore, the macroinvertebrate communities were not being affected by nutrient enrichment from the ANZCO plant at the time of the survey.

No heterotrophic growths were recorded indicating that discharges from ANZCO were not causing high levels of dissolved organic compounds in the Waingongoro River downstream of the discharge, which was consistent with the macroinvertebrate indices.

Overall, the results of this February 2020 macroinvertebrate survey indicated that the discharge of waste from the Company's meat processing plant had not had any recent significant detrimental effects on the macroinvertebrate communities of the Waingongoro River.

Copies of biomonitoring reports for this site are available from the Council upon request.

2.1.3.1.1 Soil and herbage monitoring

Industrial Chemistry Services undertook soil and herbage sampling and analysis on behalf of the Company at five sites across the irrigated area on 14 September 2020. Soil samples are collected from 75-150 mm below ground. Soil and herbage analysis results are provided below in Table 23 and Table 24. The results of

analysis undertaken since 2001 for sodium and nitrogen in soil are also illustrated in Figure 11. A visual assessment of the results provided indicates the following:

- Total nitrogen concentrations in herbage samples ranged between 3.6% and 5.7% of dry matter (DM);
- Sodium concentrations in soil samples indicate a steady increasing trend since 2011; and
- The concentrations of the majority of analytes exceed plant and animal requirements.

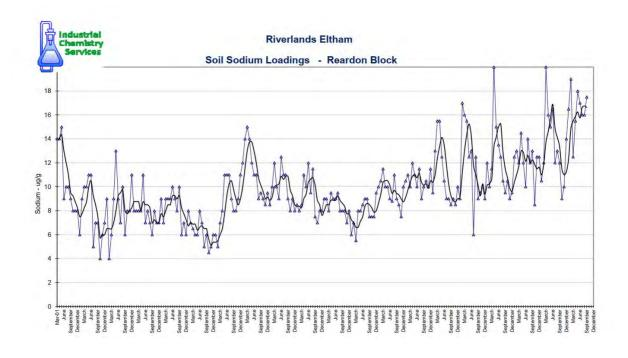
Table 23 Herbage sampling results September 2020

Herbage Monitoring	Site		Eltham Spray Irrigation Area			Requir	ements	
Parameter	Area	Area 2	Area 3	Area 4	Area 5	Area 6	Plant	Animal
Date	Unit		14 Se	eptember	2020		Plant	Animai
Nitrogen	% of DM	4.1	4.3	4.3	4.5	4.7	4.5 - 5.5	1.52
Phosphorus	% of DM	0.41	0.41	0.39	0.43	0.45	0.34 - 0.42	0.31
Potassium	% of DM	3.9	3.7	3.4	4.2	3.9	2.5 - 3.0	0.4
Sulphur	% of DM	0.35	0.34	0.39	0.35	0.49	0.27 - 0.32	0.11
Magnesium	mg/kg DM	0.23	0.22	0.2	0.2	0.25	0.16 - 0.22	0.11
Calcium	mg/kg DM	0.34	0.31	0.32	0.26	0.34	0.35 - 0.50	0.35
Sodium	mg/kg DM	0.33	0.43	0.42	0.27	0.13	n/a	0.09
Manganese	mg/kg DM	58	48	59	51	43	25 - 30	25
Zinc	mg/kg DM	45	43	38	52	95	14 - 20	26
Copper	mg/kg DM	12	11	9	13	18	6 - 7	10
Iron	mg/kg DM	150	88	160	120	78	50 - 65	50
Molybdenum	mg/kg DM	2.3	2.6	14	1.8	3.7		0.15 - 0.30
Chloride	mg/kg DM	2.2	1.5	1.3	1.6	1.6	10 - 20	n/a
Grass Staggers Index	_	4.2	4.3	4.1	5.5	4	Safe < 1.8	Risk >2.2
DCAD	-	314	488	440	532	296	-	Risk >200

Note: DCAD – Dietary cation anion difference

Table 24 Results from soil samples taken between 75-150 mm below ground September 2020

Soil Monitoring	Site	Eltham Spray Irrigation Area				
Parameter	Area	Area 2	Area 3	Area 4	Area 5	Area 6
Date	Unit	14 September 2020				
Nitrogen	%	0.55	0.73	0.62	0.57	1.00
Nitrate-N	µg∕g	7	10	9	10	23
Sodium	µg∕g	17	18	24	16	16
рН		6.1	6.1	6.3	6.3	6.3



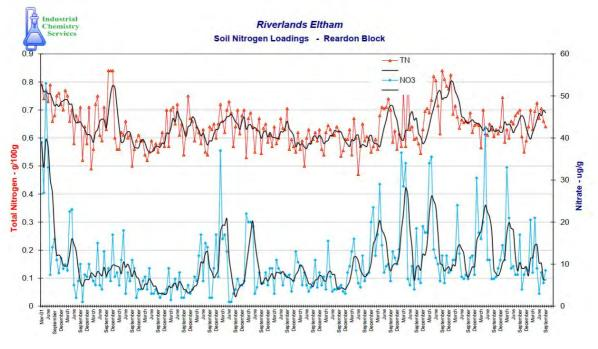


Figure 11 Soil nitrogen and sodium loadings since 2001

2.1.4 Air

The discharge of emissions to air is permitted under consent 4644-3 for emissions relating to meat processing and associated activities at the premises.

2.1.4.1 Inspections

The Company undertakes weekly walkovers of the site and the Council undertakes additional air surveys during quarterly site inspections and in response to any public complaints.

During the period under review there were no incidents reported by the public and no significant odours detected by the Company or the Council during inspections.

Surveys undertaken by the Company reported the following:

- Slight occasional wafts (level 1) were reported during some of the weekly odour surveys across some months; and
- When slight odours were reported they were noted to be emanating from either the ponds or yards.

Surveys undertaken by the Council during the quarterly site inspections reported no significant odour was detected during any inspection or at any designated monitoring site beyond the plant boundary.

2.2 Investigations, interventions and incidents

The monitoring programme for the year was based on what was considered to be an appropriate level of monitoring, review of data, and liaison with the Company. During the year matters may arise which require additional activity by the Council, for example provision of advice and information, or investigation of potential or actual causes of non-compliance or failure to maintain good practices. A pro-active approach that in the first instance avoids issues occurring is favoured.

The Council operates and maintains a register of all complaints or reported and discovered excursions from acceptable limits and practices, including non-compliance with consents, which may damage the environment. The incident register includes events where the Company concerned has itself notified the Council. The register contains details of any investigation and corrective action taken.

Complaints may be alleged to be associated with a particular site. If there is potentially an issue of legal liability, the Council must be able to prove by investigation that the identified company is indeed the source of the incident (or that the allegation cannot be proven).

Table 25 below sets out details of any incidents recorded, additional investigations, or interventions required by the Council in relation to the Company's activities during the 2019-2020 period. This table presents details of all events that required further investigation or intervention regardless of whether these were found to be compliant or not.

In relation to the 2019-2020 period, the Company was still to provide additional information required for the DRP report submitted on 5 April 2019. Following review of the report it was found to not fully meet the requirements of condition 13(c) and 13(d) of Consent 2039-4.1. The missing information from the report required the Company to provide options for reducing DRP levels in their discharge and the feasibility of implementing the reduction options. The Company were contacted on 15 May 2019, following a meeting which took place on 14 May 2019, and asked to provide the additional information to fully meet the consent requirement. The information was provided on 19 February 2021.

The annual report summarising the Company's water conservation measures in compliance with condition 6 of Consent 5437-3.1 required for submission by 31 May each year was provided late. The Company were contacted to provide an explanation following the missed deadline and requested an extension to their submission date. The delay in submission was a result of unforeseen disruptions at the plant caused by the COVID pandemic shutdown. The explanation was accepted and the report was submitted on 28 July 2020.

The contingency plan that details measures and procedures to be undertaken in the event of a pipeline failure under Condition 2 of Consent 5739-2 has not been received. The Company were contacted and reminded of their obligations and agreed to submit the report as soon as practicable. At the time of writing this report the contingency plan was still outstanding.

The administrative compliance evaluation remains at 'requires improvement' to reflect the minor noncompliances.

Date	Details	Compliant (Y/N)	Enforcement Action Taken?	Outcome
15/05/2019	The DRP report received on 5 April 2019 did not fully meet the requirements of Condition 13 of Consent 2039-4.1	Ν	Not required as the Company have proactively reduced the volume of wastewater discharged to the river	The additional information required was submitted 19 February 2021
19/06/2020	Annual report required by 31 May each year under Consent 5437-3.1 was provided late	N	Company were contacted to provide an explanation.	Report was provided on 28 July 2020
17/02/2020	The contingency report required by condition 2 of consent 5739-2 has not been provided	Ν	The Company were contacted and agreed to submit the plan as soon as practicable	The Plan has not yet been received and the situation remains active

Table 25 Incidents, investigations, and interventions summary table

3 Discussion

3.1 Discussion of site performance

Inspections

Quarterly inspections of the site were undertaken by a Council Officer to assess compliance with consent conditions. During the inspections the site was found to be tidy and being well managed.

Surface water abstraction

During the monitoring year, the Company met the abstraction rate limits of their surface water abstraction consent.

Discharge to water

In general, discharges to water were compliant with consent conditions.

DRP concentrations recorded in sites monitored downstream of the Company's discharge were significantly higher than those monitored upstream. No measurable impacts on the macroinvertebrate communities were observed downstream of the site during either biomonitoring survey. Stormwater sampling was undertaken as part of the surface water sampling programme.

Discharge to air

For the discharge to air, compliance with consent conditions was achieved. Inspection of the site and odour surveys were carried out by the consent holder and Council's officers. No complaints were received from the public.

Discharge to land

For the discharge to land, the disposal of treated wastewater was generally well managed. Sampling undertaken reported no observable significant changes in groundwater or surface water quality during the period under review. Compliance with consent conditions was achieved with the following exception.

Historical data indicate there may be some long term effects on groundwater and shallow surface water quality over time as a result of irrigation of effluent to land. This is discussed further in the next section. The Company have improved the management of nitrogen by the removal of blood off-site for disposal resulting in reduced loading to the paddocks being irrigated. Due to the slow movement of groundwater it may be several years before an improvement in nitrogen concentrations can be seen.

Provision of data

In regard to administrative performance, some issues were identified in respect of the timely provision and or content of reports as summarised below:

- The additional information required for the report investigating DRP levels under Condition 13 of Consent 2039-4.1 has not yet been submitted;
- The contingency plan required by condition 2 of consent 5739-2 issued 2 May 2017, has not yet been submitted for review; and
- The report required under Condition 8 of Consent 5437-3.1 was submitted late.

3.2 Environmental effects of exercise of consents

Surface water abstraction

During the October 2019 to September 2020 monitoring year 256,204 m³ of water use on-site was sourced from the Waingongoro River under consent 5437-4 and 173,942 m³ was sourced from the Eltham municipal water supply. There were no recorded or observable impacts to the river as a result of the abstraction and all relevant conditions were complied with.

Discharge to water

The results of December 2019 (spring) and February 2020 (summer) macroinvertebrate surveys indicated that the discharge of treated wastewater and uncontaminated stormwater discharges from the Company's site had not had any detrimental effect on the macroinvertebrate communities of the Waingongoro River. beyond consented limits. No observable impacts were noted during inspection and all prescribed surface water quality limits were met.

DRP concentrations recorded in sites monitored downstream of the Company's discharge are significantly higher than those monitored upstream. The DRP concentrations recorded downstream of the discharge during low flow sampling were significantly higher than those recorded during high flows. To date increased concentrations downstream do not appear to have had any detrimental effects on macroinvertebrate communities.

Discharge to air

Some slight occasional wafts of odour were reported during some of the weekly inspections undertaken by the Company. These events did not result in objectionable or offensive odours beyond the site boundary. No complaints were received by the Council from the public regarding any odours or emissions to air.

Discharge to land

Groundwater results remained relatively stable in all bores during the period under review. However, historical data since 2001 indicates that nitrate concentrations have increased significantly in some bores and at one surface water monitoring site over time. The historical data indicates there may be some long term effects on groundwater and shallow surface water quality over time as a result of irrigation of effluent to land. Five of the bores currently exhibit nitrate concentrations that exceed the New Zealand guidelines for nitrate in drinking water. The impacts appear to be localised to the centre of the irrigated area and due to the slow movement of groundwater are not expected to be affecting groundwater at any significant distance beyond the site boundaries at this stage. To alleviate the impacts on groundwater at the site the Company have plans to commence irrigation at Paulwell Farm under Consent 5736-2.

3.3 Evaluation of performance

A tabular summary of the consent holder's compliance record for the year under review is set out in Table 26 to Table 33. A summary of the consent holder's compliance record from 2014 to date is set out in Table 34 for comparison.

Table 26 Summary of performance for consent 1968-4

	Condition requirement	Means of monitoring during period under review	Compliance achieved?
1.	Adopt best practicable option	Site inspection – checking that standard operating procedures to achieve compliance with conditions are followed	Yes
2.	Limit on catchment area	Site inspection	Yes
3.	Concentration limits upon potential contaminants in discharge	Stormwater sampling	Yes
4.	Controls on effect of discharge in receiving water	Inspection, river sampling and bio-monitoring	Yes
5.	Maintenance of contingency plan	Receipt and certification of Plan. Plan received, approved 11 September 2008. Updated Plan received 12 February 2015	Yes
6.	Maintenance of stormwater management plan	Receipt and certification of Plan. Plan received, approved 11 September 2008. Updated Plan received 12 February 2015	Yes
7.	Consultation over significant proposed changes	Liaison during visits. No significant changes undertaken during year	N/A
8.	Optional review provision re environmental effects	Option not available. Next review date June 2023	N/A
		performance in respect of this consent performance in respect of this consent	High High

Table 27 Summary of performance for consent 2039-4.1

Pu	Purpose: To discharge treated wastewater into the Waingongoro River					
	Condition requirement	Means of monitoring during period under review	Compliance achieved?			
1.	Limits of discharge rates and volumes	Inspections of data and discharge point inspections	Yes			
2.	Concentration limits upon potential contaminants in discharge	Chemical sampling and biomonitoring	Yes			
3.	Notification of significant proposed changes	Inspections and receipt of notification. No significant changes undertaken during year	Yes			
4.	Installation of meter and datalogger	Inspection and receipt of data	Yes			
5.	Provision of records	Records received	Yes			

	Condition requirement	Means of monitoring during period under review	Compliance achieved?
6.	Activities to be exercised in accordance with a management plan	Inspections and liaison and receipt of Company reports	Yes
7.	Review and update of management plan	Plan received by Council and approved in 1997. Most recent update Sept 2003 approved by Council	Yes
8.	Option for review of wastewater plan	No review sought by either Council or Company. Not requested	N/A
9.	Plan to be implemented	Inspections and liaison and receipt of Company reports	Yes
10.	Designated staff member	Officer introduced to Council	Yes
11.	Adopt the best practical option (bpo)	Review of management plan and inspections	Yes
12.	Donation to Taranaki Tree Trust	Confirmation with Council finance department that donation received	Yes
13.	Provide a report investigating dissolved reactive phosphorus DRP	Receipt of report	No - report was received but does not meet all requirements
14.	Optional review following receipt of DRP report	Review of report	N/A
15.	Optional review provision re environmental effects	Next consideration June 2023	N/A
this	erall assessment of consent compli consent erall assessment of administrative p	High Improvement required	

Table 28 Summary of performance for consent 4644-3

Pu	Purpose: To discharge emissions into the air arising from meat processing and associate activities					
	Condition requirement	Means of monitoring during period under review	Compliance achieved?			
1.	Discharge to take place from authorised area	Inspection by Council	Yes			
2.	Discharge to take place as described in application	Inspection by Council	Yes			
3.	Consultation over significant proposed changes	On-going liaison. No significant changes undertaken during year	N/A			
4.	Adopt best practicable option (bpo) to prevent or minimise adverse effects	Liaison with Company and inspection by Council	Yes			

Purpose: To discharge emissions into the air arising from meat processing and associate activities					
Condition requirement	review	Compliance achieved?			
Minimise emissions and effects by most appropriate equipment and operational controls	Inspection by Council	Yes			
No offensive or objectionable odour beyond boundary	Odour surveys by both Company and Council, and keeping of complaints record	Yes			
Provision of air quality management plan	Plan received by Council and approved in 1997. Most recent update received 11 February 2015	Yes			
Optional review provision re environmental effects	Option not available. Next review date 1 June 2023.	N/A			
	High High				
	Condition requirement Minimise emissions and effects by most appropriate equipment and operational controls No offensive or objectionable odour beyond boundary Provision of air quality management plan Optional review provision re environmental effects erall assessment of environmental p	Condition requirementMeans of monitoring during period under reviewMinimise emissions and effects by most appropriate equipment and operational controlsInspection by CouncilNo offensive or objectionable odour beyond boundaryOdour surveys by both Company and Council, and keeping of complaints recordProvision of air quality management planPlan received by Council and approved in 1997. Most recent update received 11 February 2015Optional review provision reOption not available. Next review date 1 June			

Table 29 Summary of performance for consent 5437-3.1

Pur	rpose: To take and use water from	the Waingongoro River for use in a meat processing	plant
	Condition requirement	Means of monitoring during period under review	Compliance achieved?
1.	Limit on maximum abstraction rate	Continuous flow metering by consent holder	Yes
2.	Installation of flow meter and provision of records	Inspection, review of data	Yes
3.	Certification of flow meter	Receipt of certification. (Provided 17 November 2019)	Yes
4.	Reporting of monitoring equipment faults	Inspection, receipt of reports	Yes
5.	Access to metering system	Inspection	Yes
6.	Formatting of records	Inspection, and review of data received	Yes
7.	Adopt best practicable option for conservation of water	Site inspection – checking that standard operating procedures to achieve compliance with conditions are followed	Yes
8.	Annual report on water use and recycling	Receipt of waste minimisation report within the Company's annual report	Yes
9.	Intake screened and designed to protect fish	Inspection	Yes
10.	Intake modifications not to affect juvenile fish	Inspection	N/A
11.	Donation to Council for riparian protection	Confirmation with Council finance dept. that donation received	Yes
12.	Optional review provision re environmental effects	Next review date June 2023	Yes

Purpose: To take and use water from the Wai ۰.

Purpose: To take and use water from the Waingongoro River for use in a meat processing plant				
Condition requirement	Means of monitoring during period under review	Compliance achieved?		
Overall assessment of environmental p	High			
Overall assessment of administrative p	High			

Table 30 Summary of performance for consent 5569-1

Purpose: To discharge up to 3500 cubic/metres/day of treated wastewater from meat processing and associated activities by irrigation onto and into land, and to discharge emissions into the air in the vicinity of various unnamed tributaries of the Waingongoro River

	Condition requirement	Means of monitoring during period under review	Compliance achieved?
1.	Operational within 12 months of issue	Irrigation commenced January 2001	N/A
2.	Provision of spray irrigation management plan	Plan received by Council and approved in 2001. Most recent update received 6 September 2019	Yes
3.	Plan to be followed	Liaison, inspections and provision of monitoring reports	Yes
4.	Optional review of management plan	Updated plan requested and received by Council	Yes
5.	Designated staff member	Part of Company Technical Manager's job description	Yes
6.	Prohibition of untreated blood	Inspections	Yes
7.	No offensive or objectionable odour beyond boundary	Inspections and complaint register	Yes
8.	No spray drift beyond boundary	Inspections, and complaint register	Yes
9.	Biosolids/sludge from aerobic ponds only	Inspections. No bio-solids/sludge discharged on Stuart Road property	N/A
10.	Limit on sodium adsorption ratio	Chemical monitoring	Yes
11.	Prohibition of ponding and run- off	Inspections	Yes
12.	Spray buffer zones	Inspections	Yes
13.	Limit on nitrogen application rate to 300 kg/ha/year	Monitoring by Company and data review by Council.	Yes
14.	Provisions for contamination of groundwater or water supply	Monitoring by Council	No, nitrate increasing over time
15.	Maintenance of monitoring bores	Inspection and sampling	Yes
16.	Baseline and operational monitoring	Soil, herbage and water quality sampling by the Company	Yes

Purpose: To discharge up to 3500 cubic/metres/day of treated wastewater from meat processing and associated activities by irrigation onto and into land, and to discharge emissions into the air in the vicinity of various unnamed tributaries of the Waingongoro River

Condition requirement	Means of monitoring during period under review	Compliance achieved?	
17. Optional review provision for operational requirements Not sought by Company		N/A	
 Optional review provision to assess design of treatment/disposal system 	Option no longer available	N/A	
19. Optional review provision re environmental effects	Options no longer available. Consent expires June 2026	N/A	
Overall assessment of environmental	Good		
Overall assessment of administrative performance in respect of this consent High			

Table 31 Summary of performance for consent 5736-2

Purpose: To discharge treated wastewater from meat processing and associated activities by irrigation onto and into land, and to discharge the associated emissions into the air at or about (NZTM) 1708468E-5634921N

	Condition requirement	Means of monitoring during period under review	Compliance achieved?
1.	Discharge only from pond 6 or 7	Inspection by Council	N/A
2.	No offensive or objectionable odour beyond boundary	Inspections and complaint register	N/A
3.	No spray drift beyond boundary	Inspections, and complaint register	N/A
4.	Limit on sodium adsorption ratio	Chemical monitoring	N/A
5.	Prohibition of ponding and run-off	Inspection and complaint register	N/A
6.	Spray buffer zones	Inspection by Council	N/A
7.	Limit on Nitrogen application rate	Monitoring by Company and data review by Council	N/A
8.	Provisions for contamination of groundwater or water supply	No local groundwater use downslope, no contamination of roof water	N/A
9.	Provision of wastewater irrigation management plan	Plan for disposal of bio-solids produced August 2005	N/A
10.	Review of plan following a request from the Council	Receipt and review of plan	N/A
11.	Plan to be provided to third parties for review		N/A

Purpose: To discharge treated wastewater from meat processing and associated activities by irrigation onto and into land, and to discharge the associated emissions into the air at or about (NZTM) 1708468E-5634921N

Condition requirement	Means of monitoring during period under review	Compliance achieved?	
12. Designated staff member	Part of Company Technical Manager's job description	Yes	
 Adopt best practicable optio (bpo) to prevent or minimise adverse effects 		N/A	
14. Maintenance of monitoring bores	Bores not installed as consent not exercised, other than bio-solids disposal in Sept/Oct 2005	N/A	
15. Monitoring of surface waters to be undertaken downstream	Chemical and microbiological monitoring by Council	N/A	
16. Baseline and operational monitoring of herbage, soil and water	Water monitoring by Council and soil/herbage monitoring by Company	N/A	
17. Annual report on consent compliance	Receipt of annual report	N/A	
18. Optional review provision re environmental effects	Next review date June 2023	N/A	
Overall assessment of environmental performance in respect of this consent Overall assessment of administrative performance in respect of this consent			

Table 32 Summary of performance for consent 5739-2

Pui	Purpose: To erect, place and maintain a pipeline under the bed of the Waingongoro River				
Condition requirement Means of r		Means of monitoring during period under review	Compliance achieved?		
1.	Requirement if changes to structure required	Receipt of notification	N/A		
2.	Maintain and review Contingency Plan for pipeline failure	Receipt of Contingency Plan	No- not yet received		
3.	Requirement for maintenance of structure	Inspection of structure	Yes		
4. Optional review provision re environmental effects Next review data June 2023 N/A					
	Overall assessment of environmental performance in respect of this consentHighOverall assessment of administrative performance in respect of this consentGood				

Table 33 Summary of performance for consent 6455-1

	Condition requirement	Means of monitoring during period under review	Compliance achieved?
1.	Adopt best practicable option (bpo) to avoid or minimise adverse effects	Liaison with Company and inspection of structure	Yes
2.	Construction and maintenance in accordance with documentation	Inspection by Council	Yes
3.	Notification prior to and after works	Notifications given 17 and 30 April 2007	Yes
4.	Timing of maintenance works	Liaison with Company and inspection	Yes
5.	Riverbed disturbance and reinstatement	Inspection by Council	Yes
6.	Lapse of consent if not exercised	Consent exercised	N/A
7.	Optional review provision re environmental effects	Option not available. Consent expires June 2023	N/A
Overall assessment of environmental performance in respect of this consent			High
Ov	erall assessment of administrative pe	erformance in respect of this consent	High

Table 34 Evaluation of environmental performance since 2014

Year	Consent no	High	Good	Improvement required	Poor
	1968-4	1	-	-	-
	2039-4.1	1	-	-	-
	4644-3	1	-	_	-
2010 2020	5437-3.1	1	-	-	-
2019-2020	5569-1	-	1	_	-
	5736-2	Not exercised			
	5739-2	1	-	-	-
	6455-1	1	-	_	-
	1968-4	1	-	_	-
	2039-4.1	-	-	1	-
	4644-3	1	-	_	-
2018-2019	5437-3.1	1	-	-	-
	5569-1	-	1	-	-
	5736-2	Not exercised			
	5739-2	1	-	-	-

Year	Consent no	High	Good	Improvement required	Poor	
	6455-1	1	-	-	-	
	1968-4	1	-	-	-	
	2039-4.1	1	-	-	-	
	4644-3	1	-	-	-	
	5437-3.1	1	-	-	-	
2017-2018	5569-1	-	-	1	-	
	5604-1	Consent no longer required				
	5736-2		Not	t exercised		
	5739-2	1	-	-	-	
	6455-1	1	-	-	-	
	1968-4	-	1	-	-	
	2039-4	1	-	-	-	
	4644-3	1	-	-	-	
	5437-3	1	-	-	-	
	5569-1	-	-	1	-	
2016-2017	5604-1	1	-	-	-	
	5736-2	Not exercised				
	5739-1	1	-	-	-	
	5739-2	1	-	-	-	
	6455-1	1	-	-	-	
	7487-1	Lapsed 30 September 2015				
	1968-4	1	-	-	-	
	2039-4	1	-	-	-	
	4644-2	1	-	-	-	
	4644-3	1	-	-	-	
	5437-3	-	1	-	-	
2015-2016	5569-1	-	-	1	-	
	5604-1	-	1	-	-	
	5736-2		Not	t exercised		
	5739-1	1	-	-	-	
	6455-1	1	-	-	-	
	7487-1		Lapsed 30	September 2015		
	1968-4	1	-	-	-	
	2039-4	1	-	-	-	
2014-2015	4644-3	1	-	-	-	
	5437-3	1	-	-	-	

Year	Consent no	High	Good	Improvement required	Poor
	5569-1	-	1	-	-
	5604-1	1	-	-	-
	5736-2		No	t exercised	
	5739-1	1	-	-	-
	6455-1	1	-	-	-
	7487-1		No	t exercised	
Totals		37	6	3	0

During the year, the Company demonstrated a good level of environmental performance while an improvement is required in their administrative performance with the resource consents as defined in Section 1.1.4. There are some issues in the supply of reporting in a timely manner and some improvement required under consent 5569-1 in environmental performance, relating to nitrate concentrations in groundwater.

Since 2014 the Company has generally maintained either a good or high level of environmental and administrative performance with resource consents.

3.4 Recommendations from the 2018-2019 Annual Report

- 1. THAT monitoring of water abstraction and discharges in relation to the meat processing plant of ANZCO Foods Eltham Ltd in the 2019-2020 year continue at the same level as in 2018-2019.
- 2. THAT the DRP report provided under condition 13 of Consent 2039-4.1 be updated to include the following requirements;
 - Options for further reducing DRP levels; and
 - The feasibility of implementing DRP reduction options.
- 3. THAT the contingency report required by condition 2 of consent 5739-2 be submitted for review.

The recommendations above were only partially implemented during the period under review. The recommendations not yet implemented have been included in the recommendations for the 2020-2021 programme.

3.5 Alterations to monitoring programmes for 2020-2021

In designing and implementing the monitoring programmes for air/water discharges in the region, the Council has taken into account:

- the extent of information already made available through monitoring or other means to date;
- its relevance under the RMA;
- the Council's obligations to monitor consented activities and their effects under the RMA;
- the record of administrative and environmental performances of the consent holder; and
- reporting to the regional community.

The Council also takes into account the scope of assessments required at the time of renewal of permits, and the need to maintain a sound understanding of industrial processes within Taranaki exercising resource consents.

It is proposed that for 2020-2021:

- 1. THAT monitoring of water abstraction and discharges in relation to the meat processing plant of ANZCO Foods Eltham Ltd in the 2020-2021 year continue at the same level as in 2019-2020.
- 2. THAT the DRP report provided under condition 13 of Consent 2039-4.1 be updated to include the following requirements:
 - Options for further reducing DRP levels; and
 - The feasibility of implementing DRP reduction options.
- 3. THAT the contingency report required by condition 2 of consent 5739-2 be submitted for review.

Recommendations to this effect are attached to this report.

It should be noted that the proposed programme represents a reasonable and risk-based level of monitoring for the site(s) in question. The Council reserves the right to subsequently adjust the programme from that initially prepared, should the need arise if potential or actual non-compliance is determined at any time during 2020-2021.

4 Recommendations

- 1. THAT monitoring of water abstraction and discharges in relation to the meat processing plant of ANZCO Foods Eltham Ltd in the 2020-2021 year continue at the same level as in 2019-2020.
- 2. THAT the DRP report provided under condition 13 of Consent 2039-4.1 be updated to include the following requirements:
 - Options for further reducing DRP levels; and
 - The feasibility of implementing DRP reduction options.
- 3. THAT the contingency report required by condition 2 of consent 5739-2 be submitted for review.

Glossary of common terms and abbreviations

The following abbreviations and terms may be used within this report:

Biomonitoring	Assessing the health of the environment using aquatic organisms.
BOD	Biochemical oxygen demand. A measure of the presence of degradable organic matter, taking into account the biological conversion of ammonia to nitrate.
BODF	Biochemical oxygen demand of a filtered sample.
Bund	A wall around a tank to contain its contents in the case of a leak.
CBOD	Carbonaceous biochemical oxygen demand. A measure of the presence of degradable organic matter, excluding the biological conversion of ammonia to nitrate.
cfu	Colony forming units. A measure of the concentration of bacteria usually expressed as per 100 millilitre sample.
COD	Chemical oxygen demand. A measure of the oxygen required to oxidise all matter in a sample by chemical reaction.
Conductivity	Conductivity, an indication of the level of dissolved salts in a sample, usually measured at 25°C and expressed in μ S/cm.
DCAD	Dietary cation-anion difference. Calculated by adding together the milliequivalents of dietary cations (sodium + potassium) and subtracting the sum of the milliequivalents of dietary anions (chloride + sulfur).
DO	Dissolved oxygen.
DRP	Dissolved reactive phosphorus.
E.coli	Escherichia coli, an indicator of the possible presence of faecal material and pathological micro-organisms. Usually expressed as colony forming units per 100 millilitre sample.
Ent	Enterococci, an indicator of the possible presence of faecal material and pathological micro-organisms. Usually expressed as colony forming units per 100 millilitre of sample.
F	Fluoride.
FC	Faecal coliforms, an indicator of the possible presence of faecal material and pathological micro-organisms. Usually expressed as colony forming units per 100 millilitre sample.
Fresh	Elevated flow in a stream, such as after heavy rainfall.
g/m²/day	grams/metre²/day.
g/m³	Grams per cubic metre, and equivalent to milligrams per litre (mg/L). In water, this is also equivalent to parts per million (ppm), but the same does not apply to gaseous mixtures.
Incident	An event that is alleged or is found to have occurred that may have actual or potential environmental consequences or may involve non-compliance with a consent or rule in a regional plan. Registration of an incident by the Council does not automatically mean such an outcome had actually occurred.
Intervention	Action/s taken by Council to instruct or direct actions be taken to avoid or reduce the likelihood of an incident occurring.
Investigation	Action taken by Council to establish what were the circumstances/events surrounding an incident including any allegations of an incident.

Incident Register	The Incident Register contains a list of events recorded by the Council on the basis that they may have the potential or actual environmental consequences that may represent a breach of a consent or provision in a Regional Plan.
L/s	Litres per second.
M ³	Cubic Metres.
MCI	Macroinvertebrate community index; a numerical indication of the state of biological life in a stream that takes into account the sensitivity of the taxa present to organic pollution in stony habitats.
mS/m	Millisiemens per metre.
Mixing zone	The zone below a discharge point where the discharge is not fully mixed with the receiving environment. For a stream, conventionally taken as a length equivalent to 7 times the width of the stream at the discharge point.
NH ₄	Ammonium, normally expressed in terms of the mass of nitrogen (N).
NH ₃	Unionised ammonia, normally expressed in terms of the mass of nitrogen (N).
NNN	Nitrate and nitrate combined, expressed in terms of the mass of nitrogen (N).
NO ₃	Nitrate, normally expressed in terms of the mass of nitrogen (N).
NTU	Nephelometric Turbidity Unit, a measure of the turbidity of water.
O&G	Oil and grease, defined as anything that will dissolve into a particular organic solvent (e.g. hexane). May include both animal material (fats) and mineral matter (hydrocarbons).
$PM_{10}, PM_{2.5}, PM_{1.0}$	Relatively fine airborne particles (less than 10 or 2.5 or 1.0 micrometre diameter, respectively).
рН	A numerical system for measuring acidity in solutions, with 7 as neutral. Numbers lower than 7 are increasingly acidic and higher than 7 are increasingly alkaline. The scale is logarithmic i.e. a change of 1 represents a ten-fold change in strength. For example, a pH of 4 is ten times more acidic than a pH of 5.
Physicochemical	Measurement of both physical properties (e.g. temperature, clarity, density) and chemical determinants (e.g. metals and nutrients) to characterise the state of an environment.
Resource consent	Refer Section 87 of the RMA. Resource consents include land use consents (refer Sections 9 and 13 of the RMA), coastal permits (Sections 12, 14 and 15), water permits (Section 14) and discharge permits (Section 15).
RMA	Resource Management Act 1991 and including all subsequent amendments.
SS	Suspended solids.
SQMCI	Semi quantitative macroinvertebrate community index.
Temp	Temperature, measured in °C (degrees Celsius).
Turb	Turbidity, expressed in NTU.
UI	Unauthorised Incident.
μS/cm	Microsiemens per centimetre.

For further information on analytical methods, contact a Science Services Manager.

Bibliography and references

Anzco Foods Ltd (2020) Water Use Report 2018/19 Season. Frodo id#2572826

- Ministry of Health 2008, Drinking-Water Standards for New Zealand 2005 (Revised 2008) Wellington: Ministry of Health.
- Ministry for the Environment and Ministry of Health (2003), Microbiological Water Quality Guidelines for Marine and Freshwater Recreational Areas. June 2003.
- Ministry for the Environment. 2018. Best Practice Guidelines for Compliance, Monitoring and Enforcement under the Resource Management Act 1991. Wellington: Ministry for the Environment.
- Taranaki Regional Council (2020), *Biomonitoring of the Waingongoro River in relation to ANZCO Eltham Ltd* wastes discharges February 2020. Report DS134. FRODO id. 2550611.
- Taranaki Regional Council (2020), *Biomonitoring of the Waingongoro River in relation to ANZCO Eltham Ltd* wastes discharges December 2019. Report DS127. FRODO id. 2495002.
- Taranaki Regional Council (2019), *Riverlands Eltham Ltd Consents Monitoring Annual Report 2017-2018*, Technical Report 201-95. FRODO id. 2179185.
- Taranaki Regional Council (2018), *Riverlands Eltham Ltd Consents Monitoring Annual Report 2016-2017*, Technical Report 2017-93. FRODO id. 1956451.
- Taranaki Regional Council (2017), *Riverlands Eltham Ltd Consents Monitoring Annual Report 2015-2016*, Technical Report 2016-53.
- Taranaki Regional Council (2015), *Riverlands Eltham Ltd Consents Monitoring Annual Report 2014-2015*, Technical Report 2015-117.
- Taranaki Regional Council (2014), *Riverlands Eltham Ltd Consents Monitoring Annual Report 2012-2014*, Technical Report 2014-86. FRODO id. 1429633
- Taranaki Regional Council (2012), *Riverlands Eltham Ltd Consents Monitoring Annual Report 2010-2012*, Technical Report 2012-98.
- Taranaki Regional Council (2010), *Riverlands Eltham Ltd Consents Monitoring Annual Report 2009-2010*, Technical Report 2010-113.
- Taranaki Regional Council (2009), *Riverlands Eltham Ltd Consents Monitoring Annual Report 2008-2009*, Technical Report 2009-110.
- Taranaki Regional Council (2008), *Riverlands Eltham Ltd Consents Monitoring Annual Report 2007-2008*, Technical Report 2008-101.
- Taranaki Regional Council (2007), *Riverlands Eltham Ltd Consents Monitoring Biennial Report 2005-2007*, Technical Report 2007-116.
- Taranaki Regional Council (2005), *Riverlands Eltham Ltd Consents Monitoring Annual Report 2004-2005*, Technical Report 2005-111.
- Taranaki Regional Council (2004), *Riverlands Eltham Ltd Consents Monitoring Annual Report 2003-2004*, Technical Report 2004-106.
- Taranaki Regional Council (2003), *Riverlands Eltham Ltd Consents Monitoring Annual Report 2002-2003*, Technical Report 2003-93.
- Taranaki Regional Council (2002), *Riverlands Eltham Ltd Consents Monitoring Annual Report 2001-2002*, Technical Report 2002-85.

- Taranaki Regional Council (2001), *Riverlands Eltham Ltd Consents Monitoring Annual Report 2000-2001*, Technical Report 2001-72.
- Taranaki Regional Council (2000), *Riverlands Eltham Ltd Consents Monitoring Annual Report 1999-2000,* Technical Report 2000-64.
- Taranaki Regional Council (1999), *Riverlands Eltham Ltd Consents Monitoring Annual Report 1998-99,* Technical Report 99-100.
- Taranaki Regional Council (1998), *Riverlands Eltham Ltd Consents Monitoring Annual Report 1997-98,* Technical Report 98-101.
- Taranaki Regional Council (1997), *Riverlands Eltham Ltd Consents Monitoring Annual Report 1996-97*, Technical Report 97-104.
- Taranaki Regional Council (1996), *Riverlands Eltham Ltd Consents Monitoring Annual Report 1995/96*, Technical Report 96-68.
- Taranaki Regional Council (1995), *Riverlands Eltham Ltd Consents Monitoring Annual Report 1994-95*, Technical Report 95-6.
- Taranaki Regional Council (1994), *Riverlands Eltham Ltd Monitoring Annual Report 1993/94*, Technical Report 94-12.
- Taranaki Regional Council (1993), *Riverlands Eltham Ltd Monitoring Annual Report 1992/93*, Technical Report 93-11.
- Taranaki Regional Council (1992), *Riverlands Eltham Ltd Monitoring Annual Report 1991/92*, Technical Report 92-22.
- Taranaki Regional Council (1991), *Riverlands Eltham Ltd Monitoring Annual Report 1990/91*, Technical Report 91-36.

Appendix I

Resource consents held by ANZCO Foods Eltham Ltd

(For a copy of the signed resource consent please contact the TRC Consents department)

Water abstraction permits

Section 14 of the RMA stipulates that no person may take, use, dam or divert any water, unless the activity is expressly allowed for by a resource consent or a rule in a regional plan, or it falls within some particular categories set out in Section 14. Permits authorising the abstraction of water are issued by the Council under Section 87(d) of the RMA.

Water discharge permits

Section 15(1)(a) of the RMA stipulates that no person may discharge any contaminant into water, unless the activity is expressly allowed for by a resource consent or a rule in a regional plan, or by national regulations. Permits authorising discharges to water are issued by the Council under Section 87(e) of the RMA.

Air discharge permits

Section 15(1)(c) of the RMA stipulates that no person may discharge any contaminant from any industrial or trade premises into air, unless the activity is expressly allowed for by a resource consent, a rule in a regional plan, or by national regulations. Permits authorising discharges to air are issued by the Council under Section 87(e) of the RMA.

Discharges of wastes to land

Sections 15(1)(b) and (d) of the RMA stipulate that no person may discharge any contaminant onto land if it may then enter water, or from any industrial or trade premises onto land under any circumstances, unless the activity is expressly allowed for by a resource consent, a rule in a regional plan, or by national regulations. Permits authorising the discharge of wastes to land are issued by the Council under Section 87(e) of the RMA.

Land use permits

Section 13(1)(a) of the RMA stipulates that no person may in relation to the bed of any lake or river use, erect, reconstruct, place, alter, extend, remove, or demolish any structure or part of any structure in, on, under, or over the bed, unless the activity is expressly allowed for by a resource consent, a rule in a regional plan, or by national regulations. Land use permits are issued by the Council under Section 87(a) of the RMA.

Coastal permits

Section 12(1)(b) of the RMA stipulates that no person may erect, reconstruct, place, alter, extend, remove, or demolish any structure that is fixed in, on, under, or over any foreshore or seabed, unless the activity is expressly allowed for by a resource consent, a rule in a regional plan, or by national regulations. Coastal permits are issued by the Council under Section 87(c) of the RMA.

Discharge Permit Pursuant to the Resource Management Act 1991 a resource consent is hereby granted by the Taranaki Regional Council

Name of	Riverlands Eltham Limited
Consent Holder:	P O Box 124
	ELTHAM 4353

- Decision Date: 9 July 2012
- Commencement 9 July 2012 Date:

Conditions of Consent

- Consent Granted: To discharge stormwater from various locations at a meat processing plant site into the Waingongoro River at or about (NZTM) 1710920E-5634567N
- Expiry Date: 1 June 2029
- Review Date(s): June 2017, June 2023, and/or within 3 months of receiving notification under special condition 7
- Site Location: London Street, Eltham
- Legal Description: Lot 1 DP 11593 [Discharge source & site]
- Catchment: Waingongoro

General condition

a. The consent holder shall pay to the Taranaki Regional Council [the Council] all the administration, monitoring and supervision costs of this consent, fixed in accordance to section 36 of the Resource Management Act.

Special conditions

- 1. The consent holder shall at all times adopt the best practicable option, as defined in section 2 of the Resource Management Act 1991, to prevent or minimise any adverse effects on the environment from the exercise of this consent.
- 2. The stormwater discharged shall be from a catchment area not exceeding 1.8 hectares
- 3. Constituents of the discharge shall meet the standards shown in the following table.

<u>Constituent</u>	Standard
рН	Within the range 6.0 to 10
suspended solids	Concentration not greater than 100 gm ⁻³
oil and grease	Concentration not greater than 15 gm ⁻³

This condition shall apply before entry of the treated stormwater into the receiving waters at a designated sampling point approved by the Chief Executive, Taranaki Regional Council.

- 4. After allowing for reasonable mixing, within a mixing zone extending 20 metres downstream of the discharge point, the discharge shall not, either by itself or in combination with other discharges, give rise to any or all of the following effects in the receiving water:
 - a) the production of any conspicuous oil or grease films, scums or foams, or floatable or suspended materials;
 - b) any conspicuous change in the colour or visual clarity;
 - c) any emission of objectionable odour;
 - d) the rendering of fresh water unsuitable for consumption by farm animals;
 - e) any significant adverse effects on aquatic life.
- 5. The consent holder shall maintain a contingency plan that details measures and procedures to be undertaken to prevent spillage or any discharge of contaminants not authorised by this consent. The contingency plan shall be followed in the event of a spill or unauthorised discharge and shall be certified by the Chief Executive, Taranaki Regional Council as being adequate to avoid, remedy or mitigate the environmental effects of such a spillage or discharge.
- 6. The consent holder shall maintain a stormwater management plan that documents how the site is to be managed to minimise the contaminants that become entrained in the stormwater. This plan shall be followed at all times, shall be certified by the Chief Executive, Taranaki Regional Council, and shall include but not necessarily be limited to:

- a) the loading and unloading of materials;
- b) maintenance of conveyance systems;
- c) general housekeeping; and
- d) management of the interceptor system.

A Stormwater Management Plan template is available in the Environment section of the Taranaki Regional Council's web site <u>www.trc.govt.nz</u>.

- 7. The consent holder shall notify the Chief Executive, Taranaki Regional Council, prior to making any changes to the processes or operations undertaken at the site, or the chemicals used or stored on site, that could alter the nature of the discharge. Any such change shall then only occur following receipt of any necessary approval under the Resource Management Act 1991. Notification shall include the consent number, a brief description of the activity consented and an assessment of the environmental effects of any changes, and be emailed to consents@trc.govt.nz.
- 8. In accordance with section 128 and section 129 of the Resource Management Act 1991, the Taranaki Regional Council may serve notice of its intention to review, amend, delete or add to the conditions of this resource consent by giving notice of review:
 - a) during the month of June 2017 and/or June 2023 and/or
 - b) within 3 months of receiving a notification under special condition 7 above;

for the purpose of ensuring that the conditions are adequate to deal with any adverse effects on the environment arising from the exercise of this resource consent, which were either not foreseen at the time the application was considered or which it was not appropriate to deal with at the time.

Signed at Stratford on 9 July 2012

For and on behalf of Taranaki Regional Council

Director-Resource Management

Discharge Permit Pursuant to the Resource Management Act 1991 a resource consent is hereby granted by the Taranaki Regional Council

Name of Consent Holder:	Riverlands Eltham Limited PO Box 124 Eltham 4353	
Decision Date (Review):	13 October 2017	
Commencement Date (Review):	13 October 2017	(Granted Date: 9 July 2012)

Conditions of Consent

Consent Granted:	To discharge treated wastewater into the Waingongoro River
Expiry Date:	1 June 2029
Review Date(s):	June 2023, June 2026
Site Location:	London Street, Eltham
Grid Reference (NZTM)	1710612E-5634427N
Catchment:	Waingongoro

General condition

a. The consent holder shall pay to the Taranaki Regional Council all the administration, monitoring and supervision costs of this consent, fixed in accordance with section 36 of the Resource Management Act 1991.

Special conditions

- 1. The discharge shall not exceed 3500 cubic metres per day and the rate of discharge shall not exceed 81 litres per second.
- 2. After allowing for reasonable mixing, within a mixing zone extending 100 metres downstream of the discharge point, the discharge shall not give rise to any of the following effects in the receiving water:
 - (a) a reduction in the dissolved oxygen concentration below 6 gm⁻³;
 - (b) the concentration of total (un-ionised and ionised) ammonia nitrogen as gm⁻³
 nitrogen exceeding the values given in Table 1 below for the corresponding pH;
 - (c) the concentration of filtered carbonaceous Biochemical Oxygen Demand (20 °C, 5day test) exceeding 2 gm⁻³;
 - (d) the production of any conspicuous oil or grease films, scums or foams, or floatable or suspended materials;
 - (e) any conspicuous change in the colour or visual clarity;
 - (f) any emission of objectionable odour;
 - (g) the rendering of fresh water unsuitable for consumption by farm animals;
 - (h) any significant adverse effects on aquatic life, habitats, or ecology; and
 - (i) a decrease in water clarity of greater than 33% as determined using the standard black disc measurement.
- 3. The consent holder shall advise the Taranaki Regional Council prior to making any change in the processes undertaken at the site which could significantly alter the nature of the discharge. The advice shall be given by emailing <u>consents@trc.govt.nz</u>.
- 4. Before exercising this consent the consent holder shall install, and thereafter maintain a meter and a datalogger at the site of discharge. The meter and datalogger shall be tamper-proof and shall measure and record the rate and volume of the discharge to an accuracy of \pm 5%, at intervals not exceeding 15 minutes. Records of the date, the time and the rate and volume the discharge, shall be made available to the Chief Executive, Taranaki Regional Council on request.
- 5. The records of water discharged shall:
 - a) be in a format that, in the opinion of the Chief Executive, Taranaki Regional Council, is suitable for auditing;
 - b) specifically record the water discharged as 'zero' when no water is discharged; and
 - c) be transmitted to the Taranaki Regional Council's computer system within two hours of being recorded.

- 6. Subject to the other conditions this consent, this consent shall be exercised in accordance with a 'Wastewater Disposal Management Plan' (the 'Management Plan') that has been approved by the Chief Executive, Taranaki Regional Council, acting in a certification capacity. The Management Plan shall detail the management of the discharge in combination with the land disposal authorised by consents 5569-1 and 5736-2 (Joblin Farm and Paulwell Farm), and the methods and procedures undertaken by the consent holder to ensure that the conditions of this consent are met and can be shown to be met. It shall address but not necessarily be limited to the following matters:
 - (a) monitoring the water quality and rate of the discharge;
 - (b) monitoring the water quality and flow in the receiving water;
 - (c) management of the wastewater treatment system;
 - (d) minimisation of phosphorous and nitrogen in the wastewater discharge and how this is being achieved;
 - (e) treatment and disposal of screenings and oxidation pond sludges;
 - (f) criteria for the use of spray irrigation or discharge to surface water;
 - (g) reporting on the exercise of the consent; and
 - (h) methods and procedures utilised to minimise the discharge to the Waingongoro River, and the effects of that discharge, and to maximise the discharge to land.
- 7. Within three months of the granting of this consent, the consent holder shall update and review the management plan required by condition 6 and resubmit the plan for certification by the Chief Executive, Taranaki Regional Council.
- 8. Within one months notice given by the Taranaki Regional Council, the consent holder shall review the management plan required by condition 6 and resubmit the plan for certification by the Chief Executive, Taranaki Regional Council.
- 9. A copy of any reviewed Plan, as per conditions 7 and 8, shall be provided to the Department of Conservation and Fish and Game New Zealand (Taranaki Region), for the Taranaki Regional Council to take into account any comments received (within a two week timeframe from when the Plan was provided).
- 10. The consent holder shall designate an officer with the necessary qualifications and/or experience to manage the wastewater system. The officer shall be regularly trained on the content and implementation of the wastewater disposal management plan, and shall be advised immediately of any revision or additions to the management plan.
- 11. The consent holder shall at all times adopt the best practicable option, as defined in section 2 of the Resource Management Act, to prevent or minimise any adverse effects on the environment from the exercise of this consent.
- 12. The consent holder shall mitigate the effects of the discharge by making annual payments of \$9000 (GST exclusive) to the Taranaki Regional Council as a financial contribution for the purpose of providing riparian planting and management in the Waingongoro River catchment excluding that area being irrigated under consent 5569. The amount to be paid shall be adjusted annually according to the consumer price index, or similar index, to account for the effects of inflation, and be made no later than 1 September each year.

- 13. Before 31 December 2013 the consent holder shall engage a suitably qualified independent person to prepare a report investigating Dissolved Reactive Phosphorus (DRP) in the discharge and options for reducing it. The report shall include, but not necessary be limited to:
 - (a) Details the DRP levels in the discharge and its potential environmental effect on the Waingongoro River;
 - (b) Benchmarking of DRP levels with other discharges of a similar nature;
 - (c) Options for further reducing DRP levels; and
 - (d) The feasibility of implementing DRP reduction options.
- 14. The Council may, pursuant to section 128 of the Resource Management Act 1991, review any or all of the conditions of this consent by giving notice of review within 60 days of receiving a report required by condition 13 for the purpose of requiring specific conditions to reduce the levels of Dissolved Reactive Phosphorus (DRP) in the discharge.
- 15. In accordance with section 128 and section 129 of the Resource Management Act 1991, the Taranaki Regional Council may serve notice of its intention to review, amend, delete or add to the conditions of this resource consent by giving notice of review during the month of June 2017 and/or June 2023 and/or June 2026 for the purposes of:
 - (a) ensuring that the conditions are adequate to deal with any adverse effects on the environment arising from the exercise of this resource consent, which were either not foreseen at the time the application was considered or which it was not appropriate to deal with at the time; and/or
 - (b) to require any data collected in accordance with the conditions of this consent to be transmitted directly to the Council's computer system, in a format suitable for providing a 'real time' record over the internet.

Signed at Stratford on 13 October 2017

For and on behalf of Taranaki Regional Council

A D McLay Director - Resource Management

pH of receiving water	Total Ammonia (gm ⁻³)	pH of receiving water	Total Ammonia (gm ^{.3})	pH of receiving water	Total Ammonia (gm⁻³)
		7.1	2.96	8.1	1.09
		7.2	2.81	8.2	0.935
		7.3	2.65	8.3	0.795
		7.4	2.47	8.4	0.673
6.5	3.48	7.5	2.28	8.5	0.568
6.6	3.42	7.6	2.07	8.6	0.480
6.7	3.36	7.7	1.87	8.7	0.406
6.8	3.28	7.8	1.66	8.8	0.345
6.9	3.19	7.9	1.46	8.9	0.295
7.0	3.08	8.0	1.27	9.0	0.254

Table 1: Maximum total ammonia concentration in the Waingongoro River for a given pH

Discharge Permit Pursuant to the Resource Management Act 1991 a resource consent is hereby granted by the Taranaki Regional Council

Name of Consent Holder:	ANZCO Foods Limited PO Box 124 Eltham 4353
Decision Date:	5 May 2016

Commencement Date: 5 May 2016

Consent Granted:	To discharge emissions into the air arising from meat processing and associated activities at the factory premises
Expiry Date:	1 June 2035
Review Date(s):	June 2023, June 2029
Site Location:	75 London Street, Eltham
Grid Reference (NZTM)	1710980E-5634465N
Catchment:	Waingongoro

a. The consent holder shall pay to the Taranaki Regional Council all the administration, monitoring and supervision costs of this consent, fixed in accordance with section 36 of the Resource Management Act 1991.

Special conditions

- 1. This consent authorises emissions only from the area shown on the attached map.
- 2. The exercise of this consent shall be undertaken generally in accordance with the documentation submitted in support of the original application for this consent and any subsequent applications to change conditions. In the case of any contradiction between the documentation submitted in support of previous applications and the conditions of this consent, the conditions of this consent shall prevail.
- 3. Prior to undertaking any alterations to the plant, processes or operations which may significantly change the nature or quantity of contaminants emitted from the site, the consent holder shall consult with the Chief Executive, Taranaki Regional Council, and shall obtain any necessary approvals under the Resource Management Act 1991.
- 4. The consent holder shall at all times adopt the best practicable option, as defined in section 2 of the Resource Management Act 1991, to prevent or minimise any adverse effects on the environment from the exercise of this resource consent.
- 5. The consent holder shall minimise the emissions and impacts of contaminants discharged into air from the site by:
 - a) the selection of the most appropriate process equipment;
 - b) process control equipment and emission control equipment;
 - c) the methods of control;
 - d) supervision and operation; and
 - e) the proper and effective operation, supervision, maintenance and control of all equipment and processes at all times.
- 6. The discharges authorised by this consent shall not give rise to any odour at or beyond the boundary of the site that is offensive or objectionable.
- 7. The site shall be operated in accordance with an 'Odour Management Plan' prepared by the consent holder and approved by the Chief Executive, Taranaki Regional Council, acting in a certification capacity. The plan shall detail how the site will be managed to achieve compliance with the conditions of this consent and shall address, as a minimum:
 - a. possible sources of objectionable air discharge;
 - b. air emissions control; and
 - c. air monitoring.

Consent 4644-3.0

8. In accordance with section 128 and section 129 of the Resource Management Act 1991, the Taranaki Regional Council may serve notice of its intention to review, amend, delete or add to the conditions of this resource consent by giving notice of review during the month of June 2023 and/or June 2029, for the purpose of ensuring that the conditions are adequate to deal with any adverse effects on the environment arising from the exercise of this resource consent, which were either not foreseen at the time the application was considered or which it was not appropriate to deal with at the time.

Signed at Stratford on 5 May 2016

For and on behalf of Taranaki Regional Council

A D McLay Director - Resource Management



Area in which emissions are authorised by this consent.

Water Permit Pursuant to the Resource Management Act 1991 a resource consent is hereby granted by the Taranaki Regional Council

Name of Consent Holder:	Riverlands Eltham Limited PO Box 124 Eltham 4353	
Decision Date (Review):	13 October 2017	
Commencement Date (Review):	13 October 2017	(Granted Date: 9 July 2012)

Consent Granted:	To take and use water from the Waingongoro River for
	use in a meat processing plant

- Expiry Date: 1 June 2029
- Review Date(s): June 2023
- Site Location: London Street, Eltham
- Grid Reference (NZTM) 1710920E-5634567N
- Catchment: Waingongoro

a. The consent holder shall pay to the Taranaki Regional Council all the administration, monitoring and supervision costs of this consent, fixed in accordance with section 36 of the Resource Management Act 1991.

Special conditions

- 1. The volume of water taken shall not exceed 1972 cubic metres per day (22.8 litres per second).
- 2. Before exercising this consent the consent holder shall install, and thereafter maintain a water meter and a datalogger at the site of taking. The water meter and datalogger shall be tamper-proof and shall measure and record the rate and volume of water taken to an accuracy of \pm 5%. Records of the date, the time and the rate and volume of water taken at intervals not exceeding 15 minutes, shall be made available to the Chief Executive, Taranaki Regional Council at all reasonable times.

Note: Water meters and dataloggers must be installed, and regularly maintained, in accordance with manufacturer's specifications in order to ensure that they meet the required accuracy. Even with proper maintenance water meters and dataloggers have a limited lifespan.

- 3. The consent holder shall provide the Chief Executive, Taranaki Regional Council with a document from a suitably qualified person certifying that water measuring and recording equipment required by the conditions of this consent ('the equipment'):
 - (a) has been installed and/or maintained in accordance with the manufacturer's specifications; and/or
 - (b) has been tested and shown to be operating to an accuracy of $\pm 5\%$.

The documentation shall be provided:

- (i) within 30 days of the installation of a water meter or datalogger;
- (ii) at other times when reasonable notice is given and the Chief Executive, Taranaki Regional Council has reasonable evidence that the equipment may not be functioning as required by this consent; and
- (iii) no less frequently than once every five years.
- 4. If any measuring or recording equipment breaks down, or for any reason is not operational, the consent holder shall advise the Chief Executive, Taranaki Regional Council immediately. Any repairs or maintenance to this equipment must be undertaken by a suitably qualified person.
- 5. The water meter and datalogger shall be accessible to Taranaki Regional Council officers at all reasonable times for inspection and/or data retrieval.
- 6. The records of water taken shall:
 - a) be in a format that, in the opinion of the Chief Executive, Taranaki Regional Council, is suitable for auditing;
 - b) specifically record the water taken as 'zero' when no water is taken; and
 - c) be transmitted to the Taranaki Regional Council's computer system within two hours of being recorded.

- 7. At all times the consent holder shall adopt the best practicable option to prevent or minimise any actual or likely adverse effect on the environment associated with the taking of water, including, but not limited to, the efficient and conservative use of water.
- 8. The consent holder shall annually investigate and report on compliance with condition 6 including water conservation measures, plant water recycling and reuse. The report to be received by the Chief Executive, Taranaki Regional Council, by 31 May each year.
- 9. The consent holder shall ensure that the intake is screened and designed to avoid fish entering the intake or being trapped against the screen.
- 10. The consent holder shall ensure that no modification is made to the intake that in any way could increase the likelihood of juvenile fish entering the intake or being trapped against the screen.
- 11. The consent holder shall mitigate the effects of the discharge by making annual payments of \$5000 (GST exclusive) to the Taranaki Regional Council as a financial contribution for the purpose of providing riparian planting and management in the Waingongoro River catchment excluding that area being irrigated under consent 5569. The amount to be paid shall be adjusted annually according to the consumer price index, or similar index, to account for the effects of inflation, and be made no later than 1 September each year.
- 12. In accordance with section 128 and section 129 of the Resource Management Act 1991, the Taranaki Regional Council may serve notice of its intention to review, amend, delete or add to the conditions of this resource consent by giving notice of review during the month of June 2017 and/or June 2023 for the purposes of:
 - (a) ensuring that the conditions are adequate to deal with any adverse effects on the environment arising from the exercise of this resource consent, which were either not foreseen at the time the application was considered or which it was not appropriate to deal with at the time; and/or
 - (b) to require any data collected in accordance with the conditions of this consent to be transmitted directly to the Council's computer system, in a format suitable for providing a 'real time' record over the internet.

Signed at Stratford on 13 October 2017

For and on behalf of Taranaki Regional Council

A D McLay Director - Resource Management

Discharge Permit Pursuant to the Resource Management Act 1991 a resource consent is hereby granted by the Taranaki Regional Council

Name of Consent Holder:	Riverlands Eltham Lin P O Box 124 ELTHAM	nited
Change To Conditions Date:	15 December 2000	[Granted: 23 December 1999]

Conditions of Consent

Consent Granted: To discharge up to 3500 cubic metres/day of treated wastewater from meat processing and associated activities by irrigation onto and into land, and to discharge emissions into the air, in the vicinity of various unnamed tributaries of the Waingongoro River and the Waingongoro River [area bounded by following GRs]: Q20:186-932 Q20:189-962 Q20:198-962 Q20:195-966 Q20:200-969 Q20:210-962 Q20:209-954 Q20:203-954

Q20:191-931

Expiry Date: 1 June 2026

Review Date(s): June 2002, June 2004, June 2006, June 2008, June 2013, June 2018

Site Location: Lower Stuart Road, Eltham

Q20:202-940

Legal Description: Lot 1 DP 11593 & Lot 2 DP 12254 Ngaere SD [plant site] Pt Sec 51 Blk XIII Ngaere SD Lot 1 DP 3895 & Pt Sec 51 Blk XIII Ngaere SD Pt Sec 38 Blk IX Ngaere SD Sec 47 Blk IX Ngaere SD Lot 1 DP 7965 & Pt Sec 38 Blk IX Ngaere SD Lot 1 DP 3463 & Lot 2 DP 16398 & Pt Sec DP 3535 Blk IX Ngaere SD Lot 1 DP 16398 Blk IX Ngaere SD Lot 2 DP 17749 Blk IX Ngaere SD Pt Sec 39 Blk IX Ngaere SD Lot 1 DP 5241 Blk IX Ngaere SD Pt Sec 40 Blk IX Ngaere SD

Catchment: Waingongoro

Tributary: Various unnamed

For General, Standard and Special conditions pertaining to this consent please see reverse side of this document

- a) That on receipt of a requirement from the Chief Executive, Taranaki Regional Council (hereinafter the Chief Executive), the consent holder shall, within the time specified in the requirement, supply the information required relating to the exercise of this consent.
- b) That unless it is otherwise specified in the conditions of this consent, compliance with any monitoring requirement imposed by this consent must be at the consent holder's own expense.
- c) That the consent holder shall pay to the Council all required administrative charges fixed by the Council pursuant to section 36 in relation to:
 - i) the administration, monitoring and supervision of this consent; and
 - ii) charges authorised by regulations.

Special conditions

Irrigation system

1. The irrigation system shall be installed and operational by 15 February 2001.

Management Plan

- 2. Prior to the exercise of this consent, the consent holder shall provide a spray irrigation management plan, to the approval of the General Manager, Taranaki Regional Council, outlining the management of the system, which shall demonstrate ability to comply with consent conditions and shall address the following matters:
 - (a) designated application areas;
 - (b) selection of appropriate irrigation methods for different types of terrain;
 - (c) application rate and duration;
 - (d) application frequency;
 - (e) farm management and operator training;
 - (f) soil and herbage management;
 - (g) prevention of runoff and ponding;
 - (h) minimisation and control of odour effects offsite;
 - (i) operational control and maintenance of the spray irrigation system;
 - (j) monitoring of the effluent [physicochemical];
 - (k) monitoring of soils and herbage [physicochemical];
 - (I) monitoring of groundwater beneath and beyond the irrigated area [physicochemical];
 - (m) remediation measures;
 - (n) mitigation measures including screening of any storage facilities and riparian planting;
 - (o) reporting monitoring data;
 - (p) monitoring of the Waingongoro River and relevant tributaries;
 - (q) procedures for responding to complaints; and
 - (r) notification to the council of non-compliance with the conditions of this consent.

The objective of the plan shall be to minimise discharges to the Waingongoro River under consent 2039 and maximise discharges to land.

3. The consent shall be exercised in accordance with the procedures set out in the spray irrigation management plan, and the consent holder shall subsequently adhere to and comply with the procedures, requirements, obligations and other matters specified in the management plan, except by the specific agreement of the General Manager, Taranaki Regional Council. In the case of any contradiction between the management plan and the conditions of this resource consent, the conditions of this resource consent shall prevail.

- 4. The spray irrigation management plan described in special condition 2 of this consent shall be subject to review upon two months notice by either the consent holder or the Taranaki Regional Council.
- 5. The consent holder shall designate an officer with the necessary qualifications and/or experience to manage the spray irrigation system. The officer shall be regularly trained on the content and implementation of the spray irrigation management plan, and shall be advised immediately of any revision or additions to the spray irrigation management plan.

Odour and spray effects

- 6. No raw or untreated animal blood shall be discharged.
- 7. There shall be no offensive or objectionable odour at or beyond the boundary of the property or properties on which spray irrigation is occurring.
- 8. There shall be no spray drift as a result of the irrigation of treated wastewater at or beyond the boundary of the property or properties on which spray irrigation is occurring.

Land effects

- 9. The discharge of biosolids or sludge from the wastewater treatment system as a result of the exercise of this consent shall only take place from aerated or aerobic ponds or the oxidation pond.
- 10. The sodium absorption ration [SAR] of the wastewater shall not exceed 10.
- 11. There shall be no ponding of wastewater, and/or any direct discharge to a watercourse due to the exercise of this consent.
- 12. The edge of the spray zone shall be at least:
 - a) 20 metres from the banks of any watercourse;
 - b) 50 metres from any bore, well or spring actively used for water supply purposes;
 - c) 20 metres from any public road;
 - d) 20 metres from any property boundary that is not part of the irrigation area, unless the written approval of the landowner has been obtained to allow the discharge at a lesser distance;
 - e) 150 metres from any dwellinghouse [except that listed in condition 12(f)] unless the written approval of the occupier has been obtained to allow discharge at a closer distance; and
 - f) 300 metres from the boundary of the property described as Lot 1 DP 17749 Blk IX Ngaere SD, unless the written approval of the occupier has been obtained to allow the discharge at a closer distance.
- 13. The effluent application rate shall not exceed 300 kg nitrogen/ha/year. This condition shall be reviewed in accordance with condition 18 to assess the possible reduction of the loading rate.
- 14. That should monitoring of the discharge under conditions 13, 15 and 16 indicate contamination of local groundwater or a water supply from the roof of a dwellinghouse as a result of the exercise of this consent the consent holder shall:
 - a) undertake appropriate remedial action as soon as practicable as described in the spray irrigation management plan prepared under condition 2, or other such action reasonably required by the General Manager, Taranaki Regional Council;
 - b) shall review the spray irrigation management plan and incorporate such reasonable modifications as are considered necessary by the General Manager, Taranaki Regional Council; and
 - c) where water supplies are significantly affected, immediately provide alternative supplies as reasonably required by the General Manager, Taranaki Regional Council.

Monitoring

- 15. The consent holder shall site, install and maintain to the satisfaction of the General Manager, Taranaki Regional Council, monitoring bores for the purpose of determining groundwater quality in the vicinity of the discharge.
- 16. The consent holder shall undertake such baseline and operational monitoring of the activities licensed by this consent as deemed reasonably necessary by the General Manager, Taranaki Regional Council.

Review

- 17. The consent holder may apply to the Taranaki Regional Council for a change or cancellation of the conditions of this consent, in accordance with section 127(1)(a) of the Resource Management Act 1991, to take account of operational requirements, the results of monitoring, or irrigation scheme expansion.
- 18. The Taranaki Regional Council may review any or all of the conditions of this consent by giving notice of review during June 2002 and June 2004, for the purpose of assessing the need to increase the land area of the scheme, reduce nitrogen loading to land and/or increase treatment at the wastewater treatment system to reduce the nitrogen concentration of the effluent.
- 19. The Taranaki Regional Council may review any or all of the conditions of this consent by giving notice of review during June 2002, June 2004, June 2006, June 2008, June 2013 and/or June 2018, for the purpose of ensuring that the conditions are adequate to deal with any significant adverse effects on the environment arising from the exercise of this consent, which either were not foreseen at the time the application was considered or which it was not appropriate to deal with at the time.

Signed at Stratford on 15 December 2000

For and on behalf of Taranaki Regional Council

Director-Resource Management

Discharge Permit Pursuant to the Resource Management Act 1991 a resource consent is hereby granted by the Taranaki Regional Council

Name of	Riverlands Eltham Limited
Consent Holder:	P O Box 124
	ELTHAM 4353

- Decision Date: 9 July 2012
- Commencement 9 July 2012 Date:

- Consent Granted: To discharge treated wastewater from meat processing and associated activities by irrigation onto and into land, and to discharge the associated emissions into the air at or about (NZTM) 1708468E-5634921N
- Expiry Date: 1 June 2026
- Review Date(s): June 2017, June 2023
- Site Location: Paulwell Farm, Eltham Road, Eltham
- Legal Description: Lot 2 DP 13131 Blk IX Ngaere SD [Discharge site]
- Catchment: Waingongoro

a. The consent holder shall pay to the Taranaki Regional Council [the Council] all the administration, monitoring and supervision costs of this consent, fixed in accordance to section 36 of the Resource Management Act.

Special conditions

- 1. The discharge of wastewater as a result of the exercise of this consent shall only take place from either pond 6 or 7.
- 2. The discharge authorised by this consent shall not give rise to an odour at or beyond the boundary of the property boundary that is offensive or objectionable.
- 3. There shall be no spray drift, as a result of the irrigation of treated wastewater, at or beyond the property boundary.
- 4. The sodium adsorption ratio (SAR) of the wastewater shall not exceed 15.
- 5. There shall be no ponding of wastewater for more than three hours, and/or any overland flow of wastewater to a watercourse due to the exercise of this consent.
- 6. The edge of the spray zone shall be at least:
 - (a) 20 metres from the water's edge in any watercourse, and outside of the riparian buffer zone as specified in the riparian management plan supplied by the applicant;
 - (b) 50 metres from any bore, well or spring actively used for water supply purposes;
 - (c) 20 metres from any public road;
 - (d) 20 metres from any property boundary that is not part of the irrigation area, unless the written approval of the landowner has been obtained to allow the discharge at a lesser distance;
 - (e) 150 metres from any dwelling house unless the written approval of the occupier has been obtained to allow discharge at a closer distance;
 - (f) 45 metres from any milking shed.
- 7. The Total Nitrogen applied to any hectare of land shall not exceed:
 - (a) 600 kilograms in any 12-month period for 'cut and carry areas'; or
 - (b) 300 kilograms in any 12-month period for any other land (including grazed pasture).

For the purposes of this consent 'cut and carry areas' is land that is not grazed and any vegetation is routinely cut and removed.

8. Should monitoring of the discharge under conditions 15 and 16 indicate, in the opinion of the Chief Executive, Taranaki Regional Council, contamination of local groundwater or a water supply from the roof of a dwelling house as a result of the exercise of this consent the consent holder shall:

- (a) undertake appropriate remedial action as soon as practicable as described in the wastewater irrigation management plan prepared under condition 9, or other such action reasonably required by the Chief Executive, Taranaki Regional Council;
- (b) shall review the wastewater irrigation management plan and incorporate such reasonable modifications as are considered necessary by the Chief Executive, Taranaki Regional Council; and
- (c) where water supplies are significantly affected, immediately provide alternative supplies as reasonably required by the Chief Executive, Taranaki Regional Council.
- 9. Subject to the other conditions this consent, this consent shall be exercised in accordance with a 'Wastewater Irrigation Management Plan' (the 'Management Plan') that has been approved by the Chief Executive, Taranaki Regional Council, acting in a certification capacity. The Management Plan shall detail methods and procedures undertaken by the consent holder to ensure that the conditions of this consent are met and can be shown to be met, and shall address but not necessarily be limited to the following matters:
 - (a) designated application areas and buffer zones for streams and the property boundary;
 - (b) selection of appropriate irrigation methods for different types of terrain;
 - (c) application rate and duration;
 - (d) application frequency and nitrogen loading rate;
 - (e) farm management and operator training;
 - (f) soil and herbage management;
 - (g) prevention of runoff and ponding;
 - (h) minimisation and control of offsite odour and spray drift effects;
 - (i) operational control and maintenance of the spray irrigation system;
 - (j) monitoring of the effluent (physicochemical);
 - (k) monitoring of soils and herbage (physicochemical);
 - (l) monitoring of groundwater beneath and beyond the irrigated area (physicochemical);
 - (m) monitoring of local water supplies and remediation;
 - (n) mitigation measures including riparian planting to be undertaken according to the riparian management plan supplied by the applicant;
 - (o) reporting monitoring data;
 - (p) monitoring of the tributaries draining the property;
 - (q) procedures for responding to complaints; and
 - (r) notification to the council of non-compliance with the conditions of this consent;
 - (s) procedures for recording maintenance and repairs; and
 - (t) procedures for draining and flushing the irrigation mainlines and laterals to prevent anaerobic conditions.

An objective of the plan shall be to minimise discharges to the Waingongoro River under consent 2039 and maximise discharges to land.

10. The consent holder shall review the Management Plan, required by condition 9, and submit it for certification within 3 months of receiving such a request from the Chief Executive, Taranaki Regional Council.

- 11. A copy of the reviewed Management Plan shall be provided to the Department of Conservation and Fish and Game New Zealand (Taranaki Region), for the Taranaki Regional Council to take into account any comments received (within a two week timeframe from when the Plan was provided).
- 12. The consent holder shall designate an officer with the necessary qualifications and/or experience to manage the wastewater irrigation system. The officer shall be regularly trained on the content and implementation of the wastewater irrigation management plan, and shall be advised immediately of any revision or additions to the wastewater irrigation management plan.
- 13. The consent holder shall at all times adopt the best practicable option, as defined in section 2 of the Resource Management Act 1991, to prevent or minimise any adverse effects on the environment from the exercise of this consent.
- 14. Prior to the exercise of this consent, the consent holder shall after consultation with the Chief Executive, Taranaki Regional Council, install a minimum of three groundwater monitoring bores. The bores shall be at locations and to depths, that enable monitoring to determine any change in groundwater quality resulting from the exercise of this consent. The bores shall be installed in accordance with NZS 4411:2001 and all associated costs shall be met by the consent holder.
- 15. The consent holder shall undertake surface water monitoring that is certified by the Chief Executive, Taranaki Regional Council as being adequate to determine any change in surface water quality resulting from the exercise of this consent
- 16. The consent holder shall undertake such baseline and operational monitoring of the activities licensed by this consent that may be fixed in accordance with section 36 of the Resource Management Act 1991. Baseline monitoring shall include, but not be limited to, sampling herbage, soil, surface water and groundwater. Operational monitoring shall include, but not be limited to spray drift characterisation.
- 17. The consent holder shall, after the consent is exercised, annually by 1 July, provide to the Chief Executive, Taranaki Regional Council a written report on the implementation of the Wastewater Irrigation Management Plan required in condition 9, and compliance with this consent.
- 18. The Taranaki Regional Council may review any or all of the conditions of this consent by giving notice of review during the month of June 2017 and/or June 2023, for the purpose of ensuring that the conditions are adequate to deal with any significant adverse effects on the environment arising from the exercise of this consent, which either were not foreseen at the time the application was considered or which it was not appropriate to deal with at the time.

Signed at Stratford on 9 July 2012

For and on behalf of Taranaki Regional Council

Director-Resource Management

Land Use Consent Pursuant to the Resource Management Act 1991 a resource consent is hereby granted by the Taranaki Regional Council

Name of Consent Holder:	Riverlands Eltham Limited PO Box 124 Eltham 4353
Decision Date:	2 May 2017
Commencement Date:	2 May 2017

Consent Granted:	To use a pipeline under the bed of the Waingongoro River
Expiry Date:	1 June 2035
Review Date(s):	June 2023, June 2029
Site Location:	75 London Street, Eltham
Grid Reference (NZTM)	1710634E-5634514N
Catchment:	Waingongoro

a. The consent holder shall pay to the Taranaki Regional Council all the administration, monitoring and supervision costs of this consent, fixed in accordance with section 36 of the Resource Management Act 1991.

Special conditions

- 1. This consent authorises the ongoing use of the pipeline structure existing at the time the application for this consent was lodged, and as described in the application. Any change to the nature or scale of the structure may therefore need to be authorised by a formal process in accordance with the Resource Management Act, 1991.
- 2. The consent holder shall maintain and regularly review a 'Contingency Plan' that details measures and procedures that will be undertaken in the event of pipeline failure or any escape of contaminants from the pipeline. The plan shall be approved by the Chief Executive, Taranaki Regional Council, acting in a certification capacity as being adequate to avoid, remedy or mitigate the environmental effects of such an event.
- 3. The consent holder shall maintain the structure in a safe and sound condition such that it continues to function effectively.
- 4. In accordance with section 128 and section 129 of the Resource Management Act 1991, the Taranaki Regional Council may serve notice of its intention to review, amend, delete or add to the conditions of this resource consent by giving notice of review during the month June 2023 and/or June 2029, for the purpose of ensuring that the conditions are adequate to deal with any adverse effects on the environment arising from the exercise of this resource consent, which were either not foreseen at the time the application was considered or which it was not appropriate to deal with at the time.

Signed at Stratford on 2 May 2017

For and on behalf of Taranaki Regional Council

A D McLay Director - Resource Management

Land Use Consent Pursuant to the Resource Management Act 1991 a resource consent is hereby granted by the Taranaki Regional Council

Name of	Riverlands Eltham Limited
Consent Holder:	P O Box 124
	ELTHAM

Consent Granted	20 September 2004
Date:	

Consent Granted:	To erect, place and maintain a culvert in, and to realign, an unnamed tributary of the Waingongoro River for site access purposes at or about GR: Q20:209-962
Expiry Date:	1 June 2023
Review Date(s):	June 2011, June 2017
Site Location:	Lower London Street, Eltham
Legal Description:	Lot 3 DP 1622 Lots 5-7 14 DP 1623 Lot 1 DP 11593 Sec 101 Eltham Vill Sett Blk X Ngaere SD
Catchment:	Waingongoro

- a) On receipt of a requirement from the Chief Executive, Taranaki Regional Council the consent holder shall, within the time specified in the requirement, supply the information required relating to the exercise of this consent.
- b) Unless it is otherwise specified in the conditions of this consent, compliance with any monitoring requirement imposed by this consent must be at the consent holder's own expense.
- c) The consent holder shall pay to the Council all required administrative charges fixed by the Council pursuant to section 36 in relation to:
 - i) the administration, monitoring and supervision of this consent; and
 - ii) charges authorised by regulations.

Special conditions

- 1. The consent holder shall at all times adopt the best practicable option, as defined in section 2 of the Resource Management Act 1991, to prevent or minimise any adverse effects on the environment from the exercise of this consent.
- 2. The exercise of this consent shall be undertaken generally in accordance with the documentation submitted in support of application 3311. In the case of any contradiction between the documentation submitted in support of application 3311 and the conditions of this consent, the conditions of this consent shall prevail.
- 3. The consent holder shall notify the Chief Executive, Taranaki Regional Council, in writing at least 48 hours prior to the commencement and upon completion of the initial installation and again at least 48 hours prior to and upon completion of any subsequent maintenance works which would involve disturbance of or deposition to the riverbed or discharges to water.
- 4. Once initial work is complete, any further instream works shall take place only between 1 November and 30 April inclusive, except where this requirement is waived in writing by the Chief Executive, Taranaki Regional Council.
- 5. The consent holder shall ensure that the area and volume of riverbed disturbance shall, so far as practicable, be minimised and any areas which are disturbed shall, so far as practicable, be reinstated.
- 6. This consent shall lapse on the expiry of five years after the date of issue of this consent, unless the consent is given effect to before the end of that period or the Taranaki Regional Council fixes a longer period pursuant to section 125(1)(b) of the Resource Management Act 1991.
- 7. In accordance with section 128 and section 129 of the Resource Management Act 1991, the Taranaki Regional Council may serve notice of its intention to review, amend, delete or add to the conditions of this resource consent by giving notice of review during the month of June 2011 and/or June 2017, for the purpose of ensuring that the conditions are adequate to deal with

any adverse effects on the environment arising from the exercise of this resource consent, which were either not foreseen at the time the application was considered or which it was not appropriate to deal with at the time.

Signed at Stratford on 20 September 2004

For and on behalf of Taranaki Regional Council

Director-Resource Management