Port Area Industrial Catchments Monitoring Programme Annual Report 2019-2020

Technical Report 2020-68

ISSN: 1178-1467 (Online) Document: 2557826 (Word) Document: 2570893 (Pdf) Taranaki Regional Council Private Bag 713 STRATFORD November 2020

Executive summary

This report, for the period July 2019 to June 2020, describes the monitoring programme implemented by the Taranaki Regional Council (the Council) to assess the environmental performance of consent holders in the Port Area Industrial Catchments of New Plymouth. The report also details the results of the monitoring undertaken and assesses the environmental effects of the Companies' activities. This report was formerly known as the Hongihongi and Herekawe Streams Joint Monitoring Programme Annual Report.

This report covers consents held by various consent holders in the Hongihongi catchment, Herekawe catchment, Huatoki catchment, and unnamed catchment 61, all being adjacent to the Port of Taranaki and collectively known as the Port Area Industrial Catchments. Seventeen resource consents, which include a total of 161 conditions, are held by 11 consent holders in the port industrial area. These include two consents to discharge contaminants to land, two consents to discharge contaminants and stormwater to land and water, seven consents to discharge contaminants to the coastal marine area, and six consents to discharge contaminants/stormwater to water.

During the monitoring period the consent holders monitored within the Port Area Industrial Catchments demonstrated an overall high level of environmental performance.

Monitoring of consent holder sites covered by this report consisted of up to four inspections each per site, with discharge sampling up to two occasions at most of the sites.

On most occasions the sites were found to be well maintained, bunded areas secure and stormwater treatment systems operating effectively. Macroinvertebrate surveys in the Herekawe Stream did not indicate any recent detrimental effect on the macroinvertebrate communities due to the discharge of treated stormwater.

During the year, Quantem (formerly Bulk Storage Terminals) demonstrated a high level of both environmental and administrative performance with their resource consents.

During the year, Port Taranaki Ltd demonstrated a high level of both environmental and administrative performance with their resource consent.

During the year, Liquigas Ltd demonstrated a high level of both environmental and administrative performance with their resource consent.

During the year, Z Energy Ltd demonstrated a high level of both environmental and administrative performance with their resource consent.

During the year, New Zealand Oil Services Ltd demonstrated a high level of both environmental performance and administrative performance with their resource consent.

During the year, Methanex demonstrated a high level of environmental and administrative performance with their resource consents.

During the year, Beach Energy Resources New Zealand (Kupe) Ltd demonstrated a high level of environmental and administrative performance with their resource consent.

During the year, OMV Taranaki Ltd demonstrated a high level of both environmental and administrative performance with their resource consents.

During the year, Fonterra Ltd demonstrated a high level of both environmental and administrative performance with the resource consent.

During the year an improvement was required in Molten Metals Ltd environmental performance and compliance with the resource consents. Molten Metals Ltd demonstrated a high level of administrative performance.

During the period under review NPDC demonstrated a high level of both environmental and administrative performance with their resource consent.

For reference, in the 2019-2020 year, consent holders were found to achieve a high level of environmental performance and compliance for 81% of the consents monitored through the Taranaki tailored monitoring programmes, while for another 17% of the consents, a good level of environmental performance and compliance was achieved.

In terms of overall environmental and compliance performance by the consent holders over the last several years, this report shows that the consent holder's performance remains at a high level for all consent holders, with exception of Molten Metals Ltd whose performance remains at a level that requires improvement.

This report includes recommendations for the 2020-2021 year.

Table of contents

					Page
1		Introduct	ion		1
	1.1	Compli	ance monitori	ng programme reports and the Resource Management Act 1991	1
		1.1.1	Introductio	n	1
		1.1.2	Structure of	f this report	1
		1.1.3	The Resour	ce Management Act 1991 and monitoring	2
		1.1.4	Evaluation of	of environmental and administrative performance	2
2		Hongihor	ngi catchment		4
	2.1	Resourc	ce consents		4
		2.1.1	Water and	coastal discharge permits	4
	2.2	Monito	ring programr	ne	6
		2.2.1	Introductio	n	6
		2.2.2	Programme	e liaison and management	6
		2.2.3	Site inspect	ions	6
		2.2.4	Chemical sa	ampling	6
	2.3	Liquiga	s Ltd		7
		2.3.1	Site descrip	tion	7
		2.3.2	Results		7
			2.3.2.1	Inspections	7
			2.3.2.2	Results of discharge monitoring	8
		2.3.3	Evaluation	of performance	8
	2.4	OMV Ta	aranaki Ltd – F	Paritutu Tank Farm	10
		2.4.1	Site descrip	vtion	10
		2.4.2	Results		10
			2.4.2.1	Inspections	10
			2.4.2.2	Results of discharge monitoring	11
			2.4.2.3	Results of self-monitoring	11
		2.4.3	Evaluation of	of performance	12
	2.5	Port Ta	ranaki Ltd – fir	re water storage facility	13
		2.5.1	Site descrip	vtion	13
		2.5.2	Results		13
			2.5.2.1	Inspections	13
		2.5.3	Evaluation of	of performance	13

2.6	Quante	em – formerly	/ Bulk Storage Terminals Ltd	15
	2.6.1	Site descr	iption	15
	2.6.2	Results		15
		2.6.2.1	Inspections	15
		2.6.2.2	Results of discharge monitoring	16
	2.6.3	Evaluatior	n of performance	16
2.7	Z Energ	gy Ltd		18
	2.7.1	Site descr	iption	18
	2.7.2	Results		18
		2.7.2.1	Inspections	18
	2.7.3	Evaluatior	n of performance	19
2.8	Hongih	ongi Stream		20
	2.8.1	Inspectior	15	20
	2.8.2	Results of	receiving environment monitoring	20
	2.8.3	Incidents,	investigations, and interventions	20
2.9	Discuss	sion		21
	2.9.1	Discussio	n of site performance	21
	2.9.2	Environm	ental effects of exercise of consents	21
	2.9.3	Evaluatior	n of performance	21
	2.9.4	Recomme	endations from the 2018-2019 Annual Report	21
	2.9.5	Alteration	s to monitoring programmes for 2020-2021	21
	Herekaw	e Catchment		23
3.1	Resour	ce consents		23
3.2	Monito	oring program	nme	25
	3.2.1	Introducti	on	25
	3.2.2	Programn	ne liaison and management	25
	3.2.3	Site inspe	ctions	25
	3.2.4	Chemical	sampling	25
	3.2.5	Biomonito	oring surveys	25
3.3	Beach I	Energy Resou	rces New Zealand (Kupe) Ltd	26
	3.3.1	Site descr	iption	26
	3.3.2	Results		26
		3.3.2.1	Inspections	26
		3.3.2.2	Results of discharge monitoring	27
		3.3.2.3	Results of self-monitoring	27

3

	3.3.3	Evaluatior	n of performance		28
3.4	Methane	ex Motunui	Ltd – Omata 1 and 2		29
	3.4.1	Site descr	iption		29
	3.4.2	Results			29
		3.4.2.1	Inspections		29
		3.4.2.2	Results of discharge monito	ring	29
		3.4.2.3	Results of self-monitoring		30
	3.4.3	Evaluatior	n of performance		31
3.5	New Zea	aland Oil Se	rvices Ltd		34
	3.5.1	Site descr	iption		34
	3.5.2	Results			34
		3.5.2.1	Inspections		34
		3.5.2.2	Results of discharge monito	ring	34
	3.5.3	Evaluatior	n of performance		35
3.6	OMV Ta	ranaki Ltd –	Energy Infrastructure Ltd (EIL)	site	37
	3.6.1	Site descr	iption		37
	3.6.2	Results			38
		3.6.2.1	Inspections		38
		3.6.2.2	Results of discharge monito	ring	38
		3.6.2.3	Results of self-monitoring		38
	3.6.3	Evaluatior	n of performance		39
3.7	OMV Ta	ranaki Ltd –	T-3500 site		41
	3.7.1	Site descr	iption		41
	3.7.2	Results			42
		3.7.2.1	Inspections		42
		3.7.2.2	Results of discharge monito	ring	42
		3.7.2.3	Results of self-monitoring		42
	3.7.3	Evaluatior	n of performance		43
3.8	Herekaw	ve Stream			45
	3.8.1	Inspectior	15		45
	3.8.2	Results of	receiving environment monito	ring	45
	3.8.3	Biomonito	oring		45
	3.8.4	Investigat	ions, interventions, and inciden	its	47
3.9	Discussio	on			48
	3.9.1	Discussior	n of site performance		48

	3.9.2	Environm	nental effects of exercise of consents	48
	3.9.3	Evaluatio	n of performance	48
	3.9.4	Recomm	endation from the 2018-2019 Annual Report	48
	3.9.5	Alteratior	ns to monitoring programmes for 2020-2021	48
4	Other po	rt area coast	al marine area discharges	50
4.1	Resour	ce consents		50
4.2	Molten	Metals Ltd		52
	4.2.1	Site desc	ription	52
	4.2.2	Results		52
		4.2.2.1	Inspections	52
		4.2.2.2	Results of discharge monitoring	53
	4.2.3	Evaluatio	n of performance	54
4.3	New Pl	ymouth Dist	rict Council	56
	4.3.1	Site desc	ription	56
	4.3.2	Results		56
		4.3.2.1	Inspections	56
		4.3.2.2	Results of discharge monitoring	56
	4.3.3	Evaluatio	n of performance	56
4.4	Seapor	t Land Com	bany Ltd	58
	4.4.1	Results		58
		4.4.1.1	Inspections	58
		4.4.1.2	Evaluation of performance	58
4.5	Discuss	ion		60
	4.5.1	Discussio	n of performance	60
	4.5.2	Environm	iental effects of exercise of consents	60
	4.5.3	Evaluatio	n of performance	60
	4.5.4	Recomm	endation from the 2018-2019 Annual Report	60
	4.5.5	Alteratior	ns to monitoring programmes for 2020-2021	60
5	Summary	of recomm	endations	62
Glossary of o	common te	erms and abb	previations	63
Bibliography	and refere	ences		65
Appendix I	Resource	consents he	eld by companies in the Hongihongi catchmer	ıt

Appendix II Resource consents held by companies in the Herekawe catchment

Appendix III Resource consents held by other companies discharging to the CMA

List of tables

Table 1	Resource consents for the Hongihongi Catchment	4
Table 2	Results of sampling at Liquigas, site STW001104	8
Table 3	Summary of performance for Liquigas consent 4524-2	9
Table 4	OMV Paritutu Tank Farm stormwater discharge results, site STW002040	11
Table 5	Summary of OMV Paritutu Tank Farm self-monitoring data from July 2019 to June 2020	11
Table 6	Summary of performance for OMV Taranaki Ltd consent 5542-2	12
Table 7	Summary of performance for Port Taranaki consent 9978-1	14
Table 8	Quantem stormwater discharge results, site STW001043	16
Table 9	Summary of performance for Quantem consent 0276-3	16
Table 10	Summary of performance for Quantem consent 4488-3	17
Table 11	Summary of performance for Z Energy consent 1020-4	19
Table 12	Hongihongi Stream surface water sampling results	20
Table 13	Resource consents for activities in the Herekawe catchment	23
Table 14	Beach Energy stormwater discharge sampling results, site IND002041	27
Table 15	Summary of Beach Energy self-monitoring data from July 2019 to June 2020	27
Table 16	Summary of performance for Beach Energy consent 7368-1	28
Table 17	Methanex Omata 1 stormwater discharge results, site STW001074	29
Table 18	Methanex Omata 2 stormwater discharge results, site STW002039	30
Table 19	Methanex Omata 1 – Tank A bund stormwater results	30
Table 20	Methanex Omata 1 – Tank B bund stormwater results	31
Table 21	Methanex Omata 2 – combined bund stormwater results	31
Table 22	Summary of performance for Methanex consent 9881-1	31
Table 23	Summary of performance for Methanex consent 9880-1	32
Table 24	NZOSL stormwater discharge results, site STW002038	34
Table 25	Summary of performance for NZOSL consent 7152-1	35
Table 26	OMV EIL stormwater discharge sampling results, site STW002010	38
Table 27	Summary of OMV EIL self-monitoring data from July 2019 to June 2020	39
Table 28	Summary of performance for OMV EIL consent 1316-3	39
Table 29	OMV T-3500 stormwater discharge sampling results, site STW002008	42
Table 30	Summary of OMV T-3500 self-monitoring data from July 2019 to June 2020	43
Table 31	Summary of performance for OMV T-3500 consent 1944-3	43

Table 32	Herekawe Stream surface water sampling results	45
Table 33	Resource consents held for other discharges to the CMA	50
Table 34	Molten Metals stormwater discharge sampling results, site STW001145	53
Table 35	Summary of performance for Molten Metals consent 9974-1	54
Table 36	Summary of performance for Molten Metals consent 9975-1	54
Table 37	NPDC stormwater discharge sampling results, site STW001091	56
Table 38	Summary of performance for NPDC consent 5183-2	57
Table 39	Summary of performance for Seaport consent 0671-3	59

List of figures

Figure 1	Consents and sampling points for discharges via the Hongihongi Stream outfall	5
Figure 2	Liquigas site and sampling point	7
Figure 3	Aerial photograph of the OMV Paritutu Tank Farm	10
Figure 4	Aerial photograph of the Port Taranaki bulk storage facility	13
Figure 5	Aerial photograph of the Quantem site (associated with consent 4488-3 only)	15
Figure 6	Aerial photograph of the Z Energy Ltd Ngamotu site	18
Figure 7	Consent holder property boundaries in the Herekawe catchment	24
Figure 8	Aerial photography of Beach Energy and NZOSL sites	26
Figure 9	Aerial photograph of the OMV EIL site	37
Figure 10	Aerial photograph of the OMV T-3500 site	41
Figure 11	Biomonitoring sites in the Herekawe Stream	46
Figure 12	Other consent discharges to the CMA in the port area	51
Figure 13	Aerial photograph of the Molten Metals site	52
Figure 14	Aerial photograph of the Seaport site	58

1 Introduction

1.1 Compliance monitoring programme reports and the Resource Management Act 1991

1.1.1 Introduction

This report is for the period July 2019 to June 2020 by the Taranaki Regional Council (the Council) on the monitoring programme associated with resource consents held by the owners and operators of various sites in the port area catchments. This report was formerly known as the Hongihongi and Herekawe Streams Joint Monitoring Programme Report. The name of the report was changed to more accurately describe all of the activities and locations covered by the monitoring programme and the report.

This report covers the results and findings of the monitoring programme implemented by the Council in respect of the consents relating to discharges to water within the port catchments. This is the 25th combined report to be prepared by the Council to cover the discharges in the industrial catchments that surround the port in New Plymouth. Activities undertaken within the port itself are monitored and reported on separately.

1.1.2 Structure of this report

Section 1 of this report is a background section. It sets out general information about:

- consent compliance monitoring under the *Resource Management Act 1991* (RMA) and the Council's obligations;
- the Council's approach to monitoring sites though annual programmes;
- the resource consents held by the companies in the port area catchments;
- the nature of the monitoring programme in place for the period under review; and
- a description of the activities and operations conducted at the consent holders' sites.

Section 2 sets out the resource consents held by companies that discharge via the Hongihongi Stream outfall, the nature of the monitoring programme in place for the period under review, and a description of the activities and operations conducted in the catchment. This section also presents the results of monitoring in the Hongihongi catchment during the period under review (including scientific and technical data), discusses these results, their interpretation and their significance for the environment.

Section 3 sets out the resource consents held by companies that discharge to the Herekawe Stream, the nature of the monitoring programme in place for the period under review, and a description of the activities and operations conducted in the catchment. This section also presents the results of monitoring in the Herekawe catchment during the period under review (including scientific and technical data), discusses these results, their interpretation and their significance for the environment.

Section 4 sets out the resource consents held by companies discharging to the other coastal marine areas in the port area, the nature of the monitoring programme in place for the period under review, and a description of the activities and operations conducted in the catchment. This section also presents the results of monitoring in the period under review (including scientific and technical data), discusses these results, their interpretation and their significance for the environment.

Section 5 presents recommendations to be implemented in the 2020-2021 monitoring year.

A glossary of common abbreviations and scientific terms, and a bibliography, are presented at the end of the report.

1.1.3 The Resource Management Act 1991 and monitoring

The RMA primarily addresses environmental 'effects' which are defined as positive or adverse, temporary or permanent, past, present or future, or cumulative. Effects may arise in relation to:

- a. the neighbourhood or the wider community around an activity, and may include cultural and socialeconomic effects;
- b. physical effects on the locality, including landscape, amenity and visual effects;
- c. ecosystems, including effects on plants, animals, or habitats, whether aquatic or terrestrial;
- d. natural and physical resources having special significance (for example recreational, cultural, or aesthetic); and
- e. risks to the neighbourhood or environment.

In drafting and reviewing conditions on discharge permits, and in implementing monitoring programmes, the Council is recognising the comprehensive meaning of 'effects' inasmuch as is appropriate for each activity. Monitoring programmes are not only based on existing permit conditions, but also on the obligations of the RMA to assess the effects of the exercise of consents. In accordance with Section 35 of the RMA, the Council undertakes compliance monitoring for consents and rules in regional plans, and maintains an overview of the performance of resource users and consent holders. Compliance monitoring, including both activity and impact monitoring, enables the Council to continually re-evaluate its approach and that of consent holders to resource utilisation, to move closer to achieving sustainable development of the region's resources.

1.1.4 Evaluation of environmental and administrative performance

Besides discussing the various details of the performance and extent of compliance by the consent holders, this report also assigns a rating as to each Company's environmental and administrative performance during the period under review.

Environmental performance is concerned with <u>actual or likely effects</u> on the receiving environment from the activities during the monitoring year. Administrative performance is concerned with the Company's approach to demonstrating consent compliance in site operations and management including the timely provision of information to Council (such as contingency plans and water take data) in accordance with consent conditions.

Events that were beyond the control of the consent holder <u>and</u> unforeseeable (that is a defence under the provisions of the RMA can be established) may be excluded with regard to the performance rating applied. For example loss of data due to a flood destroying deployed field equipment.

The categories used by the Council for this monitoring period, and their interpretation, are as follows:

Environmental Performance

- **High:** No or inconsequential (short-term duration, less than minor in severity) breaches of consent or regional plan parameters resulting from the activity; no adverse effects of significance noted or likely in the receiving environment. The Council did not record any verified unauthorised incidents involving environmental impacts and was not obliged to issue any abatement notices or infringement notices in relation to such impacts.
- **Good:** Likely or actual adverse effects of activities on the receiving environment were negligible or minor at most. There were some such issues noted during monitoring, from self reports, or during investigations of incidents reported to the Council by a third party but these items were not critical, and follow-up inspections showed they have been dealt with. These minor issues were resolved

positively, co-operatively, and quickly. The Council was not obliged to issue any abatement notices or infringement notices in relation to the minor non-compliant effects; however abatement notices may have been issued to mitigate an identified potential for an environmental effect to occur.

For example:

- High suspended solid values recorded in discharge samples, however the discharge was to land or to receiving waters that were in high flow at the time;
- Strong odour beyond boundary but no residential properties or other recipient nearby.
- **Improvement required**: Likely or actual adverse effects of activities on the receiving environment were more than minor, but not substantial. There were some issues noted during monitoring, from self reports, or during investigations of incidents reported to the Council by a third party. Cumulative adverse effects of a persistent minor non-compliant activity could elevate a minor issue to this level. Abatement notices and infringement notices may have been issued in respect of effects.
- **Poor:** Likely or actual adverse effects of activities on the receiving environment were significant. There were some items noted during monitoring, from self reports, or during investigations of incidents reported to the Council by a third party. Cumulative adverse effects of a persistent moderate non-compliant activity could elevate an 'improvement required' issue to this level. Typically there were grounds for either a prosecution or an infringement notice in respect of effects.

Administrative performance

- **High:** The administrative requirements of the resource consents were met, or any failure to do this had trivial consequences and were addressed promptly and co-operatively.
- **Good:** Perhaps some administrative requirements of the resource consents were not met at a particular time, however this was addressed without repeated interventions from the Council staff. Alternatively adequate reason was provided for matters such as the no or late provision of information, interpretation of 'best practical option' for avoiding potential effects, etc.
- **Improvement required:** Repeated interventions to meet the administrative requirements of the resource consents were made by Council staff. These matters took some time to resolve, or remained unresolved at the end of the period under review. The Council may have issued an abatement notice to attain compliance.
- **Poor:** Material failings to meet the administrative requirements of the resource consents. Significant intervention by the Council was required. Typically there were grounds for an infringement notice.

For reference, in the 2019-2020 year, consent holders were found to achieve a high level of environmental performance and compliance for 81% of the consents monitored through the Taranaki tailored monitoring programmes, while for another 17% of the consents, a good level of environmental performance and compliance was achieved.¹

¹ The Council has used these compliance grading criteria for 15 years. They align closely with the 4 compliance grades in the MfE Best Practice Guidelines for Compliance, Monitoring and Enforcement, 2018

2 Hongihongi catchment

2.1 Resource consents

2.1.1 Water and coastal discharge permits

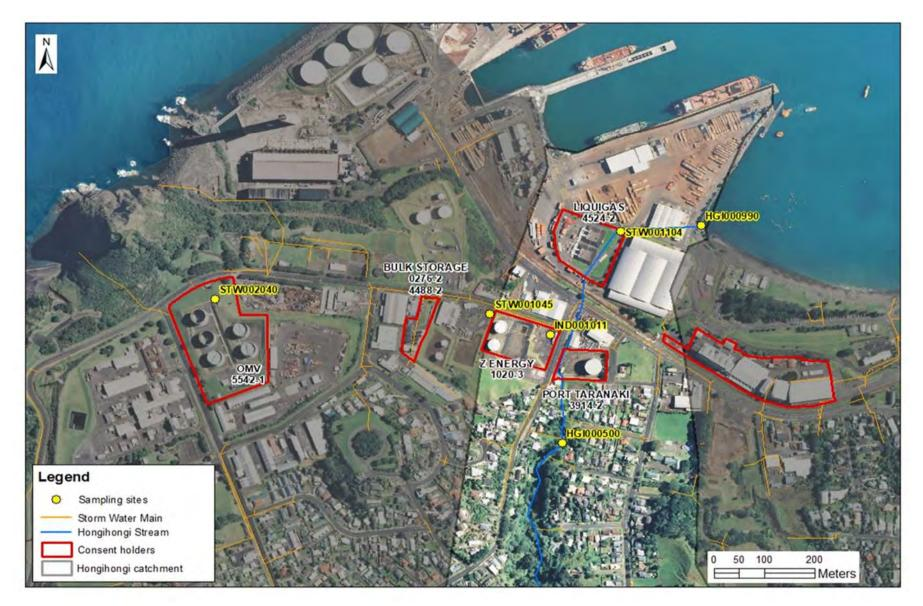
The Companies hold six resource consents, the details of which are summarised in the table below.

A summary of the various consent types issued by the Council is included in Appendix I, as are copies of all permits held by the Companies during the period under review.

Consent holder	Consent number	Purpose	Granted	Review	Expires
		Discharge to water and CMA			
Quantem (formerly Bulk	0276-3	To discharge treated stormwater and waste saltwater to the coastal marine area via the Hongihongi Stream	Nov 2015	June 2020	June 2032
Storage Terminals Ltd)	4488-3	To discharge treated stormwater to the coastal marine area via the Hongihongi Stream	Nov 2015	June 2020	2032
Port Taranaki Ltd	9978-1	To discharge stormwater onto and into land from a bulk storage facility in the Hongihongi catchment	Oct 2014	June 2020	2032
Liquigas Ltd	4524-2	To discharge process water and stormwater to the Hongihongi Stream	Dec 2007	June 2020	2026
Z Energy Ltd	1020-4	To discharge stormwater and treated wastewater to the coastal marine area via the Hongihongi Stream	April 2015	June 2020	2032
OMV Taranaki Ltd	5542-2	To discharge treated and untreated stormwater from a petrochemical storage tank facility and hydrostatic test water into the coastal marine area via the Hongihongi Stream	Oct 2015	June 2020	2032

Table 1	Resource consents	for the Hongihongi Catcl	hment
		i i i i i i i i i i i i i i i i i i i	

The operational boundaries of the consents monitored in the Hongihongi catchment are identified in Figure 1.





2.2 Monitoring programme

2.2.1 Introduction

Section 35 of the RMA sets obligations upon the Council to gather information, monitor and conduct research on the exercise of resource consents within the Taranaki region. The Council is also required to assess the effects arising from the exercising of these consents and report upon them.

The Council may therefore make and record measurements of physical and chemical parameters, take samples for analysis, carry out surveys and inspections, conduct investigations and seek information from consent holders.

The monitoring programme for the Hongihongi catchment consisted of three primary components.

2.2.2 Programme liaison and management

There is generally a significant investment of time and resources by the Council in:

- ongoing liaison with resource consent holders over consent conditions and their interpretation and application;
- discussion over monitoring requirements;
- preparation for any consent reviews, renewals or new consent applications;
- advice on the Council's environmental management strategies and content of regional plans; and
- consultation on associated matters.

2.2.3 Site inspections

Each of the consent holders' sites were inspected on two to four occasions during the monitoring period. The main points of interest were plant processes with potential or actual discharges to receiving watercourses, including contaminated stormwater and process wastewaters. Sources of data being collected by the consent holder were identified and accessed, so that performance in respect of operation, internal monitoring, and supervision could be reviewed by the Council. The neighbourhood was surveyed for environmental effects.

2.2.4 Chemical sampling

The Council collected up to two discharge samples at each site during the period under review. Site discharges and receiving waters (upstream and downstream of discharges) were sampled on each occasion and water quality parameters were analysed. Sampling sites are presented in Figure 1. Data from self-sampling by consent holders was also requested and reviewed.

2.3 Liquigas Ltd

2.3.1 Site description

The Liquigas Ltd (Liquigas) LPG storage depot has been in operation since 1983. Onsite storage consists of ten 220 m³ bullet tanks which are encased in a minimum of 1 m of sand on all sides within two truncated brick pyramids (Figure 2). A cathodic protection system is used to minimise corrosion of the tanks. LPG is received via a pipeline from OMV's Maui Production Station at Oaonui and is piped offsite to Newton King Tanker Terminal for national distribution by ship. Liquigas hold water discharge permit **4524-2** to discharge the following into the Hongihongi Stream from an LPG storage site:

- a. process water from LPG storage tank de-watering;
- b. water used to decommission and recommission LPG storage tanks;
- c. LPG pipeline flushing water over a two-day period during emergency repairs; and
- d. stormwater.



Figure 2 Liquigas site and sampling point

2.3.2 Results

2.3.2.1 Inspections

Four routine inspections were conducted at the site during the monitoring period, on 23 August and 8 November 2019, and 25 February and 3 June 2020.

Inspections focused on the presence and storage of hazardous substances, evidence of spills, loading and tank testing activities, and general housekeeping. Two of the four inspections were carried out in wet weather conditions to assess the performance of the stormwater system. On both occasions all runoff was being captured and directed to the collection drains and manholes, which were discharging clear stormwater with no sign of leaks or spills.

During these inspections it was found that stormwater water drains and catchment areas were free of contamination and no issues were noted.

2.3.2.2 Results of discharge monitoring

The Hongihongi Stream is culverted for approximately 500 m under the LPG storage depot and Port Taranaki land, prior to discharging to the coast at the western end of Ngamotu Beach.

Three samples were collected during the monitoring period from the piped section of the Hongihongi Stream downstream of Liquigas' discharges during rain. The results are presented in Table 2.

Date		23 Aug 2019	03 Dec 2019	18 Jun 2020	2000 2010 Dates
Time (NZS	ST)	1037	1207	1240	2009-2019 Range
Parameter	Units				
рН	pН	7.2	6.9	6.7	6.4-8.2
Temperature	°C	11.3	17.8	14.8	8.5-19.2
Conductivity	mS/cm	18.2	45.1	15.5	3.3-25.9
Suspended Solids	g/m³	31	420	10	<2-310
Hydrocarbon Analyses*					·
HC (C7 - C9)	g/m³	< 0.06	< 0.10	< 0.10	<0.06
HC (C10 - C14)	g/m³	< 0.2	< 0.2	< 0.2	0.3
HC (C15 - C36)	g/m³	< 0.4	0.6	< 0.4	0.8
Total HC	g/m³	< 0.7	0.7	< 0.7	1.1

Table 2Results of sampling at Liquigas, site STW001104

*HC first measured in 2018-2019 monitoring year

These results are indicative only as the only accessible sampling point is actually downstream of Liquigas' discharges in the stormwater network (containing stormwater water and the Hongihongi Stream), therefore the results obtained would have contributions from all upstream sources. Based on previous results there was a higher than expected concentration of suspended solids in the sample.

2.3.3 Evaluation of performance

A tabular summary of the consent holder's compliance record for the period under review is set out in Table 3.

Table 3Summary of performance for Liquigas consent 4524-2

Purpose: To discharge from an LPG storage site: (a) process water; (b) water used to decommission and recommission the LPG storage tanks; (c) LPG pipeline flushing water over a two-day period during emergency repairs; (d) stormwater into the Hongihongi Stream

	Condition requirement	Means of monitoring during period under review	Compliance achieved?
1.	Adopt best practicable option	Inspections of site and sampling	Yes
2.	Stormwater catchment area limit	Inspections of site	Yes
3.	Process water discharge not to exceed 30 L/day	Inspections of site and records	Yes
4.	Maintenance of a contingency plan	Current as of May 2019	Yes
5.	Keep records of discharges during decommissioning/ recommissioning	Liaison with consent holder	Yes
6.	Notify the Council 24 hours prior to discharge of process, test, or flushing water	Notifications received	Yes
7.	Provide results of any analysis carried out water used during commissioning.	Liaison with consent holder – results received	Yes
8.	Concentration limits in discharge	Sampling – the suspended solids value was over but this result was only indicative as it was sampled at a location that contained contributions from upstream	Yes
9.	Review provision	No further option for review prior to expiry in 2026	N/A
	erall assessment of consent compliance	e and environmental performance in respect of	High
	erall assessment of administrative perfe	ormance in respect of this consent	High

During the year, Liquigas Ltd demonstrated a high level of environmental and administrative performance with the resource consents as defined in Section 1.1.4.

2.4 OMV Taranaki Ltd – Paritutu Tank Farm

2.4.1 Site description

OMV Taranaki Ltd's (OMV) installation is located on the corner of Paritutu Road and Centennial Drive. It consists of five condensate storage tanks bunded into three separate areas (Figure 3). The tank bunds have been progressively upgraded, and they are all now lined and HSNO compliant.

Stormwater from the site is sampled to confirm compliance with consent conditions prior to being directed to a water/oil separator for treatment and discharge to the NPDC stormwater system on Centennial Drive to the coastal marine area via the piped Hongihongi Stream.

OMV hold coastal discharge permit **5542-2** to discharge treated and untreated stormwater from a petrochemical storage tank facility and hydrostatic test water into the coastal marine area of the Hongihongi Stream.



Figure 3 Aerial photograph of the OMV Paritutu Tank Farm

2.4.2 Results

2.4.2.1 Inspections

Three routine inspections were conducted at the site during the monitoring period on 28 August 2019, and 3 March and 1 July 2020.

The inspections focused on the bunding, stormwater drains, treatment systems, evidence of recent spills, and general housekeeping. During the first two visits, work was ongoing to the T-701 tank which included welding, painting, and maintenance. The work site was tidy with all hazardous chemicals appropriately stored and bunded.

During the inspections it was noted that stormwater in the bunds were free of sheens and visible contamination, and no evidence of spills or other issues were noted.

2.4.2.2 Results of discharge monitoring

One sample of stormwater was collected from the Paritutu Tank Farm site during the period under review. The results of the analyses are presented in Table 4. All results were within the historical range for the site and complied with the consented limits.

Date		01 Oct 2019	2000 2010 5
Time (NZST)	1240	2009-2019 Range	
Parameter	Units		
рН	рН	7.4	6.9-8.2
Temperature	°C	12.6	10.6-20.0
Conductivity	mS/cm	26.8	4.4-101.9
Suspended Solids	g/m³	< 3	<2-24
Hydrocarbon Analyses			
HC (C7 - C9)	g/m³	< 0.06	<0.06-0.10
HC (C10 - C14)	g/m³	< 0.2	<0.2
HC (C15 - C36)	g/m³	< 0.4	<0.4
Total HC	g/m³	< 0.7	<0.7

Table 4 OMV Paritutu Tank Farm stormwater discharge results, site STW002040

2.4.2.3 Results of self-monitoring

OMV also provided the results of stormwater sampling undertaken prior to discharge from the site. Samples were analysed for a range of parameters, and given an odour/visual assessment for hydrocarbons and suspended solids. Samples that exceeded certain limits or failed the odour/visual assessment were sent for further testing prior to discharge. The results supplied (Table 5) indicated that the water collected for discharge was of good quality with no re-testing required.

Table 5Summary of OMV Paritutu Tank Farm self-monitoring data from July 2019 to June 2020

Parameter	Temperature	рН	Chloride	Conductivity	Suspended Solids	Visual check for turbidity*	Visual check for hydrocarbons*
Units	°C	рН	g/m³	μS/cm	g/m³	Pass/Fail	Pass/Fail
Number	95	97	3	95	3	95/0	95/0
Minimum	8	6.00	69	35	3	-	-
Median	14	6.72	76	198	4	-	-
Maximum	21	8.20	97	588	10	-	-

Parameter	Temperature	рН	Chloride	Conductivity	Suspended Solids	Visual check for turbidity*	eck for for	
Units	°C	рН	g/m³	μS/cm	g/m³	Pass/Fail	Pass/Fail	
Consent limits	-	6-9	300	-	50	100	15	

*Visual check pass indicates <2 g/m³ hydrocarbons and <20 g/m³ suspended solids

NB The difference in conductivity units (mS/cm vs μ S/cm) between Tables 4 and 5.

2.4.3 Evaluation of performance

A tabular summary of the consent holder's compliance record for the period under review is set out in Table 6.

Table 6 Summary of performance for OMV Taranaki Ltd consent 5542-2

	Condition requirement	Means of monitoring during period under review	Compliance achieved?
1.	Catchment area not exceed 1.7 ha	Inspections	Yes
2.	Discharge not to have adverse effects on receiving waters	Inspections and sampling of receiving waters	Yes
3.	Limits on certain chemical parameters in discharge	Sampling of discharge and review of submitted data.	Yes
4.	Testing of hydrostatic test water prior to discharge	Review of submitted data – no discharge of hydrostatic test water this period	N/A
5.	Limits on certain chemical parameters in discharged test water	Review of submitted data – no discharge of hydrostatic test water this period	N/A
6.	Controls on any other contaminants in test water	Review of submitted data – no discharge of hydrostatic test water this period	N/A
7.	Maintenance of a contingency plan	Plan up-to-date as of August 2020	Yes
8.	Maintenance of a stormwater plan	Plan up-to-date as of August 2020	Yes
9.	Review provision	Next optional review in June 2026	N/A
	erall assessment of consent complia s consent	nce and environmental performance in respect of	High
		erformance in respect of this consent	High

During the year, OMV Taranaki Ltd demonstrated a high level of environmental and administrative performance with the resource consents as defined in Section 1.1.4.

2.5 Port Taranaki Ltd – fire water storage facility

2.5.1 Site description

This facility (Figure 4) was constructed to treat de-ballast water from vessels docked at the port. However, it has not been used for this purpose since 1996. Greymouth Petroleum Ltd took over the site from Methanex in 2008 to use the bunded area of the site as a holding facility for drilling fluids and produced water related to land based well-site drilling activities. The site no longer discharges any treated water to the Hongihongi Stream from this area. As the site surface is in generally poor condition and permeable, all stormwater collected within the bunded areas discharges into land through soakage. Port Taranaki Ltd (Port Taranaki) took over the site for fire water storage, with consent **9978-1** to discharge stormwater onto and into land from a bulk storage facility, being transferred to them on 25 July 2016.



Figure 4 Aerial photograph of the Port Taranaki bulk storage facility

2.5.2 Results

2.5.2.1 Inspections

Four routine inspections were conducted at the site during the monitoring period, on 23 July and 8 November 2019, and 25 February and 3 June 2020.

Inspections focused on the condition of the bunds, the presence and storage of hazardous substances, evidence of spills and general housekeeping.

During these inspections no issues were noted and the site was found to be compliant.

2.5.3 Evaluation of performance

A tabular summary of the consent holder's compliance record for the period under review is set out in Table 7.

Purpose: To discharge stormwater onto and into land from a bulk storage facility						
Co	Condition requirement Means of monitoring during period under review		Compliance achieved?			
1.	Adopt best practicable option	Inspections	Yes			
2.	No contaminants to reach surface water	Downstream sampling	Yes			
3.	No contamination of groundwater	Not assessed during review period	N/A			
4.	Notification prior to changes to processes or operations	No changes during period under review	N/A			
5.	Preparation and maintenance of a contingency plan	Received January 2015	Yes			
6.	Preparation and maintenance of a stormwater management plan	Received January 2015	Yes			
7.	Review provision	Next optional review in June 2026	N/A			
Overall assessment of consent compliance and environmental performance in respect of this consent						
Ov	Overall assessment of administrative performance in respect of this consent High					

Table 7Summary of performance for Port Taranaki consent 9978-1

During the year, Port Taranaki Ltd demonstrated a high level of both environmental and administrative performance and compliance with their resource consent.

2.6 Quantem – formerly Bulk Storage Terminals Ltd

2.6.1 Site description

Quantem operates a chemical storage facility on Centennial Drive, New Plymouth (Figure 5). Chemicals are transported to and from the facility by road tanker and by pipeline to the port. The resource consent for the site was formerly held by and is referred to in earlier Annual Reports as Bulk Storage Terminals Ltd (BST); this was changed in March 2020.

Quantem holds resource consent **0276-3** to discharge treated stormwater from a bulk storage site into the coastal marine area of Ngamotu Beach, and **4488-3** to discharge treated stormwater from an industrial chemical storage site into the coastal marine area of Ngamotu Beach. The site associated with consent 0276-3 was vacated in early 2020 and has since been leased by another company.



Figure 5 Aerial photograph of the Quantem site (associated with consent 4488-3 only)

2.6.2 Results

2.6.2.1 Inspections

Routine inspections of the site were undertaken on 23 July and 8 November 2019, and 25 February and 27 May 2020.

On each occasion the tank bunds, stormwater drains, and separators were checked, and an odour survey conducted. Quantem staff usually accompanied the Council inspector during inspections.

No issues were noted during any of the inspections. Onsite activities for the year included resilience testing of bund flooring sealant, hydro testing, and increasing the height of bund walls to improve containment.

2.6.2.2 Results of discharge monitoring

One sample of the site discharge was taken during the monitoring period, and the results of sample analysis are presented in Table 8. All results were within consent limits and historical ranges for the site.

Table 8Quantem stormwater discharge results, site STW001043

Date		30 Sep 2019	2000 2010 B		
Time (NZST)		0950	2009-2019 Range		
Parameter Units					
рН	рН	4.1	4.9-10.7		
Temperature	°C	12.5	9.7-19.8		
Conductivity	mS/cm	43.3	1.5-30.3		
Suspended Solids	g/m³	< 3	<2-96		
Hydrocarbon Analyses*					
HC (C7 - C9)	g/m³	< 0.06	<0.06		
HC (C10 - C14)	g/m³	< 0.2	<0.2		
HC (C15 - C36)	g/m³	< 0.4	<0.4		
Total HC	g/m³	< 0.7	<0.7		
*HC first measured in 2018-2019 monitoring year					

2.6.3 Evaluation of performance

Tabular summaries of the consent holder's compliance record for the period under review are set out in Table 9 and Table 10.

Table 9Summary of performance for Quantem consent 0276-3

Purpose: To discharge up to 30 litres/second of treated stormwater and waste saltwater from an oil terminal site into the coastal marine area of the Hongihongi Stream

	Condition requirement	Means of monitoring during period under review	Compliance achieved?
1.	Adopt best practice	Inspections and sampling	Yes
2.	Limit on catchment area	Inspections	Yes
3.	Limits on certain chemical parameters in discharge	Sampling	Yes
4.	Limit on effects in receiving waters	Inspections and sampling	Yes
5.	Maintenance and adherence to stormwater plan	Plan provided June 2016	Yes
6.	Maintenance of a contingency plan	Plan provided July 2018	Yes
7.	Notification of site changes	Site lease surrendered in March 2020	Yes
8.	Review provision	Next optional review in June 2026	N/A

Purpose: To discharge up to 30 litres/second of treated stormwater and waste saltwater from an oil terminal site into the coastal marine area of the Hongihongi Stream					
Condition requirement Means of monitoring during period under compliance achieved?					
Overall assessment of consent compliance this consent	High				
Overall assessment of administrative perfe	High				

Table 10Summary of performance for Quantem consent 4488-3

Purpose: To discharge up to 30 litres/second of treated stormwater and waste saltwater from an oil terminal site into the coastal marine area of the Hongihongi Stream

	Condition requirement	Means of monitoring during period under review	Compliance achieved?			
1.	Adopt best practice	Inspections and sampling	Yes			
2.	Limit on catchment area	Inspections	Yes			
3.	Limits on certain chemical parameters in discharge	Sampling	Yes			
4.	Limit on effects in receiving waters	Inspections and sampling	Yes			
5.	Maintenance and adherence to stormwater plan	Plan provided June 2016	Yes			
6.	Maintenance of a contingency plan	Plan provided July 2018	Yes			
7.	Notification of site changes	Change to consent holder processed March 2020	Yes			
8.	Review provision	Next optional review in June 2026	N/A			
	Overall assessment of consent compliance and environmental performance in respect of this consent					
Ov	Overall assessment of administrative performance in respect of this consent					

During the year, Quantem demonstrated a high level of environmental performance and a high level of administrative performance with the resource consents as defined in Section 1.1.4.

2.7 Z Energy Ltd

2.7.1 Site description

Z Energy holds discharge permit **1020-4** to discharge stormwater and treated wastewater from a petroleum storage facility into the Coastal Marine Area of Ngamotu Beach (via the Hongihongi Stream). The installation was primarily used for the storage of diesel which was then distributed from the site to a Centennial Drive site, or bunkered to vessels at Port Taranaki. Currently the site is held by Z Energy as a non-operating facility (Figure 6).



Figure 6 Aerial photograph of the Z Energy Ltd Ngamotu site

2.7.2 Results

2.7.2.1 Inspections

Four routine inspections were conducted at the site during the monitoring period, on 23 July and 8 November 2019, and 25 February and 3 June 2020.

The inspections focused on the bunding, stormwater drains, and evidence of recent spills, general housekeeping, and the condition of the separator.

There was no activity at the site and the tanks were observed to be empty during all four inspections. No issues were noted, and the site was found to be compliant.

2.7.3 Evaluation of performance

A tabular summary of the consent holder's compliance record for the period under review is set out in Table 11.

Table 11Summary of performance for Z Energy consent 1020-4

Purpose: To discharge stormwater and treated wastewater from a petroleum storage facility into the Coastal Marine Area of Ngamotu Beach

	Condition requirement	Means of monitoring during period under review	Compliance achieved?
1.	Adopt best practice	Inspections	Yes
2.	Limit on catchment area	Inspections	Yes
3.	Limits on certain chemical parameters in discharge	Samples not collected during the period under review	N/A
4.	Limit on effects in receiving waters	Receiving water sample	Yes
5.	Maintenance of a contingency plan	Plan provided June 2016	Yes
6.	Maintenance and adherence to stormwater plan	Plan provided May 2016	Yes
7.	Notification of site changes	No changes noted	Yes
8.	Lapse condition	Consent exercised	N/A
9.	Review provision	Next optional review in June 2026	N/A
	erall assessment of consent complia s consent	High	
Ov	erall assessment of administrative pe	High	

During the year, Z Energy Ltd demonstrated a high level of environmental and high level of administrative performance with the resource consents as defined in Section 1.1.4.

2.8 Hongihongi Stream

2.8.1 Inspections

Inspections of the Hongihongi Stream mouth were conducted in conjunction with industrial site inspections during the period under review. No conspicuous or adverse environmental effects were noted during any of the inspections.

2.8.2 Results of receiving environment monitoring

Samples were collected from two sites upstream, and downstream in the Hongihongi Stream, on the same day that samples of stormwater were collected from the various industrial sites. The results of the sample analysis are presented in Table 12.

Upstream and downstream samples were collected and analysed for conductivity, hydrocarbon concentration, pH, temperature, and turbidity.

Upstream (HGI000500) and downstream (HGI000990) samples had similar results for most parameters indicating little, if any, adverse effects on the stream from industries discharging stormwater. Turbidity increased quite significantly downstream, especially in the sample collected on 1 October 2019.

Date Site Time (NZST)		30 Se	30 Sep 2019		t 2019
		HGI000500	HGI000990	HGI000500	HGI000990
		1215	1300	1150	1310
Parameter	Units				
рН	рН	7.4	7.3	7.3	7
Temperature	°C	14	14.4	13.6	13.6
Conductivity	mS/cm	14.4	19.7	20.1	16
Turbidity	FNU	9.5	21	2.4	48
Hydrocarbon Analyse	es*	·			
HC (C7 - C9)	g/m³	< 0.06	< 0.06	< 0.06	< 0.06
HC (C10 - C14)	g/m³	< 0.2	< 0.2	< 0.2	< 0.2
HC (C15 - C36)	g/m³	< 0.4	< 0.4	< 0.4	< 0.4
Total HC	g/m³	< 0.7	< 0.7	< 0.7	< 0.7

Table 12 Hongihongi Stream surface water sampling results

2.8.3 Incidents, investigations, and interventions

The monitoring programme for the year was based on what was considered to be an appropriate level of monitoring, review of data, and liaison with the consent holders. During the year matters may arise which require additional activity by the Council, for example provision of advice and information, or investigation of potential or actual causes of non-compliance or failure to maintain good practices. A pro-active approach, that in the first instance avoids issues occurring, is favoured.

For all significant compliance issues, as well as complaints from the public, the Council maintains a database record. The record includes events where the individual/organisation concerned has itself notified the Council. Details of any investigation and corrective action taken are recorded for non-compliant events.

Complaints may be alleged to be associated with a particular site. If there is potentially an issue of legal liability, the Council must be able to prove by investigation that the identified individual/organisation is indeed the source of the incident (or that the allegation cannot be proven).

In the 2019-2020 period, the Council was not required to undertake significant additional investigations and interventions, or record incidents, in association with the conditions in resource consents held by companies in the Hongihongi catchment.

2.9 Discussion

2.9.1 Discussion of site performance

Industries within the Hongihongi catchment have the potential to cause major pollution events if the operations are not well managed and storage facilities kept in good state.

During the 2019-2020 monitoring period, inspections of sites found them to be generally tidy and well managed.

2.9.2 Environmental effects of exercise of consents

The Hongihongi Stream is piped for approximately 500 m before exiting at the western end of Ngamotu Beach, a popular recreational beach located near Port Taranaki. Inspections and the results of discharge monitoring at individual sites showed that consent conditions were being complied with. The results of sampling the Hongihongi Stream and foreshore inspections supported that there were no adverse effects occurring on either the stream or Ngamotu Beach.

2.9.3 Evaluation of performance

Tabular summaries of the compliance records for the year under review are set out in the relevant section for each consent holder.

During the year under review, all consent holders discharging in the Hongihongi catchment demonstrated a high level of environmental performance and compliance with the resource consents.

2.9.4 Recommendations from the 2018-2019 Annual Report

In the 2018-2019 Annual Report, it was recommended:

1. THAT, the monitoring of discharges to the coastal marine area via the Hongihongi Stream for the 2019-2020 year is maintained at the same level as in 2018-2019.

This recommendation was implemented.

2.9.5 Alterations to monitoring programmes for 2020-2021

In designing and implementing the monitoring programmes for air/water discharges in the region, the Council has taken into account:

- the extent of information already made available through monitoring or other means to date;
- its relevance under the RMA;
- the Council's obligations to monitor consented activities and their effects under the RMA;
- the record of administrative and environmental performances of the consent holder; and
- reporting to the regional community.

The Council also takes into account the scope of assessments required at the time of renewal of permits, and the need to maintain a sound understanding of industrial processes within Taranaki exercising resource consents.

It is proposed that for 2020-2021 the programme is implemented at a similar level to that of 2019-2020. It is also proposed that the Liquigas site (consent 4524-2) be moved to the Port Taranaki Industries Monitoring Programme, and the NZOSL BP site (consent 4672-2) now be included in this monitoring programme.

It should be noted that the proposed programme represents a reasonable and risk-based level of monitoring for the site(s) in question. The Council reserves the right to subsequently adjust the programme from that initially prepared, should the need arise if potential or actual non-compliance is determined at any time during 2020-2021.

3 Herekawe Catchment

3.1 Resource consents

The Companies hold seven resource consents, the details of which are summarised in Table 13 below. Summaries of the conditions attached to each permit are set out in the relevant 'Evaluation of Performance' section for each consent holder.

A summary of the various consent types issued by the Council is included in Appendix I, as are copies of all permits held by the Companies during the period under review.

There are consented discharges into the Herekawe Stream from the urban area to the north and east (New Plymouth District Council) and Corteva Agriscience (formerly Dow AgroSciences). Monitoring of the combined stormwater discharge is reported separately.

Consent holder	Consent number	Purpose of consent	Granted	Next review	Expiry
New Zealand Oil and Gas Services Ltd	7152-1	To discharge treated stormwater and hydrotest water	Sep 2007	June 2020	June 2026
Methanex Motunui	9880-1	To discharge stormwater from a methanol storage facility at the Omata tank farm 2 into the Herekawe Stream	Nov 2015	June 2020	June 2032
Ltd	9881-1	To discharge stormwater from a methanol storage facility at the Omata tank farm 1 into the Herekawe Stream	Nov 2015	June 2020	June 2032
Beach Energy Resources New Zealand (Kupe) Ltd	7368-1	To discharge treated stormwater into the Herekawe Stream and to discharge hydrotest water to land, where it may enter Lloyd Pond A, and into the Herekawe Stream	July 2009	June 2020	June 2026
	1316-3	To discharge stormwater and wastewater to land and water	Jan 2002	-	June 2020
OMV Ltd	1944-3	To discharge uncontaminated stormwater and treated stormwater onto land and into the Herekawe Stream	May 2008	June 2020	June 2026
New Plymouth District Council	5125-2	To discharge stormwater into the Herekawe Stream	Nov 2015	June 2020	June 2032

 Table 13
 Resource consents for activities in the Herekawe catchment

The operational boundaries of the consents monitored in the Herekawe catchment covered in this section are identified in Figure 7.



Figure 7 Consent holder property boundaries in the Herekawe catchment

3.2 Monitoring programme

3.2.1 Introduction

Section 35 of the RMA sets out an obligation for the Council to gather information, monitor, and conduct research on the exercise of resource consents, and the effects arising, within the Taranaki region. The Council is also required to assess the effects arising from the exercising of these consents and report upon them.

The Council may therefore make and record measurements of physical and chemical parameters, take samples for analysis, carry out surveys and inspections, conduct investigations, and seek information from consent holders.

The monitoring programme for the Herekawe catchment consisted of four primary components outlined below.

3.2.2 Programme liaison and management

There is generally a significant investment of time and resources by the Council in:

- ongoing liaison with resource consent holders over consent conditions and their interpretation and application;
- discussion over monitoring requirements;
- preparation for any consent reviews, renewals or new consent applications;
- advice on the Council's environmental management strategies and content of regional plans; and
- consultation on associated matters.

3.2.3 Site inspections

Each of the consent holders' sites were inspected over the monitoring period. The main points of interest were plant processes with potential or actual discharges to receiving watercourses, including contaminated stormwater and process wastewaters. Sources of data being collected by the consent holder were identified and accessed, so that performance in respect of operation, internal monitoring, and supervision could be reviewed by the Council. The neighbourhood was surveyed for environmental effects.

3.2.4 Chemical sampling

The Council undertook up to two discharge sampling runs at each site during the period under review. Site discharges and receiving waters (upstream and downstream of discharges, as well as the mixing zone) were sampled on each occasion and water quality parameters were analysed. Data from self-sampling by consent holders was also requested and reviewed.

3.2.5 Biomonitoring surveys

Biological surveys were performed on two occasions in the Herekawe Stream to assess whether stormwater discharges from the various sites have had any adverse effects on the macroinvertebrate communities of the stream.

3.3 Beach Energy Resources New Zealand (Kupe) Ltd

3.3.1 Site description

Beach Energy Resources New Zealand (Kupe) Ltd (Beach Energy) operates the Kupe Omata Tank Farm located on Centennial Drive, New Plymouth. The Tank Farm is a hydrocarbon storage facility covering approximately 1.5 hectares of land adjacent to the New Zealand Oil Services Limited storage facility (Figure 8).



Figure 8 Aerial photography of Beach Energy and NZOSL sites

The southern part of the site includes two hydrocarbon storage tanks. The northern part of the site, along the road frontage, includes a tanker unloading building, staff facilities and the stormwater treatment system. The stormwater treatment oil separator has a capacity of 9.6 m³. Stormwater directed to the treatment system includes the bunded area for the tanks and stormwater from the tank roofs. In the unlikely event that there are any spills in the tanker unloading facility, they are directed to an underground storage sump.

Beach Energy holds permit **7368-1** to discharge treated stormwater into the Herekawe Stream and to discharge hydrotest water to land, where it may enter Lloyd Pond A, and into the Herekawe Stream.

3.3.2 Results

3.3.2.1 Inspections

Two routine inspections were conducted at the site during the monitoring period, on 3 March and 3 June 2020.

Inspections focused on the condition of the bunds, the presence and storage of hazardous substances, evidence of spills, conditions of pipe work and general housekeeping. On both visits, the bunded areas were tidy and dry, and no dust or odours were noted. The stormwater interceptor system was operating as normal with no recent discharges.

During these inspections no issues were noted and the site was found to be compliant.

3.3.2.2 Results of discharge monitoring

Samples were collected by Council during the period under review. The results of the analysis are presented in Table 14. All results were within the historical range and complied with consented limits.

Date		01 Oct 2019	2000 2010 5
Time (NZST)		0825	2009-2019 Range
Parameter	Units		
рН	рН	7.1	6.7-7.5
Temperature	°C	10.0	12.1-19.2
Conductivity	mS/cm	35.5	3.5-48.9
Chloride	g/m³	86	6.3-128
Suspended Solids	g/m³	< 3	<2-13
Hydrocarbon Analyses*	·	·	·
HC (C7 - C9)	g/m³	< 0.06	<0.06
HC (C10 - C14)	g/m³	< 0.2	<0.2
HC (C15 - C36)	g/m³	< 0.4	<0.4
Total HC	g/m³	< 0.7	<0.7

 Table 14
 Beach Energy stormwater discharge sampling results, site IND002041

*HC first measured in 2018-2019 monitoring year

3.3.2.3 Results of self-monitoring

Beach Energy also undertook monthly sampling of the stormwater on the site, summarised in Table 15. This was analysed for pH, chloride, suspended solids and petroleum hydrocarbons. The results supplied indicated that the water collected for discharge was of high quality.

Table 15Summary of Beach Energy self-monitoring data from July 2019 to June 2020

Parameter	рН	Chloride	Suspended Solids	Hydrocarbons
Units	рН	g/m³	g/m³	g/m³
Number	12	12	9	11
Minimum	7	21	1	BLD*
Median	7	66	5	3
Maximum	9	227	18	BLD
Consent limits	6-9	300	50	15

*BLD = below detection limit

3.3.3 Evaluation of performance

A tabular summary of the consent holder's compliance record for the period under review is set out in Table 16.

Table 16 Summary of performance for Beach Energy consent 7368-1

Purpose: To discharge treated stormwater into the Herekawe Stream and to discharge hydrotest water to land, where it may enter Lloyd Pond A, and into the Herekawe Stream

	Condition requirement	Means of monitoring during period under review	Compliance achieved?
1.	Notify Council prior to discharging hydrotest water	No notifications received - No hydrotest water discharged during monitoring period	N/A
2.	Maintain a contingency plan	Up-to-date as of August 2016	Yes
3.	Adopt best practicable option	Inspections	Yes
4.	Process area stormwater to be directed for treatment prior to discharge	Inspections	Yes
5.	Hydrotest water to be filtered prior to discharge	No hydrotest water discharged during monitoring period	N/A
6.	Concentration limits for discharges to water	Sampling	Yes
7.	Concentration limits for discharges to land	Not sampled	N/A
8.	Discharge not to give rise to certain effects in the receiving waters	Inspections and sampling of receiving waters	Yes
9.	Consent holder to remedy erosion or scouring	Inspections - no erosion or scouring noted	N/A
10.	Consent holder to provide test results upon request	Results provided monthly	Yes
11.	Lapse condition	Consent exercised	N/A
12.	Review provision	No further option for review prior to expiry in 2026	N/A
	erall assessment of consent compliance consent	e and environmental performance in respect of	High
	erall assessment of administrative perfo	ormance in respect of this consent	High

During the year, Beach Energy demonstrated a high level of environmental and high level of administrative performance with the resource consents as defined in Section 1.1.4.

3.4 Methanex Motunui Ltd – Omata 1 and 2

3.4.1 Site description

Methanol from the Methanex Motunui and Waitara Valley production plants is pumped to the Omata 1 site for storage prior to being pumped to the Port Taranaki facility for loading onto tankers. The Omata 2 site has been decommissioned for several years with no product stored on the site. Some work was carried out on the site in 2014, but at present it remains in a decommissioned state. Methanex originally held certificates of compliance for the discharge of stormwater from both sites. However Methanex applied for consents for both these sites and these were granted in November 2015.

Discharge permits **9880-1** (Omata 2) and **9881-1** (Omata 1) cover the discharge of stormwater from a methanol storage facility at the Omata tank farm into the Herekawe Stream.

3.4.2 Results

3.4.2.1 Inspections

Two routine inspections were conducted at the site during the monitoring period, on 3 March and 3 June 2020.

Inspections focused on the condition of the bunds, the presence and storage of hazardous substances, evidence of spills, conditions of pipe work and general housekeeping. On both visits, Omata 2 site was tidy and unoccupied at the time.

Omata 1 site was busy during each of the two visits with a major bund refurbishment project underway. This work included re-contouring the bund, installing a HDPE liner, installing a new sump in the pipe area to enable work to be carried out safely and reduce the risk of unplanned discharges. During both visits the bund area was dry with no discharges noted.

During these inspections no issues were noted and the sites were found to be compliant.

3.4.2.2 Results of discharge monitoring

Samples were collected from the Methanex Omata 1 and 2 sites during the period under review. The results of discharge sampling from Methanex Omata 1 are presented in Table 17 and Methanex Omata 2 are presented in Table 18 . All results were within historical ranges and complied with consented limits.

Table 17	Methanex Omata 1 stormwater discharge results, site STW001074

Date		01 Oct 2019	2000-2010 Person
Time (NZST)		1025	2009-2019 Range
Parameter Units			
рН	рН	6.5	6.4-7.0
Temperature	°C	15.6	14.1-15.9
Conductivity	mS/cm	10.1	1.2-12.2
Chloride	g/m³	25	2.6-27
Suspended Solids	g/m³	< 3	<2-<3
Methanol g/m³		< 3	<1-12
Hydrocarbon Analyses*			
HC (C7 - C9)	g/m³	< 0.06	<0.06

Date		01 Oct 2019	2009-2019 Range
Time (NZST)		1025	2003 2013 Range
Parameter	Units		
HC (C10 - C14)	g/m³	< 0.2	<0.2
HC (C15 - C36)	g/m³	< 0.4	<0.4
Total HC	g/m³	< 0.7	<0.7

*HC first measured in 2018-2019 monitoring year

Table 18 Methanex Omata 2 stormwater discharge results, site STW002039

Date		01 Oct 2019	2020 2010 B
Time (NZST)		1035	2009-2019 Range
Parameter Units			
рН	рН	6.7	6.8-7.6
Temperature	°C	15.1	6.0-15.9
Conductivity	mS/cm	17.8	2.0-33.4
Chloride	g/m³	44	4.1-94.1
Suspended Solids	g/m³	3	<2-45
Methanol	g/m³	< 3	<1-<2
Hydrocarbon Analyses*		·	·
HC (C7 - C9)	g/m³	< 0.06	<0.06
HC (C10 - C14)	g/m³	< 0.2	<0.2
HC (C15 - C36)	g/m³	< 0.4	<0.4
Total HC	g/m³	< 0.7	<0.7

*HC first measured in 2018-2019 monitoring year

3.4.2.3 Results of self-monitoring

Consent conditions require that Methanex notify Council prior to discharge and provide sampling results as part of that notification. During the period under review the Council received and reviewed these results and found that they complied with the consented contaminant limits and notification requirements.

The self-monitoring data for Omata 1 Tank A (Table 19), Tank B (Table 20), and the total stormwater at Omata 2 (Table 21) are summarised below.

Table 19 Methanex Omata 1 – Tank A bund stormwater results

Parameter	рН	Methanol	Visual Check Hydrocarbons	Suspended Solids	Chloride
Units	рН	g/m³	Pass/Fail*	g/m³	g/m³
Number	6.0	6	6/0	6	6
Minimum	6.5	0	-	<6	3
Median	6.9	0	-	<6	11
Maximum	7.2	0	-	16	31

Parameter	рН	Methanol	Visual Check Hydrocarbons	Suspended Solids	Chloride
Units	рН	g/m³	Pass/Fail*	g/m³	g/m³
Consent limits	6-9	15	-	100	50

Table 20 Methanex Omata 1 – Tank B bund stormwater results

Parameter	рН	Methanol	Visual Check Hydrocarbons	Suspended Solids	Chloride
Units	рН	g/m³	Pass/Fail*	g/m³	g/m³
Number	7.0	7	7/0	7	7
Minimum	6.5	0	-	<6	3
Median	6.7	0	-	<6	23
Maximum	8.8	0	_	9	38
Consent limits	6-9	15	_	100	50

Table 21 Methanex Omata 2 – combined bund stormwater results

Parameter	рН	Methanol	Visual Check Hydrocarbons	Suspended Solids	Chloride
Units	рН	g/m³	Pass/Fail*	g/m³	g/m³
Number	4.0	4.0	4/0	4	4
Minimum	6.5	0.0	-	<6	6
Median	7.1	0.0	-	8	15
Maximum	7.4	0.0	-	10	42
Consent limits	6-9	15	-	100	50

* Visual check pass indicates <2 g/m³ hydrocarbons

3.4.3 Evaluation of performance

Tabular summaries of the consent holder's compliance record for the period under review are set out in Table 22 and Table 23.

Table 22Summary of performance for Methanex consent 9881-1

Purpose: To discharge stormwater from a methanol storage facility at the Omata tank farm 1 into the Herekawe Stream						
Condition requirementMeans of monitoring during period under reviewCompliance achieved?						
1.	Adopt best practice	Inspections	Yes			
2.	Catchment area not to exceed 3.6 Ha	Inspections	Yes			
3.	Exercise in accordance with supplied information	Inspections	Yes			

Condition requirement	Means of monitoring during period under review	Compliance achieved?
4. Limits on contaminants	Council sampling and Methanex sampling	Yes
5. Consent holder test discharge	Results received	Yes
6. Notification of discharge	Notification received	Yes
7. Limits on effects	Inspections and sampling	Yes
8. Contingency plan	Liaison with consent holder	Yes
9. Management planning	Liaison with consent holder	Yes
10. Notification of site changes	Inspection	N/A
11. Review condition	Next optional review in June 2026	N/A
Overall assessment of consent com of this consent	pliance and environmental performance in respect	High
	e performance in respect of this consent	High

Purpose: To discharge stormwater from a methanol storage facility at the Omata tank farm 1 into the

Table 23 Summary of performance for Methanex consent 9880-1

Purpose: To discharge stormwater from a methanol storage facility at the Omata tank farm 2 into the Herekawe Stream

	Condition requirement	Means of monitoring during period under review	Compliance achieved?
1.	Adopt best practice	Inspections	Yes
2.	Catchment area not to exceed 2.6 Ha	Inspections	Yes
3.	Exercise in accordance with suppled information	Inspections	Yes
4.	Limits on contaminants	Council sampling and Methanex sampling	Yes
5.	Consent holder test discharge	Results received	Yes
6.	Notification of discharge	Notification received	Yes
7.	Limits on effects	Inspections and sampling	Yes
8.	Contingency plan	Liaison with consent holder	Yes
9.	Management planning	Liaison with consent holder	Yes

Purpose: To discharge stormwater from a methanol storage facility at the Omata tank farm 2 into the Herekawe Stream			
Condition requirement	Means of monitoring during period under review	Compliance achieved?	
10. Notification of site changes	Inspection	N/A	
11. Review condition	Next optional review in June 2026	N/A	
Overall assessment of consent complia this consent	High		
Overall assessment of administrative p	erformance in respect of this consent	High	

During the year, Methanex demonstrated a high level of environmental and administrative performance

with the resource consents as defined in Section 1.1.4.

3.5 New Zealand Oil Services Ltd

3.5.1 Site description

New Zealand Oil Services LTD (NZOSL) operates a bulk fuel storage and distribution site, providing the Taranaki region with diesel and petrol. Bulk product is pumped from ships at the port to the NZOSL tank farm where it is stored, and used to fill tanker trucks for delivery. Post mix proprietary fuel additives are also stored on site.

The site is approximately three hectares in size (Figure 8), and there are four tanks onsite for storing hydrocarbons, which are contained in a bunded area. Stormwater from the bunded area is manually directed to a three stage separator after it is checked to ensure there is no contamination.

There is also a truck wash and truck parking on the site. Discharges from the truck wash site are directed to the New Plymouth District Council trade waste system. Stormwater discharges from the truck parking area are directed to the three stage separator.

NZOSL holds discharge permit **7152-1** allowing the discharge of treated stormwater and hydrotest water from a hydrocarbon storage facility into the Herekawe Stream.

3.5.2 Results

3.5.2.1 Inspections

Two routine inspections were conducted at the site during the monitoring period, on 3 March and 3 June 2020.

Inspections focused on the condition of the bunds, the presence and storage of hazardous substances, evidence of spills, and general housekeeping. On both visits, the site was tidy and dry with no visible surface water, and the interceptor was clear with no sheens or odours. It was noted that the interceptor is regularly sucked out as part of normal operating procedures.

During these inspections no issues were noted and the site was found to be compliant.

3.5.2.2 Results of discharge monitoring

One sample was collected from the separator at the NZOSL site during the monitoring period, and the results of the analysis are presented in. The sample was generally found to be within historical ranges and compliant with consent conditions.

Date Time (NZST)		01 Oct 2019	2009-2019 Range	
		0810	j	
Parameter Units				
рН	рН	7.1	6.9-7.7	
Temperature	°C	12.8	10.2-19.2	
Conductivity	mS/cm	31.9	5.6-32.9	
Chloride	g/m³	72	8.4-66.2	
Suspended Solids	g/m³	< 3	<2-15	
Hydrocarbon Analyses*				
HC (C7 - C9)	g/m³	< 0.06	<0.06	

Table 24 NZOSL stormwater discharge results, site STW002038

Date Time (NZST)		01 Oct 2019 0810	2009-2019 Range
Parameter	Units		
HC (C10 - C14)	g/m³	< 0.2	<0.2
HC (C15 - C36)	g/m³	< 0.4	<0.4
Total HC	g/m³	< 0.7	<0.7

*HC first measured in 2018-2019 monitoring year

3.5.3 Evaluation of performance

A tabular summary of the consent holder's compliance record for the period under review is set out in Table 25.

Table 25 Summary of performance for NZOSL consent 7152-1

Purpose: To discharge treated stormwater and hydrotest water from a hydrocarbon storage facility into the Herekawe Stream

	Condition requirement	Means of monitoring during period under review	Compliance achieved?
1.	Adopt best practicable option	Inspections	Yes
2.	Exercise of consent to be undertaken in accordance with documentation submitted in support of application	Inspections	Yes
3.	Area stormwater discharged from not to exceed 1.6 ha	Inspections	Yes
4.	All stormwater from bunded areas to be directed for treatment prior to discharge	Inspections	Yes
5.	Up to 90% of uncontaminated reticulated water may be discharged through the interceptor bypass	Inspections	Yes
6.	Hazardous storage areas are to be bunded with drainage to sumps	Inspections	Yes
7.	No discharge from truck washing operations to stormwater	Inspections	Yes
8.	Limits on discharge concentrations	Samples collected	Yes
9.	Consent holder to test concentrations of contaminants in hydrotest water to ensure compliance with SC9	No discharge of hydrotest water during period under review	N/A
10.	Notification of commencement of discharges of hydrotest water	No discharge of hydrotest water during period under review	N/A
11.	Contingency plan required	Plan on file	Yes

Purpose: To discharge treated stormwater and hydrotest water from a hydrocarbon storage facility into the Herekawe Stream			
Condition requirement	Means of monitoring during period under review	Compliance achieved?	
12. Adhere to management plan required	Yes		
13. Review provision	No further option for review prior to expiry in 2026	N/A	
Overall assessment of consent complia of this consent	High		
Overall assessment of administrative p	erformance in respect of this consent	High	

Overall assessment of administrative performance in respect of this consent
High
Uvring the year. New Zealand Oil Services Ltd demonstrated a high level of both environmental

During the year, New Zealand Oil Services Ltd demonstrated a high level of both environmental performance and administrative performance with their resource consent as defined in Section 1.1.4.

3.6 OMV Taranaki Ltd – Energy Infrastructure Ltd (EIL) site

3.6.1 Site description

The OMV Taranaki Ltd (OMV) EIL site includes three crude oil storage tanks and an 18 inch pipeline to the Newton King wharf for load out of product. A road tanker unloading facility, export pumps and a control room are included within the facilities. Crude oil from the McKee, Waihapa, Kaimiro, Maui, Ngatoro and Pohokura fields is collected and stored in the storage tanks prior to shipping through Port Taranaki. Stormwater from the site is sampled to confirm compliance with consent conditions prior to being directed to an oil/water separator for treatment and discharge to the Herekawe Stream.

OMV holds discharge permit **1316-3** which covers the discharge of up to 3,120 m³/day (36 L/s) of treated and untreated stormwater including bleed-off from tank de-watering and hydrostatic test water from a liquid hydrocarbon storage facility into the Herekawe Stream. The consent also allows for the discharge of untreated stormwater onto and into land during periods of bund construction and maintenance works.

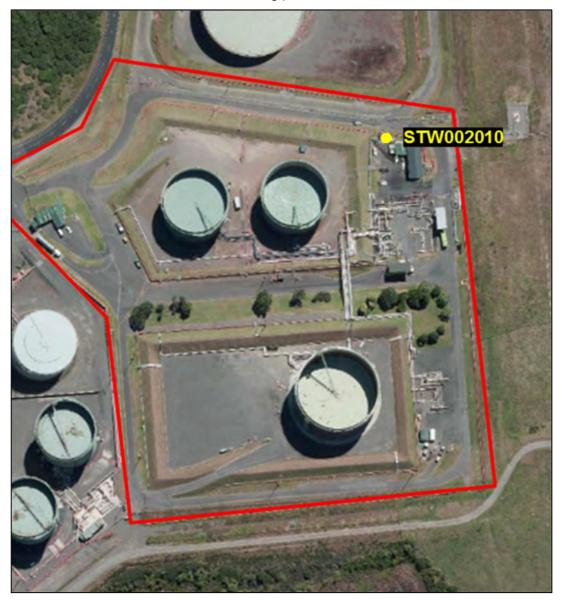


Figure 9 Aerial photograph of the OMV EIL site

3.6.2 Results

3.6.2.1 Inspections

Routine inspections of the site were undertaken on 28 August 2019, and 27 February and 1 July 2020.

On each occasion the tank bunds, stormwater drains, firewater system, the separator, the nature of any discharges, and the general site condition were checked. On all visits, the site was tidy and well bunded, and the interceptor was clear with no sheens or odours. The separator was not discharging on two of the three inspections. It was also noted that spill kits and drain seal mats were stored at various intervals around the site.

During these inspections no issues were noted and the site was found to be compliant.

3.6.2.2 Results of discharge monitoring

Stormwater discharge samples were collected by the Council from the EIL facilities on one occasion during the period under review.

The results of the analysis are presented in Table 26, and were within historical ranges and consent limits for all parameters.

Date	Date 01 Oct 2019		2000 2010 Den re	
Time (NZST)		0855	2009-2019 Range	
Parameter	Units			
рН	рН	6.8	6.3-7.6	
Temperature	°C	11.8	13.0-23.2	
Conductivity	mS/cm	16.6	2.8-30.5	
Chloride	g/m³	37	6.3-74.3	
Suspended Solids	g/m³	39	<2-32	
Hydrocarbon Analyses*				
HC (C7 - C9)	g/m³	< 0.06	<0.06	
HC (C10 - C14)	g/m³	< 0.2	<0.2	
HC (C15 - C36)	g/m³	< 0.4	<0.4	
Total HC	g/m³	< 0.7	<0.7	

 Table 26
 OMV EIL stormwater discharge sampling results, site STW002010

*HC first measured in 2018-2019 monitoring year

3.6.2.3 Results of self-monitoring

OMV also provided the results of stormwater sampling undertaken prior to discharge from the site. Samples were analysed for a range of parameters, and given an odour/visual assessment for hydrocarbons and suspended solids. Samples that exceeded certain limits or failed the odour/visual assessment were sent for further testing prior to discharge. The results supplied (Table 27) indicated that the water collected for discharge was of good quality with no re-testing required.

Parameter	Temperature	рН	Conductivity	Visual check for turbidity*	Visual check for hydrocarbons*
Units	°C	рН	μS/cm	Pass/Fail	Pass/Fail
Number	46	46	46	46/0	46/0
Minimum	8	6.04	41	-	-
Median	14	6.66	126	-	-
Maximum	21	7.28	301	-	-
Consent limits	-	6-9	-	100	15

Table 27Summary of OMV EIL self-monitoring data from July 2019 to June 2020

*Visual check pass indicates <2 g/m³ hydrocarbons and <20 g/m³ suspended solids

NB The difference in conductivity units (mS/cm vs µS/cm) between Tables 26 and 27.

3.6.3 Evaluation of performance

A tabular summary of the consent holder's compliance record for the period under review is set out in Table 28.

Table 28Summary of performance for OMV EIL consent 1316-3

Purpose: To discharge up to 3120 m³/day (36 L/s) of treated and untreated stormwater including bleed-off from tank de-watering and hydrostatic test water from a liquid hydrocarbon storage facility into the Herekawe Stream and to discharge untreated stormwater onto and into land during bund construction and maintenance

	Condition requirement	Means of monitoring during period under review	Compliance achieved?
1.	Adoption of best practicable option	Inspections	Yes
2.	Limit on stormwater catchment area	Inspections	Yes
3.	Provision of a contingency plan	Plan received	Yes
4.	All contaminated site water to be treated prior to discharge	Inspections	Yes
5.	Stormwater system to be designed, managed and maintained in accordance with application documentation	Inspections	Yes
6.	Above ground hazardous substances storage areas to be bunded	Inspections	Yes
7.	Limits on certain parameters in the discharge	Sampling of discharge	Yes
8.	Discharge not to cause increase in temperature or BOD in receiving waters	Not assessed	N/A

Purpose: To discharge up to 3120 m³/day (36 L/s) of treated and untreated stormwater including bleed-off from tank de-watering and hydrostatic test water from a liquid hydrocarbon storage facility into the Herekawe Stream and to discharge untreated stormwater onto and into land during bund construction and maintenance

Condition requirement	Means of monitoring during period under review	Compliance achieved?
 Discharge not to give rise to certain effects in the receiving waters 	Inspections and sampling of receiving waters	Yes
10. Annual preparation and maintenance of a contingency plan	Plan received	Yes
11. Preparation and maintenance of operation and management plan	Plan received	Yes
12. Consent to be exercised in accordance with operation and management plan	Inspections	Yes
 Notification of Council prior to changes to operation and management plan 	No changes in monitoring year under review	N/A
14. Council to be advised in writing prior to reinstatement of site and reinstatement to be minimise effects on stormwater quality	Site still in use	N/A
15. Review provision	No further option for review prior to expiry	N/A
Overall assessment of consent complia this consent	nce and environmental performance in respect of	High
Overall assessment of administrative p	High	

During the year, OMV Taranaki Ltd demonstrated a high level of environmental and administrative performance with the resource consents as defined in Section 1.1.4.

3.7 OMV Taranaki Ltd – T-3500 site

3.7.1 Site description

This OMV site consists of a single 35,000 m³ condensate storage tank (T-3500) inside an earth bund, ancillary fire-fighting and operating systems and a control building (Figure 10). T-3500 is currently used to store Pohokura condensate. There is equipment on site for loading and unloading condensate from road tankers and for loading glycol-contaminated water for return to the Pohokura Production Station. Facilities also exist for transferring product from T-3500 via the Energy Infrastructure Ltd (EIL) tank farm and to the port.

Uncontaminated stormwater from road drains is discharged directly to the Herekawe Stream. Potentially contaminated stormwater is generated in two areas: the T-3500 tank bunded area; and the general service area where the load out pumps and general service pumps are located.

Stormwater from these two areas is sampled to confirm compliance with consent conditions prior to being directed to an oil-water separator for treatment and discharge to the Herekawe Stream.

OMV holds discharge permit **1944-3** which allows the discharge of uncontaminated stormwater and treated stormwater onto land and into the Herekawe Stream, via the existing piped stormwater drain. The consent also allows for discharge of wastewater which is a by-product of maintenance activities at the Maui condensate storage facility, including hydrostatic test water and tank dewatering water, onto land.




Figure 10 Aerial photograph of the OMV T-3500 site

3.7.2 Results

3.7.2.1 Inspections

Routine inspections of the site were undertaken on 28 August 2019, and 3 March and 1 July 2020.

On each occasion the tank bunds, stormwater drains, the nature of any discharge, the firewater system, the separator, and the overall site condition were checked. On all three visits, the site was tidy and the interceptor was clear with no sheens or odours. It was noted during the August 2019 visit that AFFF (firefighting foam) was stored on temporary bunds and there was no sign of spills or containment issues. The tank bund was dry on two of the three inspections.

No issues were noted and the site was found to be compliant with consent conditions during all inspections.

3.7.2.2 Results of discharge monitoring

Stormwater discharge samples were collected by the Council from the T-3500 facilities on one occasion during the period under review.

The results of the analysis are presented in Table 29, and were within historical ranges and consent limits for all parameters.

Date Time (NZST)		01 Oct 2019	2009-2019 Range
		0905	Loos Loos hange
Parameter	Units		
рН	рН	6.9	6.1-7.6
Temperature	°C	12.3	10.8-20.9
Conductivity	mS/cm	24.2	4.1-40.2
Chloride	g/m³	48	6.9-79.0
Suspended Solids	g/m³	4	<2-100
Hydrocarbon Analyses*	·	·	
HC (C7 - C9)	g/m³	< 0.06	<0.06
HC (C10 - C14)	g/m³	< 0.2	<0.2
HC (C15 - C36)	g/m³	< 0.4	<0.4
Total HC	g/m³	< 0.7	<0.7

 Table 29
 OMV T-3500 stormwater discharge sampling results, site STW002008

*HC first measured in 2018-2019 monitoring year

3.7.2.3 Results of self-monitoring

OMV also provided the results of stormwater sampling undertaken prior to discharge from the site. Samples were analysed for a range of parameters, and given an odour/visual assessment for hydrocarbons and suspended solids. Samples that exceeded certain limits or failed the odour/visual assessment were sent for further testing prior to discharge. The results supplied (Table 30) indicated that the water collected for discharge was of good quality with no re-testing required.

Parameter	Temperature	рН	Conductivity	Visual check for turbidity*	Visual check for hydrocarbons*
Units	°C	рН	μS/cm	Pass/Fail	Pass/Fail
Number	27	27	27	27/0	27/0
Minimum	10	6.00	13	-	-
Median	14	6.56	158	-	-
Maximum	22	7.11	334	-	-
Consent limits	_	6-9	_	100	15

Table 30Summary of OMV T-3500 self-monitoring data from July 2019 to June 2020

*Visual check pass indicates <2 g/m³ hydrocarbons and <20 g/m³ suspended solids

NB The difference in conductivity units (mS/cm vs µS/cm) between Tables 26 and 27.

3.7.3 Evaluation of performance

A tabular summary of the consent holder's compliance record for the period under review is set out in Table 31.

Table 31 Summary of performance for OMV T-3500 consent 1944-3

Purpose: To discharge uncontaminated stormwater and treated stormwater onto land and into the Herekawe Stream, via the existing piped stormwater drain, and wastewater which is a by-product of maintenance activities at the Maui condensate storage facility, including hydrostatic test water and tank dewatering water, onto land

	Condition requirement	Means of monitoring during period under review	Compliance achieved?
1.	Provide sample results	Data provided	Yes
2.	Concentration limits in discharge	Sampling and data review	Yes
3.	Types of discharges to land permitted	Not exercised	N/A
4.	Discharge to land rate limit	Not exercised	N/A
5.	Discharges to land to spread evenly over discharge area	Not exercised	N/A
6.	No surface ponding to be caused by discharge to land	Not exercised	N/A
7.	Notification prior to discharge of wastewater	Not exercised	N/A
8.	Concentration limits in land discharge	Not exercised	N/A
9.	Test wastewater prior to discharge	Not exercised	N/A
10.	Keep record of wastewater discharge	Not exercised	N/A

Purpose: To discharge uncontaminated stormwater and treated stormwater onto land and into the Herekawe Stream, via the existing piped stormwater drain, and wastewater which is a by-product of maintenance activities at the Maui condensate storage facility, including hydrostatic test water and tank dewatering water, onto land

	Condition requirement	Means of monitoring during period under review	Compliance achieved?
11.	Notification of wastewater spill	Not exercised	N/A
12.	Adopt best practice	Inspection	Yes
13.	Consent exercised in accordance with information supplied	Programme management and inspection	Yes
14.	Provision and adherence to a stormwater management plan	Up-to-date as of June 2017	Yes
15.	Provision and adherence to a contingency plan	Plan received	Yes
16.	Any above ground hazardous substances storage areas to be bunded	Inspection	Yes
17.	Contaminated stormwater to be directed through treatment system	Inspection	Yes
18.	Review condition	Next optional review in June 2020, recommendation attached in section 3.10.6	N/A
	erall assessment of consent com his consent	pliance and environmental performance in respect	High
Ove	erall assessment of administrativ	e performance in respect of this consent	High

During the year, OMV Taranaki Ltd demonstrated a high level of environmental and administrative performance with the resource consents as defined in Section 1.1.4.

3.8 Herekawe Stream

3.8.1 Inspections

Inspections of the Herekawe Stream were made in conjunction with industrial site inspections, and no conspicuous or adverse environmental effects were noted during these visits.

3.8.2 Results of receiving environment monitoring

The Herekawe Stream was sampled at two sites upstream (HRK000085) and downstream (HRK000097) of the combined Omata Tank Farm discharge (refer to Figure 7) on one occasion during the period under review. The results of this sampling are presented in Table 32.

Date		01 Oct	: 2019
Site		HRK000085	HRK000097
Time (NZST)		1215	1234
Parameter	Units		
рН	рН	7.6	7.5
Temperature	°C	13.3	13.2
Conductivity	mS/cm	18.0	18.4
Chloride	g/m³	26	27
Turbidity	FNU	2.7	3
Methanol	g/m³	< 3	< 3
Hydrocarbon Analyses*			
HC (C7 - C9)	g/m³	< 0.06	< 0.06
HC (C10 - C14)	g/m³	< 0.2	< 0.2
HC (C15 - C36)	g/m³	< 0.4	< 0.4
Total HC	g/m³	< 0.7	< 0.7

 Table 32
 Herekawe Stream surface water sampling results

*HC first measured in 2018-2019 monitoring year

Results were similar between the upstream and downstream sites, indicating that there were little, if any, adverse effects on the stream from stormwater discharges from the Omata Tank Farm sites.

3.8.3 Biomonitoring

The Council's standard 'kick-sampling' technique was used at two established sites (Figure 11) on 8 November 2019 and 3 February 2020, to collect streambed macroinvertebrates from the Herekawe Stream. Samples were sorted and identified to provide the number of taxa (richness) and MCI and SQMCI scores for each site.

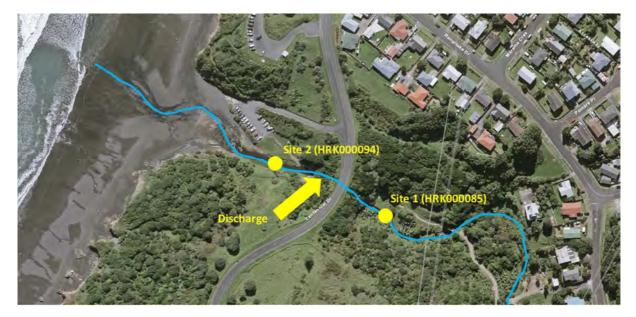


Figure 11 Biomonitoring sites in the Herekawe Stream

The MCI is a measure of the overall sensitivity of the macroinvertebrate community to the effects of nutrient pollution in streams. It is based on the presence/absence of taxa with varying degrees of sensitivity to pollution. The SQMCI takes into account taxa abundance as well as sensitivity to pollution, and may reveal more subtle changes in communities. Significant differences in either the MCI or the SQMCI between sites indicate the degree of adverse effects (if any) of the discharges being monitored and enable the overall health of the macroinvertebrate communities to be determined.

During the spring survey there was a typical, moderate to moderately low taxa richness found at both sites indicating that stormwater discharges were not toxic to the macroinvertebrate community present at the 'impact site'. MCI scores indicated that both the control and impact site were in 'fair' health. There was a decrease in MCI score at the impact site compared with the control site, which was attributed to differences in habitat quality, and was within historical medians. The control site had a SQMCI score indicating 'fair' health while the impact site had a score indicating 'poor' health. However, the scores were not significantly different from each other and to historical medians. This suggested no difference in macroinvertebrate health to either the control or impact sites.

In summer the macroinvertebrate taxa richness at site 1 was moderate while site 2 was moderately low. The 'control' site (site 1) was three taxa higher than the 'impact' site (site 2); however, there was no indication that there were any significant toxic discharges preceding the survey. The higher taxa number recorded at site 1 was probably due to greater habitat diversity than was present at site 2 (e.g. larger range of substrate types). Taxa richness is the most robust index when ascertaining whether a macroinvertebrate community has been exposed to toxic discharges such as petrochemicals that could be discharged by the Omata Tank Farm. When exposed to toxic chemicals, macroinvertebrates may die and be swept downstream or deliberately drift downstream as an avoidance mechanism (catastrophic drift). The lack of any discernible impact on taxa richness at site 2 strongly indicates that no toxic discharges have been occurring.

MCI scores indicated that site 1 was in 'fair' health and site 2 was in 'poor' health. There was a significant decrease in MCI score at the impact site compared with the control site by 12 units, however this is congruent with historical medians which indicate that there is usually a significant decrease in a downstream direction by 16 units. This downstream decrease is likely due to habitat-related factors and potentially also from saline intrusion during very high tides.

The SQMCI can be more sensitive to organic pollution compared with the MCI. Site 1 and 2 both had SQMCI scores indicating 'fair' health. The scores were not significantly different from each other and to

historical medians. This suggested no difference in macroinvertebrate health between the control and impact sites.

The community composition between the two sites had some similarities such as high numbers of snails, which is to be expected given their proximity to each other and similar historical survey results. As has been found in past surveys, the bottom site (site 2) had more taxa that preferred lentic (pond) habitats than site 1.

Overall, the results indicate that stormwater discharges have not been significantly affecting the macroinvertebrate communities of the Herekawe stream.

Copies of the full biological monitoring reports can be obtained from the Council on request.

3.8.4 Investigations, interventions, and incidents

The monitoring programme for the year was based on what was considered to be an appropriate level of monitoring, review of data, and liaison with the consent holders. During the year matters may arise which require additional activity by the Council, for example provision of advice and information, or investigation of potential or actual causes of non-compliance or failure to maintain good practices. A pro-active approach, that in the first instance avoids issues occurring, is favoured.

For all significant compliance issues, as well as complaints from the public, the Council maintains a database record. The record includes events where the individual/organisation concerned has itself notified the Council. Details of any investigation and corrective action taken are recorded for non-compliant events.

Complaints may be alleged to be associated with a particular site. If there is potentially an issue of legal liability, the Council must be able to prove by investigation that the identified individual/organisation is indeed the source of the incident (or that the allegation cannot be proven).

In the 2019-2020 period, the Council was not required to undertake significant additional investigations and interventions, or record incidents, in association with any of the consents held by companies in the Herekawe catchment.

3.9 Discussion

3.9.1 Discussion of site performance

Activities at the Omata Tank Farm have the potential to cause major pollution events if the operations are not well managed. During the monitoring period, inspections of sites found them to be generally tidy and well managed. No concerns about the operation of site stormwater systems were raised.

3.9.2 Environmental effects of exercise of consents

The Herekawe Stream discharges onto Back Beach, a popular recreational beach located south of Paritutu Rock. As well as the combined discharge from the Omata Tank Farm, it also receives New Plymouth District Council and Corteva Agriscience stormwater from a drain on the true right bank of the Herekawe Stream just below the combined discharge.

In the monitoring period under review, there was no evidence to demonstrate that the discharges from the Omata Tank Farm had any adverse effect on the receiving waters of the Herekawe Stream. This is supported by the findings of the biological surveys, inspections and the results obtained from discharge and receiving waters sampling.

3.9.3 Evaluation of performance

Tabular summaries of the compliance records for the period under review are set out in the relevant section for each consent holder.

During the period under review, Beach Energy, Methanex, NZOSL, and OMV all demonstrated a high level of environmental performance and compliance with the resource consents.

3.9.4 Recommendation from the 2018-2019 Annual Report

In the 2018-2019 Annual Report, it was recommended:

1. THAT, the monitoring of discharges to the Herekawe Stream in the 2019-2020 year is maintained at the same level as in 2018-2019.

This recommendation was implemented.

3.9.5 Alterations to monitoring programmes for 2020-2021

In designing and implementing the monitoring programmes for air/water discharges in the region, the Council has taken into account:

- the extent of information already made available through monitoring or other means to date;
- its relevance under the RMA;
- the Council's obligations to monitor consented activities and their effects under the RMA;
- the record of administrative and environmental performances of the consent holder; and
- reporting to the regional community.

The Council also takes into account the scope of assessments required at the time of renewal of permits, and the need to maintain a sound understanding of industrial processes within Taranaki exercising resource consents.

It is proposed that for 2020-2021 the programme remains unchanged to that of 2019-2020.

It should be noted that the proposed programme represents a reasonable and risk-based level of monitoring for the site(s) in question. The Council reserves the right to subsequently adjust the programme

from that initially prepared, should the need arise if potential or actual non-compliance is determined at any time during 2020-2021.

4 Other port area coastal marine area discharges

4.1 Resource consents

Three companies hold four consents for discharges to the coastal marine area (CMA), as shown in . These are summarised in Table 33. Summaries of the conditions attached to each permit are set out in the relevant 'Evaluation of Performance' section for each consent holder.

Copies of the consents are attached in Appendix III.

Consent holder	Consent number	Purpose of consent	Granted	Next review	Expiry
New Plymouth District Council	5183-2	To discharge stormwater from an urban area into the coastal marine area of the Tasman Sea across the Ngamotu Beach foreshore	Aug 2015	June 2020	June 2032
Seaport Land Company Ltd (formerly held by Fonterra Ltd)	0671-4	To discharge cooling water and groundwater seepage from an onsite reservoir into the New Plymouth District Council reticulated stormwater network that discharges to Ngamotu Beach	August 2020	June 2026	June 2030
Molten Metals	9974-1	To discharge stormwater from scrap metal storage and processing into the New Plymouth District Council reticulated stormwater system (to the CMA).	Sept 2014	June 2020	June 2032
Ltd	9975-1	To discharge contaminants onto and into land associated with scrap metal storage and processing.	Sept 2014	June 2020	June 2032

 Table 33
 Resource consents held for other discharges to the CMA



4.2 Molten Metals Ltd

4.2.1 Site description

Molten Metals receives, stores, and processes scrap metals in various forms. The site is approximately 1.28 ha and is located on Centennial Drive in New Plymouth (Figure 13). Although the site is classified as being within the Herekawe Stream catchment, stormwater discharges which leave the site enter the New Plymouth District Council's (NPDC) reticulation network along Centennial Drive.

Materials are received at the site and stored on an unsealed surface; the materials being stored are not covered and so as they begin to degrade contaminants are discharged onto and into land, which have the potential to become entrained within the stormwater discharges. In most instances the materials brought onto site are processed into smaller pieces to enable easier transport, which can result in contaminants discharging onto and into land, and therefore have the potential to become entrained within the stormwater discharges.

Molten Metals hold discharge permit **9974-1** allowing the discharge of stormwater from scrap metal storage and processing into the NPDC reticulated stormwater system, and discharge permit **9975-1** allowing the discharge of contaminants onto and into land associated with scrap metal storage and processing.



Figure 13 Aerial photograph of the Molten Metals site

4.2.2 Results

4.2.2.1 Inspections

Routine inspections of the site were undertaken on 28 August and 8 November 2019, and 27 February and 5 June 2020.

On each occasion the site surface, interceptor system and discharges were checked. Onsite activities during these visits included stockpiling of material for metal recovery, gas axing, fluid recovery, and maintenance work on the compactor. Regular maintenance of the stormwater system, including cleaning drain filters and

sumps, was noted during most visits, however during the final site inspection it was found that one of the stormwater drains had become blocked during a heavy downpour and was flowing offsite. Staff onsite were informed at the time, and immediately undertook to clear the drain and ensure that all stormwater was captured and directed to the interceptor prior to discharge off the site. Molten Metals have since undertaken a thorough investigation and review of the stormwater system to assess potential for upgrades.

In general the site was observed to be tidy and any issues were that were noted during the inspections were addressed at the time by staff onsite.

4.2.2.2 Results of discharge monitoring

Samples of the stormwater discharge were collected on one occasion in wet weather, and the results are summarised in Table 34.

Date	Date		2009-2019 Range	
Time (NZST)		1230	2009-2019 Kange	
Parameter	Units			
рН	рН	7.6	7.3-8.3	
Temperature	°C	12.6	13.2-17.6	
Conductivity	mS/cm	53.6	22.5-58.8	
Suspended Solids	g/m³	530	34-1,980	
Turbidity	FNU	670	23-3,000	
Metal Analyses (Acid Soluble)	·			
Copper	g/m³	0.35	0.03-3.03	
Lead	g/m³	0.45	<0.05-1.92	
Zinc	g/m³	5.3	0.174-12.4	
Metal Analyses (Dissolved)	·			
Copper	g/m³	0.0094	<0.01-0.22	
Zinc	g/m³	0.5	0.043-0.98	
Hydrocarbon Analyses*		- <u> </u>		
HC (C7 - C9)	g/m³	< 0.06	0.08	
HC (C10 - C14)	g/m³	0.2	<1.0	
HC (C15 - C36)	g/m³	4	<2	
Total HC	g/m³	4.2	<4	

Table 34 Molten Metals stormwater discharge sampling results, site STW001145

*HC first measured in 2018-2019 monitoring year

Most results were within the historical range and consent condition limits, with one exception. The suspended solids concentration of the discharge was measured at 530 g/m³, above the 100 g/m³ consent limit. This was within the historical range of results for the site, and continues to show that there is not sufficient sediment entrainment within the stormwater system. Molten Metals has since undertaken to investigate and plan to implement upgrades to the stormwater system to ensure any discharges offsite are within consent conditions.

4.2.3 Evaluation of performance

Tabular summaries of the consent holder's compliance record for the period under review are set out in Table 35 and Table 36.

Table 35 Summary of performance for Molten Metals consent 9974-1

Pu	rpose: To discharge stormwater from scro	ap metal storage and processing	
	Condition requirement	Means of monitoring during period under review	Compliance achieved?
1.	Best practicable option to prevent or minimise adverse environmental effects	Inspections	No- sediment entrainment not controlled
2.	Stormwater catchment not to exceed 1.3 ha	Inspections	Yes
3.	Limits on constituents in discharge	Sampling	No – suspended solids above limit, an ongoing issue
4.	Provision of a contingency plan	Provided	Yes
5.	Provision of Stormwater Management Plan	Provided	Yes
6.	Notification prior to changes in processes or operations at site	No changes during period under review	N/A
7.	Review provision	Next optional review in June 2026	N/A
	erall assessment of consent compliance a s consent	nd environmental performance in respect of	Improvement Required
Ov	erall assessment of administrative perforn	nance in respect of this consent	High

Table 36 Summary of performance for Molten Metals consent 9975-1

Purpose: To discharge contaminants onto and into land associated with scrap metal storage and processing

	a upose. To userange containinants onto and into tana associated with setup inetial storage and processing				
	Condition requirement	Means of monitoring during period under review	Compliance achieved?		
1.	Best practicable option to prevent or minimise adverse environmental effects	Inspections and incident investigations	No- sediment entrainment not controlled		
2.	Discharge not to result in contaminants on adjacent property	No sampling undertaken during monitoring period	N/A		
3.	Limits on heavy metal concentrations in soil	No sampling undertaken during monitoring period	N/A		
4.	Limits on hydrocarbons in soil	No sampling undertaken during monitoring period	N/A		
5.	Soil standards to be met prior to expiry	N/A	N/A		

Pu	pose: To discharge contaminants onto	and into land associated with scrap metal stord	ige and processing
	Condition requirement	Means of monitoring during period under review	Compliance achieved?
6.	Soil standards to be met prior to surrender	N/A	N/A
7.	No contamination of groundwater	No sampling undertaken during monitoring period	N/A
8.	Notification prior to changes in processes or operations at site	No changes during period under review	N/A
9.	Review provision	Next optional review in June 2020, recommendation attached in section 4.5.6	N/A
	erall assessment of consent compliance a s consent	and environmental performance in respect of	Improvement Required
Ove	erall assessment of administrative perfor	mance in respect of this consent	High

Purpose: To discharge contaminants onto and into land associated with scrap metal storage and processing

During the year an improvement was required in Molten Metals Ltd environmental performance and compliance with the resource consents as defined in Section 1.1.4. During the year it was found that there was a non-compliance in regards to the concentration of suspended solids in the discharge sample. This is an ongoing issue and Molten Metals have since taken steps to address and improve sediment control at the site. Overall Molten Metal's administrative performance was high.

4.3 New Plymouth District Council

4.3.1 Site description

New Plymouth District Council (NPDC) holds consent to discharge stormwater onto Ngamotu Beach. The catchment area for this stormwater is largely from the unnamed catchment 61 and a small area of the adjacent Huatoki Catchment. The catchment is a mix of residential and industrial property and the discharge contains stormwater, Fonterra cooling water, and the remnant flow of an unnamed tributary.

Discharge permit **5183-2** covers the discharge of stormwater from an urban area into the coastal marine area of the Tasman Sea across the Ngamotu Beach foreshore.

4.3.2 Results

4.3.2.1 Inspections

Routine inspections of the site were undertaken on 28 August and 8 November 2019, and 27 February and 27 May 2020.

The inspections focused on the presence of odour, discolouration, foams, and sheens at the discharge point. During these inspections no issues were noted.

4.3.2.2 Results of discharge monitoring

Samples of the stormwater discharge onto Ngamotu Beach were collected on one occasion in wet weather, and the results are summarised in Table 37. All results were within historical ranges.

Table 37	NPDC stormwater	discharge same	lina results.	site STW001091

Date		30 Sep 2019	2009-2019 Range
Time (NZST)		1230	2005-2015 Kange
Parameter	Units		
рН	рН	7.6	7.2-7.8
Temperature	°C	14.4	17.2-21.5
Conductivity	mS/cm	23.6	13.0-35.0
Suspended Solids	g/m³	9	3-11
Hydrocarbon Analyses*			
HC (C7 - C9)	g/m³	< 0.06	<0.06
HC (C10 - C14)	g/m³	< 0.2	<0.2
HC (C15 - C36)	g/m³	< 0.4	<0.4
Total HC	g/m³	< 0.7	<0.7

*HC first measured in 2018-2019 monitoring year

4.3.3 Evaluation of performance

A tabular summary of the consent holder's compliance record for the period under review is set out in Table 38.

	Condition requirement	Means of monitoring during period under review	Compliance achieved?
1.	The stormwater discharged shall be from an area not exceeding 50 ha	Inspections	Yes
2.	Stormwater catchment not to exceed 1.3 ha	Programme management and consent holder liaison	Yes
3.	Limits of effects on receiving environment	Inspections	Yes
4.	Limits on contaminant concentrations in discharge	Sampling	Yes
5.	Review condition	Next optional review in June 2026	Yes
	erall assessment of consent comp his consent	liance and environmental performance in respect	High
Ov	erall assessment of administrative	performance in respect of this consent	High

Table 38Summary of performance for NPDC consent 5183-2

During the year, NPDC demonstrated a high level of environmental and administrative performance with the resource consents as defined in Section 1.1.4.

4.4 Seaport Land Company Ltd

Seaport Land Company Ltd (Seaport) operates a site in New Plymouth that was formerly held by Fonterra Ltd and operated as a coolstore since 1896 (Figure 14). Water used for cooling was discharged to a holding pond on the site, which overflows via a stormwater drain onto Ngamotu Beach. Oily water seeping from a disused oil well on the site, that was active between 1910 and 1920, is discharged through a separator to the holding pond. The site is no longer operating as an active coolstore, however the infrastructure is still in place.

Seaport holds coastal discharge permit 0671-3 allowing the discharge of up to 960 m³ /day of cooling water and 7.2 m³/day of groundwater seepage from a reservoir at the rear of the Company's installation via a stormwater drain onto Ngamotu Beach.



Figure 14 Aerial photograph of the Seaport site

4.4.1 Results

4.4.1.1 Inspections

Routine inspections of the site were undertaken on 23 July 2019, and 25 February and 9 June 2020.

The inspections focused on the cooling water pond, evidence of spills, stormwater drains, oil separator, and the discharge outlet at Ngamotu Beach. The temperature of the discharge from the cooling pond was also recorded.

No issues were noted during the inspections and the temperature of the discharge was compliant with consent conditions.

4.4.1.2 Evaluation of performance

A tabular summary of the consent holder's compliance record for the period under review is set out in Table 39.

Table 39	Summary of	performance f	for Seaport o	consent 0671-3
----------	------------	---------------	---------------	----------------

Purpose: To discharge up to 960 m³/day of cooling water and 7.2 m³/day of groundwater seepage from a reservoir at the rear of the company's installation via a stormwater drain onto Ngamotu Beach

	Condition requirement	Means of monitoring during period under review	Compliance achieved?
1.	Adoption of best practicable option	Inspections	Yes
2.	Exercise of consent in accordance with application	Inspections	Yes
3.	Limits temperature of water	Sampling of discharge	Yes
4.	Discharge not to contain water treatment chemicals	Inspection, sampling and liaison with consent holder	Yes
5.	Discharge not to have adverse effects on Ngamotu Beach	Inspections and sampling	Yes
6.	Limits on certain chemical parameters in discharge	Sampling of discharge	Yes
7.	Review provision	Next optional review in June 2026	N/A
Overall assessment of consent compliance and environmental performance in respect of this consent			High
Ov	High		

During the year, Seaport demonstrated a high level of environmental and administrative performance with the resource consents as defined in Section 1.1.4.

4.5 Discussion

4.5.1 Discussion of performance

Seaport and NPDC demonstrated a high level of performance with no issues in regard to compliance. Levels of suspended solids in stormwater in the sample collected from Molten Metals were non-compliant with the consent limit for suspended solids. Onsite practices were not sufficient for effective contaminant control throughout the monitoring year, however Molten Metals have since undertaken to review and upgrade the stormwater system to ensure consent compliance.

4.5.2 Environmental effects of exercise of consents

The discharges from Seaport and NPDC enter Ngamotu Beach at or about the high water mark. Inspections and sampling indicate that no adverse effects are occurring as a result of the discharge.

Molten Metals discharge to the CMA on the eastern side of Paritutu. The elevated levels of suspended solids found in this discharge are of concern. If these are kept to within consented limits, the levels of metals in the discharge would be expected to be in acceptable ranges. Monitoring and inspections will continue to be used to assess the effectiveness of the planned upgrades to the existing stormwater system, and document improvements to potential environmental effects.

4.5.3 Evaluation of performance

Tabular summaries of the compliance records for the period under review are set out in the relevant section for each consent holder.

During the period under review, NPDC and Fonterra demonstrated a high level of environmental performance and compliance with the resource consents. An improvement is required in Molten Metals' environmental performance and compliance with the resource consents.

4.5.4 Recommendation from the 2018-2019 Annual Report

In the 2018-2019 Annual Report, it was recommended:

1. THAT, the monitoring of discharges to the coastal marine and port area in the 2019-2020 year is maintained at the same level as in 2018-2019.

This recommendation was implemented.

4.5.5 Alterations to monitoring programmes for 2020-2021

In designing and implementing the monitoring programmes for air/water discharges in the region, the Council has taken into account:

- the extent of information already made available through monitoring or other means to date;
- its relevance under the RMA;
- the Council's obligations to monitor consented activities and their effects under the RMA;
- the record of administrative and environmental performances of the consent holder; and
- reporting to the regional community.

The Council also takes into account the scope of assessments required at the time of renewal of permits, and the need to maintain a sound understanding of industrial processes within Taranaki exercising resource consents.

It is proposed that for 2020-2021 the programme remains unchanged to that of 2019-2020.

It should be noted that the proposed programme represents a reasonable and risk-based level of monitoring for the site(s) in question. The Council reserves the right to subsequently adjust the programme from that initially prepared, should the need arise if potential or actual non-compliance is determined at any time during 2020-2021.

5 Summary of recommendations

- 1. THAT, the monitoring of discharges to the coastal marine area via the Hongihongi Stream for 2020-2021 year is implemented at a similar level to that of 2019-2020.
- 2. THAT, the site held by Liquigas (consent 4524-2) be moved to the Port Taranaki Industries Monitoring Programme, and the former BP site currently held by NZOSL (consent 4672-2) now be included in this, the Port Area Industrial Monitoring Programme.
- 3. THAT, the monitoring of discharges to the Herekawe Stream in the 2020-2021 year is maintained at the same level as in 2019-2020.
- 4. THAT, the monitoring of other discharges to the coastal marine and port area in the 2020-2021 year is maintained at the same level as in 2019-2020.
- 5. THAT, should there be issues with environmental or administrative performance in 2020-2021, monitoring may be adjusted to reflect any additional investigation or intervention as deemed necessary.

Glossary of common terms and abbreviations

The following abbreviations and terms may be used within this report:

Biomonitoring	Assessing the health of the environment using aquatic organisms.
Bund	A wall around a tank to contain its contents in the case of a leak.
Conductivity	Conductivity, an indication of the level of dissolved salts in a sample, usually measured at 25°C and expressed in μ S/cm.
E-Waste	Electronic waste
Fresh	Elevated flow in a stream, such as after heavy rainfall.
g/m³	Grams per cubic metre, and equivalent to milligrams per litre (mg/L). In water, this is also equivalent to parts per million (ppm), but the same does not apply to gaseous mixtures.
Hydrocarbons	A measure of the total petroleum hydrocarbons (TPH), expressed as petroleum hydrocarbon fractions.
Incident	An event that is alleged or is found to have occurred that may have actual or potential environmental consequences or may involve non-compliance with a consent or rule in a regional plan. Registration of an incident by the Council does not automatically mean such an outcome had actually occurred.
Intervention	Action/s taken by Council to instruct or direct actions be taken to avoid or reduce the likelihood of an incident occurring.
Investigation	Action taken by Council to establish what were the circumstances/events surrounding an incident including any allegations of an incident.
L/s	Litres per second.
MCI	Macroinvertebrate community index; a numerical indication of the state of biological life in a stream that takes into account the sensitivity of the taxa present to organic pollution in stony habitats.
mS/m	Millisiemens per metre.
Mixing zone	The zone below a discharge point where the discharge is not fully mixed with the receiving environment. For a stream, conventionally taken as a length equivalent to 7 times the width of the stream at the discharge point.
μS/cm	Microsiemens per centimetre.
NTU	Nephelometric Turbidity Unit, a measure of the turbidity of water.
O&G	Oil and grease, defined as anything that will dissolve into a particular organic solvent (e.g. hexane). May include both animal material (fats) and mineral matter (hydrocarbons).
рН	A numerical system for measuring acidity in solutions, with 7 as neutral. Numbers lower than 7 are increasingly acidic and higher than 7 are increasingly alkaline. The scale is logarithmic i.e. a change of 1 represents a ten-fold change in strength. For example, a pH of 4 is ten times more acidic than a pH of 5.
Physicochemical	Measurement of both physical properties (e.g. temperature, clarity, density) and chemical determinants (e.g. metals and nutrients) to characterise the state of an environment.
Resource consent	Refer Section 87 of the RMA. Resource consents include land use consents (refer Sections 9 and 13 of the RMA), coastal permits (Sections 12, 14 and 15), water permits (Section 14) and discharge permits (Section 15).

RMA	Resource Management Act 1991 and including all subsequent amendments.
SS	Suspended solids.
SQMCI	Semi quantitative macroinvertebrate community index.
Temp	Temperature, measured in °C (degrees Celsius).
Turb	Turbidity, expressed in NTU.
UI	Unauthorised Incident.

For further information on analytical methods, contact a Science Services Manager.

Bibliography and references

- Taranaki Regional Council, (2020): Biomonitoring of the Herekawe Stream in relation to the Omata Tank Farm and other stormwater discharges, in February 2020. Internal Memorandum DS131.
- Taranaki Regional Council, (2020): Biomonitoring of the Herekawe Stream in relation to the Omata Tank Farm and other stormwater discharges, in November 2019. Internal Memorandum DS126.
- Taranaki Regional Council (2020): Port Area Industrial Catchments Monitoring Programme Annual Report 2018-2019. Technical Report 19-94.
- Taranaki Regional Council (2019): Port Area Industrial Catchments Monitoring Programme Annual Report 2017-2018. Technical Report 18-86.
- Taranaki Regional Council (2017): Port Area Industrial Catchments Monitoring Programme Annual Report 2016-2017. Technical Report 17-69.
- Taranaki Regional Council (2016): Port Area Industrial Catchments Monitoring Programme Annual Report 2015-2016. Technical Report 16-97.
- Taranaki Regional Council (2015): *Hongihongi and Herekawe Streams Joint Monitoring Programme Annual Report 2014-2015.* Technical Report 15-60.
- Taranaki Regional Council (2013): *Hongihongi and Herekawe Streams Joint Monitoring Programme Biennial Report 2012-2014*. Technical Report 14-60.
- Taranaki Regional Council (2013): *Hongihongi and Herekawe Streams Joint Monitoring Programme Annual Report 2011-2012.* Technical Report 12-87.
- Taranaki Regional Council (2012): Hongihongi and Herekawe Streams Joint Monitoring Programme Annual Report 2010-2011.Technical Report 11-76.
- Taranaki Regional Council (2011): *Hongihongi and Herekawe Streams Joint Monitoring Programme Annual Report 2009-2010.* Technical Report 10-77.
- Taranaki Regional Council (2010): *Hongihongi and Herekawe Streams Joint Monitoring Programme Annual Report 2008-2009.* Technical Report 09-27.
- Taranaki Regional Council (2008): Hongihongi and Herekawe Streams Joint Monitoring Programme Annual Report 2007-2008. Technical Report 08-10.
- Taranaki Regional Council (2007): Hongihongi and Herekawe Streams Joint Monitoring Programme Annual Report 2006-2007.Technical Report 07-115.
- Taranaki Regional Council (2006): *Hongihongi and Herekawe Streams Joint Monitoring Programme Annual Report 2005-2006.* Technical Report 06-21.
- Taranaki Regional Council (2005): *Hongihongi and Herekawe Streams Joint Monitoring Programme Annual Report 2004-2005.* Technical Report 05-56.
- Taranaki Regional Council (2004): Hongihongi and Herekawe Streams Joint Monitoring Programme Annual Report 2003-2004. Technical Report 04-103.
- Taranaki Regional Council (2003): Hongihongi and Herekawe Streams Joint Monitoring Programme Annual Report 2002-2003. Technical Report 03-48.
- Taranaki Regional Council (2002): *Hongihongi and Herekawe Streams Joint Monitoring Programme Annual Report 2001-2002.* Technical Report 02-65.

- Taranaki Regional Council (2001): Hongihongi and Herekawe Streams Joint Monitoring Programme Annual Report 2000/2001. Technical Report 01-36.
- Taranaki Regional Council (2000): Hongihongi and Herekawe Streams Joint Monitoring Programme Annual Report 1999/2000. Technical Report 00-11.
- Taranaki Regional Council (1999): Hongihongi and Herekawe Streams Joint Monitoring Programme Annual Report 1998/99. Technical Report 99-41.
- Taranaki Regional Council (1998): Hongihongi and Herekawe Streams Joint Monitoring Programme Annual Report 1997/98. Technical Report 98-13.
- Taranaki Regional Council (1997): Hongihongi and Herekawe Streams Joint Monitoring Programme Annual Report 1996/97. Technical Report 97-22.
- Taranaki Regional Council (1996): Hongihongi and Herekawe Streams Joint Monitoring Programme Annual Report 1995/96. Technical Report 96-30.
- Taranaki Regional Council (1995): Hongihongi and Herekawe Streams Joint Monitoring Programme Annual Report 1994/95.Technical Report 95-16.

Appendix I

Resource consents held by companies in the Hongihongi catchment

(For a copy of the signed resource consent please contact the TRC Consents department)

Water abstraction permits

Section 14 of the RMA stipulates that no person may take, use, dam or divert any water, unless the activity is expressly allowed for by a resource consent or a rule in a regional plan, or it falls within some particular categories set out in Section 14. Permits authorising the abstraction of water are issued by the Council under Section 87(d) of the RMA.

Water discharge permits

Section 15(1)(a) of the RMA stipulates that no person may discharge any contaminant into water, unless the activity is expressly allowed for by a resource consent or a rule in a regional plan, or by national regulations. Permits authorising discharges to water are issued by the Council under Section 87(e) of the RMA.

Air discharge permits

Section 15(1)(c) of the RMA stipulates that no person may discharge any contaminant from any industrial or trade premises into air, unless the activity is expressly allowed for by a resource consent, a rule in a regional plan, or by national regulations. Permits authorising discharges to air are issued by the Council under Section 87(e) of the RMA.

Discharges of wastes to land

Sections 15(1)(b) and (d) of the RMA stipulate that no person may discharge any contaminant onto land if it may then enter water, or from any industrial or trade premises onto land under any circumstances, unless the activity is expressly allowed for by a resource consent, a rule in a regional plan, or by national regulations. Permits authorising the discharge of wastes to land are issued by the Council under Section 87(e) of the RMA.

Land use permits

Section 13(1)(a) of the RMA stipulates that no person may in relation to the bed of any lake or river use, erect, reconstruct, place, alter, extend, remove, or demolish any structure or part of any structure in, on, under, or over the bed, unless the activity is expressly allowed for by a resource consent, a rule in a regional plan, or by national regulations. Land use permits are issued by the Council under Section 87(a) of the RMA.

Coastal permits

Section 12(1)(b) of the RMA stipulates that no person may erect, reconstruct, place, alter, extend, remove, or demolish any structure that is fixed in, on, under, or over any foreshore or seabed, unless the activity is expressly allowed for by a resource consent, a rule in a regional plan, or by national regulations. Coastal permits are issued by the Council under Section 87(c) of the RMA.

Coastal Permit Pursuant to the Resource Management Act 1991 a resource consent is hereby granted by the Taranaki Regional Council

Name of	Bulk Storage Terminals Limited	
Consent Holder:	PO Box 9	
	New Plymouth 4340	

- Decision Date: 19 November 2015
- Commencement Date: 19 November 2015

Consent Granted:	To discharge treated stormwater from a bulk storage site into the coastal marine area of Ngamotu Beach
Expiry Date:	1 June 2032
Review Date(s):	June 2020, June 2026 and in accordance with special condition 8
Site Location:	41 Centennial Drive, New Plymouth
Legal Description:	Lot 1 DP 10656, Lot 1 DP 18842 (Discharge source & site)
Grid Reference (NZTM)	1689258E-5675928N
Catchment:	Hongihongi Tasman

a. The consent holder shall pay to the Taranaki Regional Council all the administration, monitoring and supervision costs of this consent, fixed in accordance with section 36 of the Resource Management Act, 1991.

Special conditions

- 1. The consent holder shall at all times adopt the best practicable option, as defined in section 2 of the Resource Management Act 1991, to prevent or minimise any adverse effects on the environment from the exercise of this consent.
- 2. The stormwater discharged shall be from an area not exceeding 1.98 ha.
- 3. Constituents of the discharge shall meet the standards shown in the following table.

<u>Constituent</u>	Standard
pH	Within the range 6.0 to 9.0
suspended solids	Concentration not greater than 100 gm ⁻³
total recoverable hydrocarbons	Concentration not greater than 15 gm ⁻³

This condition shall apply before entry of the treated stormwater into the receiving waters at a designated sampling point approved by the Chief Executive, Taranaki Regional Council.

- 4. At the point at which the discharge enters the coastal marine area, the discharge shall not, either by itself or in combination with other discharges, give rise to any or all of the following effects in the receiving water:
 - a) the production of any conspicuous oil or grease films, scums or foams, or floatable or suspended materials;
 - b) any conspicuous change in the colour or visual clarity;
 - c) any emission of objectionable odour;
 - d) the rendering of fresh water unsuitable for consumption by farm animals;
 - e) any significant adverse effects on aquatic life.
- 5. The consent holder shall maintain and regularly update a 'Contingency Plan' that details measures and procedures that will be undertaken to prevent, and to avoid environmental effects from, a spillage or any discharge of contaminants not authorised by this consent. The plan shall be provided to the Taranaki Regional Council by 1 March 2016, and approved by the Chief Executive, Taranaki Regional Council, acting in a certification capacity.

- 6. By 1 March 2016, the site shall be operated in accordance with a 'Management Plan' prepared by the consent holder and approved by the Chief Executive, Taranaki Regional Council, acting in a certification capacity. The plan shall detail how the site is to be managed to minimise the contaminants that become entrained in the stormwater and shall include as minimum:
 - a) the loading and unloading of materials;
 - b) maintenance of conveyance systems;
 - c) sampling and analysis of stormwater;
 - d) procedures for releasing stormwater;
 - e) general housekeeping; and
 - f) inspection and maintenance of the interceptor system.

Note: A Stormwater Management Plan template is available in the Environment section of the Taranaki Regional Council's web site <u>www.trc.govt.nz</u>.

- 7. The consent holder shall notify the Chief Executive, Taranaki Regional Council, prior to making any changes to the processes or operations undertaken at the site, or the chemicals used or stored on site that could alter the nature of the discharge. Any such change shall then only occur following receipt of any necessary approval under the Resource Management Act 1991. Notification shall include the consent number, a brief description of the activity consented and an assessment of the environmental effects of any changes, and be emailed to <u>consents@trc.govt.nz</u>.
- 8. In accordance with section 128 and section 129 of the Resource Management Act 1991, the Taranaki Regional Council may serve notice of its intention to review, amend, delete or add to the conditions of this resource consent by giving notice of review:
 - a) during the month of June 2020 and/or June 2026 and/or
 - b) within 3 months of receiving a notification under special condition 7 above;

for the purpose of ensuring that the conditions are adequate to deal with any adverse effects on the environment arising from the exercise of this resource consent, which were either not foreseen at the time the application was considered or which it was not appropriate to deal with at the time.

Signed at Stratford on 19 November 2015

For and on behalf of Taranaki Regional Council

Coastal Permit Pursuant to the Resource Management Act 1991 a resource consent is hereby granted by the Taranaki Regional Council

Name of	Bulk Storage Terminals Limited	
Consent Holder:	PO Box 9	
	New Plymouth 4340	

- Decision Date: 19 November 2015
- Commencement Date: 19 November 2015

Consent Granted:	To discharge treated stormwater from an industrial chemical storage site into the coastal marine area of Ngamotu Beach
Expiry Date:	1 June 2032
Review Date(s):	June 2020, June 2026 and in accordance with special condition 8
Site Location:	41 Centennial Drive, New Plymouth
Legal Description:	Lot 1 DP 19306 (Discharge source & site)
Grid Reference (NZTM)	1689137E-5675878N
Catchment:	Hongihongi Tasman

a. The consent holder shall pay to the Taranaki Regional Council all the administration, monitoring and supervision costs of this consent, fixed in accordance with section 36 of the Resource Management Act, 1991.

Special conditions

- 1. The consent holder shall at all times adopt the best practicable option, as defined in section 2 of the Resource Management Act 1991, to prevent or minimise any adverse effects on the environment from the exercise of this consent.
- 2. The stormwater discharged shall be from an area not exceeding 0.485 ha.
- 3. Constituents of the discharge shall meet the standards shown in the following table.

<u>Constituent</u>	<u>Standard</u>
рН	Within the range 6.0 to 9.0
suspended solids	Concentration not greater than 100 gm ⁻³
total recoverable hydrocarbons	Concentration not greater than 15 gm ⁻³

This condition shall apply before entry of the treated stormwater into the receiving waters at a designated sampling point approved by the Chief Executive, Taranaki Regional Council.

- 4. At the point at which the discharge enters the coastal marine area, the discharge shall not, either by itself or in combination with other discharges, give rise to any or all of the following effects in the receiving water:
 - a) the production of any conspicuous oil or grease films, scums or foams, or floatable or suspended materials;
 - b) any conspicuous change in the colour or visual clarity;
 - c) any emission of objectionable odour;
 - d) the rendering of fresh water unsuitable for consumption by farm animals;
 - e) any significant adverse effects on aquatic life.
- 5. The consent holder shall maintain and regularly update a 'Contingency Plan' that details measures and procedures that will be undertaken to prevent, and to avoid environmental effects from, a spillage or any discharge of contaminants not authorised by this consent. The plan shall be provided to the Taranaki Regional Council by 1 March 2016, and approved by the Chief Executive, Taranaki Regional Council, acting in a certification capacity.

- 6. By 1 March 2016, the site shall be operated in accordance with a 'Management Plan' prepared by the consent holder and approved by the Chief Executive, Taranaki Regional Council, acting in a certification capacity. The plan shall detail how the site is to be managed to minimise the contaminants that become entrained in the stormwater and shall include as minimum:
 - a) the loading and unloading of materials;
 - b) maintenance of conveyance systems;
 - c) sampling and analysis of stormwater;
 - d) procedures for releasing stormwater;
 - e) general housekeeping; and
 - f) inspection and maintenance of the interceptor system.

Note: A Stormwater Management Plan template is available in the Environment section of the Taranaki Regional Council's web site <u>www.trc.govt.nz</u>.

- 7. The consent holder shall notify the Chief Executive, Taranaki Regional Council, prior to making any changes to the processes or operations undertaken at the site, or the chemicals used or stored on site that could alter the nature of the discharge. Any such change shall then only occur following receipt of any necessary approval under the Resource Management Act 1991. Notification shall include the consent number, a brief description of the activity consented and an assessment of the environmental effects of any changes, and be emailed to <u>consents@trc.govt.nz</u>.
- 8. In accordance with section 128 and section 129 of the Resource Management Act 1991, the Taranaki Regional Council may serve notice of its intention to review, amend, delete or add to the conditions of this resource consent by giving notice of review:
 - a) during the month of June 2020 and/or June 2026 and/or
 - b) within 3 months of receiving a notification under special condition 7 above;

for the purpose of ensuring that the conditions are adequate to deal with any adverse effects on the environment arising from the exercise of this resource consent, which were either not foreseen at the time the application was considered or which it was not appropriate to deal with at the time.

Signed at Stratford on 19 November 2015

For and on behalf of Taranaki Regional Council

Discharge Permit Pursuant to the Resource Management Act 1991 a resource consent is hereby granted by the Taranaki Regional Council

Name of	Port Taranaki Limited	
Consent Holder:	PO Box 348	
	New Plymouth 4340	

- Decision Date: 16 October 2014
- Commencement Date: 16 October 2014

Consent Granted:	To discharge stormwater onto and into land from a bulk storage facility
Expiry Date:	1 June 2032
Review Date(s):	June 2020, June 2026
Site Location:	10 Rawinia Street, New Plymouth
Legal Description:	Lot 1 DP 15486 (Discharge source & site)
Grid Reference (NZTM)	1689460E-5675829N
Catchment:	Hongihongi

a. The consent holder shall pay to the Taranaki Regional Council all the administration, monitoring and supervision costs of this consent, fixed in accordance with section 36 of the Resource Management Act 1991.

Special conditions

- 1. The consent holder shall at all times adopt the best practicable option, as defined in section 2 of the Resource Management Act 1991, to prevent or minimise any actual or likely adverse effect on the environment associated with the discharge of contaminants from the site.
- 2. The discharges to land within the bunded area of the site shall not result in any contaminants reaching surface water, any subsurface drainage system or any adjacent property.
- 3. The exercise of this consent shall not result in any contaminant concentration within groundwater, which after reasonable mixing, exceeds the background concentration for that particular contaminant.
- 4. The consent holder shall notify the Chief Executive, Taranaki Regional Council, prior to making any changes to the processes or operations undertaken at the site, or the chemicals used or stored on site that could alter the nature of the discharge. Any such change shall then only occur following receipt of any necessary approval under the Resource Management Act 1991. Notification shall include the consent number, a brief description of the activity consented and an assessment of the environmental effects of any changes, and be emailed to consents@trc.govt.nz.
- 5. The consent holder shall maintain a contingency plan that details measures and procedures to be undertaken to prevent spillage or accidental discharge of contaminants and measures to avoid, remedy or mitigate the environmental effects of such a spillage or discharge. The contingency plan shall be certified by the Chief Executive, Taranaki Regional Council prior to discharging from the site, and after any change to the Plan.
- 6. Within three months of the granting of this consent, the consent holder shall prepare and maintain a stormwater management plan that documents how the site is to be managed to minimise the contaminants that become entrained in the stormwater. This plan shall be followed at all times, shall be certified by the Chief Executive, Taranaki Regional Council, and shall include but not necessarily be limited to:
 - a) the loading and unloading of materials;
 - b) general housekeeping.

A Stormwater Management Plan template is available in the Environment section of the Taranaki Regional Council's web site <u>www.trc.govt.nz</u>.

Consent 9978-1.0

7. In accordance with section 128 and section 129 of the Resource Management Act 1991, the Taranaki Regional Council may serve notice of its intention to review, amend, delete or add to the conditions of this resource consent by giving notice of review during the month of June 2020 and/or June 2026, for the purpose of ensuring that the conditions are adequate to deal with any adverse effects on the environment arising from the exercise of this resource consent, which were either not foreseen at the time the application was considered or which it was not appropriate to deal with at the time.

Transferred at Stratford on 25 July 2016

For and on behalf of Taranaki Regional Council

Discharge Permit Pursuant to the Resource Management Act 1991 a resource consent is hereby granted by the Taranaki Regional Council

Name of	Liquigas Limited	
Consent Holder:	P O Box 450	
	NEW PLYMOUTH 4340	

Consent Granted 3 December 2007 Date:

- Consent Granted: To discharge from an LPG storage site:

 (a) process water from LPG storage tank de-watering;
 (b) water used to decommission and recommission LPG storage tanks;
 (c) LPG pipeline flushing water over a two-day period during emergency repairs; and
 (d) stormwater;
 into the Hongihongi Stream at or about 2599612E-6237879N

 Expiry Date: 1 June 2026
- Review Date(s): June 2014, June 2020
- Site Location: Hutchens Place, New Plymouth
- Legal Description: Lot 1 DP 20289 Sec 221 Fitzroy Dist Lot 2 DP 4961 Lot 1 DP 7383 Lot 1 DP 16190 Lot 1 DP 17440 Lot 2 DP 17441 Lot 1 DP 18065 Lot 1 DP 19494 Lot 1 DP 19698 Lot 1 DP 19917 Sec 1 SO 13626
- Catchment: Hongihongi

- a) On receipt of a requirement from the Chief Executive, Taranaki Regional Council the consent holder shall, within the time specified in the requirement, supply the information required relating to the exercise of this consent.
- b) Unless it is otherwise specified in the conditions of this consent, compliance with any monitoring requirement imposed by this consent must be at the consent holder's own expense.
- c) The consent holder shall pay to the Council all required administrative charges fixed by the Council pursuant to section 36 in relation to:
 - i) the administration, monitoring and supervision of this consent; and
 - ii) charges authorised by regulations.

Special conditions

- 1. The consent holder shall at all times adopt the best practicable option, as defined in section 2 of the Resource Management Act 1991, to prevent or minimise any adverse effects on the environment from the exercise of this consent.
- 2. The stormwater discharged shall be collected from a catchment area of no more than $20,000 \text{ m}^2$.
- 3. The volume of process water discharged from LPG storage tank de-watering shall not exceed 30 litres per day.
- 4. The consent holder shall maintain a contingency plan, approved by the Chief Executive, Taranaki Regional Council, detailing measures and procedures to be undertaken to prevent spillage or accidental discharge of contaminants not licensed by this consent, and measures to avoid, remedy or mitigate the environmental effects of such a discharge.
- 5. For the pipe flushing water and the water used to decommission and recommission the LPG storage tanks, the consent holder shall keep records of the date and time that the discharges to the Hongihongi Stream begin and end, and the volume of water discharged. These records shall be made available to the Chief Executive, Taranaki Regional Council, upon request.
- 6. The consent holder shall notify the Chief Executive, Taranaki Regional Council, in writing at least 24 hours prior to discharging either pipe flushing water or the water used to decommission or recommission the LPG storage tanks. Notification shall include the consent number and a brief description of the activity consented and be emailed to <u>worknotification@trc.govt.nz</u>. Notification by fax or post is acceptable only if the consent holder does not have access to email.
- 7. The consent holder shall provide to the Chief Executive, Taranaki Regional Council, the results of any physicochemical analysis carried out on water which is discharged to the Hongihongi Stream.

8. Concentrations of the following components shall not be exceeded in the discharge:

Component	Concentration
pH (range)	6.0 – 9.0
suspended solids	100 gm ⁻³
total recoverable hydrocarbons	-
[infrared spectroscopic technique]	15 gm ⁻³

This condition shall apply prior to the entry of the stormwater and process water into the Hongihongi Stream, at a designated sampling point approved by the Chief Executive, Taranaki Regional Council.

9. In accordance with section 128 and section 129 of the Resource Management Act 1991, the Taranaki Regional Council may serve notice of its intention to review, amend, delete or add to the conditions of this resource consent by giving notice of review during the month of June 2014 and/or June 2020, for the purpose of ensuring that the conditions are adequate to deal with any adverse effects on the environment arising from the exercise of this resource consent, which were either not foreseen at the time the application was considered or which it was not appropriate to deal with at the time.

Signed at Stratford on 3 December 2007

For and on behalf of Taranaki Regional Council

Director-Resource Management

Coastal Permit Pursuant to the Resource Management Act 1991 a resource consent is hereby granted by the Taranaki Regional Council

Name of Consent Holder:	Z Energy Limited PO Box 2091 Wellington 6140	
Decision Date (Review):	6 August 2020	
Commencement Date (Review):	6 August 2020	(Granted Date: 23 April 2015)

- Consent Granted: To discharge stormwater and treated wastewater from a petroleum storage facility into the Coastal Marine Area of Ngamotu Beach
- Expiry Date: 1 June 2032
- Review Date(s): June 2026 and in accordance with special condition 10
- Site Location: 8-22 Ngamotu Road, New Plymouth
- Grid Reference (NZTM) 1689410-5675907N
- Catchment: Tasman Sea Hongihongi

a. The consent holder shall pay to the Taranaki Regional Council all the administration, monitoring and supervision costs of this consent, fixed in accordance with section 36 of the Resource Management Act 1991.

Special conditions

- 1. The consent holder shall at all times adopt the best practicable option, as defined in section 2 of the Resource Management Act 1991, to prevent or minimise any adverse effects on the environment from the exercise of this consent.
- 2. The stormwater discharged shall be from an area not exceeding 2.3 ha.
- 3. Constituents of the discharge shall meet the standards shown in the following table.

Constituent	Standard
рН	Within the range 6.0 to 9.0
suspended solids	Concentration not greater than 100 gm ⁻³
total recoverable hydrocarbons	Concentration not greater than 15 gm ⁻³

This condition shall apply before entry of the treated stormwater into the receiving waters at a designated sampling point approved by the Chief Executive, Taranaki Regional Council.

- 4. From 1 April 2021 the consent holder shall ensure that there is always clear and safe allweather access to a point where the discharge can be sampled to check compliance with condition 3 above.
- 5. At the point at which the discharge enters the coastal marine area, the discharge shall not, either by itself or in combination with other discharges, give rise to any or all of the following effects in the receiving water:
 - a) the production of any conspicuous oil or grease films, scums or foams, or floatable or suspended materials;
 - b) any conspicuous change in the colour or visual clarity;
 - c) any emission of objectionable odour;
 - d) the rendering of fresh water unsuitable for consumption by farm animals;
 - e) any significant adverse effects on aquatic life.
- 6. The consent holder shall maintain and regularly update a 'Contingency Plan' that details measures and procedures that will be undertaken to prevent, and to avoid environmental effects from, a spillage or any discharge of contaminants not authorised by this consent. The plan shall be provided to the Chief Executive, Taranaki Regional Council by 30 June 2015.

- 7. The site shall be operated in accordance with a 'Management Plan' prepared by the consent holder and provided to the Chief Executive, Taranaki Regional Council, by 30 June 2015. The plan shall detail how the site is managed to minimise the contaminants that become entrained in the stormwater and shall include as minimum:
 - a) general housekeeping; and
 - b) inspection and maintenance of the interceptor system.
- 8. The consent holder shall notify the Chief Executive, Taranaki Regional Council, prior to making any changes to the processes or operations undertaken at the site, or the chemicals used or stored on site that could alter the nature of the discharge. Any such change shall then only occur following receipt of any necessary approval under the Resource Management Act. Notification shall include the consent number, a brief description of the activity consented and an assessment of the environmental effects of any changes, and be emailed to <u>consents@trc.govt.nz</u>.
- 9. This consent shall lapse on 30 June 2020, unless the consent is given effect to before the end of that period or the Taranaki Regional Council fixes a longer period pursuant to section 125(1)(b) of the Resource Management Act 1991.
- 10. In accordance with section 128 and section 129 of the Resource Management Act 1991, the Taranaki Regional Council may serve notice of its intention to review, amend, delete or add to the conditions of this resource consent by giving notice of review:
 - a) during the month of June 2020 and/or June 2026 and/or
 - b) within 3 months of receiving a notification under special condition 8 above;

for the purpose of ensuring that the conditions are adequate to deal with any adverse effects on the environment arising from the exercise of this resource consent, which were either not foreseen at the time the application was considered or which it was not appropriate to deal with at the time.

Signed at Stratford on 6 August 2020

For and on behalf of Taranaki Regional Council

Discharge Permit Pursuant to the Resource Management Act 1991 a resource consent is hereby granted by the Taranaki Regional Council

Name of Consent Holder:	OMV Taranaki Limited Private Bag 2035 New Plymouth 4340	
Decision Date (Change):	28 August 2019	
Commencement Date (Change):	28 August 2019	(Granted Date: 29 October 2015)

Conditions of Consent

Consent Granted:	To discharge treated and untreated stormwater from a
	petrochemical storage tank facility and hydrostatic test water
	into the coastal marine area of the Hongihongi Stream

Expiry Date: 1 June 2032

Review Date(s): June 2020, June 2026

Site Location: 68 to 106 Paritutu Road, Port Taranaki

Grid Reference (NZTM) 1688707E-5676004N

Catchment: Hongihongi

a. The consent holder shall pay to the Taranaki Regional Council all the administration, monitoring and supervision costs of this consent, fixed in accordance with section 36 of the Resource Management Act 1991.

Special conditions

- 1. The exercise of this consent shall be undertaken generally in accordance with the documentation submitted in support of the original application and any subsequent applications to change conditions. Where there is conflict between applications the latter application shall prevail, and where there is conflict between an application and consent conditions the conditions shall prevail.
- 2. The stormwater discharged shall be from an area not exceeding 1.7 hectares.
- 3. At any point more than 5 metres from the discharge point (as defined by the outlet culvert of grid reference 1689707E-5676126N), the discharge shall not give rise to any of the following effects in the receiving waters of the Tasman Sea:
 - a) the production of any conspicuous oil or grease films, scums or foams, or floatable or suspended materials;
 - b) any conspicuous change in the colour or visual clarity;
 - c) any emission of objectionable odour;
 - d) the rendering of fresh water unsuitable for consumption by farm animals;
 - e) any significant adverse effects on aquatic life.
- 4. Constituents of the stormwater discharge shall meet the standards shown in the following table.

Constituent	Standard
рН	Within the range 6.0 to 9.0
suspended solids	Concentration not greater than 50 gm ⁻³
total recoverable hydrocarbons	Concentration not greater than 15 gm ⁻³
total organic carbon	Concentration not greater than 15 gm- ³
Chloride	Concentration not greater than 300 gm- ³

5. Constituents in the any hydrostatic test water to be discharged shall be tested, by the consent holder, to ensure they do not exceed the following concentrations:

Constituents	Concentration g/m ³	
Arsenic	0.36	
Cadmium	0.036	
Chromium	0.085	
Copper	0.0045	
Lead	0.012	
Mercury	0.0014	
Nickel	0.56	
Zinc	0.09	
Benzene	1.3	
Toluene	0.8	
Ethybenzene	0.3	
Xylenes	0.6	
Napthalene	0.12	
Fluoranthene	0.002	
Ethylene glycol	5	
Anthracene	0.007	
Suspended Solids	100	
pH	6-9	
Total Hydrocarbons	15	
Chloride	50	
Chlorine	0.2	

- 6. The contaminants in any hydrostatic test water discharged shall only be those listed in condition 5 above, and any other contaminants not listed in condition 5, provided:
 - a) are at concentrations that do not cause environmental effects more adverse than the contaminants allowed by condition 5.
 - b) they are reasonably expected to be present in the hydrostatic test water;
 - c) a report of test water analysis has been forwarded to the Chief Executive, Taranaki Regional Council;
 - d) they have been certified by meeting conditions a) and b) above by the Chief Executive, Taranaki Regional Council.
- 7. Hydrostatic test water from the storage tanks shall be discharged only:
 - a) after holding the water in the tanks for no less than 24 hours to allow for settling; and
 - b) after approximately 1 metre of the upper and lower parts of the water column are discharged to New Plymouth District Council's authorised tradewaste facility.
- 8. The consent holder shall at all times adopt the best practicable options, as defined in section2 of the Resource Management Act 1991, to prevent or minimise any actual or likely adverse effect on the environment associated with the discharge of contaminants from the site, including by taking into account dilution rates in receiving waters.

- 9. The consent holder shall maintain and regularly update a 'Contingency Plan' that details measures and procedures that will be undertaken to prevent, and to avoid environmental effects from, a spillage or any discharge of contaminants not authorised by this consent. The plan and any amended versions shall be provided to the Chief Executive of the Taranaki Regional Council.
- 10. At all times after 31 December 2015 the site shall be operated in accordance with a 'Management Plan' prepared by the consent holder and approved by the Chief Executive, Taranaki Regional Council, acting in a certification capacity. The plan shall detail how the site is to be managed to minimise the contaminants that become entrained in the stormwater and shall include as minimum:
 - a) procedures for testing and releasing bunded stormwater;
 - b) procedures for testing and releasing hydrostatic test water;
 - c) general housekeeping; and
 - d) management of the interceptor system.

Note: A Stormwater Management Plan template is available in the Environment section of the Taranaki Regional Council's web site <u>www.trc.govt.nz</u>.

11. In accordance with section 128 and section 129 of the Resource Management Act 1991, the Taranaki Regional Council may serve notice of its intention to review, amend, delete or add to the conditions of this resource consent by giving notice of review during the month of June 2020 and/or June 2026, for the purpose of ensuring that the conditions are adequate to deal with any adverse effects on the environment arising from the exercise of this resource consent, which were either not foreseen at the time the application was considered or which it was not appropriate to deal with at the time.

Signed at Stratford on 28 August 2019

For and on behalf of Taranaki Regional Council

Appendix II

Resource consents held by companies in the Herekawe catchment

Water abstraction permits

Section 14 of the RMA stipulates that no person may take, use, dam or divert any water, unless the activity is expressly allowed for by a resource consent or a rule in a regional plan, or it falls within some particular categories set out in Section 14. Permits authorising the abstraction of water are issued by the Council under Section 87(d) of the RMA.

Water discharge permits

Section 15(1)(a) of the RMA stipulates that no person may discharge any contaminant into water, unless the activity is expressly allowed for by a resource consent or a rule in a regional plan, or by national regulations. Permits authorising discharges to water are issued by the Council under Section 87(e) of the RMA.

Air discharge permits

Section 15(1)(c) of the RMA stipulates that no person may discharge any contaminant from any industrial or trade premises into air, unless the activity is expressly allowed for by a resource consent, a rule in a regional plan, or by national regulations. Permits authorising discharges to air are issued by the Council under Section 87(e) of the RMA.

Discharges of wastes to land

Sections 15(1)(b) and (d) of the RMA stipulate that no person may discharge any contaminant onto land if it may then enter water, or from any industrial or trade premises onto land under any circumstances, unless the activity is expressly allowed for by a resource consent, a rule in a regional plan, or by national regulations. Permits authorising the discharge of wastes to land are issued by the Council under Section 87(e) of the RMA.

Land use permits

Section 13(1)(a) of the RMA stipulates that no person may in relation to the bed of any lake or river use, erect, reconstruct, place, alter, extend, remove, or demolish any structure or part of any structure in, on, under, or over the bed, unless the activity is expressly allowed for by a resource consent, a rule in a regional plan, or by national regulations. Land use permits are issued by the Council under Section 87(a) of the RMA.

Coastal permits

Section 12(1)(b) of the RMA stipulates that no person may erect, reconstruct, place, alter, extend, remove, or demolish any structure that is fixed in, on, under, or over any foreshore or seabed, unless the activity is expressly allowed for by a resource consent, a rule in a regional plan, or by national regulations. Coastal permits are issued by the Council under Section 87(c) of the RMA.

Discharge Permit Pursuant to the Resource Management Act 1991 a resource consent is hereby granted by the Taranaki Regional Council

Name of Consent Holder:	New Zealand Oil Servie PO Box 180 New Plymouth 4340	ces Ltd
Decision Date (Change):	17 March 2017	
Commencement Date (Change):	17 March 2017	(Granted Date: 21 September 2007)

Consent Granted:	To discharge treated stormwater and hydrotest water from a hydrocarbon storage facility into the Herekawe Stream
Expiry Date:	1 June 2026
Review Date(s):	June 2020
Site Location:	Omata Tank Farm, Centennial Drive, New Plymouth
Grid Reference (NZTM)	1687925E-5674321N
Catchment:	Herekawe

a. The consent holder shall pay to the Taranaki Regional Council all the administration, monitoring and supervision costs of this consent, fixed in accordance with section 36 of the Resource Management Act 1991.

Special conditions

- 1. The consent holder shall at all times adopt the best practicable option, as defined in section 2 of the Resource Management Act 1991, to prevent or minimise any adverse effects on the environment from the exercise of this consent.
- 2. The exercise of this consent shall be undertaken in general accordance with the information provided in support of the original application for this consent and with any subsequent application to change consent conditions. Where there is conflict between applications the later application shall prevail, and where there is conflict between an application and consent conditions the conditions shall prevail.
- 3. The stormwater discharged shall be from an area not exceeding 1.6 ha.
- 4. Subject to condition 5, all stormwater and hydrotest water from inside bunded areas shall be directed for treatment through the stormwater treatment system for discharge in accordance with the special conditions of this permit.
- 5. Up to 90% of uncontaminated reticulated water from compound and tank hydrotesting may be discharged through the interceptor bypass.
- 6. Any above ground hazardous substances storage areas shall be bunded with drainage to sumps, or other appropriate recovery systems, and not to the stormwater catchment.
- 7. There shall be no discharge of wastewater from truck washing operations to the stormwater system.
- 8. The following concentrations shall not be exceeded in the discharge:

Component	Concentration
pH (range)	6.0 – 9.0
suspended solids	100 gm ⁻³
total recoverable hydrocarbons	
[infrared spectroscopic technique]	15 gm- ³
chloride	50 gm ⁻³
chlorine (hydrotest water only)	0.1 gm ⁻³

This condition shall apply prior to the entry of the treated stormwater and hydrotest water into the receiving waters of the Herekawe Stream, at a designated sampling point approved by the Chief Executive, Taranaki Regional Council.

- 9. The consent holder shall test the concentrations of contaminants in the hydrotest water prior to discharge to the Herekawe Stream to ensure the standards specified in condition 8 above are met.
- 10. The consent holder shall notify the Chief Executive, Taranaki Regional Council, within 2 hours (before or after) of commencement of any discharges of hydrotest water to the Herekawe Stream. Notification shall include the consent number, a brief description of the activity consented, and test results obtained in accordance with condition 9, and be emailed to worknotification@trc.govt.nz.
- 11. Within three months of the granting of this consent, the consent holder shall prepare and maintain a contingency plan to be approved by the Chief Executive, Taranaki Regional Council, outlining measures and procedures to be undertaken to prevent spillage or accidental discharge of contaminants not licensed by this consent and measures to avoid, remedy or mitigate the environmental effects of such a spillage or discharge.
- 12. Within three months of the granting of this consent, the consent holder shall prepare and maintain an operation and management plan to the satisfaction of the Chief Executive, Taranaki Regional Council. This plan shall document how the site is to be managed in order to minimise the contaminants that become entrained in the discharges. The plan shall cover but not necessarily be limited to:
 - a) the loading and unloading of materials;
 - b) maintenance of conveyance systems;
 - c) general housekeeping;
 - d) management of the interceptor system, including use of the interceptor bypass.
- 13. In accordance with section 128 and section 129 of the Resource Management Act 1991, the Taranaki Regional Council may serve notice of its intention to review, amend, delete or add to the conditions of this resource consent by giving notice of review during the month of June 2014 and/or June 2020, for the purpose of ensuring that the conditions are adequate to deal with any adverse effects on the environment arising from the exercise of this resource consent, which were either not foreseen at the time the application was considered or which it was not appropriate to deal with at the time.

Transferred at Stratford on 13 March 2018

For and on behalf of Taranaki Regional Council

Name of	Methanex Motunui Limited
Consent Holder:	Private Bag 2011
	New Plymouth 4342

- Decision Date: 13 November 2015
- Commencement Date: 13 November 2015

Consent Granted:	To discharge stormwater from a methanol storage facility at the Omata tank farm 2 into the Herekawe Stream
Expiry Date:	1 June 2032
Review Date(s):	June 2020, June 2026 and in accordance with special condition 11
Site Location:	Omata Tank Farm 2, Centennial Drive, New Plymouth
Legal Description:	Lot 1 DP 20912 (Discharge source & site)
Grid Reference (NZTM)	1688157E-5674700N
Catchment:	Herekawe

a. The consent holder shall pay to the Taranaki Regional Council all the administration, monitoring and supervision costs of this consent, fixed in accordance with section 36 of the Resource Management Act 1991.

Special conditions

- 1. The consent holder shall at all times adopt the best practicable option, as defined in section 2 of the Resource Management Act 1991, to prevent or minimise any adverse effects on the environment from the exercise of this consent.
- 2. The stormwater discharged shall be from an area not exceeding 2.6 ha.
- 3. The activity shall be undertaken in accordance with the information provided with the application. In the case of any contradiction between the application detail and the conditions of this consent, the conditions of this consent shall prevail.
- 4. Constituents of the discharge shall meet the standards shown in the following table.

<u>Constituent</u>	Standard
рН	Within the range 6.0 to 9.0
suspended solids	Concentration not greater than 100 gm ⁻³
total recoverable hydrocarbons	Concentration not greater than 15 gm ⁻³
methanol	Concentration not greater than 15 gm ⁻³
chloride	Concentration not greater than 50 gm ⁻³

This condition shall apply before entry of the treated stormwater into the receiving waters at a designated sampling point approved by the Chief Executive, Taranaki Regional Council.

- 5. The consent holder shall test the levels of contaminants in the stormwater prior to discharge to the Herekawe Stream to ensure the standards specified in condition 4 above are met.
- 6. The consent holder shall notify the Chief Executive, Taranaki Regional Council, within 2 hours (before or after) of commencement of any discharges to the Herekawe Stream. Notification shall include the consent number, a brief description of the activity consented, and test results obtained in accordance with condition 5, and be emailed to worknotification@trc.govt.nz.
- 7. After allowing for reasonable mixing, within a mixing zone extending 25 metres downstream of the discharge point, the discharge shall not, either by itself or in combination with other discharges, give rise to any or all of the following effects in the receiving water:
 - a) the production of any conspicuous oil or grease films, scums or foams, or floatable or suspended materials;
 - b) any conspicuous change in the colour or visual clarity;
 - c) any emission of objectionable odour;
 - d) the rendering of fresh water unsuitable for consumption by farm animals;
 - e) any significant adverse effects on aquatic life.

- 8. The consent holder shall maintain and regularly update a 'Contingency Plan' that details measures and procedures that will be undertaken to prevent, and to avoid environmental effects from, a spillage or any discharge of contaminants not authorised by this consent. The plan shall be provided to the Taranaki Regional Council by 1 March 2016, and approved by the Chief Executive, Taranaki Regional Council, acting in a certification capacity.
- 9. By 1 March 2016, the site shall be operated in accordance with a 'Management Plan' prepared by the consent holder and approved by the Chief Executive, Taranaki Regional Council, acting in a certification capacity. The plan shall detail how the site is to be managed to minimise the contaminants that become entrained in the stormwater and shall include as minimum:
 - a) the loading and unloading of materials;
 - b) maintenance of conveyance systems;
 - c) sampling and analysis of stormwater;
 - d) trigger conductivity levels for chloride analysis;
 - e) procedures for releasing stormwater;
 - f) general housekeeping; and
 - g) management of the interceptor system.

Note: A Stormwater Management Plan template is available in the Environment section of the Taranaki Regional Council's web site <u>www.trc.govt.nz</u>.

- 10. The consent holder shall notify the Chief Executive, Taranaki Regional Council, prior to making any changes to the processes or operations undertaken at the site, or the chemicals used or stored on site that could alter the nature of the discharge. Any such change shall then only occur following receipt of any necessary approval under the Resource Management Act 1991. Notification shall include the consent number, a brief description of the activity consented and an assessment of the environmental effects of any changes, and be emailed to <u>consents@trc.govt.nz</u>.
- 11. In accordance with section 128 and section 129 of the Resource Management Act 1991, the Taranaki Regional Council may serve notice of its intention to review, amend, delete or add to the conditions of this resource consent by giving notice of review:
 - a) during the month of June 2020 and/or June 2026; and/or
 - b) within 3 months of receiving a notification under condition 10 above;

for the purpose of ensuring that the conditions are adequate to deal with any adverse effects on the environment arising from the exercise of this resource consent, which were either not foreseen at the time the application was considered or which it was not appropriate to deal with at the time.

Signed at Stratford on 13 November 2015

For and on behalf of Taranaki Regional Council

Name of	Methanex Motunui Limited
Consent Holder:	Private Bag 2011
	New Plymouth 4342

- Decision Date: 13 November 2015
- Commencement Date: 13 November 2015

Consent Granted:	To discharge stormwater from a methanol storage facility at the Omata tank farm 1 into the Herekawe Stream
Expiry Date:	1 June 2032
Review Date(s):	June 2020, June 2026 and in accordance with special condition 11
Site Location:	Omata Tank Farm 1, Centennial Drive, New Plymouth
Legal Description:	Lot 3 DP 20912 (Discharge source & site)
Grid Reference (NZTM)	1688136E-5674030N
Catchment:	Herekawe

a. The consent holder shall pay to the Taranaki Regional Council all the administration, monitoring and supervision costs of this consent, fixed in accordance with section 36 of the Resource Management Act 1991.

Special conditions

- 1. The consent holder shall at all times adopt the best practicable option, as defined in section 2 of the Resource Management Act 1991, to prevent or minimise any adverse effects on the environment from the exercise of this consent.
- 2. The stormwater discharged shall be from an area not exceeding 3.6 ha.
- 3. The activity shall be undertaken in accordance with the information provided with the application. In the case of any contradiction between the application detail and the conditions of this consent, the conditions of this consent shall prevail.
- 4. Constituents of the discharge shall meet the standards shown in the following table.

<u>Constituent</u>	Standard
pH	Within the range 6.0 to 9.0
suspended solids	Concentration not greater than 100 gm ⁻³
total recoverable hydrocarbons	Concentration not greater than 15 gm ⁻³
methanol	Concentration not greater than 15 gm- ³
chloride	Concentration not greater than 50 gm ⁻³

This condition shall apply before entry of the treated stormwater into the receiving waters at a designated sampling point approved by the Chief Executive, Taranaki Regional Council.

- 5. The consent holder shall test the levels of contaminants in the stormwater prior to discharge to the Herekawe Stream to ensure the standards specified in condition 4 above are met.
- 6. The consent holder shall notify the Chief Executive, Taranaki Regional Council, within 2 hours (before or after) of commencement of any discharges to the Herekawe Stream. Notification shall include the consent number, a brief description of the activity consented, and test results obtained in accordance with condition 5, and be emailed to worknotification@trc.govt.nz.
- 7. After allowing for reasonable mixing, within a mixing zone extending 25 metres downstream of the discharge point, the discharge shall not, either by itself or in combination with other discharges, give rise to any or all of the following effects in the receiving water:
 - a) the production of any conspicuous oil or grease films, scums or foams, or floatable or suspended materials;
 - b) any conspicuous change in the colour or visual clarity;
 - c) any emission of objectionable odour;
 - d) the rendering of fresh water unsuitable for consumption by farm animals;
 - e) any significant adverse effects on aquatic life.

- 8. The consent holder shall maintain and regularly update a 'Contingency Plan' that details measures and procedures that will be undertaken to prevent, and to avoid environmental effects from, a spillage or any discharge of contaminants not authorised by this consent. The plan shall be provided to the Taranaki Regional Council by 1 March 2016, and approved by the Chief Executive, Taranaki Regional Council, acting in a certification capacity.
- 9. By 1 March 2016, the site shall be operated in accordance with a 'Management Plan' prepared by the consent holder and approved by the Chief Executive, Taranaki Regional Council, acting in a certification capacity. The plan shall detail how the site is to be managed to minimise the contaminants that become entrained in the stormwater and shall include as minimum:
 - a) the loading and unloading of materials;
 - b) maintenance of conveyance systems;
 - c) sampling and analysis of stormwater;
 - d) trigger conductivity levels for chloride analysis;
 - e) procedures for releasing stormwater;
 - f) general housekeeping; and
 - g) management of the interceptor system.

Note: A Stormwater Management Plan template is available in the Environment section of the Taranaki Regional Council's web site <u>www.trc.govt.nz</u>.

- 10. The consent holder shall notify the Chief Executive, Taranaki Regional Council, prior to making any changes to the processes or operations undertaken at the site, or the chemicals used or stored on site that could alter the nature of the discharge. Any such change shall then only occur following receipt of any necessary approval under the Resource Management Act 1991. Notification shall include the consent number, a brief description of the activity consented and an assessment of the environmental effects of any changes, and be emailed to <u>consents@trc.govt.nz</u>.
- 11. In accordance with section 128 and section 129 of the Resource Management Act 1991, the Taranaki Regional Council may serve notice of its intention to review, amend, delete or add to the conditions of this resource consent by giving notice of review:
 - a) during the month of June 2020 and/or June 2026; and/or
 - b) within 3 months of receiving a notification under condition 10 above;

for the purpose of ensuring that the conditions are adequate to deal with any adverse effects on the environment arising from the exercise of this resource consent, which were either not foreseen at the time the application was considered or which it was not appropriate to deal with at the time.

Signed at Stratford on 13 November 2015

For and on behalf of Taranaki Regional Council

Name of Consent Holder:	Beach Energy Resources NZ Private Bag 2022 New Plymouth 4342	(Kupe) Limited
Decision Date (Change):	16 February 2012	
Commencement Date (Change):	16 February 2012	(Granted Date: 22 July 2009)

Consent Granted:	To discharge treated stormwater into the Herekawe Stream and to discharge hydrotest water to land, where it may enter Lloyd Pond A, and into the Herekawe Stream
Expiry Date:	1 June 2026
Review Date(s):	June 2020
Site Location:	283 Centennial Drive / 8 Beach Road, New Plymouth
Grid Reference (NZTM)	1688020E-5674265N
Catchment:	Herekawe

- a. On receipt of a requirement from the Chief Executive, Taranaki Regional Council the consent holder shall, within the time specified in the requirement, supply the information required relating to the exercise of this consent.
- b. Unless it is otherwise specified in the conditions of this consent, compliance with any monitoring requirement imposed by this consent must be at the consent holder's own expense.
- c. The consent holder shall pay to the Council all required administrative charges fixed by the Council pursuant to section 36 in relation to:
 - i. the administration, monitoring and supervision of this consent; and
 - ii. charges authorised by regulations.

Special conditions

Information and notification

- 1. The consent holder shall notify the Chief Executive, Taranaki Regional Council, for each period that the discharge of hydrotest water is expected to commence. Notification shall be no less than 24 hours before the discharge commences. Notification shall include the consent number and be emailed to <u>worknotification@trc.govt.nz</u>.
- 2. The consent holder shall maintain a contingency plan outlining measures and procedures to be undertaken to prevent spillage or accidental discharge of contaminants not licensed by this consent and measures to avoid, remedy or mitigate the environmental effects of such a spillage or discharge. The consent holder will be obligated to provide Taranaki Regional Council with a copy of the most recent contingency plan.

Discharges from the site

- 3. Notwithstanding any other condition of this consent, the consent holder shall at all times adopt the best practical option, as defined in section 2 of the Resource Management Act 1991, to prevent or minimise any adverse effects on the environment from the exercise of this consent.
- 4. Hydrotest water and stormwater from potential contamination sites identified in the Origin Stormwater and contingency plan (tank compound, tank roofs, truck unloading facility, truck pump skid and export pump skid) shall be directed for treatment through the stormwater treatment system, detailed within the information submitted in support of consent application 6071 and 6997, before being discharged to the Herekawe Stream. Perimeter and roading stormwater drains may be discharged directly into Herekawe Stream providing that spill control measures outlined in the Spill Contingency Plan are implemented.

- 5. All hydrotest water shall be appropriately treated via a filter cloth; or other such method approved by the Chief Executive, Taranaki Regional Council; before being discharged to land.
- 6. Constituents of the discharge shall meet the standards shown in the following table (for discharges to the Herekawe Stream).

Constituent	<u>Standard</u>
pH	Within the range 6.0 to 9.0
suspended solids	Concentration not greater than 100 gm ⁻³
total recoverable hydrocarbons	Concentration not greater than 15 gm ⁻³ (as determined by infrared
_	spectroscopic technique)
chloride	Concentration not greater than 300 gm ⁻³
free chlorine	Concentration not greater than 0.2 gm ⁻³

This condition shall apply before entry of the treated stormwater and/or hydrotest water into the receiving waters of the Herekawe Stream at a designated sampling point approved by the Chief Executive, Taranaki Regional Council.

7. Constituents of the discharge shall meet the standards shown in the following table (for discharges to land in the vicinity of Lloyd Pond A).

<u>Constituent</u>	<u>Standard</u>
рН	Within the range 6.0 to 9.0
suspended solids	Concentration not greater than 100 gm ⁻³
total recoverable hydrocarbons	Concentration not greater than 1 gm ⁻³ (as determined by infrared spectroscopic technique)
chloride	Concentration not greater than 50 gm ⁻³
free chlorine	Concentration not greater than 0.2 gm ⁻³

This condition shall apply before entry of the treated hydrotest water into or onto land at a designated sampling point approved by the Chief Executive, Taranaki Regional Council.

- 8. After allowing for a mixing zone of 25 metres, the discharge shall not give rise to any of the following effects in the Herekawe Stream:
 - a) the production of any conspicuous oil or grease films, scums or foams, or floatable or suspended materials;
 - b) any conspicuous change in the colour or visual clarity;
 - c) any emission of objectionable odour;
 - d) the rendering of fresh water unsuitable for consumption by farm animals;
 - e) any significant adverse effects on aquatic life.
- 9. Any erosion, scour or instability of the bed or banks or Lloyd Pond A and/or the Herekawe Stream that is attributable to the discharges authorised by this consent shall be remedied by the consent holder.

Monitoring results

10. Results of the monthly water samples taken from the discharge sump (undertaken during the release of stormwater from the facility) shall be made available to the Chief Executive, Taranaki Regional Council, on request.

Lapse and review dates

- 11. This consent shall lapse on 30 September 2014, unless the consent is given effect to before the end of that period or the Taranaki Regional Council fixes a longer period pursuant to section 125(1)(b) of the Resource Management Act 1991.
- 12. In accordance with section 128 and section 129 of the Resource Management Act 1991, the Taranaki Regional Council may serve notice of its intention to review, amend, delete or add to the conditions of this resource consent by giving notice of review during the month of June 2014 and/or June 2020, for the purpose of ensuring that the conditions are adequate to deal with any adverse effects on the environment arising from the exercise of this resource consent, which were either not foreseen at the time the application was considered or which it was not appropriate to deal with at the time.

Transferred at Stratford on 17 April 2018

For and on behalf of Taranaki Regional Council

Name of Consent Holder:	OMV Taranaki Limited Private Bag 2035 New Plymouth 4340	
Decision Date (Change):	13 December 2017	
Commencement Date (Change):	13 December 2017	(Granted Date: 10 January 2002)

Conditions of Consent

Consent Granted:	To discharge up to 3120 cubic metres/day (36 litres/second) of treated and untreated stormwater including bleed-off from tank de-watering and hydrostatic test water from a liquid hydrocarbon storage facility into the Herekawe Stream and to discharge untreated stormwater onto and into land during periods of bund construction and maintenance works
Expiry Date:	1 June 2020
Site Location:	Omata Tank Farm, Centennial Drive, Omata
Grid Reference (NZTM)	1688300E-5674390N

Herekawe

For General, Standard and Special conditions pertaining to this consent please see reverse side of this document

Page 1 of 4

Catchment:

a. The consent holder shall pay to the Taranaki Regional Council all the administration, monitoring and supervision costs of this consent, fixed in accordance with section 36 of the Resource Management Act 1991.

Special conditions

- 1. The consent holder shall at all times adopt the best practicable option, as defined in section 2 of the Resource Management Act 1991, to prevent or minimise any adverse effects of the discharge on any water body.
- 2. The maximum stormwater catchment area shall be no more than 20,000 m².
- 3. Prior to the exercise of this consent, the consent holder shall provide for the written approval of the Chief Executive, Taranaki Regional Council, site specific details relating to contingency planning for the production site.
- 4. All contaminated site water including bleed-off from tank de-watering and hydrostatic test water from liquid hydrocarbon storage facilities to be discharged to the Herekawe Stream under this permit, shall be directed for treatment through the stormwater treatment system for discharge in accordance with the special conditions of this permit.
- 5. The design, management and maintenance of the stormwater system shall be generally undertaken in accordance with the information submitted in support of the application.
- 6. Any above ground hazardous substances storage areas shall be bunded with drainage to sumps, or other appropriate recovery systems, and not to the stormwater catchment.
- 7. The following concentrations shall not be exceeded in the discharge:

Component	Discharge to	Concentration
pH (range)	land and water	6.0-9.0
suspended solids	water	100 gm ⁻³
total recoverable hydrocarbons (infrared spectroscopic technique)	land and water	15 gm ⁻³
chloride	water	300 gm ⁻³
chloride	land	700 gm-3

This condition shall apply prior to the entry of treated stormwater into the Herekawe Stream and prior to the discharge of untreated stormwater to land, at designated sampling points approved by the Chief Executive, Taranaki Regional Council.

- 8. After allowing for reasonable mixing, within a mixing zone extending 15 metres downstream of the discharge point the discharge shall not give rise to any of the following effects in the receiving waters of the Herekawe Stream:
 - a. an increase in temperature of more than 2 degrees Celsius; and
 - b. an increase in biochemical oxygen demand of more than 2.00 gm⁻³.
- 9. After allowing for reasonable mixing, within a mixing zone extending 15 metres downstream of the discharge point the discharge shall not give rise to any of the following effects in the receiving waters of the Herekawe Stream:
 - a. the production of any conspicuous oil or grease films, scums or foams, or floatable or suspended materials;
 - b. any conspicuous change in the colour or visual clarity;
 - c. any emission of objectionable odour;
 - d. the rendering of fresh water unsuitable for consumption by farm animals;
 - e. any significant adverse effects on aquatic life.
- 10. The consent holder shall prepare annually and maintain a contingency plan to the satisfaction of the Chief Executive, Taranaki Regional Council, outlining measures and procedures undertaken to prevent spillage or accidental discharge of contaminants, and procedures to be carried out should such a spillage or discharge occur.
- 11. That within three months of the granting of this consent, the consent holder shall prepare and maintain an operation and management plan to the satisfaction of the Chief Executive, Taranaki Regional Council including but not limited to:
 - a. the loading and unloading of materials;
 - b. maintenance of conveyance systems;
 - c. general housekeeping;
 - d. management of the interceptor system.
- 12. The consent will be exercised in accordance with the procedures set out in the operation and management plan, and the consent holder shall subsequently adhere to and comply with the procedures, requirements, obligations and all other matters specified in the operation and management plan, except by specific agreement of the Chief Executive, Taranaki Regional Council. In the case of contradiction between the operation and management plan and the conditions of this resource consent, the conditions of the resource consent shall prevail.
- 13. The consent holder shall advise the Taranaki Regional Council one month prior to any changes being made to the operation and management plan. Should the Taranaki Regional Council wish to review the operation and management plan, one month's notice shall be provided to the consent holder.
- 14. The Chief Executive, Taranaki Regional Council, shall be advised in writing at least 48 hours prior to the reinstatement of the site and the reinstatement shall be carried out so as to minimise effects on stormwater quality.

Consent 1316-3.5

15. In accordance with section 128 and section 129 of the Resource Management Act 1991, the Taranaki Regional Council may serve notice of its intention to review, amend, delete or add to the conditions of this resource consent by giving notice of review during the month of June 2014, for the purpose of ensuring that the conditions are adequate to deal with any adverse effects on the environment arising from the exercise of this resource consent, which were either not foreseen at the time the application was considered or which it was not appropriate to deal with at the time.

Transferred at Stratford on 29 December 2018

For and on behalf of Taranaki Regional Council

Name of Consent Holder:	OMV Taranaki Limited Private Bag 2035 New Plymouth 4340	
Decision Date (Change):	8 December 2015	
Commencement Date (Change):	8 December 2015	(Granted Date: 16 May 2008)

- Consent Granted: To discharge uncontaminated stormwater and treated stormwater onto land and into the Herekawe Stream, via the existing piped stormwater drain, and wastewater which is a by-product of maintenance activities at the Maui condensate storage facility, including hydrostatic test water and tank dewatering water, onto land
- Expiry Date: 1 June 2026
- Review Date(s): June 2020
- Site Location: 281 Centennial Drive, New Plymouth
- Grid Reference (NZTM) 1687850E-5674370N
- Catchment: Herekawe

- a) On receipt of a requirement from the Chief Executive, Taranaki Regional Council the consent holder shall, within the time specified in the requirement, supply the information required relating to the exercise of this consent.
- b) Unless it is otherwise specified in the conditions of this consent, compliance with any monitoring requirement imposed by this consent must be at the consent holder's own expense.
- c) The consent holder shall pay to the Council all required administrative charges fixed by the Council pursuant to section 36 in relation to:
 - i) the administration, monitoring and supervision of this consent; and
 - ii) charges authorised by regulations.

Special conditions

Discharge to water conditions

- 1. The consent holder shall provide to the Chief Executive, Taranaki Regional Council, the results of any physicochemical analysis carried out on the stormwater which is discharged to the Herekawe Stream.
- 2. The following concentrations shall not be exceeded in the discharge:

<u>Constituent</u>	<u>Standard</u>
рН	Within the range 6.0 to 9.0
suspended solids	Concentration not greater than 100 gm ⁻³
total recoverable hydrocarbons (infrared spectroscopic technique)	Concentration not greater than 15 gm ⁻³
chloride	Concentration not greater than 300 gm ⁻³

This condition shall apply prior to the wastewater discharge to land and the entry of the stormwater into the receiving waters of the Herekawe Stream, at a designated sampling point approved by the Chief Executive, Taranaki Regional Council.

Discharge to land conditions

- 3. This consent authorises, in addition to treated and uncontaminated stormwater, the discharge of 25,000 m³ of wastewater to land, which are by-products of maintenance activities at the Maui condensate storage facility, including, but not limited to:
 - a) Hydrostatic test water; and
 - b) Tank dewatering water.
- 4. The discharge to land shall be at a rate not exceeding 150 m³/hour or 3000 m³/day.
- 5. The consent holder shall ensure that the discharge is applied as evenly as practicable over an area of no less than 17.5 hectares.

- 6. The discharge shall not result in surface ponding that remains for more than 30 minutes.
- 7. The discharge shall not occur within 25 metres of any surface water body, or the regionally significant Lloyds Ponds on site.
- 8. No less than 48 hours prior to the discharge of any wastewater to land, the consent holder shall notify the Taranaki Regional Council, by sending an email to <u>worknotification@trc.govt.nz</u> of the intent to discharge wastewater to land, including details of the discharge.
- 9. The consent holder shall ensure that the wastewater is tested prior to discharging to land and that the discharge meets the standards specified in condition 2 of this consent.
- 10. The consent holder shall keep a record if the application sites for the discharge of wastewater, including, but not limited to the following information.
 - a) Type of wastewater discharged;
 - b) Date of discharge;
 - c) Time/duration of discharge;
 - d) Volume and rate of discharge;
 - e) Method of discharge;
 - f) Name of equipment operator; and
 - g) Location and extent of discharge area.

This record shall be keep and made available to the Chief Executive, Taranaki Regional Council, on request.

- 11. Where, for any cause (accidental or otherwise), contaminated wastewater escapes to surface water, the consent holder shall:
 - (a) immediately notify the Taranaki Regional Council on Ph. 0800 736 222 (notification must include either the consent number or farm dairy number); and
 - (b) stop the discharge and immediately take steps to control and stop the escape of the discharge to surface water; and
 - (c) immediately take steps to ensure that a recurrence of the escape of the contaminated wastewater is prevented; and
 - (d) report in writing to the Chief Executive, Taranaki Regional Council, describing the manner and cause of the escape and the steps taken to control it and to prevent it reoccurring. The report shall be provided to the Chief Executive within seven (7) days of the occurrence.

Discharge to water and land conditions

- 12. The consent holder shall at all times adopt the best practicable option, as defined in section 2 of the Resource Management Act 1991, to prevent or minimise any adverse effects on the environment from the exercise of this consent.
- 13. The exercise of this consent shall be undertaken generally in accordance with the documentation submitted in support of the original application and any subsequent applications to change conditions. In the case of any contradiction between the documentation submitted in support of previous applications and the conditions of this consent, the conditions of this consent shall prevail.

- 14. The consent holder shall maintain a stormwater management plan to the satisfaction of the Chief Executive, Taranaki Regional Council. This plan shall document how the site is to be managed in order to minimise the contaminants that become entrained in the stormwater.
- 15. The consent holder shall maintain a contingency plan, approved by the Chief Executive, Taranaki Regional Council, detailing measures and procedures to be undertaken to prevent spillage or accidental discharge of contaminants not licensed by this consent, and measures to avoid, remedy or mitigate the environmental effects of such a discharge.
- 16. Any above ground hazardous substances storage areas shall be bunded with drainage to sumps, or other appropriate recovery systems, and not to the stormwater catchment.
- 17. All potentially contaminated stormwater shall be directed for treatment through the stormwater treatment system for discharge in accordance with the special conditions of this permit.
- 18. In accordance with section 128 and section 129 of the Resource Management Act 1991, the Taranaki Regional Council may serve notice of its intention to review, amend, delete or add to the conditions of this resource consent by giving notice of review during the month of June 2014 and/or June 2020, for the purpose of ensuring that the conditions are adequate to deal with any adverse effects on the environment arising from the exercise of this resource consent, which were either not foreseen at the time the application was considered or which it was not appropriate to deal with at the time.

Transferred at Stratford on 29 December 2018

For and on behalf of Taranaki Regional Council

Name of	New Plymouth District Council
Consent Holder:	Private Bag 2025
	New Plymouth 4342

- Decision Date: 10 November 2015
- Commencement Date: 10 November 2015

Consent Granted:	To discharge stormwater into the Herekawe Stream
Expiry Date:	1 June 2032
Review Date(s):	June 2020, June 2026
Site Location:	Rangitake Drive, New Plymouth
Legal Description:	Lots 76 & 77 DP 11375 Lot 2 DP 20061 (Discharge source & site)
Grid Reference (NZTM)	1688404E-5674886N
Catchment:	Herekawe

a. The consent holder shall pay to the Taranaki Regional Council all the administration, monitoring and supervision costs of this consent, fixed in accordance with section 36 of the Resource Management Act 1991.

Special conditions

- 1. The stormwater discharged shall be from an area not exceeding 27.9 ha.
- 2. After allowing for reasonable mixing, within a mixing zone extending 25 metres downstream of the discharge point(s), the discharge shall not, either by itself or in combination with other discharges, give rise to any or all of the following effects in the receiving water:
 - a) the production of any conspicuous oil or grease films, scums or foams, or floatable or suspended materials;
 - b) any conspicuous change in the colour or visual clarity;
 - c) any emission of objectionable odour;
 - d) the rendering of fresh water unsuitable for consumption by farm animals;
 - e) any significant adverse effects on aquatic life.
- 3. Constituents of the discharge shall meet the standards shown in the following table.

Constituent	Standard
pH	Within the range 6.0 to 9.0
suspended solids	Concentration not greater than 100 gm ⁻³
total recoverable hydrocarbons	Concentration not greater than 15 gm ⁻³

This condition shall apply before entry of the stormwater into the receiving waters at a designated sampling point approved by the Chief Executive, Taranaki Regional Council.

4. In accordance with section 128 and section 129 of the Resource Management Act 1991, the Taranaki Regional Council may serve notice of its intention to review, amend, delete or add to the conditions of this resource consent by giving notice of review during the month of June 2020 and/or June 2026 for the purpose of ensuring that the conditions are adequate to deal with any adverse effects on the environment arising from the exercise of this resource consent, which were either not foreseen at the time the application was considered or which it was not appropriate to deal with at the time.

Signed at Stratford on 10 November 2015

For and on behalf of Taranaki Regional Council

Appendix III

Resource consents held by other companies discharging to the CMA

Water abstraction permits

Section 14 of the RMA stipulates that no person may take, use, dam or divert any water, unless the activity is expressly allowed for by a resource consent or a rule in a regional plan, or it falls within some particular categories set out in Section 14. Permits authorising the abstraction of water are issued by the Council under Section 87(d) of the RMA.

Water discharge permits

Section 15(1)(a) of the RMA stipulates that no person may discharge any contaminant into water, unless the activity is expressly allowed for by a resource consent or a rule in a regional plan, or by national regulations. Permits authorising discharges to water are issued by the Council under Section 87(e) of the RMA.

Air discharge permits

Section 15(1)(c) of the RMA stipulates that no person may discharge any contaminant from any industrial or trade premises into air, unless the activity is expressly allowed for by a resource consent, a rule in a regional plan, or by national regulations. Permits authorising discharges to air are issued by the Council under Section 87(e) of the RMA.

Discharges of wastes to land

Sections 15(1)(b) and (d) of the RMA stipulate that no person may discharge any contaminant onto land if it may then enter water, or from any industrial or trade premises onto land under any circumstances, unless the activity is expressly allowed for by a resource consent, a rule in a regional plan, or by national regulations. Permits authorising the discharge of wastes to land are issued by the Council under Section 87(e) of the RMA.

Land use permits

Section 13(1)(a) of the RMA stipulates that no person may in relation to the bed of any lake or river use, erect, reconstruct, place, alter, extend, remove, or demolish any structure or part of any structure in, on, under, or over the bed, unless the activity is expressly allowed for by a resource consent, a rule in a regional plan, or by national regulations. Land use permits are issued by the Council under Section 87(a) of the RMA.

Coastal permits

Section 12(1)(b) of the RMA stipulates that no person may erect, reconstruct, place, alter, extend, remove, or demolish any structure that is fixed in, on, under, or over any foreshore or seabed, unless the activity is expressly allowed for by a resource consent, a rule in a regional plan, or by national regulations. Coastal permits are issued by the Council under Section 87(c) of the RMA.

Name of	New Plymouth District Council
Consent Holder:	Private Bag 2025
	New Plymouth 4342

- Decision Date: 31 August 2015
- Commencement Date: 31 August 2015

Conditions of Consent

Consent Granted:	To discharge stormwater from an urban area into the coastal marine area of the Tasman Sea across the Ngamotu Beach foreshore
Expiry Date:	01 June 2032

Review Date(s): June 2020 and/or June 2026

Site Location: Ngamotu Beach, Foreshore, New Plymouth

- Legal Description: Coastal Reserve Blk IV Paritutu (site of discharge)
- Grid Reference (NZTM) 1690092E-5675974N
- Catchment: Tasman Sea

a. The consent holder shall pay to the Taranaki Regional Council all the administration, monitoring and supervision costs of this consent, fixed in accordance with section 36 of the Resource Management Act 1991.

Special conditions

- 1. The stormwater discharged shall be from an area not exceeding 50 ha.
- 2. At any point more than 5 metres from the discharge point (as defined by the outlet culvert), the discharge shall not give rise to any of the following effects in the receiving waters of the Tasman Sea:
 - a) the production of any conspicuous oil or grease films, scums or foams, or floatable or suspended materials;
 - b) any conspicuous change in the colour or visual clarity;
 - c) any emission of objectionable odour;
 - d) the rendering of fresh water unsuitable for consumption by farm animals;
 - e) any significant adverse effects on aquatic life.
- 3. Constituents of the discharge shall meet the standards shown in the following table.

Constituent	Standard
pH	Within the range 6.0 to 9.0
suspended solids	Concentration not greater than 100 gm ⁻³
total recoverable	Concentration not greater than 15 gm ⁻³
hydrocarbons	

4. In accordance with section 128 and section 129 of the Resource Management Act 1991, the Taranaki Regional Council may serve notice of its intention to review, amend, delete or add to the conditions of this resource consent by giving notice of review during the month of June 2020 and/or June 2026 for the purpose of ensuring that the conditions are adequate to deal with any adverse effects on the environment arising from the exercise of this resource consent, which were either not foreseen at the time the application was considered or which it was not appropriate to deal with at the time.

Signed at Stratford on 31 August 2015

For and on behalf of Taranaki Regional Council

Name of	Seaport Land Company Limited
Consent Holder:	PO Box 883
	New Plymouth 4340

- Decision Date 5 August 2020
- Commencement Date 5 August 2020

- Consent Granted: To discharge cooling water and groundwater seepage from an onsite reservoir into the New Plymouth District Council reticulated stormwater network that discharges to Ngamotu Beach
- Expiry Date: 1 June 2030
- Review Date(s): June 2026 and in accordance with special condition 8
- Site Location: 20 Hakirau Street, Moturoa
- Grid Reference (NZTM) 1689883E-5675805N
- Catchment: Tasman Sea
- Tributary: Unnamed Stream 61

a. The consent holder shall pay to the Taranaki Regional Council all the administration, monitoring and supervision costs of this consent, fixed in accordance with section 36 of the Resource Management Act 1991.

Special conditions

- 1. The exercise of this consent shall be undertaken in general accordance with the information provided in support of the application for this consent. In the case of any contradiction between the application and the conditions of this consent, the conditions of this consent shall prevail.
- 2. The temperature of the discharge shall be less than 25 degrees Celsius at all times.
- 3. The discharge shall not contain any cooling water treatment chemical.
- 4. Constituents of the discharge shall meet the standards shown in the following table.

<u>Constituent</u>	<u>Standard</u>
рН	Within the range 6.0 to 9.0
suspended solids	Concentration not greater than 100 gm ⁻³
total recoverable hydrocarbons	Concentration not greater than 15 gm ⁻³

These standards shall apply before entry into the reticulated stormwater pipe at a designated sampling point approved by the Chief Executive, Taranaki Regional Council.

- 5. From 1 April 2021 the consent holder shall ensure that there is always clear and safe all-weather access to a point where the discharge can be sampled to check compliance with condition 4 above.
- 6. The consent holder shall maintain and regularly update a 'Contingency Plan' that details measures and procedures that will be undertaken to prevent, and to avoid environmental effects from, a spillage or any discharge of contaminants not authorised by this consent. The plan and any amended versions shall be provided to the Chief Executive of the Taranaki Regional Council.
- 7. The consent holder shall notify the Chief Executive, Taranaki Regional Council, prior to making any changes to the processes or operations undertaken at the site, or the chemicals used or stored on site that could alter the nature of the discharge. Any such change shall then only occur following receipt of any necessary approval under the Resource Management Act. Notification shall include the consent number, a brief description of the activity consented and an assessment of the environmental effects of any changes, and be emailed to <u>consents@trc.govt.nz</u>.

- 8. In accordance with section 128 and section 129 of the Resource Management Act 1991, the Taranaki Regional Council may serve notice of its intention to review, amend, delete or add to the conditions of this resource consent by giving notice of review:
 - a) during the month of June 2026 and/or;
 - b) within 3 months of receiving a notification under special condition 7 above;

for the purpose of ensuring that the conditions are adequate to deal with any adverse effects on the environment arising from the exercise of this resource consent, which were either not foreseen at the time the application was considered or which it was not appropriate to deal with at the time.

Signed at Stratford on 5 August 2020

For and on behalf of Taranaki Regional Council

Name of Consent Holder:	Molten Metals Limited 350 Heads Road Castlecliff Wanganui 4501
Decision Date:	17 September 2014
Commencement Date:	17 September 2014

Consent Granted:	To discharge stormwater from scrap metal storage and processing into the New Plymouth District Council reticulated stormwater system
Expiry Date:	01 June 2032
Review Date(s):	June 2020, June 2026
Site Location:	65 Centennial Drive, New Plymouth
Legal Description:	Lot 1 DP 13237 (Discharge source & site)
Grid Reference (NZTM)	1688844E-5676020N
Catchment:	Herekawe

a. The consent holder shall pay to the Taranaki Regional Council all the administration, monitoring and supervision costs of this consent, fixed in accordance with section 36 of the Resource Management Act 1991.

Special conditions

- 1. The consent holder shall at all times adopt the best practicable option, as defined in section 2 of the Resource Management Act 1991, to prevent or minimise any adverse effects on the environment from the exercise of this consent.
- 2. The stormwater discharged shall be from a catchment area not exceeding 1.3 hectares.
- 3. Constituents of the discharge shall meet the standards shown in the following table.

<u>Constituent</u>	Standard
рН	Within the range 6.0 to 9.0
suspended solids	Concentration not greater than 100 gm ⁻³
oil and grease	Concentration not greater than 15 gm ⁻³
chloride	Concentration not greater than 300 gm ⁻³

This condition shall apply before entry of the stormwater into the reticulation network at a designated sampling point approved by the Chief Executive, Taranaki Regional Council.

- 4. Within three months of the granting of this consent the consent holder shall prepare and thereafter regularly update a contingency plan that details measures and procedures to be undertaken to prevent spillage or any discharge of contaminants not authorised by this consent. The contingency plan shall be followed in the event of a spill or unauthorised discharge and shall be certified by the Chief Executive, Taranaki Regional Council as being adequate to avoid, remedy or mitigate the environmental effects of such a spillage or discharge.
- 5. Within three months of the granting of this consent, the consent holder shall prepare and maintain a Stormwater Management Plan that documents how the site is to be managed to minimise the contaminants that become entrained in the stormwater. This plan shall be followed at all times, shall be certified by the Chief Executive, Taranaki Regional Council, and shall include but not necessarily be limited to:
 - a) the loading and unloading of materials;
 - b) general housekeeping.

A Stormwater Management Plan template is available in the Environment Section of the Taranaki Regional Council's web site <u>www.trc.govt.nz</u>.

6. The consent holder shall notify the Chief Executive, Taranaki Regional Council, prior to making any changes to the processes or operations undertaken at the site, or the chemicals or wastes stored and used on site that could alter the nature of the discharge. Any such change shall then only occur following receipt of any necessary approval under the Resource Management Act. Notification shall include the consent number, a brief description of the activity consented and an assessment of the environmental effects of any changes, and be emailed to <u>consents@trc.govt.nz</u>.

Consent 9974-1.0

7. In accordance with section 128 and section 129 of the Resource Management Act 1991, the Taranaki Regional Council may serve notice of its intention to review, amend, delete or add to the conditions of this resource consent by giving notice of review during the month of June 2020 and/or June 2026, for the purpose of ensuring that the conditions are adequate to deal with any adverse effects on the environment arising from the exercise of this resource consent, which were either not foreseen at the time the application was considered or which it was not appropriate to deal with at the time.

Signed at Stratford on 17 September 2014

For and on behalf of Taranaki Regional Council

Name of Consent Holder:	Molten Metals Limited 350 Heads Road Castlecliff Wanganui 4501	
Decision Date:	17 September 2014	
Commencement Date:	17 September 2014	

Consent Granted:	To discharge contaminants onto and into land associated with scrap metal storage and processing
Expiry Date:	01 June 2032
Review Date(s):	June 2016 and two yearly thereafter
Site Location:	65 Centennial Drive, New Plymouth
Legal Description:	Lot 1 DP 13237 (Discharge source & site)
Grid Reference (NZTM)	1688868E-5675975N
Catchment:	Herekawe

a. The consent holder shall pay to the Taranaki Regional Council all the administration, monitoring and supervision costs of this consent, fixed in accordance with section 36 of the Resource Management Act 1991.

Special conditions

- 1. The consent holder shall at all times adopt the best practicable option, as defined in section 2 of the Resource Management Act 1991, to prevent or minimise any actual or likely adverse effect on the environment associated with the discharge of contaminants from the site.
- 2. The discharge shall not result in any contaminants reaching any adjacent property.
- 3. The concentration of heavy metals in any soil at the site boundary shall not exceed the Intervention Values as shown in the following table:

Metal	Intervention Value (mg/kg dry matter)
Antimony	15
Arsenic	55
Barium	625
Cadmium	12
Chromium	380
Cobalt	240
Copper	190
Mercury	10
Lead	530
Molybdenum	200
Nickel	210
Zinc	720

4. The concentration of hydrocarbons in any soil within 1 metre of the site boundary shall not exceed the soil acceptance criteria shown in the following table:

Contaminant		Soil acceptance criteria (mg/kg)
Total Petroleum Hydrocarbons	C7-C9	590
	C ₁₀ -C ₁₄	1400
	C ₁₅ -C ₃₆	NA ¹
Monoaromatic Hydrocarbons	Benzene	0.0054
	Toluene	1.0
	Ethylbenzene	1.1
	Xylenes	0.61
Polycyclic Aromatic Hydrocarbons	Naphthalaene	0.043
	Non-carc. (Pyrene)	1.2
	Benzo(a)pyrene	0.85

¹ NA indicates contaminant not limiting as estimated health-based criterion is significantly higher than that likely to be encountered on site

5. From 1 March 2032 (three months prior to the consent expiry date), constituents in the soil at any location within the site boundary shall not exceed the standards shown in the following table:

<u>Constituent</u>	Standard
Arsenic	20 mg/kg
Cadmium	1 mg/kg
Chromium	600 mg/kg
Copper	100 mg/kg
Lead	300 mg/kg
Mercury	1 mg/kg
Nickel	60 mg/kg
Zinc	300 mg/kg
chloride	700 mg/kg
sodium	460 mg/kg
total soluble salts	2500 mg/kg
MAHs	Guidelines for Assessing and Managing Petroleum Hydrocarbon
PAHs	Contaminated Sites in New Zealand (Ministry for the Environment, 1999).
ТРН	Tables 4.12 and 4.15, for soil type sand.

MAHs - benzene, toluene, ethylbenzene, xylenes

PAHs - napthalene, non-carc. (pyrene), benzo(a)pyrene eq.

TPH - total petroleum hydrocarbons (C7-C9, C10-C14, C15-C36)

The requirement to meet these standards shall not apply if, before 1 March 2032, the consent holder applies for a new consent to replace this consent when it expires, and that application is not subsequently withdrawn.

- 6. This consent may not be surrendered at any time until the standards in condition 5 have been met.
- 7. The exercise of this consent shall not result in any contaminant concentration within groundwater, which after reasonable mixing, exceeds the background concentration for that particular contaminant.
- 8. The consent holder shall notify the Chief Executive, Taranaki Regional Council, prior to making any changes to the processes or operations undertaken at the site, or the chemicals or wastes stored and used on site that could alter the nature of the discharge. Any such change shall then only occur following receipt of any necessary approval under the Resource Management Act. Notification shall include the consent number, a brief description of the activity consented and an assessment of the environmental effects of any changes, and be emailed to consents@trc.govt.nz.

Consent 9975-1.0

9. In accordance with section 128 and section 129 of the Resource Management Act 1991, the Taranaki Regional Council may serve notice of its intention to review, amend, delete or add to the conditions of this resource consent by giving notice of review during the month of June 2016, and at 2 yearly intervals thereafter, for the purpose of ensuring that the conditions are adequate to deal with any adverse effects on the environment arising from the exercise of this resource consent, which were either not foreseen at the time the application was considered or which it was not appropriate to deal with at the time, including but not limited to adverse effects on groundwater.

Signed at Stratford on 17 September 2014

For and on behalf of Taranaki Regional Council