McKechnie Aluminium Solutions Ltd Monitoring Programme Annual Report 2018-2019

Technical Report 2019-12

ISSN: 1178-1467 (Online) Document: 2269044 (Word) Document: 2382645 (Pdf) Taranaki Regional Council Private Bag 713 STRATFORD March 2020

Executive summary

McKechnie Aluminium Solutions Ltd (MASL) operates an aluminium foundry and extrusion plant located at Bell Block, in the Mangaone and Mangati catchments. Processing of copper and brass (copper/zinc) at the plant ceased in June 2002 and January 2003, respectively. This report for the period July 2018 to June 2019 describes the monitoring programme implemented by the Taranaki Regional Council (the Council) to assess the Company's environmental and consent compliance performance during the period under review. The report also details the results of the monitoring undertaken and assesses the environmental effects of the Company's activities.

MASL holds two resource consents that are covered within this particular report: consent 1857 to discharge stormwater into an unnamed tributary of the Mangaone Stream, and consent 4034 to discharge emissions into the air, which together include a total of 22 conditions setting out the requirements that they must satisfy.

During the monitoring period, McKechnie Aluminium Solutions Limited demonstrated an overall good level of environmental performance.

The Council's monitoring programme for the year under review included four inspections, 12 water samples collected for physicochemical analysis, two biomonitoring surveys of receiving waters, and one deposition gauge survey in the vicinity of the foundry site.

Sample results during the period under review support the trend of reductions in the levels of contaminants in the receiving water at Sanger's Intake seen during recent years (dissolved zinc was slightly higher than the historical median but still an improvement on earlier years). No samples outside of the mixing zone exceeded the relevant USEPA receiving water criteria for the protection of aquatic ecosystems for zinc or copper, and all other parameters were below levels stipulated by consent conditions.

Biomonitoring results have also continued to indicate a slight improvement in water quality and ecological conditions in the stream over the last few years. MCI and SQMCI_s scores indicated that treated stormwater discharged from the site was not having a detrimental effect on the macroinvertebrate communities of the unnamed tributary of the Mangaone Stream.

The results from deposition gauging indicated that there was an environmentally acceptable level of particulate deposition in the vicinity of the foundry site. No visible emissions or odour issues were noted during inspections and no complaints were received during the period under review.

During the year, the Company demonstrated an overall good level of environmental performance and administrative compliance with the resource consents as defined in Section 1.1.4. There were three unauthorised incidents recorded at the site during the year.

For reference, in the 2018-2019 year, consent holders were found to achieve a high level of environmental performance and compliance for 83% of the consents monitored through the Taranaki tailored monitoring programmes, while for another 13% of the consents, a good level of environmental performance and compliance was achieved.

In terms of overall environmental and compliance performance by the consent holder over the last several years, this report shows that the consent holder's performance remains at a good or high level.

This report includes recommendations for the 2019-2020 year, including a recommendation relating to an optional review of consents 1857-6 and 4034-3.

Table of contents

				Page
1		Introducti	ion	1
	1.1	Complia	ance monitoring programme reports and the Resource Management Act 1991	1
		1.1.1	Introduction	1
		1.1.2	Structure of this report	1
		1.1.3	The Resource Management Act 1991 and monitoring	2
		1.1.4	Evaluation of environmental and administrative performance	2
	1.2	Process	description	4
		1.2.1	Discharges to stormwater	4
		1.2.2	Discharges to air	5
	1.3	Resourc	ce consents	6
	1.4	Monito	ring programme	7
		1.4.1	Introduction	7
		1.4.2	Programme liaison and management	7
		1.4.3	Site inspections	7
		1.4.4	Chemical sampling	7
		1.4.5	Biomonitoring surveys	8
2		Results		9
	2.1	Water		9
		2.1.1	Inspections	9
		2.1.2	Results of physicochemical discharge and receiving water monitoring	10
		2.1.3	Results of biological monitoring in the receiving environment	13
	2.2	Air		14
		2.2.1	Inspections	14
			2.2.1.1 Deposition dust gauging	14
	2.3	Incident	ts, investigations, and interventions	16
3		Discussio	n	18
	3.1	Discuss	ion of site performance	18
	3.2	Environ	mental effects of exercise of consents	18
		3.2.1	Environmental effects of exercise of water discharge permit	18
		3.2.2	Environmental effects of exercise of air discharge permit	18
	3.3	Evaluati	ion of performance	19
	3.4		nendations from the 2017-2018 Annual Report	21
	3.5	Alteratio	ons to monitoring programmes for 2019-2020	21

	3.6	Exercise of optional review of consent	22
4		Recommendations	23
Gloss	ary of c	ommon terms and abbreviations	24
Biblio	graphy	and references	26

Appendix I Resource consents held by McKechnie Aluminium Solutions Ltd

List of tables

Table 1	Summary of resource consents held by MASL	6
Table 2	Results of comprehensive discharge and receiving environment monitoring	11
Table 3	Foundry deposition gauge results for the March 2019 survey	15
Table 4	Incidents, investigations, and interventions summary table	16
Table 5	Summary of performance for consent 1857-6	19
Table 6	Summary of performance for consent 4034-3	20
Table 7	Evaluation of environmental performance over time	20

List of figures

Figure 1	MASL foundry site, showing the boundary between Mangaone and Mangati Stream catchments and water monitoring sites	4
Figure 2	Location of the MASL plant in Bell Block and related water quality monitoring sites	10
Figure 3	Levels of dissolved copper in the East Arm (site MGO000028)	12
Figure 4	Levels of dissolved zinc in the East Arm (site MGO000028)	13
Figure 5	Locations of dust deposition monitoring sites in relation to the MASL site	15

List of photos

Photo 1 MASL baghouse

1 Introduction

1.1 Compliance monitoring programme reports and the Resource Management Act 1991

1.1.1 Introduction

This report is for the period July 2018 to June 2019 by the Taranaki Regional Council (the Council) on the monitoring programme associated with resource consents held by McKechnie Aluminium Solutions Ltd (MASL). MASL operates an aluminium foundry and extrusion process situated at Paraite Road, in the Mangaone and Mangati catchments. The location of the site is shown in Figures 1 and 2.

Copper and brass foundries and extrusion processes had previously been operated at the site. Copper processing ceased in June 2002 and brass processing ceased in January 2003. MASL also previously operated a separate powdercoating facility on Connett Road in the Mangati catchment. This operation was shifted to the main Paraite Road site during the 2008-2009 year and is now monitored under the existing consents for this site.

The report includes the results and findings of the monitoring programme implemented by the Council in respect of the consents held by MASL that relate to discharges of water within the Mangaone¹ catchment, and the air discharge permit held by MASL to cover emissions to air from the site.

One of the intents of the *Resource Management Act 1991* (RMA) is that environmental management should be integrated across all media, so that a consent holder's use of water, air, and land should be considered from a single comprehensive environmental perspective. Accordingly, the Council generally implements integrated environmental monitoring programmes and reports the results of the programmes jointly. This report discusses the environmental effects of MASL's use of water, land and air, and is the 26th combined annual report by the Council for MASL.

1.1.2 Structure of this report

Section 1 of this report is a background section. It sets out general information about:

- consent compliance monitoring under the RMA and the Council's obligations;
- the Council's approach to monitoring sites though annual programmes;
- the resource consents held by MASL in the Mangaone and Mangati catchments;
- the nature of the monitoring programme in place for the period under review; and
- a description of the activities and operations conducted at MASL's site.

Section 2 presents the results of monitoring during the period under review, including scientific and technical data.

Section 3 discusses the results, their interpretations, and their significance for the environment.

Section 4 presents recommendations to be implemented in the 2019-2020 monitoring year.

¹ Two stormwater discharge permits are held for the MASL site, consents 1857 and 3139. Consent 3139 (for the discharge of cooling water and stormwater from the MASL site to the Mangati Stream) monitoring is reported separately by the Council in a joint report covering discharges within the Mangati catchment.

A glossary of common abbreviations and scientific terms, and a bibliography, are presented at the end of the report.

1.1.3 The Resource Management Act 1991 and monitoring

The RMA primarily addresses environmental 'effects' which are defined as positive or adverse, temporary or permanent, past, present or future, or cumulative. Effects may arise in relation to:

- a. the neighbourhood or the wider community around an activity, and may include cultural and socialeconomic effects;
- b. physical effects on the locality, including landscape, amenity and visual effects;
- c. ecosystems, including effects on plants, animals, or habitats, whether aquatic or terrestrial;
- d. natural and physical resources having special significance (for example recreational, cultural, or aesthetic); and
- e. risks to the neighbourhood or environment.

In drafting and reviewing conditions on discharge permits, and in implementing monitoring programmes, the Council is recognising the comprehensive meaning of 'effects' inasmuch as is appropriate for each activity. Monitoring programmes are not only based on existing permit conditions, but also on the obligations of the RMA to assess the effects of the exercise of consents. In accordance with Section 35 of the RMA, the Council undertakes compliance monitoring for consents and rules in regional plans, and maintains an overview of the performance of resource users and consent holders. Compliance monitoring, including both activity and impact monitoring, enables the Council to continually re-evaluate its approach and that of consent holders to resource utilisation, to move closer to achieving sustainable development of the region's resources.

1.1.4 Evaluation of environmental and administrative performance

Besides discussing the various details of the performance and extent of compliance by the Company, this report also assigns them a rating for their environmental and administrative performance during the period under review.

Environmental performance is concerned with <u>actual or likely effects</u> on the receiving environment from the activities during the monitoring year. Administrative performance is concerned with the Company's approach to demonstrating consent compliance in site operations and <u>management</u> including the timely provision of information to Council (such as contingency plans and water take data) in accordance with consent conditions.

Events that were beyond the control of the consent holder <u>and</u> unforeseeable (that is a defence under the provisions of the RMA can be established) may be excluded with regard to the performance rating applied. For example loss of data due to a flood destroying deployed field equipment.

The categories used by the Council for this monitoring period, and their interpretation, are as follows:

Environmental Performance

High: No or inconsequential (short-term duration, less than minor in severity) breaches of consent or regional plan parameters resulting from the activity; no adverse effects of significance noted or likely in the receiving environment. The Council did not record any verified unauthorised incidents involving environmental impacts and was not obliged to issue any abatement notices or infringement notices in relation to such impacts.

Good: Likely or actual adverse effects of activities on the receiving environment were negligible or minor at most. There were some such issues noted during monitoring, from self reports, or during investigations of incidents reported to the Council by a third party, but these items were not critical, and follow-up inspections showed they have been dealt with. These minor issues were resolved positively, co-operatively, and quickly. The Council was not obliged to issue any abatement notices or infringement notices in relation to the minor non-compliant effects; however abatement notices may have been issued to mitigate an identified potential for an environmental effect to occur.

For example:

- High suspended solid values recorded in discharge samples, however the discharge was to land or to receiving waters that were in high flow at the time;
- Strong odour beyond boundary but no residential properties or other recipient nearby.
- **Improvement required**: Likely or actual adverse effects of activities on the receiving environment were more than minor, but not substantial. There were some issues noted during monitoring, from self reports, or during investigations of incidents reported to the Council by a third party. Cumulative adverse effects of a persistent minor non-compliant activity could elevate a minor issue to this level. Abatement notices and infringement notices may have been issued in respect of effects.
- **Poor:** Likely or actual adverse effects of activities on the receiving environment were significant. There were some items noted during monitoring, from self reports, or during investigations of incidents reported to the Council by a third party. Cumulative adverse effects of a persistent moderate non-compliant activity could elevate an 'improvement required' issue to this level. Typically there were grounds for either a prosecution or an infringement notice in respect of effects.

Administrative performance

- **High:** The administrative requirements of the resource consents were met, or any failure to do this had trivial consequences and were addressed promptly and co-operatively.
- **Good:** Perhaps some administrative requirements of the resource consents were not met at a particular time, however this was addressed without repeated interventions from the Council staff. Alternatively adequate reason was provided for matters such as the no or late provision of information, interpretation of 'best practical option' for avoiding potential effects, etc.
- **Improvement required:** Repeated interventions to meet the administrative requirements of the resource consents were made by Council staff. These matters took some time to resolve, or remained unresolved at the end of the period under review. The Council may have issued an abatement notice to attain compliance.
- **Poor:** Material failings to meet the administrative requirements of the resource consents. Significant intervention by the Council was required. Typically there were grounds for an infringement notice.

For reference, in the 2018-2019 year, consent holders were found to achieve a high level of environmental performance and compliance for 83% of the consents monitored through the Taranaki tailored monitoring programmes, while for another 13% of the consents, a good level of environmental performance and compliance was achieved²

² The Council has used these compliance grading criteria for 15 years. They align closely with the 4 compliance grades in the MfE Best Practice Guidelines for Compliance, Monitoring and Enforcement, 2018

1.2 Process description

1.2.1 Discharges to stormwater

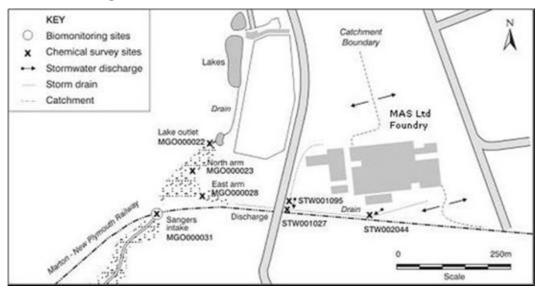


Figure 1 MASL foundry site, showing the boundary between Mangaone and Mangati Stream catchments and water monitoring sites

The MASL manufacturing plant extends across the boundary between two stormwater catchments (Figure 1). Drainage from the western side (3.9 hectares) is to the eastern headwaters of the Mangaone Stream, about four kilometres from where the stream enters the Waiwhakaiho River. Drainage from the eastern side (4.9 ha) is to the Mangati Stream. There are separate consents for stormwater discharges to the two catchments. This report relates to the western stormwater discharge. The eastern stormwater discharge, consent 3139, is monitored under the Mangati Stream Catchment Monitoring Programme.

The area which drains to the Mangaone catchment is bounded by the Marton – New Plymouth railway, Henwood Road, and the main building. Significant changes have occurred at the site during the last 20 years with respect to both processing activities undertaken at the site and improvements to control the effects of historical activities. An outline of the historical activities and their potential impacts on current stormwater quality is given below. More detailed discussions are contained in previous monitoring reports, which are listed in the bibliography.

Approximately 40% of the site draining to the Mangaone catchment is planted, 16% roofed, 41% tar seal or concrete, and 3% bare gravel.

The estimated storm flow to the Mangaone system, for a 10 minute duration event of five year return period, is 670 L/s. Currently, for consent compliance purposes, the discharge point is at Henwood Road railway crossing. Monitoring is also undertaken at the points of exit from the site.

Aerial emissions from the now defunct brass and copper foundry and swarf drying plant (prior to the installation of the baghouse in 1996), have contributed to the significant concentrations of metals, particularly copper, zinc and lead, now found in the surface soils at the site. Historical practices relating to the handling and storage of scrap, dross and baghouse dust have also resulted in particular areas having elevated metals concentrations. Included in the Mangaone catchment are a tool room, fabrication shops, an aluminium anodising plant, an anodising effluent treatment plant, and a powdercoating facility. Within the

catchment some areas, previously used in relation to the copper and brass re-melting and extrusion activities, are now used for aluminium scrap sorting, finishing and warehousing.

A Stormwater Management Plan developed by MASL identifies actions that MASL has already carried out and is continuing to undertake to minimise the potential for contaminants to enter the stormwater from current operating practices and historical contamination.

There are two main stormwater drains westward from the site, which converge immediately above the railway crossing.

The southern drainage ditch runs approximately parallel with the railway, starting outside the former swarf drying plant and brass foundry. Its catchment includes a bunded holding area for drummed waste substances. The drainage from this area is discharged via a piped system which incorporates a baffled sediment and oil trap. A stop valve is fitted just downstream of the trap allowing isolation of the discharge in the event of a spillage in this catchment.

The western drain services the area around the aluminium anodising plant and fabrication building. The anodising effluent treatment plant is contained within a bunded area. The stormwater discharges to a small swamp in the eastern headwaters of the Mangaone Stream, about four kilometres from where the stream enters the Waiwhakaiho River further west. The swamp is fed from groundwater seeps and from a small lake previously on the property of the Pacific International Hotel Management School on Henwood Road. This area was redeveloped during the creation of the SH3 Bell Block bypass. Transit NZ holds consents for the reclamation of part of the northern end of the lake (5801) and to discharge stormwater from road surface drainage into the lakes (5803).

1.2.2 Discharges to air

In January 2008, a reconditioned gas fired furnace was installed which replaced the previous gas fired melting and holding furnaces. Only clean scrap is loaded into the new gas furnace, which discharges directly to atmosphere through a separate stack.

MASL receives clean in-house production and purchased scrap aluminum extrusions and ingots for remelting and casting into extrusion log. A small amount of fumeless cleaning flux is used during the melting process. Small additions of silicon and magnesium are made to the aluminum in the gas fired furnace after it is melted for alloying purposes. The furnace burners are turned to low during dross removal, which combined with the fumeless flux, means that there are no emissions generated. No toxic metals are used during the melting process.

Before the aluminum is cast, further fumeless cleaning flux is used, along with casting table and launder coating applications. Continuous lubricant is injected into molds during the casting process.

Anodised and powdercoated scrap is chopped for loading into a separate induction furnace where emissions are routed to the aluminum baghouse. A fumeless cleaning flux is used after melting, followed by dross removal with the melt then being transferred to the gas fired furnace.

Discharges to air from the powdercoating facility are monitored under the foundry site consent. The potential effects from powdercoating are emissions of powder and odours into the air from the process. If solvents are used in the process there is also potential for air emissions to contain a toxic component. These effects can all be avoided by use of appropriate technology; in this case an exhaust fan followed by a baghouse. This technology is simple, robust and effective.

During past monitoring periods, there were frequent, but intermittent, plume discharges from the various sources to air. These varied in their impact offsite, depending on processing and weather conditions at the time of emission. Fugitive emissions have not been noted from vents on the aluminium building roof in recent monitoring periods. The baghouse controls have pre-set temperature limits, which will divert the

exhaust gases directly to the stacks if the incoming gases exceed the limits set. This avoids the superheated gases damaging the baghouse or its components. This type of discharge is still subject to conditions 1 and 2 of consent 4034-3, which require the consent holder to adopt the 'best practicable option' to minimise adverse effects upon the receiving environment from the discharges.



Photo 1 MASL baghouse

1.3 Resource consents

MASL holds two resource consents the details of which are summarised in the table below. Summaries of the conditions attached to each permit are set out in Section 3 of this report.

A summary of the various consent types issued by the Council is included Appendix I, as are copies of the permits held by the Company during the period under review.

Consent number	Purpose	Granted	Review	Expires		
	Water discharge permit					
1857-6	To discharge treated stormwater from an industrial premises that includes a metal extrusion plant into an unnamed tributary of the Mangaone Stream	December 2012	June 2020	June 2026		
	Air discharge permit					
4034-3	To discharge emissions into the air from extrusion and re-melting of aluminium and associated activities	August 2008	June 2020	June 2026		

Table 1 Summary of resource consents held by MASL

1.4 Monitoring programme

1.4.1 Introduction

Section 35 of the RMA sets obligations upon the Council to gather information, monitor and conduct research on the exercise of resource consents within the Taranaki region. The Council is also required to assess the effects arising from the exercising of these consents and report upon them.

The Council may therefore make and record measurements of physical and chemical parameters, take samples for analysis, carry out surveys and inspections, conduct investigations and seek information from consent holders.

The monitoring programme for the MASL site consisted of four primary components.

1.4.2 Programme liaison and management

There is generally a significant investment of time and resources by the Council in:

- ongoing liaison with resource consent holders over consent conditions and their interpretation and application;
- discussion over monitoring requirements;
- preparation for any consent reviews, renewals or new consent applications;
- advice on the Council's environmental management strategies and content of regional plans; and
- consultation on associated matters.

1.4.3 Site inspections

The MASL site was visited four times during the monitoring period. With regard to the consent for the discharge to water, the main points of interest were plant processes with potential or actual discharges to receiving watercourses, including contaminated stormwater and process wastewaters. Air inspections focused on plant processes with associated actual and potential emission sources and characteristics, including potential odour, dust, noxious or offensive emissions. Sources of data being collected by MASL were identified and accessed, so that performance in respect of operation, internal monitoring, and supervision could be reviewed by the Council. The neighbourhood was surveyed for environmental effects.

1.4.4 Chemical sampling

The Council undertook sampling of the discharges from the site for the purpose of compliance monitoring, and surveyed the water quality upstream and downstream of the discharge point and mixing zone to determine the impact on the receiving water.

There are eight permanent chemical monitoring sites (as shown in Figures 1 and 2). These are the western and eastern discharge points; the discharge drain at Henwood Road; the lake outlet upstream of the stormwater discharge; the northern arm of the swamp upstream of the discharge; the eastern arm of the swamp which receives the discharge (just inside the mixing zone); the receiving water in the unnamed tributary; and the receiving water in the Mangaone Stream at Egmont Road.

One monitoring run is carried out annually in wet weather, for compliance monitoring of the stormwater discharge, and one run is carried out annually in dry weather, to determine long term trends in the quality of the receiving water. Samples are analysed for pH, conductivity, suspended solids and concentrations of total and dissolved copper and zinc.

To assess levels of particulate emissions to air, deposition gauges were placed in the vicinity of the site on one occasion during the period under review. The collected samples were analysed for deposited particulates and selected metals.

1.4.5 Biomonitoring surveys

Biological surveys were performed in November 2018 and February 2019 in an unnamed tributary of the Mangaone Stream to determine whether or not the discharge of stormwater from the site had had a detrimental effect upon the communities of the stream.

2 Results

2.1 Water

2.1.1 Inspections

Four routine compliance monitoring inspections were undertaken at the MASL site during the period under review, on 31 July and 16 November 2018, and 7 and 28 June 2019.

31 July 2018

During the inspection it was noted that a significant volume of waste product had been stored in unbunded areas awaiting removal by a contractor. The bund area where these products were usually stored was full. It was also noted that chemicals used and stored behind the anodising plant were overhanging the bund, potentially allowing any leak to flow to the stormwater system. These two observations were not consistent with best practice and Council requested a letter of explanation. This incident is discussed further in section 2.3.

16 Nov 2018

In general the site was observed to be clean and tidy. The main bund for waste was in good working order and there were no overflows into the yard. The shut off valve for the wash bay was tested and found to be in need of servicing while stormwater outlet 12 required cleaning. A leak was noted below the aluminium shear and discussions were had with staff regarding minimising tracking to a nearby stormwater sump.

7 Jun 2019

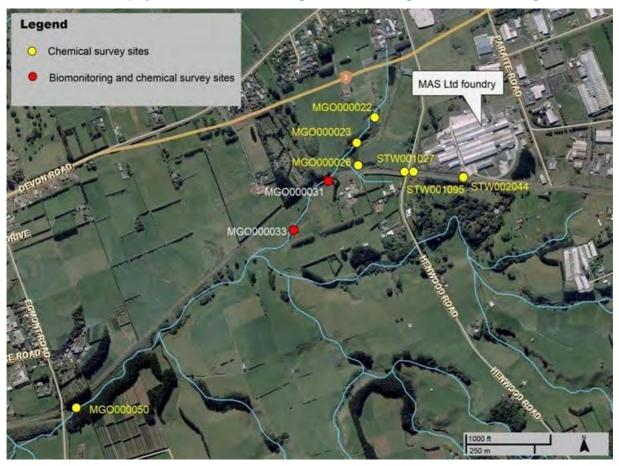
The inspection was carried out after sustained heavy rainfall earlier in the day. The site was operational with casting and powder-coating underway. Small amounts of swarf were noted in the scrap loading yard and some of this had collected on the filter screens installed in the stormwater sumps. Minor ponding was observed in low-lying areas of the yard as a result of the recent rain. Stormwater drains were clear and tidy, with all stormwater being collected and diverted to drains as required.

All bunding was tidy and in good condition, with new bunding installed adjacent to the acid etch area. All containers of fuel, oils, and wastes were securely contained in bunded areas.

28 June 2019

The inspection was conducted in fine weather following an extended dry spell and the stormwater system was dry, with no discharges leaving the site. The scrap material yard contained multiple stockpiles of scrap aluminium due for processing. Swarf was observed on the ground in this area, and it was noted that the drain screens were full of this material and required cleaning. No ponding was observed, and there were no issues with material tracking around or off the site. A stormwater sump near the oil storage area was observed to be partially covered by material and this required maintenance to ensure free drainage. Another stormwater sump, this time adjacent to the powdercoating shed was blocked and localised ponding was confined to the drains. The consent holder was asked to take steps to ensure that stormwater drains were clear of material and free-flowing.

All hazardous substances were securely contained in bunded areas, with no sign of spills or containment issues. Powdercoating operations were being undertaken at the time of the inspection and no dust or odour emissions were noted.



2.1.2 Results of physicochemical discharge and receiving water monitoring

Figure 2 Location of the MASL plant in Bell Block and related water quality monitoring sites

Samples were taken by the Council from several permanent sampling points under wet weather conditions on 31 May 2019, and in dry conditions on 28 June 2019. The results are presented in Table 2.

Dry weather sampling runs are intended to determine long term trends in the quality of the receiving water. Historical metals concentration data available for dry weather runs was limited prior to the introduction of regular sampling at the start of the 1999-2000 monitoring period.

Wet weather sampling runs enable the Council to determine whether compliance with the discharge conditions on consent 1857-6 is being achieved, and what effects the discharge is having on the receiving waters.

Up until a consent renewal in September 2003 there were six prescribed control limits imposed upon the MASL stormwater discharge. These limits applied to the pH, suspended solids, oil and grease, and copper, lead and zinc concentrations. From September 2003 to the end of the 2012 monitoring period the three prescribed control limits imposed on contaminants were for pH, oil and grease, and suspended solids. The current version of the consent also includes a limit of 0.05 g/m³ on dissolved copper in the combined discharge and 1 g/m³ for dissolved zinc.

The consent also limits the effects that the discharge may have on the receiving water beyond a mixing zone extending 150 m from the discharge point at the Henwood Road railway crossing. Site MGO000028 is within this mixing zone.

Traditionally, the establishment of water quality criteria has been based upon the use of measures such as "total recoverable metals" for determining acceptable limits for metal concentrations in discharges. However, in recent years a number of countries including the United States (under the aegis of the USEPA) have revised their toxicant criteria towards the protection of freshwater aquatic ecosystems in the receiving environment, and as such dissolved metal concentrations are considered more representative of the bioavailable fraction of metals in the water column.

The receiving water quality criteria for dissolved copper and zinc, in water with hardness of 50 g/m³ CaCO₃, are 0.0062 g/m³ Cu and 0.058 g/m³ Zn for chronic (long-term) exposure. The corresponding criteria for acute (1-hour) exposure are 0.0088 g/m³ Cu and 0.064 g/m³ Zn. Chronic exposure criteria are best related to dry weather sampling results, whilst acute exposure criteria are best related to wet weather sampling conditions.

Aside from the dissolved metal concentrations within the mixing zone in the Eastern Arm (MGO000028), none of the samples collected from the tributary of the Mangaone Stream exceeded the relevant USEPA receiving water criteria for the protection of aquatic ecosystems.

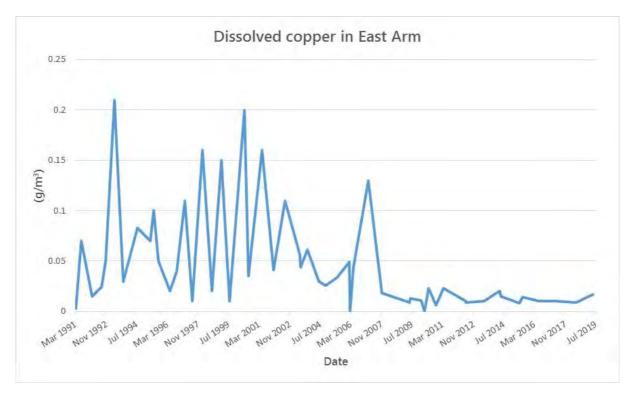
The levels of dissolved copper found within the mixing zone of the Eastern Arm were significantly lower than the median of previous sampling (0.026 g/m³), with 0.0167 g/m³ found during the current survey. Levels of dissolved zinc in the Eastern Arm were above the median of previous results (0.270 g/m³) during the current year. However, in general, there is continuing evidence of an improvement in the water quality of the tributary of the Mangaone Stream in relation to both dissolved copper and dissolved zinc as shown in figures 3 and 4.

The results for all other parameters indicated that the discharge was not having an adverse effect on the receiving waters. Levels of aluminium, lead, oil and grease, and suspended solids in the discharge were low and in compliance with applicable consent conditions.

	Discharge			Downstream			Upstream	
Parameter	Western drain	Eastern drain	Combined Discharge	East Arm	Sanger's Intake*	Egmont Road	North Arm	Lake outlet
Site code	STW001095	STW002044	STW001027	MGO000028	MGO000031	MGO000050	MGO000023	MGO000022
		<u>.</u>	Dry ru	n – 28 June 20)19		<u>.</u>	
Temperature (°C)	-	-	-	-	10.6	9.8	10.4	8.9
Conductivity (mS/m @25°C)	-	-	-	-	20.7	20.0	21.0	14.0
рН	-	-	-	-	7.1	7.2	6.8	6.6
Suspended Solids (g/m³)	-	-	-	-	4	6	< 3	< 3
Cu Total (g/m ³)	-	-	-	-	0.00110	0.00093	<0.00053	0.00070
Cu Dissolved (g/m³)*	-	-	-	-	0.0008	<0.0005	<0.0005	0.0007
Zn Total (g/m ³)	-	-	-	-	0.0071	0.0036	0.0115	0.030
Zn Dissolved (g/m³)*	-	-	-	-	0.0072	0.0015	0.0105	0.0290
		<u>.</u>	Wet ru	n – 31 May 20	019		<u>.</u>	<u></u>
Temperature (°C)	13.7	13.9	14.0	14.8	14.8	14.7	14.8	14.6
Conductivity (mS/m @25°C)	7.4	11.2	8.4	20.7	16.7	20.3	15.0	12.5

Table 2 Results of comprehensive discharge and receiving environment monitoring

	Discharge			Downstream			Upstream	
Parameter	Western drain	Eastern drain	Combined Discharge	East Arm	Sanger's Intake*	Egmont Road	North Arm	Lake outlet
рН	7.1	7.6	7.3	6.7	7.0	7.2	6.8	6.6
Suspended Solids (g/m ³)	4	7	< 3	< 3	< 3	5	< 3	5
Cu Total (g/m ³)	0.054	0.035	0.035	0.0196	0.0020	0.00131	0.00114	0.0023
Cu Dissolved (g/m ³)*	0.028	0.0192	0.025	0.0167	0.0015	0.0010	0.0008	0.0014
Zn Total (g/m ³)	0.60	0.35	0.51	0.32	0.0093	0.0026	0.0092	0.031
Zn Dissolved (g/m ³)*	0.58	0.26	0.52	0.32	0.0089	0.0020	0.0085	0.031
Al Total (g/m ³)	0.34	0.46	0.122	-	-	-	-	-
Pb Total (g/m ³)	0.0028	0.0036	0.00137	-	-	-	-	-
Oil and Grease (g/m ³)	< 0.7	< 0.7	< 0.7	-	-	-	-	-
*USEPA acute crit	eria for dissolv	ved metals: Ci	u 0.0088 g/m ³	and Zn 0.064	g/m³ [at hardı	ness of 50 g/r	n ³ CaCO ₃]	1





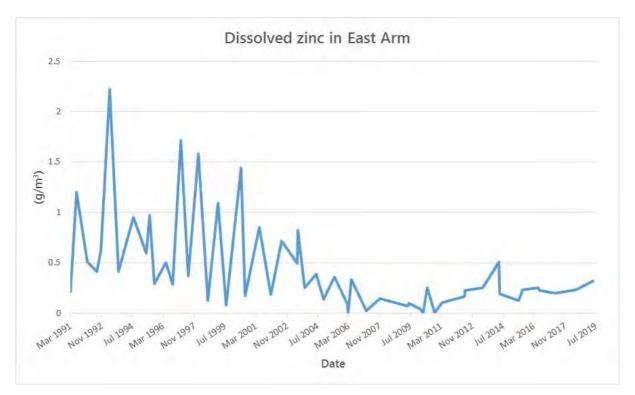


Figure 4 Levels of dissolved zinc in the East Arm (site MGO000028)

2.1.3 Results of biological monitoring in the receiving environment

The Council collected streambed macroinvertebrates at two sites in the Mangaone Stream on 20 November 2018 and 20 February 2019 to investigate the effects of MCK Metals plant on macroinvertebrate health. Macroinvertebrates were identified and the number of different types of taxa counted (taxa richness), and MCI and SQMCI scores were calculated for each site.

The MCI is a measure of the overall sensitivity of the macroinvertebrate community to the effects of nutrient pollution in streams. It is based on the presence/absence of taxa with varying degrees of sensitivity to pollution. The SQMCI takes into account taxa abundance as well as sensitivity to pollution, and may reveal more subtle changes in communities. Significant differences in either the MCI or the SQMCI between sites indicate the degree of adverse effects (if any) of the discharges being monitored and enable the overall health of the macroinvertebrate communities to be determined.

The Mangaone Stream sites had moderately low macroinvertebrate community richness. Taxa richness was lower than historical medians at both sites during both surveys, but there was no indication of any recent toxic discharges affecting the macroinvertebrate community. Instead, very low water levels may be contributing to lower than normal taxa richness.

During the spring survey MCI scores indicated that the macroinvertebrate community was in 'good' health at site 3 and 'fair' health at site 4 though the lower site had a significantly lower score than the upper site. The upper site had a significantly higher score than normal while the lower site had a score that was typical for the site. Improvements in water quality may account for the MCI score at site 3 being higher than the historical median; while site 4 would also have better upstream water quality, the culvert immediately upstream of the site appears to have caused some issues that have counteracted any improvements. The SQMCI scores for both sites were similar to each other and to their respective medians indicating 'fair' health at both sites.

During the summer survey MCI scores indicated that the macroinvertebrate communities were in 'fair' health for both sites with no significant difference between sites. Both sites had a significantly higher score

14

than normal. Improvements in water quality of the storm water discharge may account for the higher MCI scores. The SQMCI scores for both sites were similar to each other and to their respective medians indicating 'fair' health at both sites. There was a slight, non-significant increase in SQMCI score from site 3 to site 4.

Overall, these results indicate that the storm water discharge from the MASL site had not had any impact on the macroinvertebrate communities present in this unnamed tributary of the Mangaone Stream.

Copies of biomonitoring reports for this site are available from the Council upon request.

2.2 Air

2.2.1 Inspections

No issues regarding air quality were noted during inspections in the monitoring period.

2.2.1.1 Deposition dust gauging

Many industries emit dust from various sources during operational periods. In order to assess the effects of the emitted dust, industries have been monitored using deposition gauges.

Deposition gauges are basically buckets elevated on a stand to about 1.6m. The buckets have a solution in them to ensure that any dust that settles out of the air is not re-suspended by wind.

The rate of dustfall is calculated by dividing the weight of insoluble material (g) collected by the crosssectional area of the gauge (m^2) and the number of days over which the sample was taken. The units of measurement are g/m²/day.

Guideline values used by the Taranaki Regional Council for dust deposition are 4 g/m²/30 days or 0.13 g/m²/day deposited matter. Consideration is given to the location of the industry and the sensitivity of the surrounding community, when assessing results against these values.

Material from the gauges was analysed both for solid particulates and for various chemicals associated with pollution.

In the 2018-2019 period, gauges were deployed on one occasion at four locations in the vicinity of the foundry site for a period of 21 days from 6 to 27 March 2019. The locations of the monitoring sites around the foundry are shown in Figure 5.

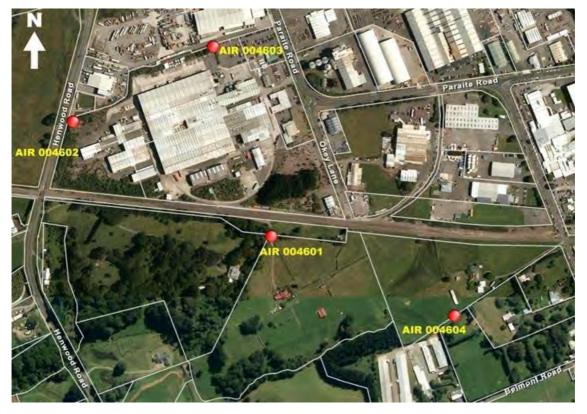


Figure 5 Locations of dust deposition monitoring sites in relation to the MASL site

Material from the gauges was analysed for particulates, aluminium, copper, lead, zinc and conductivity. For comparison, the median values of data obtained from an urban 'state of the environment' deposition gauge site located on the corner of Mangorei Road and Devon Road (site AIR000012) have been included in Table 3.

Particulates

The rates of particulate deposition were below the 130 mg/m²/day guideline value at all sites. As in the previous monitoring period, the particulate level at site AIR004603, closest to the MASL facilities, was well below the median of previous samples. This site may have been sheltered from high ambient dust levels by its proximity to surrounding buildings.

Site		AIR004601	AIR004602	AIR004603	AIR004604	AIR000012 (median 2000- 2003) comparison site
Total particulate mg/m ²	/day	20	30	10	10	50
	Total particulate mg/m ² /day June 1996-June 2018 median		40	95	50	-
Aluminium mg/m²/day	Dissolved	0.04	<0.01	<0.01	<0.01	-
Copper mg/m ² /day	Dissolved	<0.01	<0.01	<0.01	<0.01	0.021
Lead mg/m ² /day Dissolved		<0.01	<0.01	<0.01	<0.01	-
Zinc mg/m²/day	Dissolved	0.16	0.18	0.13	0.07	0.284

Table 3 Foundry deposition gauge results for the March 2019 survey

Metals deposition

The ratio between the particulate and dissolved fractions varies according to the individual metal and the pH of the liquid in the deposition gauge. As much as 99% of the total zinc has been found to be in the dissolved (bio-available) form. This is likely to be higher than the proportion bio-available in the soil, as historically the pH of the liquid in the gauge has been quite acidic (favouring metal solubility) relative to the soil. Because of this, combined with the closure of the copper and brass activities at the site, particulate metal analysis of the filters for copper, lead and zinc has been ceased.

The Department of Health (1992) has set guidelines for maximum annual application to agricultural land of heavy metals (in sewage sludge). These guidelines may be used for assessing the impact of metals deposited on land in the vicinity of the MASL site. The guidelines for copper, lead and zinc are 3.3, 4.1 and 8.2 mg/m²/day for copper, lead and zinc respectively. There is no guideline for aluminium.

The highest values recorded for the dissolved metals deposited in the 2018-2019 monitoring year were <1%, <1%, and <3% of the respective guidelines for copper, lead, and zinc. The levels of dissolved aluminium were well below historical medians for all four sites.

In comparison to the median values found at the urban 'state of the environment' monitoring site AIR000012, the MASL deposition gauge sites showed copper and zinc deposition rates that were mostly much lower those in an urban area close to a main road.

2.3 Incidents, investigations, and interventions

The monitoring programme for the year was based on what was considered to be an appropriate level of monitoring, review of data, and liaison with MASL. During the year matters may arise which require additional activity by the Council, for example provision of advice and information, or investigation of potential or actual causes of non-compliance or failure to maintain good practices. A pro-active approach, that in the first instance avoids issues occurring, is favoured.

For all significant compliance issues, as well as complaints from the public, the Council maintains a database record. The record includes events where the individual/organisation concerned has itself notified the Council. Details of any investigation and corrective action taken are recorded for non-compliant events.

Complaints may be alleged to be associated with a particular site. If there is potentially an issue of legal liability, the Council must be able to prove by investigation that the identified individual/organisation is indeed the source of the incident (or that the allegation cannot be proven).

Table 4 below sets out details of any incidents recorded, additional investigations, or interventions required by the Council in relation to the Company's activities during the 2018-2019 period. This table presents details of all events that required further investigation or intervention regardless of whether these were found to be compliant or not.

Date	Details	Compliant (Y/N)	Enforcement Action Taken?	Outcome
9 July 2018	MASL notified Council that a hole had been found under the anodising tanks at the back of the site and they did not know where wastewater was flowing to. Production had been stopped while the situation was investigated further	Ν	A 14 day letter requesting explanation	The trench was repaired. Groundwater sampling and inspections downstream of the site did not find any adverse environmental effects

Table 4 Incidents, investigations, and interventions summary table

Date	Details	Compliant (Y/N)	Enforcement Action Taken?	Outcome
9 March 2019	Odour complaint received	Y	No	An odour survey was conducted at the complainant's property. A light, very intermittent burnt metallic type smell was detected. This was not considered to be objectionable and or offensive.
31 July 2018	During routine compliance monitoring it was found that hazardous substances were not bunded	Ν	A 14 day letter requesting explanation Infringement notice	The Company already had plans in place to remove the hazardous substances and this was done

3 Discussion

3.1 Discussion of site performance

MASL has markedly reduced the discharge of contaminants from its foundry site in recent years. MASL achieved compliance with the prescribed consent limits imposed on its discharge permits for the site in the period under review. Good control of emissions from the aluminium foundry was also achieved. There were no air related complaints received by Council.

There were three incidents recorded at the site during the 2018-2019 period. An odour complaint was unsubstantiated, with no objectionable or offensive odours found. A letter of explanation was requested due to a hole under the anodising tanks allowing wastewater flow to an unknown destination. MASL took appropriate steps to prevent this flow and remedy the situation and no further enforcement action was taken. An infringement notice was issued in relation to the poor storage of hazardous chemicals, however no adverse environmental effects occurred as a result of this.

3.2 Environmental effects of exercise of consents

3.2.1 Environmental effects of exercise of water discharge permit

Stormwater from the MASL site has discharged to a small swamp in the headwaters of the Mangaone Stream for a period of over 30 years. The Council has monitored the effects of the discharge and the receiving water since 1982 through both chemical and biological surveys.

Continued improvements in effluent management and housekeeping practices by MASL have assisted in reducing the concentrations of contaminants within the stormwater discharged from the site. Sample results during the period under review support the trend of reductions in the levels of contaminants in the receiving water at Sanger's Intake seen during recent years (dissolved zinc was higher than the historical median but still an improvement on earlier years). No samples outside of the mixing zone exceeded the relevant USEPA receiving water criteria for the protection of aquatic ecosystems.

The two biological surveys undertaken during the period under review indicated that the discharge of treated stormwater from the MASL site had not had any recent detrimental effect on the macroinvertebrate communities of the unnamed tributary of the Mangaone Stream. This provides further evidence that there has been an improvement in water quality in recent monitoring years, consistent with the physicochemical water quality monitoring data.

3.2.2 Environmental effects of exercise of air discharge permit

Atmospheric particulate matter can arise from a number of sources, both natural and from human activity, for example: vegetation pollens, smoke and ash, sea spray, dust from soils and paved surfaces, and manufacturing processes. While extremely fine particles may remain floating in the atmosphere for weeks or months, coarser dusts may settle out within timeframes ranging from a few seconds to minutes.

The environmental effects of dusts include loss of visibility, loss of the amenity and aesthetic values of a 'clear sky', irritation to breathing, and soiling of surfaces. It has been found that background rates of dust deposition in rural areas of New Zealand are typically 3-50 mg/m²/day, while in urban areas rates are generally higher, in the range of 20-100 mg/m²/day. From experience, rates above 100-135 mg/m²/day tend to lead to complaints by neighbours over the objectionable or offensive nature of dust emissions from particular sources.

Deposition gauging was conducted for the 23rd time during the 2017-2018 monitoring period around the foundry site. The results from the gauging indicated that the particulate deposition was at an acceptable

level in the vicinity of the foundry site. The analytical results of the gauging also showed that the levels of deposited metals were much lower than allowed by the Department of Health (1992) guidelines for maximum annual application to agricultural land of heavy metals (in sewage sludge).

3.3 Evaluation of performance

A tabular summary of the consent holder's compliance record for the year under review is set out in Tables 5 and 6.

Table 5 Summary of performance for consent 1857-6

Purpose: To discharge treated stormwater from an industrial premise that includes a metal extrusion plant into an unnamed tributary of the Mangaone Stream

	Condition requirement	Means of monitoring during period under review	Compliance achieved?
1.	Adoption of best practicable option to minimise effects on the environment	Inspections and liaison with consent holder	Mostly. One instance of wastes stored outside of bunded areas
2.	Maximum catchment size	Site inspections	Yes
3.	Appropriate hazardous substance storage	Site inspections	Mostly. One instance of wastes stored outside of bunded areas
4.	Limits on chemical composition of discharge	Sampling	Yes
5.	Discharge shall not cause specified adverse effects beyond mixing zone	Sampling and biomonitoring surveys of the receiving water	Yes
6.	Implementation and review of a contingency plan	MASL Environmental Management Manual includes contingency plan	Yes
7.	Maintenance of a stormwater management plan	Updated Stormwater Management Plan received September 2016	Yes
8.	Notification prior to making changes at the site which may alter the nature of the discharge	Notifications and site inspections	Yes
9.	Optional review provision re environmental effects	Next optional review June 2020, recommendation attached	N/A
	erall assessment of consent compliance as consent	and environmental performance in respect of	Improvement required
Ov	erall assessment of administrative perfor	mance in respect of this consent	Good

N/A = not applicable

Table 6 Summary of performance for consent 4034-3

	Condition requirement	Means of monitoring during period under review	Compliance achieved?	
1.	Adoption of best practicable option to minimise effects on the environment	Site inspections	Yes	
2.	Selection of best practicable equipment and processes	Site inspections	Yes	
3.	Discharge shall not give rise to offensive or toxic levels of contaminants at the site boundary	Site inspections and discharge monitoring	Yes	
4.	Limit on dust deposition rate beyond the site boundary	Deposition gauge monitoring	Yes	
5.	Maximum particulate concentration of discharges	Testing not undertaken during year under review	N/A	
6.	Limit on elevation of ambient suspended particulate matter concentration	Testing not undertaken during year under review	N/A	
7.	Compliance with the MASL Environmental Management Manual	Site inspections and liaison with consent holder	Yes	
8.	Notification prior to making changes at the site which may alter the nature of the discharge	Notifications and site inspections	Yes	
9.	Limit on opacity of any discharge	Testing not undertaken during year under review	N/A	
10.	Limit on effect of emissions on PM_{10} concentration at the boundary	Testing not undertaken during year under review	N/A	
11.	Limits on other contaminants beyond site boundary	Testing not undertaken during year under review	N/A	
12.	Notification in the event of unauthorised discharge	No unauthorised incidents logged during the year	N/A	
13.	Optional review of consent	Next optional review June 2020, recommendation attached	N/A	
		nd environmental performance in respect of	High	
	consent erall assessment of administrative perform	annes in respect of this concert	High	

N/A = not applicable

Table 7 Evaluation of environmental performance over time

Year	Consent no	High	Good	Improvement req	Poor
2009-10	1857-5	1	-	-	-
	4034-3	1	-	-	-
2010-12	1857-5	1	-	-	-

Year	Consent no	High	Good	Improvement req	Poor
	4034-3	1	-	-	-
2012 12	1857-6	1	-	-	-
2012-13	4034-3	1	-	-	-
	1857-6	-	1	-	-
2013-14	4034-3	1	-	-	-
2014 15	1857-6	1	-	-	-
2014-15	4034-3	1	-	-	-
2015 16	1857-6	1	-	-	-
2015-16	4034-3	1	-	-	-
2016 17	1857-6	-	1	-	-
2016-17	4034-3	1	-	-	-
2017-18	1857-6	-	1	-	-
	4034-3	1	-	-	-
Totals		13	3	-	-

During the year, the Company demonstrated an overall good level of environmental performance and administrative compliance with the resource consents as defined in Section 1.1.4.

3.4 Recommendations from the 2017-2018 Annual Report

In the 2017-2018 Annual Report, it was recommended:

- 1. THAT in the first instance, monitoring of consented activities at the McKechnie Aluminium Solutions Ltd site in the 2018-2019 year continue at the same level as in 2017-2018.
- 2. THAT should there be issues with environmental or administrative performance in 2018-2019, monitoring may be adjusted to reflect any additional investigation or intervention as found necessary.

These recommendations were implemented.

3.5 Alterations to monitoring programmes for 2019-2020

In designing and implementing the monitoring programmes for air/water discharges in the region, the Council has taken into account:

- the extent of information already made available through monitoring or other means to date;
- its relevance under the RMA;
- the Council's obligations to monitor consented activities and their effects under the RMA;
- the record of administrative and environmental performances of the consent holder; and
- reporting to the regional community.

The Council also takes into account the scope of assessments required at the time of renewal of permits, and the need to maintain a sound understanding of industrial processes within Taranaki exercising resource consents.

It is proposed that for 2019-2020 the monitoring programme remains the same as that scheduled in 2018-2019.

It should be noted that the proposed programme represents a reasonable and risk-based level of monitoring for the site in question. The Council reserves the right to subsequently adjust the programme from that initially prepared, should the need arise if potential or actual non-compliance is determined at any time during 2019-2020.

3.6 Exercise of optional review of consent

Resource consents 1857-6 and 4034-3 provide for an optional review of the consent in June 2020. Conditions 9 and 13 respectively allow the Council to review the consent, for the purpose of ensuring that the conditions are adequate to deal with any adverse effects on the environment arising from the exercise of the consents.

Based on the results of monitoring in the year under review, and in previous years as set out in earlier annual compliance monitoring reports, it is considered that there are no grounds that require a review to be pursued or grounds to exercise the review option.

4 Recommendations

- 1. THAT in the first instance, monitoring of consented activities at the McKechnie Aluminium Solutions Ltd site in the 2019-2020 year continue at the same level as in 2018-2019.
- 2. THAT should there be issues with environmental or administrative performance in 2019-2020, monitoring may be adjusted to reflect any additional investigation or intervention as found necessary.
- 3. THAT the option for a review of resource consents 1857-6 and 4034-3 in June 2020, as set out in conditions of the consents, not be exercised, on the grounds that the current conditions are adequate to deal with any potential adverse effects on the environment.

Glossary of common terms and abbreviations

The following abbreviations and terms may be used within this report:

Al*	Aluminium.
Biomonitoring	Assessing the health of the environment using aquatic organisms.
Bund	A wall around a tank to contain its contents in the case of a leak.
Conductivity	Conductivity, an indication of the level of dissolved salts in a sample, usually measured at 25°C and expressed in mS/m.
Cu*	Copper.
g/m³	Grams per cubic metre, and equivalent to milligrams per litre (mg/L). In water, this is also equivalent to parts per million (ppm), but the same does not apply to gaseous mixtures.
Incident	An event that is alleged or is found to have occurred that may have actual or potential environmental consequences or may involve non-compliance with a consent or rule in a regional plan. Registration of an incident by the Council does not automatically mean such an outcome had actually occurred.
Intervention	Action/s taken by Council to instruct or direct actions be taken to avoid or reduce the likelihood of an incident occurring.
Investigation	Action taken by Council to establish what were the circumstances/events surrounding an incident including any allegations of an incident.
Incident Register	The Incident Register contains a list of events recorded by the Council on the basis that they may have the potential or actual environmental consequences that may represent a breach of a consent or provision in a Regional Plan.
m ²	Square Metres.
MCI	Macroinvertebrate community index; a numerical indication of the state of biological life in a stream that takes into account the sensitivity of the taxa present to organic pollution in stony habitats.
mg/m²/day	Milligrams/meter²/day.
mS/m	Millisiemens per metre.
Mixing zone	The zone below a discharge point where the discharge is not fully mixed with the receiving environment. For a stream, conventionally taken as a length equivalent to 7 times the width of the stream at the discharge point.
O&G	Oil and grease, defined as anything that will dissolve into a particular organic solvent (e.g. hexane). May include both animal material (fats) and mineral matter (hydrocarbons).
Pb*	Lead.
рН	A numerical system for measuring acidity in solutions, with 7 as neutral. Numbers lower than 7 are increasingly acidic and higher than 7 are increasingly alkaline. The scale is logarithmic i.e. a change of 1 represents a ten-fold change in strength. For example, a pH of 4 is ten times more acidic than a pH of 5.
Physicochemical	Measurement of both physical properties (e.g. temperature, clarity, density) and chemical determinants (e.g. metals and nutrients) to characterise the state of an environment.
PM ₁₀	Relatively fine airborne particles (less than 10 micrometre diameter, respectively).

Resource consent	Refer Section 87 of the RMA. Resource consents include land use consents (refer Sections 9 and 13 of the RMA), coastal permits (Sections 12, 14 and 15), water permits (Section 14) and discharge permits (Section 15).
RMA	Resource Management Act 1991 and including all subsequent amendments.
SS	Suspended solids.
SQMCI	Semi quantitative macroinvertebrate community index.
Swarf	Also known as chips, turnings, fillings or shavings, are pieces of metal (or wood or plastic etc) that are the debris from manufacturing processes
Temp	Temperature, measured in °C (degrees Celsius).
Zn*	Zinc.

*an abbreviation for a metal or other analyte may be followed by the letters 'As', to denote the amount of metal recoverable in acidic conditions. This is taken as indicating the total amount of metal that might be solubilised under extreme environmental conditions. The abbreviation may alternatively be followed by the letter ' D', denoting the amount of the metal present in dissolved form rather than in particulate or solid form.

For further information on analytical methods, contact a Science Services Manager.

Bibliography and references

- Ministry for the Environment. 2018. Best Practice Guidelines for Compliance, Monitoring and Enforcement under the Resource Management Act 1991. Wellington: Ministry for the Environment.
- Taranaki Regional Council (November 2018): *Biomonitoring of an unnamed tributary of the Mangaone Stream below the McKechnie Aluminium Solutions Ltd plant*. Internal Memorandum DS115.
- Taranaki Regional Council (February 2019): *Biomonitoring of an unnamed tributary of the Mangaone Stream below the McKechnie Aluminium Solutions Ltd plant*. Internal Memorandum DS116.
- Taranaki Regional Council (2019): *McKechnie Aluminium Solutions Limited Monitoring Programme Annual Report 2017-2018.* Technical Report 2018-20.
- Taranaki Regional Council (2018): *McKechnie Aluminium Solutions Limited Monitoring Programme Annual Report 2016-2017.* Technical Report 2017-50.
- Taranaki Regional Council (2017): *McKechnie Aluminium Solutions Limited Monitoring Programme Annual Report 2015-2016.* Technical Report 2016-15.
- Taranaki Regional Council (2016): *McKechnie Aluminium Solutions Limited Monitoring Programme Annual Report 2014-2015.* Technical Report 2015-88.
- Taranaki Regional Council (2015): *McKechnie Aluminium Solutions Limited Monitoring Programme Annual Report 2013-2014.* Technical Report 2014-68.
- Taranaki Regional Council (2014): *McKechnie Aluminium Solutions Limited Monitoring Programme Biennial Report 2012-2013.* Technical Report 2013-91.
- Taranaki Regional Council (2013): *McKechnie Aluminium Solutions Limited Monitoring Programme Biennial Report 2010-2012.* Technical Report 2012-75.
- Taranaki Regional Council (2012): *McKechnie Aluminium Solutions Limited Monitoring Programme Annual Report 2009-2010.* Technical Report 2010-112.
- Taranaki Regional Council (2010): *MCK Metals Pacific Limited Monitoring Programme Annual Report 2008-*2009. Technical Report 2009-86.
- Taranaki Regional Council (2009): *MCK Metals Pacific Limited Monitoring Programme Annual Report 2007-*2008. Technical Report 2008-66.
- Taranaki Regional Council (2008): MCK Metals Pacific Limited Resource Consents Monitoring Programme Annual Report 2006-2007. Technical Report 2007-85.
- Taranaki Regional Council (2007): MCK Metals Pacific Limited Resource Consents Monitoring Programme Annual Report 2005-2006. Technical Report 2006-06.
- Taranaki Regional Council (2005): MCK Metals Pacific Limited Resource Consents Monitoring Programme Annual Report 2004-2005. Technical Report 2005-59.
- Taranaki Regional Council (2005): MCK Metals Pacific Limited Resource Consents Monitoring Programme Annual Report 2003-2004. Technical Report 2004-34.
- Taranaki Regional Council (2003): MCK Metals Pacific Limited Resource Consents Monitoring Programme Annual Report 2002-2003. Technical Report 2003-41.
- Taranaki Regional Council (2003): MCK Metals Pacific Limited Resource Consents Monitoring Programme Annual Report 2001-2002. Technical Report 2002-43.

- Taranaki Regional Council (2002): MCK Metals Pacific Limited Resource Consents Monitoring Programme Annual Report 2000-2001. Technical Report 2001-84.
- Taranaki Regional Council (2000b): MCK Metals Pacific Limited Resource Consents Monitoring Programme Annual Report 1999-2000. Technical Report 2000-18.
- Taranaki Regional Council (2000): MCK Metals Pacific Limited Resource Consents Monitoring Programme Annual Report 1998-1999.Technical Report 99-98.
- Taranaki Regional Council (1999): McKechnie Pacific Limited Resource Consents Monitoring Programme Annual Report 1997-98. Technical Report 98-68.
- Taranaki Regional Council (1998): McKechnie Pacific Limited Resource Consents Monitoring Programme Annual Report 1996-97. Technical Report 97-53.
- Taranaki Regional Council (1997): *McKechnie Pacific Limited Plume Monitoring Investigation 1996-97*. Technical Report 97-28.
- Taranaki Regional Council (1996): McKechnie Pacific Limited Resource Consents Monitoring Programme Annual Report 1995-96. Technical Report 96-35.
- Taranaki Regional Council (1996): McKechnie Pacific Limited Resource Consents Monitoring Programme Report 1994/95. Technical Report 95-77.
- Taranaki Regional Council (1995): *McKechnie Pacific Limited Plume Monitoring Investigation 1994-95*. Technical Report 95-10.
- Taranaki Regional Council (1995): McKechnie Pacific Limited Resource Consents Monitoring Programme Annual Report 1993-94. Technical Report 94-64.
- Taranaki Regional Council (1994): McKechnie Metals Group Resource Consent Monitoring Programme Annual Report 1992-93. Technical Report 93-41.
- Department of Health (1992): Public health guidelines for the safe use of sewage effluent and sewage sludge on land. Public Health Services Report.

Appendix I

Resource consents held by McKechnie Aluminium Solutions Ltd

(For a copy of the signed resource consent please contact the TRC Consents department)

Consent number	Purpose	Granted	Review	Expires
Water discharge permit				
1857-6	To discharge treated stormwater from an industrial1857-6premises that includes a metal extrusion plant into an unnamed tributary of the Mangaone Stream		June 2020	June 2026
Air discharge permit				
4034-3	To discharge emissions into the air from extrusion and re-melting of aluminium and associated activities	August 2008	June 2020	June 2026

Water abstraction permits

Section 14 of the RMA stipulates that no person may take, use, dam or divert any water, unless the activity is expressly allowed for by a resource consent or a rule in a regional plan, or it falls within some particular categories set out in Section 14. Permits authorising the abstraction of water are issued by the Council under Section 87(d) of the RMA.

Water discharge permits

Section 15(1)(a) of the RMA stipulates that no person may discharge any contaminant into water, unless the activity is expressly allowed for by a resource consent or a rule in a regional plan, or by national regulations. Permits authorising discharges to water are issued by the Council under Section 87(e) of the RMA.

Air discharge permits

Section 15(1)(c) of the RMA stipulates that no person may discharge any contaminant from any industrial or trade premises into air, unless the activity is expressly allowed for by a resource consent, a rule in a regional plan, or by national regulations. Permits authorising discharges to air are issued by the Council under Section 87(e) of the RMA.

Discharges of wastes to land

Sections 15(1)(b) and (d) of the RMA stipulate that no person may discharge any contaminant onto land if it may then enter water, or from any industrial or trade premises onto land under any circumstances, unless the activity is expressly allowed for by a resource consent, a rule in a regional plan, or by national regulations. Permits authorising the discharge of wastes to land are issued by the Council under Section 87(e) of the RMA.

Land use permits

Section 13(1)(a) of the RMA stipulates that no person may in relation to the bed of any lake or river use, erect, reconstruct, place, alter, extend, remove, or demolish any structure or part of any structure in, on, under, or over the bed, unless the activity is expressly allowed for by a resource consent, a rule in a regional plan, or by national regulations. Land use permits are issued by the Council under Section 87(a) of the RMA.

Coastal permits

Section 12(1)(b) of the RMA stipulates that no person may erect, reconstruct, place, alter, extend, remove, or demolish any structure that is fixed in, on, under, or over any foreshore or seabed, unless the activity is expressly allowed for by a resource consent, a rule in a regional plan, or by national regulations. Coastal permits are issued by the Council under Section 87(c) of the RMA.

Discharge Permit Pursuant to the Resource Management Act 1991 a resource consent is hereby granted by the Taranaki Regional Council

Name of	McKechnie Aluminium Solutions Limited
Consent Holder:	Private Bag 2007
	NEW PLYMOUTH 4342

- Decision Date: 4 December 2012
- Commencement 4 December 2012 Date:

Conditions of Consent

- Consent Granted: To discharge treated stormwater from an industrial premise that includes a metal extrusion plant into an unnamed tributary of the Mangaone Stream at or about (NZTM) 1698859E-5677985N
- Expiry Date: 1 June 2026
- Review Date(s): June 2014, June 2020 and in accordance with special condition 9
- Site Location: 36 Paraite Road, Bell Block, New Plymouth
- Legal Description: Lot 1 DP 10008 Lot 1 DP 9212 Lot 2 DP 330342 [discharge source]
- Catchment: Waiwhakaiho
- Tributary: Mangaone

General condition

a. The consent holder shall pay to the Taranaki Regional Council [the Council] all the administration, monitoring and supervision costs of this consent, fixed in accordance with section 36 of the Resource Management Act.

Special conditions

- 1. The consent holder shall at all times adopt the best practicable option, as defined in section 2 of the Resource Management Act 1991, to prevent or minimise any adverse effects on the environment from the exercise of this consent.
- 2. The stormwater discharged shall be from a catchment area not exceeding 4 hectares.
- 3. Any significant volumes of hazardous substances on site shall be stored in a dedicated bunded area with drainage to sumps, or to other appropriate recovery systems, and not directly to the site stormwater system.
- 4. Constituents of the discharge shall meet the standards shown in the following table.

Constituent	Standard
pH	within the range 6.0 to 9.0
Suspended solids	concentration not greater than 100 gm ⁻³
Oil and grease	concentration not greater than 15 gm ⁻³
Dissolved copper	concentration not greater than 0.05 gm ⁻³
Dissolved zinc	concentration not greater than 1 gm ⁻³

This condition shall apply in the receiving waters at a designated sampling point immediately downstream of the railway crossing culvert at or about [1698859E-5677985N].

- 5. After allowing for reasonable mixing, within a mixing zone extending 150 metres downstream of the discharge point, the discharge shall not, either by itself or in combination with other discharges, give rise to any or all of the following effects in the receiving water:
 - a) the production of any conspicuous oil or grease films, scums or foams, or floatable or suspended materials;
 - b) any conspicuous change in the colour or visual clarity;
 - c) any emission of objectionable odour;
 - d) the rendering of fresh water unsuitable for consumption by farm animals;
 - e) any significant adverse effects on aquatic life.
- 6. The consent holder shall maintain a contingency plan that details measures and procedures to be undertaken to prevent spillage or any discharge of contaminants not authorised by this consent. The contingency plan shall be followed in the event of a spill or unauthorised discharge and shall be certified by the Chief Executive, Taranaki Regional Council as being adequate to avoid, remedy or mitigate the environmental effects of such a spillage or discharge.

Consent 1857-6

- 7. The consent holder shall maintain a stormwater management plan that documents how the site is to be managed to minimise the contaminants that become entrained in the stormwater. This plan shall be followed at all times, shall be certified by the Chief Executive, Taranaki Regional Council, and shall include but not necessarily be limited to:
 - a) the loading and unloading of materials;
 - b) maintenance of conveyance systems;
 - c) general housekeeping; and
 - d) management of the interceptor system.
- 8. The consent holder shall notify the Chief Executive, Taranaki Regional Council, prior to making any changes to the processes or operations undertaken at the site, or the chemicals used or stored on site, or any disturbance of soil on site that could alter the nature of the discharge. Any such change shall then only occur following receipt of any necessary approval under the Resource Management Act. Notification shall include the consent number, a brief description of the activity consented and an assessment of the environmental effects of any changes, and be emailed to consents@trc.govt.nz.
- 9. In accordance with section 128 and section 129 of the Resource Management Act 1991, the Taranaki Regional Council may serve notice of its intention to review, amend, delete or add to the conditions of this resource consent by giving notice of review:
 - a) during the month of June 2014 and/or June 2020; and/or
 - b) within 3 months of receiving a notification under special condition 8 above;

for the purpose of ensuring that the conditions are adequate to deal with any adverse effects on the environment arising from the exercise of this resource consent, which were either not foreseen at the time the application was considered or which it was not appropriate to deal with at the time.

Signed at Stratford on 4 December 2012

For and on behalf of Taranaki Regional Council

Director-Resource Management

Discharge Permit Pursuant to the Resource Management Act 1991 a resource consent is hereby granted by the Taranaki Regional Council

Name of	McKechnie Aluminium Solutions Limited
Consent Holder:	Private Bag 2007
	NEW PLYMOUTH 4342

Consent Granted 15 August 2008 Date:

Conditions of Consent

- Consent Granted: To discharge emissions into the air from extrusion and remelting of aluminium and associated activities at or about (NZTM) 1699193E-5678120N
- Expiry Date: 1 June 2026
- Review Date(s): June 2014, June 2020
- Site Location: Paraite Road, Bell Block, New Plymouth
- Legal Description: Lot 1 DP 9212, Lot 1 DP 10008 & Lot 2 DP 330342

General conditions

- a) On receipt of a requirement from the Chief Executive, Taranaki Regional Council the consent holder shall, within the time specified in the requirement, supply the information required relating to the exercise of this consent.
- b) Unless it is otherwise specified in the conditions of this consent, compliance with any monitoring requirement imposed by this consent must be at the consent holder's own expense.
- c) The consent holder shall pay to the Council all required administrative charges fixed by the Council pursuant to section 36 in relation to:
 - i) the administration, monitoring and supervision of this consent; and
 - ii) charges authorised by regulations.

Special conditions

- Notwithstanding any other conditions of this consent the consent holder shall at all times adopt the best practicable option, as defined in section 2 of the Resource Management Act 1991, to prevent or minimise any adverse effects on the environment from the exercise of this consent.
- 2. The consent holder shall minimise the emission and effects of contaminants discharged to air from the property, by the selection of the best practicable process equipment, process control equipment, contaminant abatement equipment, and methods of control, supervision and operation, and the proper and effective operation, supervision, control and maintenance of all equipment and processes at all times.
- 3. Any discharge to air from the exercise of this consent shall not give rise to any offensive, objectionable or toxic levels of smoke or dust or odour at or beyond the boundary of the property on which the extrusion and remelting of aluminium and associated activities are occurring.
- 4. The dust deposition rate beyond the property boundary of the MCK Metals Pacific Ltd Plant, arising from the discharge, shall be less than $4.0 \text{ g/m}^2/30 \text{ days or } 0.13 \text{ g/m}^2/\text{day}$.
- 5. All gas streams ventilated or otherwise discharged from the plant shall be treated to reduce the concentration of total particulate matter to less than 125 milligrams per cubic metre, normal temperature and pressure, at any time.

Consent 4034-3

- 6. The discharge of suspended particulate matter from the site shall not increase the ambient concentration of suspended particulate matter by more than 3 milligrams per cubic metre (measured under ambient conditions), determined by measurements at the upwind and downwind boundaries of the property.
- 7. The consent will be exercised in accordance with the procedures set out in the consent holder's Environmental Management Manual (August 2007) and subsequent revisions, and the consent holder shall subsequently adhere to and comply with the procedures, requirements, obligations and all other matters specified in the Environmental Management Manual (August 2007), except by specific agreement of the Chief Executive, Taranaki Regional Council. In the case of any contradiction between the Environmental Management Manual (August 2007) and the conditions of this resource consent, the conditions of this resource consent shall prevail.
- 8. The consent holder shall notify the Chief Executive, Taranaki Regional Council, prior to making any changes to the processes or operations undertaken at the site, or the chemicals used or stored on site, which could alter the nature of the discharge. Any such change shall then only occur following receipt of any necessary approval under the Resource Management Act. Notification shall include the consent number, a brief description of the activity consented and an assessment of the environmental effects of any changes, and to be emailed to <u>worknotification@trc.govt.nz</u>.
- 9. The opacity of any discharge to air when measured by photoelectric means shall not equal or exceed a value of 20% opacity.
- 10. The emissions to the air from the Consent Holder's premises shall not significantly contribute to, nor cause the monitored ground level concentrations of particulate material less than 10 microns in aerodynamic diameter to exceed 50 micrograms per cubic metre of air expressed as a 24 hour average at or beyond the boundary of Consent Holder's premises.
- 11. That the discharge to atmosphere of any contaminants other then those specified above shall not cause the concentration within the air space beyond the boundary of the Consent Holder's property of that contaminant to exceed 1/30th [one-thirtieth] of the relevant Workplace Exposure Standard Time-weighted average [Workplace Exposure Standards Effective from 2002].
- 12. The Consent Holder shall, for the purposes of adequately monitoring the consent as required under Section 35 of the Act, on becoming aware of any incident or situation that does not comply with this consent, immediately advise the Council on the incident. The Consent Holder shall then supply a written report to the Council on the cause, effects and the actions taken to mitigate the effects on the environment and to prevent recurrence. The written report shall be submitted to the Council within one week of the incident occurring.

Consent 4034-3

13. In accordance with section 128 and section 129 of the Resource Management Act 1991, the Taranaki Regional Council may serve notice of its intention to review, amend, delete or add to the conditions of this resource consent by giving notice of review during the month of June 2014 and/or June 2020, for the purpose of ensuring that the conditions are adequate to deal with any adverse effects on the environment arising from the exercise of this resource consent, which were either not foreseen at the time the application was considered or which it was not appropriate to deal with at the time.

Transferred at Stratford on 4 March 2010

For and on behalf of Taranaki Regional Council

Director-Resource Management