NPDC Coastal Structures Monitoring Programme Annual Report 2017-2018

Technical Report 2018–27

ISSN: 1178-1467 (Online)

Document: 2141502 (Pdf)

Document: 2089321 (Word)

Taranaki Regional Council

Private Bag 713

STRATFORD

November 2018

Executive summary

New Plymouth District Council (NPDC) is responsible for various coastal permits around the New Plymouth area. This report for the period July 2017 to June 2018 describes the monitoring programme implemented by the Taranaki Regional Council (the Council) to assess NPDC's environmental and consent compliance performance during the period under review. The report also details the results of the monitoring undertaken and assesses the environmental effects of NPDC's coastal structures.

NPDC holds a total of 50 coastal permits covering structures, which include conditions setting out the requirements that NPDC must satisfy. NPDC holds 24 permits relating to coastal protection, seven permits relating to stormwater outfalls, five permits for access structures, three permits covering stream outlet structures, three permits for bridges and five permits for outfall structures. This monitoring programme assessed the performance of 38 of these consented structures. The consents for the wastewater treatment plant outfalls are discussed in separate reports.

During the monitoring period, NPDC demonstrated an overall high level of compliance with consent conditions.

The Council's monitoring programme for the period under review included an annual inspection of each of the structures.

At the beginning of February, Ex-Cyclone Fehi coincided with a king tide to cause considerable damage to coastal structures across the district. In response to this event, NPDC were efficient and effective at organising the necessary repairs. Council monitoring did not identify any major issues with the structures themselves, nor were any major environmental effects recognised. However, an enhanced monitoring programme is recommended to comprehensively assess these structures and their effects.

During the year, NPDC demonstrated a high level of compliance with their coastal permits for structures. During the period under review there were no significant incidences of non-compliance with consent conditions.

For reference, in the 2017-2018 year, consent holders were found to achieve a high level of environmental performance and compliance for 76% of the consents monitored through the Taranaki tailored monitoring programmes, while for another 20% of the consents, a good level of environmental performance and compliance was achieved.

This report includes recommendations for the 2018-2019 year.

Table of contents

				Page
1		Introducti	on	1
	1.1	Complia	ance monitoring programme reports and the Resource Management Act 1991	1
		1.1.1	Introduction	1
		1.1.2	Structure of this report	1
		1.1.3	The Resource Management Act 1991 and monitoring	1
		1.1.4	Evaluation of environmental performance	2
	1.2	Beach o	overview and history	3
		1.2.1	Tongaporutu	3
		1.2.3	Urenui	5
		1.2.4	Onaero	7
		1.2.5	Waitara	9
		1.2.6	Bell Block	11
		1.2.7	Waiwhakaiho	12
		1.2.8	Fitzroy to Te Henui	13
		1.2.9	New Plymouth City	15
		1.2.10	Paritutu/Back Beach	16
		1.2.11	Oakura	17
	1.3	Resourc	e consents	17
		1.3.1	Coastal permits	17
	1.4	Monitor	ring programme	32
		1.4.1	Introduction	32
		1.4.2	Programme liaison and management	32
		1.4.3	Site inspections	32
2		Results		33
	2.1	Tongap	orutu	33
	2.2	Urenui I	3each	33
	2.3	Onaero		36
	2.4	Waitara		36
	2.5	Bell Bloo	ck	38
	2.6	Waiwha	kaiho	39
	2.7	Fitzroy a	and East End	40
	2.8	•	mouth City	43
	2.9	Back Be	ach	45

	2.10	Oakura	45
	2.11	Investigations, interventions, and incidents	46
3		Discussion	47
	3.1	Discussion of structure performance	47
	3.2	Environmental effects of exercise of consents	47
	3.3	Proposed future monitoring programme	48
		3.3.1 Tonkin and Taylor (2001) recommendations	48
	3.4	Evaluation of performance	49
	3.5	Recommendations from the 2016-2017 Report	69
	3.6	Alterations to monitoring programmes for 2017-2018	69
4		Recommendations	71
Gloss	ary of o	common terms and abbreviations	72
Biblic	graphy	and references	73
Appe	endix I	Resource consents held by NPDC	
		List of tables	
Table	e 1	Summary of coastal structure permits held by NPDC	17
Table	2	Summary of performance for Consent 4004-3 boat ramp at Tongaporutu	49
Table	e 3	Summary of performance for Consent 4818-2 groynes at Tongaporutu	49
Table	ė 4	Summary of performance for Consent 4019-2 riverbank protection at Urenui Beach	50
Table	e 5	Summary of performance for Consent 4065-3 boat ramp at Urenui	50
Table	e 6	Summary of performance for Consent 4183-2 riverbank protection at Urenui	51
Table	e 7	Summary of performance for Consent 5761-2 rock rip rap seawall at Urenui	51
Table	8 8	Summary of performance for Consent 6411-1 riverbank protection at Urenui	51
Table	9	Summary of performance for Consent 7007-2 rip-rap seawall at Urenui	52
Table	e 10	Summary of performance for Consent 4590-2 bridge over Onaero River	53
Table	e 11	Summary of performance for Consent 5035-1 seawall at Onaero Beach	53
Table	12	Summary of performance for Consent 4598-2 stormwater outlet, Waitara	54
Table	e 13	Summary of performance for Consent 4600-2 training works at Waitara	54
Table	14	Summary of performance for Consent 4900-2 stormwater outfall structure at Waitara	55
Table	e 15	Summary of performance for Consent 6525-1 stormwater outlet structure at Waitara	55
Table	e 16	Summary of performance for Consent 7255-1 boat ramp, jetty and pontoons at Waitara	56
Table	e 17	Summary of performance for Consent 5102-4 rock wall at Bell Block	57
Table	e 18	Summary of performance for Consent 4585-2 groyne at Waiwhakaiho	57

Table 19	Summary of performance for Consent 4603-2 footbridge at Waiwhakaiho	58
Table 20	Summary of performance for Consent 7442-1 Te Rewa Rewa Bridge	58
Table 21	Summary of performance for Consent 4523-1 seawall (East End to Te Henui Stream)	59
Table 22	Summary of performance for Consent 4586-2 boat ramp and rock protection at Fitzroy Beach	59
Table 23	Summary of performance for Consent 4587-2 rock groyne at Te Henui Stream mouth	60
Table 24	Summary of performance for Consent 4596-2 two stormwater outlet structures at Fitzroy a East End Beaches	ind 60
Table 25	Summary of performance for Consent 6096-1 stormwater outlet structure at East End	61
Table 26	Summary of performance for Consent 6242-1 rock rip rap at Te Henui	61
Table 27	Summary of performance for Consent 4322-2 outfall structure for diversion of Mangaotuk Stream	u 62
Table 28	Summary of performance for Consent 4592-2 outlet structure in Hongihongi Stream	63
Table 29	Summary of performance for Consent 4594-2 outlet structure Mangaotuku Stream	63
Table 30	Summary of performance for Consent 4595-3 Eliot Street outfall	64
Table 31	Summary of performance for Consent 4602-1 rock protection works along New Plymouth foreshore	64
Table 32	Summary of performance for Consent 5160-2 stormwater outfall structure on New Plymou foreshore	ith 65
Table 33	Summary of performance for Consent 5182-2 stormwater outfall structure on Ngamotu Beach	65
Table 34	Summary of performance for Consent 6553-1 boat ramp at Paritutu/Back Beach	65
Table 35	Summary of performance for Consent 4583-2 to erect, place and maintain rock boulder protection works, and to occupy coastal space at the mouth of the Oakura River	66
Table 36	Summary of performance for Consent 4584-2 boat ramp, foreshore protection works and other associated structures at Oakura	67
Table 37	Summary of performance for Consent 5223-3 stormwater outfall structure, including bould rip rap at Oakura	der 67
Table 38	Summary of performance for Consent 5412-3 boulder rip rap protection at Oakura Beach	67
Table 39	Summary of performance for Consent 5523-3 boulder rip rap protection around Wairau Stream, Oakura Beach	68
Table 40	Summary of performance for Consent 6270-1 rock rip rap protection in Oakura River estuary	68
	List of photos	
Photo 1	Rock groyne at Tongaporutu (May 2016)	4
Photo 2	Boat ramp at Tongaporutu (May 2016)	4

Photo 3	May 2015)	5
Photo 4	Sand push-up and dune restoration May 2014 and May 2015, major erosion June 2016, seawall extension May 2017	6
Photo 5	Urenui beach access and rip rap wall (May 2017)	7
Photo 6	Onaero Beach seawall and boat ramp (May 2017)	8
Photo 7	Eroding cliffs to the west of the seawall at Onaero (May 2017)	9
Photo 8	Remains of East Mole, Waitara River Mouth (May 2017)	10
Photo 9	Step access to Bell Block Beach (previous wooden steps July 2005 and current rock steps N 2017)	Лау 12
Photo 10	Waiwhakaiho groyne (May 2017)	12
Photo 11	Rip rap seawall in front of East End Surf Life Saving Club (May 2017)	14
Photo 12	The Te Henui groyne (April 2017)	15
Photo 13	New Plymouth coastal walkway with rip rap seawall protection (April 2016)	16
Photo 14	Stormwater outlet structure McNaughton Street, Waitara (June 2016)	23
Photo 15	Hongihongi Stream outlet structure (May 2017)	28
Photo 16	Undercut banks between groynes at Tongaporutu (May 2018)	33
Photo 17	Urenui boat ramp (May 2018)	33
Photo 18	Urenui Beach rip rap protection east seawall (May 2018)	34
Photo 19	Recovery from end effects at Urenui Beach (clockwise from top left May 2015, June 2016, 2017 and May 2018)	May 35
Photo 20	Urenui gabion basket (May 2018)	35
Photo 21	Onaero seawall repairs (May 2018)	36
Photo 22	Stormwater outlet structure downstream of Atkinson Street (May 2018)	36
Photo 23	The stormwater outlet by the Atkinson Street/East Quay intersection (May 2018)	37
Photo 24	Groynes at Waitara River Mouth (May 2018)	37
Photo 25	Bell Block seawall (Clockwise from top left; May 2016, May 2017 and May 2018)	38
Photo 26	Bell Block seawall (Clockwise from top left; May 2016, May 2017 and May 2018)	38
Photo 27	Waiwhakaiho groyne (May 2018)	39
Photo 28	Footbridge over the Waiwhakaiho River (May 2018)	39
Photo 29	Te Rewa Rewa bridge over the Waiwhakaiho River (May 2018)	40
Photo 30	Fitzroy Beach rock rip rap (clockwise from top left; May 2015, June 2016, May 2017 and M 2018)	ay 40
Photo 31	Rock rip rap and vegetated bank between the Fitzroy Surf Club and New Plymouth Board Riders Club	41
Photo 32	Fitzroy and East End stormwater outlets (permit 4596; May 2018)	41

Photo 33	Potential end effects at East End beach access (May 2018)	42
Photo 34	Scouring on true right bank of Te Henui river mouth (May 2018)	42
Photo 35	Mangaotuku Stream outlet before and after repair works (top; 8 Mar 2018, bottom; 9 Mar 2018)	43
Photo 36	The Bayly Road stormwater outfall on Ngamotu Beach (May 2018)	44
Photo 37	Hongihongi Stream outlet structure and rusted wire (May 2018)	44
Photo 38	Damaged access structure at Ngamotu Beach (May 2018)	44
Photo 39	Boat ramp at Back Beach (top left; May 2015, top right; April 2016, bottom; May 2018)	45
Photo 40	Oakura Beach change (clockwise from top left: June 2015, April 2016, May 2017, and May 2018).	46
Photo 41	Penguin tracks on Urenui Beach (May 2018)	47

1 Introduction

1.1 Compliance monitoring programme reports and the Resource Management Act 1991

1.1.1 Introduction

This report is the Annual Report for the period July 2017 to June 2018by the Taranaki Regional Council (the Council) on the monitoring programme associated with resource consents held by New Plymouth District Council (NPDC) relating to structures situated within the coastal marine area. The New Plymouth District covers an area of coast from the mouth of the Stony River just south of Okato, and extending some 100 km north to just south of the mouth of the Mokau River. NPDC administers various coastal reserves situated throughout the New Plymouth District.

This report covers the results and findings of the monitoring programme implemented by the Council in respect of the consents held by NPDC that relate to coastal structures. Comments regarding the condition of structures are based on consent requirements of the intended use of the structure. These comments are not to be regarded as an assessment of their structural integrity. This is the 12th report by the Council to cover the NPDC coastal permits for structures on the open coast and their effects.

1.1.2 Structure of this report

Section 1 of this report is a background section. It sets out general information about:

- consent compliance monitoring under the Resource Management Act (1991) (RMA) and the Council's obligations;
- the Council's approach to monitoring sites though annual programmes;
- the nature of the structures maintained by NPDC and their surrounding environments;
- · the resource consents held by NPDC;
- the nature of the monitoring programme in place for the period under review; and

Section 2 presents the results of monitoring during the period under review, including scientific and technical data

Section 3 discusses the results, their interpretations, and their significance for the environment.

Section 4 presents recommendations to be implemented in the 2018-2019 monitoring year.

A glossary of common abbreviations and scientific terms, and a bibliography, are presented at the end of the report.

1.1.3 The Resource Management Act 1991 and monitoring

The RMA primarily addresses environmental 'effects' which are defined as positive or adverse, temporary or permanent, past, present or future, or cumulative. Effects may arise in relation to:

- a. the neighbourhood or the wider community around a discharger, and may include cultural and socio-economic effects;
- b. physical effects on the locality, including landscape, amenity and visual effects;
- c. ecosystems, including effects on plants, animals, or habitats, whether aquatic or terrestrial;
- d. natural and physical resources having special significance (for example recreational, cultural, or aesthetic);

e. risks to the neighbourhood or environment.

In drafting and reviewing conditions on discharge permits, and in implementing monitoring programmes, the Council is recognising the comprehensive meaning of 'effects' inasmuch as is appropriate for each activity. Monitoring programmes are not only based on existing permit conditions, but also on the obligations of the RMA to assess the effects of the exercise of consents. In accordance with Section 35 of the RMA, the Council undertakes compliance monitoring for consents and rules in regional plans, and maintains an overview of the performance of resource users and consent holders. Compliance monitoring, including both activity and impact monitoring, enables the Council to continually re-evaluate its approach and that of consent holders to resource management and, ultimately, through the refinement of methods and considered responsible resource utilisation, to move closer to achieving sustainable development of the region's resources.

1.1.4 Evaluation of environmental performance

Besides discussing the various details of the performance and extent of compliance by the consent holder during the period under review, this report also assigns a rating as to NPDC's environmental and administrative performance.

Environmental performance is concerned with <u>actual or likely effects</u> on the receiving environment from the activities during the monitoring year. Administrative performance is concerned with NPDC's approach to demonstrating consent compliance <u>in site operations and management</u> including the timely provision of information to Council (such as contingency plans and water take data) in accordance with consent conditions.

Events that were beyond the control of the consent holder <u>and</u> unforeseeable (that is a defence under the provisions of the RMA can be established) may be excluded with regard to the performance rating applied. For example loss of data due to a flood destroying deployed field equipment.

The categories used by the Council for this monitoring period, and their interpretation, are as follows:

Environmental Performance

High No or inconsequential (short-term duration, less than minor in severity) breaches of consent or regional plan parameters resulting from the activity; no adverse effects of significance noted or likely in the receiving environment. The Council did not record any verified unauthorised incidents involving significant environmental impacts and was not obliged to issue any abatement notices or infringement notices in relation to such impacts.

Good Likely or actual adverse effects of activities on the receiving environment were negligible or minor at most. There were some such issues noted during monitoring, from self reports, or in response to unauthorised incident reports, but these items were not critical, and follow-up inspections showed they have been dealt with. These minor issues were resolved positively, co-operatively, and quickly. The Council was not obliged to issue any abatement notices or infringement notices in relation to the minor non-compliant effects; however abatement notices may have been issued to mitigate an identified potential for an environmental effect to occur.

For example:

- High suspended solid values recorded in discharge samples, however the discharge was to land or to receiving waters that were in high flow at the time;
- Strong odour beyond boundary but no residential properties or other recipient nearby.

Improvement required Likely or actual adverse effects of activities on the receiving environment were more than minor, but not substantial. There were some issues noted during monitoring, from self

reports, or in response to unauthorised incident reports. Cumulative adverse effects of a persistent minor non-compliant activity could elevate a minor issue to this level. Abatement notices and infringement notices may have been issued in respect of effects.

Poor Likely or actual adverse effects of activities on the receiving environment were significant. There were some items noted during monitoring, from self reports, or in response to unauthorised incident reports. Cumulative adverse effects of a persistent moderate non-compliant activity could elevate an 'improvement required' issue to this level. Typically there were grounds for either a prosecution or an infringement notice in respect of effects.

Administrative performance

- **High** The administrative requirements of the resource consents were met, or any failure to do this had trivial consequences and were addressed promptly and co-operatively.
- **Good** Perhaps some administrative requirements of the resource consents were not met at a particular time, however this was addressed without repeated interventions from the Council staff. Alternatively adequate reason was provided for matters such as the no or late provision of information, interpretation of 'best practical option' for avoiding potential effects, etc.
- **Improvement required** Repeated interventions to meet the administrative requirements of the resource consents were made by Council staff. These matters took some time to resolve, or remained unresolved at the end of the period under review. The Council may have issued an abatement notice to attain compliance.

Poor Material failings to meet the administrative requirements of the resource consents. Significant intervention by the Council was required. Typically there were grounds for an infringement notice.

For reference, in the 2017-2018 year, consent holders were found to achieve a high level of environmental performance and compliance for 76% of the consents monitored through the Taranaki tailored monitoring programmes, while for another 20% of the consents, a good level of environmental performance and compliance was achieved.

1.2 Beach overview and history

1.2.1 Tongaporutu

Tongaporutu is situated in northern Taranaki, and is a small estuary of around 40 hectares relatively unmodified and containing extensive mudflats. A small settlement, consisting mainly of holiday baches, is located on the true left bank of the estuary. There are various seawalls protecting the baches. Coastal permits for these are held by the bach owners. The Department of Conservation and NPDC are responsible for administering the land surrounding the estuary.

The area is valued as a highly scenic area, with a regionally significant coastal landscape. Various recreational activities including water skiing, white baiting, and floundering are undertaken on the estuary.

There are two sections of gabion basket seawall and four groynes situated on the true left bank of the Tongaporutu River, within the coastal marine area of the Tongaporutu Estuary (Photo 1). The two sections of gabion basket seawall have been in existence for many years, and essentially protect the adjacent land from inundation, flooding, and erosion. While it is recognised that the four groynes affect long-shore sediment movement within the estuary, most of the associated environmental change with respect to the foreshore is considered to have already occurred. The future management decisions regarding the groynes and their potential effects needs to be cognisant of the two high pressure gas pipelines immediately downstream of the groynes.

A public boat ramp has been in existence on the true left bank of the lower Tongaporutu River estuary for many years. The boat ramp is an approximately 4 m wide concrete ramp which stretches from above the high tide mark down into the low tide channel (Photo 2). The boat ramp is extensively used by the public and provides a safe and readily accessible means of launching craft into the river.



Photo 1 Rock groyne at Tongaporutu (May 2016)



Photo 2 Boat ramp at Tongaporutu (May 2016)

1.2.3 Urenui

Urenui Beach is a mixed sand and cobble beach situated between two papa headlands on the North Taranaki coast (Photo 3). The Urenui River is situated at the western end of Urenui Beach, flowing between the beach and the western headland. Depending on river conditions the Urenui River can flow straight out adjacent to the western headland, slightly to the northeast, or at times flow almost parallel with the Urenui Beach foreshore. An extensive wave cut platform, armoured with cobbles and visible at low tide, tapers away from the western headland to the east, ending at about midway along the beach.

The adjacent land used to be Crown owned Recreation Reserve administered by NPDC. This reserve was vested in Ngati Mutunga with their treaty settlement. The eastern end of the reserve is utilised by the Urenui Golf Club. The backshore in this area was formerly characterised by a low lying silt/mud bank with fossilised tree stumps overlain with sand and soil deposits The western end is utilised as public space, for camping, and by private bach owners (on leased land). The backshore in this area has been historically modified including the flattening and capping of fore-dunes with soil and the planting of grass, flax, shrubs, and trees, consistent with the use of the area as a recreation reserve, but inconsistent with the management and protection of a healthy vegetated foredune.

NPDC conducted on-going public consultation for a number of years regarding coastal erosion at Urenui Beach. NPDC commissioned a report by Dr. J Gibb, (1997) entitled "Strategic options for the sustainable management of coastal erosion along Urenui Beach, New Plymouth District". Subsequently, a range of measures have been adopted in an attempt to manage the coastal erosion issue at Urenui.



Photo 3 Urenui Beach cliff erosion (Clockwise from top left - August 2009, December 2012, June 2013, May 2015)

Following a notified consent process NPDC were granted a coastal permit in August 2001 to build a 295 m boulder rock rip rap seawall in the coastal marine area on the eastern end of the Urenui Beach foreshore for coastal erosion protection purposes (Photo 5). Construction began in September 2001 and was completed in December 2001.



Photo 4 Sand push-up and dune restoration May 2014 and May 2015, major erosion June 2016, seawall extension May 2017

A permit for a further 311 m of rock rip rap seawall to the west of the existing Urenui seawall was granted in September 2007. However, only 151 m of the seawall was constructed during 2008. Coastal permit 7007-2

was granted in September 2016 to construct a low level seawall structure to the west of the existing seawall. Construction of this protection structure commenced in November 2016 and was completed in March 2017.

An active program of sand push-ups has been applied to remedy the effects of coastal erosion of the foredunes. Dune restoration at Urenui has consisted of a combination of the sand-push-ups and planting of sand binding species seaward of the erosion scarp (Photo 4).



Photo 5 Urenui beach access and rip rap wall (May 2017)

1.2.4 Onaero

Onaero Beach is also a mixed sand and cobble beach situated between two papa headlands on the North Taranaki coast. The seawall is bounded on the east by papa cliffs with limited beach at low tide, with little to no beach present at high tide. The eastern end of the seawall protects private property containing a residential dwelling. The central section protects road reserve, again with limited beach at low tide, and little to no beach present at high tide. The western section predominantly protects a NPDC reserve around the middle headland. The seawall then ties into papa cliffs at its western end. These papa cliffs extend down about 300 m to the western headland. Differential erosion along this section is directly related to the variations in the top height of the papa layer. The western end of Onaero Beach beyond the seawall is characterised by a predominantly sandy beach backed by a cobble berm against the coastal cliff. This area is backed by NPDC owned Recreation Reserve, set up as a coastal hazard zone in recognition of the historical erosion rates within this area at the time of subdivision in the 1970's.



Photo 6 Onaero Beach seawall and boat ramp (May 2017)

Historical adhoc coastal erosion protection measures, including power poles, bridge abutments, timber, steel and broken concrete had been previously licensed by the Harbours Act (1950) Approval 0053PLAN.

In 1996 NPDC applied for a change to a consent condition relating to the Harbours Act (1950) Approval 0053PLAN, to authorise the reconstruction of the seawall by the removal of the concrete, timber and steel, and replacement with boulder rip rap. Subsequently, on 12 September 1996 NPDC was granted coastal permit **5035** to place and maintain a boulder rock revetment seawall of approximately 220 m length at Onaero Beach for coastal erosion protection purposes (Photo 6). The seawall was reconstructed in the following months. Due to continued erosion at the base of the ramp, the boat ramp was extended a further 5-7 m in December 1997.

The eastern end of the seawall which protects private property at 30 Onaero Beach Road is licensed by coastal permit **4986** which was transferred to private ownership in 2004 and is considered in a separate report.

In July 2001 concern was raised by locals, through NPDC, regarding erosion of the reserve situated to the west of the seawall (Photo 7). In this regard it was noted that the reserve was specially set aside as a Coastal Hazard Zone at the time of the subdivision.



Photo 7 Eroding cliffs to the west of the seawall at Onaero (May 2017)

1.2.5 Waitara

The Waitara River supplies a bed load of sand, gravel and boulders derived from the Egmont Volcanic Zone to nourish the coast (Gibb, 1996a). The area adjacent to the river mouth is aligned west to east and is composed of boulders, gravel and sand overlaying an eroding, wave-cut platform from a Pleistocene volcanic lahar. The Waitara River splits the beach into Waitara East Beach and Waitara West Beach. West Beach is backed by Former Harbour Board land, now endowment land currently vested in NPDC. The mixed sand and cobble beach is backed by a low coastal scarp covered in grass. East Beach is backed by NPDC Recreation Reserve and the Rahotu Block. The mixed sand and cobble beach is backed by a cobble bank that merges into grassed areas.

Historical use of the Waitara River as a port is evident due to the historical groynes situated at the mouth (Photo 8). Tonkin and Taylor (2001) provide a history of the training walls, in brief:

1885: Mouth confined to 70 m width between East and West Moles built of concrete;

Floods during 1965, 1967 and 1971 demolished parts of the East Mole, resulting in a 110 m long section being replaced with a half tide wall;

A massive flood in 1990 further damaged the East Mole, partly demolishing the half-tide wall and inner concrete blocks. By 1996, only 60 m of the concrete blocks comprising the outer detached East Mole remained;

The West Mole has remained essentially intact (some outer blocks have tilted as a result of scour in the 1930's and 1950's but have remained *in situ*).



Photo 8 Remains of East Mole, Waitara River Mouth (May 2017)

Coastal permit **4600** was granted in July 1995 to NPDC to erect, place and maintain the existing training works (including the 1994 emergency works on the true right bank), situated within the coastal marine area at the mouth of the Waitara River (Photo 8).

In August 1995 NPDC applied for a change to consent conditions of coastal permit 4600 to provide for the upstream extension of the existing protection works on the true right bank. This change was granted in September 1995 for coastal permit 4600 to place and maintain the existing training works (including the 1994 emergency works and upstream protection works on the true right bank), situated within the coastal marine area at the mouth of the Waitara River.

In 1996 NPDC commissioned Dr J Gibb, to produce a report entitled "Strategic options for the training moles at the Waitara River Mouth, Tai Haururu, New Plymouth District". Gibb (1996a) recommended to NPDC that the function of the moles be changed to groynes to stabilise erosion.

Following the Gibb (1996a) report, in May 1997 NPDC applied for a change to consent conditions of coastal permit 4600 to provide for the reconstruction of the upstream true left bank and the tip of the western groyne. This change was granted in May 1997 for coastal permit 4600 to erect, place and maintain the existing training works and associated structures (including the 1994 emergency works), the upstream protection work extension on the true right bank, the reconstruction of the true left bank immediately upstream of the concrete wall, and the reconstruction of the tip of the western groyne situated within the coastal marine area at the mouth of the Waitara River. This work was completed in June 1997.

Also, in April 1997 NPDC applied for a change to consent conditions of coastal permit 4600 to provide for the construction of a new 77 m groyne on the eastern bank. This change was granted in July 1997 for coastal permit 4600 to erect, place and maintain the existing training works and associated structures (including a new groyne of approximately 77 m in length on the true right bank) situated within the coastal marine area at the mouth of the Waitara River. This work was initiated in September and completed in October 1997. This groyne is located approximately 100 m southeast of the former East Mole, resulting in a wider river channel.

In September 1997 part of the consent relating to protection work on the true left bank upstream of the solid concrete wall was transferred to the Council.

It is noted that beach profiles were set up on both east and west beach, and monitored by way of survey on regular occasions. A report (Gibb, 1999) on the performance of the groynes was forwarded to Council in January 2000. The report assessed profile changes between February 1997 and November 1999. East Beach had accreted significantly since the construction of the new groyne. West Beach had also accreted and was considered to have reached full capacity about the end of 1998. It was also noted that the river bar had a height of 2.8 m above MLWS with a volume of about 55,000 m³.

Gibb (1999) considered that the bar had accreted about 5,000 m³ per month during 1999. It was noted that the bar could last for anywhere between 1 to 14 years depending on when it was destroyed by the next major flood event. Gibb (1999) also considered that the remains of the eastern mole were a navigation hazard and served no useful function. Gibb (1999) therefore recommended that the remains of the eastern mole should be removed.

A new coastal permit was granted in place of consent 4597 to enable upgrades to the boat ramp and jetty. Consent 4597 expired on 1 June 2009.

1.2.6 Bell Block

Bell Block is a coastal settlement situated between New Plymouth and Waitara. The beach is composed of mixed sand and cobbles, and occasionally exposed rock from the wave cut platform. Residential developments along Wanaka Terrace off Mangati Road, and Tiromoana Crescent off Wills Road, are very close to the coast. Concerns regarding erosion in the late 1970's/early 1980's resulted in the construction of a boulder rock rip rap seawall under the then *Harbours Act 1950*.

The area has a long history of gradual erosion, with the shoreline at the Bell Bock Recreational Reserve between Mangati and Wills Streets being marked by a 2 to 2.5 m erosion scarp prior to the construction of protection works.

In 1989 the existing Bell Block seawall was extended to the northeast by 200 m to a total length of about 640 m. The extension was subject to plan approval by the Minister of Conservation pursuant to Section 178 of the *Harbours Act 1950*.

The extension stopped approximately 50 m from the boundary to the property of Mr Terry McLean. Mr McLean objected to the proposed extension as he believed it would lead to the accelerated erosion of his property. Subsequently, the occurrence of accelerated erosion on the McLean property has been the subject of much debate, and the focus of two independent reports (by Lumsden, 1993 and 1995, Coastal Engineering Consultant for NPDC).

NPDC subsequently reached agreement with Mr McLean with respect to his concerns. NPDC agreed to pay Mr McLean an undisclosed sum for the property. NPDC then applied to Council to change the conditions of the coastal permit to recognise that the matter had been settled. Coastal permit **5102** was subsequently granted to NPDC on 11 July 1997.

In June 2004, NPDC was granted a change to the conditions of coastal permit 5102 in order to extend the seawall by about 70 m to the east. The existing seawall had a length of about 640 m, but stopped about 50 m short of the eastern edge of Wills Road. Erosion to the east of the existing seawall had reached a point whereby there was a real potential to undermine and erode the formed section of Wills Road and also part of Tiromoana Crescent. The least distance to the edge of the seal as at the time of the application was 6 m.

In May 2005, a further change to consent conditions was granted to allow a 30 m extension to the rock protection structure at Bell Block, to the west and into the mouth of the Mangati Stream. Erosion was occurring down the southern end of the beach as the existing wall did not provide protection this far along.

Larger rocks were placed to form a rock step access to replace the existing wooden steps that were used for public access to the beach (Photo 9). NPDC built a protection structure up the stream as far as the gabion retaining wall on the true right bank for the Mangati Stream. Consent 5102-2 expired in June 2008 and this was replaced by 5102-3 in May 2008.

Currently, the NPDC seawall extends to the eastern edge of the Wills Road reserve, with a private seawall extending a further 200 m to the east.



Photo 9 Step access to Bell Block Beach (previous wooden steps July 2005 and current rock steps May 2017)

1.2.7 Waiwhakaiho

The Waiwhakaiho groyne is situated on the true left bank of the Waiwhakaiho River. The groyne was originally constructed of timber in 1973, with 50 m of the structure covered in boulders in 1977, and a further 50 m covered in 1978, with rock rip rap being more recently extended upstream on the true left bank. The groyne has a dual purpose in training the mouth of the Waiwhakaiho River and stabilising the adjacent beach to the west.

In June 1994 the Waiwhakaiho groyne was licensed by coastal permit **4585** under the RMA (Photo 10). In 1996 the tip of the groyne was reconstructed following its collapse. At this time it was noted that while the exact length of the groyne was not certain, the length should not exceed 100 m.

The Tonkin and Taylor report (2001) noted that the groyne had trapped a large volume of sand material on Fitzroy Beach on the up-drift side of the structure, with a probable corresponding sediment starvation and possible accelerated erosion on the northeast side of the river. However, Tonkin and Taylor also noted that the up-drift fillet on Fitzroy Beach created by the groyne may be nearly full, with the beach extending the full length of the structure. Hence, if there are no alterations to the groyne, higher volumes of sediment are likely to bypass the structure in the future, resulting in a higher rate of supply to the beach to the northeast and a corresponding reduction in erosion potential.



Photo 10 Waiwhakaiho groyne (May 2017)

A pedestrian bridge was constructed over a tidal inlet of the Waiwhakaiho River estuary in the 1960's. The bridge is approximately 20 m long, supported by concrete abutments and has associated rock rip rap protections works. The tidal inlet was created in 1964 as part of an upgrade to the water system for Farmers Fertiliser Limited (now Ravensdown). The bridge was part of the water intake system, with barriers placed between the bridge supports to act as a dam. Extraction of water from this site is no longer occurring and is now used for public recreation. This foot bridge had extensive maintenance and refurbishment completed during the same period as construction of the new large Te Rewarewa Footbridge (consent **7442-1**). The Te Rewarewa Footbridge was consented on 13 March 2009 in order to provide access for an extension to the coastal walkway. Construction of this bridge and extension of the walkway was conducted during 2009 and 2010.

1.2.8 Fitzroy to Te Henui

Fitzroy/East End Beach comprises of a thin veneer of fine iron-sand overlying a cobble, wave-cut platform which extends 1,600 m between the Te Henui Stream in the west and the Waiwhakaiho River in the east.

Sediment trapping and dredging at Port Taranaki have previously starved these beaches of sediment over the last century resulting in erosion of the beach. Numerous beach re-nourishment and inshore dumping of dredge material trials have been undertaken at Fitzroy and East End over the past 30 years in an attempt to maintain sand levels and prevent erosion (see Tonkin and Taylor, 2001 for further details).

Between Waiwhakaiho and Fitzroy the foreshore is backed by vegetated dunes. NPDC continues to undertake a proactive role in the management of the dune system including appropriate dune plantings.

While this stretch of beach is mostly backed by sand dunes, various structures also exist: two groynes (at the mouths of the Te Henui and Waiwhakaiho); boulder toe protection and a concrete access ramp at Fitzroy; a 355 m boulder rip rap seawall and concrete access ramp at East End; and three stormwater outlets.

Fitzroy

Consent for a 450 mm diameter stormwater outlet pipe situated approximately 50 m to the northeast of Fitzroy boat ramp (permit **6226**) was surrendered in November 2007 (and hence not subject to this report). The original outlet pipe was replaced by three 250 mm diameter pipes in November 2003, as authorised by permit **4596**. The stormwater outlet discharges stormwater runoff from the Fitzroy Motor Camp and car parking area.

Coastal permit **4586** licenses a concrete boat ramp and boulder toe protection, immediately in front of the Fitzroy Surf Life Saving Club, which has club rooms positioned on top of the foredune. Following Cyclone Drena in January 1997, maintenance in the form of rock and sand placement at the toe of the Fitzroy concrete access ramp was undertaken to reinstate access. In December 1997 a concrete toe was laid on the boat ramp, boulders which had rolled down the beach were repositioned, and some broken concrete between the boulders and the ramp was removed. In July 1999, clay was placed at the toe of the ramp to reinstate access, boulders were repositioned, and an additional 20 tonnes of boulders were placed in the boulder toe protection structure.

A modified dune field extends between Fitzroy and East End.

East End

There is a concrete boat ramp and rock riprap seawall in front the East End Surf Life Saving Club. This was built before 1930, with additions made in 1954 and boulder armour placed in 1980 (Tonkin and Taylor 2001). In 1994 NPDC applied for a coastal permit to construct a boulder rock rip rap seawall extending from East End to the mouth of the Te Henui Stream a distance of about 290 m (Photo 11). Following a notified consent process coastal permit **4523** was granted in November 1994. An application for a change to

consent conditions of coastal permit 4523 to provide for a variation in the cross-sectional design was granted in May 1995. The seawall was subsequently constructed in June/July 1995. It is noted that surveys of beach profiles prior to construction (January 1995) were forwarded to Council in July 1995. In accordance with the requirements of special condition 3 of coastal permit 4523, four beach profiles were set up and surveyed in August 1995 for monitoring purposes.

Tonkin and Taylor (2001) noted that there was general instability along the dune face over the total length of the beach, and as such it was difficult to determine if instability in the dune face at the end of both the seawalls was caused by the revetments, or one or more of various other factors, such as the Te Henui groyne, Port bypass, and various beach re-nourishments. Tonkin and Taylor (2001) considered that the East End revetment has sufficient size to cause wave reflection and refraction in storm events, and therefore could result in potential "end effects". Due to the low and piecemeal nature of the Fitzroy revetment, Tonkin and Taylor considered that this structure would have only limited effect on coastal processes.

Changes to consent 4523 were granted in May 2005. These changes allowed an extension of the seawall from 290 m to 355 m.



Photo 11 Rip rap seawall in front of East End Surf Life Saving Club (May 2017)

It is also noted that two stormwater outlets (originally licensed as existing structures by coastal permit **4596**) were incorporated into the constructed seawall. These were a 600 mm diameter pipe situated about midway between East End and the mouth of the Te Henui Stream, and a 1,050 mm diameter pipe and associated boulders situated at the north-eastern end of the seawall (permit **6096**).

Following Cyclone Drena in January 1997 maintenance in the form of rock and sand placement at the toe of the East End concrete access ramp was undertaken to reinstate access.

In January 1999 NPDC undertook modifications to the East End seawall by providing an access ramp at the eastern end (Photo 11) and altering the adjacent stormwater outlet. At the request of the Council a plan showing the modifications was provided in April 1999. Coastal permit **4843** was surrendered on 13 October 2004.

Te Henui

The Te Henui groyne (Photo 12) was licensed as an existing structure in June 1994 by way of coastal permit **4587**. The groyne structure was built in 1979, is located on the true left bank of the Te Henui Stream, and extends at an oblique angle (about 20 degrees of perpendicular toward the northeast).

A small sandy beach exists to the west of the Te Henui groyne in an area commonly known as Boulder Bay. This beach is backed by a vertical concrete wall and boulder rock rip rap armouring. This protection represents the start of the New Plymouth seawall protection licensed by coastal permit **4602**.

Coastal permit **6242** allows for gabion basket and rock rip rap protection on the true right bank within the coastal marine area of the Te Henui Stream. This consent was granted in January 2004.



Photo 12 The Te Henui groyne (April 2017)

1.2.9 New Plymouth City

The city of New Plymouth lies along a section of coastline consisting of intertidal platform reefs, giving the appearance of a number of small finger reefs between patches of boulders and cobbles. Sand is limited to small patches on the platform and along the foreshore (Tonkin and Taylor, 2001). There is an almost continuous seawall from the mouth of the Te Henui Stream through to the Lee Breakwater, a distance of some 3.5 km. This length of seawall was constructed on an adhoc basis throughout the 20th century.

The existing New Plymouth seawall was licensed under the RMA by coastal permit **4602** granted in May 1995 (Photo 13). The issue of this coastal permit also authorised the tidying up and laying of rock rip rap over a distance of about 160 m adjacent to the Bunnings Warehouse building that is between Pari Street and Liardet Street. This work was conducted in October/November 1995. It is also noted that there is a gap of about 250 m between Kawaroa Park and Belt Road.

Following Cyclone Drena (January 1997), maintenance was conducted in March 1997 in front of the carpark to the east of Kawaroa. This consisted of reinstatement and topping-up of boulder rock rip rap protection. In December 1997 maintenance work was conducted between Queen Street and the mouth of the Te Henui Stream. This work included the repositioning and topping up of boulders at 13 designated sites to cover exposed sections of the old concrete structure and to reform a 2:1 seaward slope. The work involved an additional 1,160 tonnes of boulders. Maintenance under Rule C1.1 of the Regional Coastal Plan for Taranaki (RCP) is permitted provided that the size of the structure does not increase beyond its original size. No plans were held regarding the size of the existing structure. Therefore, as a result of this maintenance it was determined that a survey of the existing structure should be undertaken to act as a record of the structure's dimensions.

In March 1998 part of coastal permit 4602, being the section from the eastern Kawaroa carpark through to the Tasman Prospect Reserve (near Queen Street), was transferred to Tranz Rail (authorised by coastal permit **5305**). Part of this section was subsequently reconstructed as maintenance under Rule C1.1 of the RCP.

In April 1998 NPDC forwarded initial concept plans to upgrade the New Plymouth seawall. This was followed up in April 1999 with finalised plans, which were deemed to fit within the requirements of Rule C1.1 of the RCP and therefore be classified as permitted. The key factors in making this decision was that it would not extend further seaward than the position of the toe of the existing seawall and that it represented a significant tidy up and improvement to the condition of the existing structure.

In May 1999 repositioning and additional rock top-up was conducted in several areas between the Te Henui Stream and Queen Street. An additional 718 tonnes of rock was placed in some 20 locations. It was also noted that steel had surfaced in some areas and that this was to be removed at the time of the works.

Details of further upgrade work were forwarded by NPDC in September 1999 and was again deemed to be permitted under Rule C1.1 of the RCP. In January 2001 Council confirmed that Stage 3 of the New Plymouth seawall upgrade was also considered to meet the requirements of Rule C1.1 of the RCP.

In July 2001 the Council confirmed that NPDC proposed upgrades to the section of seawall between the Lee Breakwater and Belt Road would also be deemed as a permitted activity pursuant to Rule C1.1 of the RCP, provided the upgraded structure essentially remained within the general footprint of the existing structure. It was also recommended that the written agreement of Port Taranaki should be obtained.



Photo 13 New Plymouth coastal walkway with rip rap seawall protection (April 2016)

1.2.10 Paritutu/Back Beach

Paritutu, or 'Back Beach' as it is more commonly known, is situated on the western edge of New Plymouth City and the Sugar Loaf Island Marine Park. The beach is formed by sands deposited over eroded volcanic basement rock and wedged up against coastal cliffs, thereby limiting the beach width at high tide. The sand beach extends from the base of Paritutu through to the western end of the Omata Tank Farm. The area represents a dramatic contrast of natural beauty (Centennial Park Reserve, Paritutu, and the Sugar Loaf Islands) and industry (Omata Tank Farm, high voltage transmission lines, Dow Agro Sciences, and the power

station chimney). The beach is popular with surfers, para-gliders, the general public (for walking, and swimming) and kite-boarders.

A coastal permit was granted in February 2005 so that maintenance on an existing boat ramp adjacent to the bottom carpark could be undertaken. This involved repairing the eroded ramp, adding an extra concrete pad at the top of the ramp, and placing round rocks for access to the beach off the ramp. It was also anticipated that periodic sand push ups to the front edge of the ramp would be an ongoing requirement.

1.2.11 Oakura

Oakura Beach is situated at a small coastal settlement about 8 km southwest of New Plymouth. Extending the length of the township, the wide sandy beach is approximately 2 km long, backed by small dunes. The beach comprises of a thin veneer of sand overlying an intertidal boulder platform. Offshore there are cobble and boulder reefs. NPDC administers the esplanade reserves along the beach.

Oakura Beach is used extensively for recreational purposes, including walking, running, horse riding, camping, fishing, and water sports such as swimming, surfing, and windsurfing.

There are ongoing issues with coastal erosion at this beach, exacerbated by the close proximity of houses to the beach on the seaward side of Messenger Terrace. As a consequence there is a piecemeal pattern of rock revetments along the beach, as land owners have tried to protect their properties. These revetments are all constructed to different design criteria, displaying different degrees of adequacy in fulfilling their protection functions. The seawalls located in front of the private properties on the seaward side of Messenger Terrace are private structures with coastal permits held by the property owners. NPDC has a coastal permit for rock rip rap along the public areas of the beach.

1.3 Resource consents

1.3.1 Coastal permits

Section 12 of the RMA stipulates that no person may erect, reconstruct, place, alter, extend, remove or demolish any structure or any part of a structure that is fixed in, on, under, or over any foreshore or seabed, unless the activity is expressly allowed for by a resource consent or a rule in a regional plan, or it falls within some particular categories set out in Section 12.

Table 1 provides a summary of coastal permits held by NPDC relating to coastal structures throughout the New Plymouth District.

Ta	ible	1		Summary	ot	coast	al s	struc	ture	permits	held	by NPDC	
----	------	---	--	---------	----	-------	------	-------	------	---------	------	---------	--

Consent Number	Sub-type	Location	Purpose	Expiry Date	Document reference
4004-3	Boat ramp	Tongaporutu River Estuary	Boat ramp – use and maintain	1/6/2027	604955
4019-2	Protection	Urenui River Estuary	Riverbank protection works	1/6/2021	12027
4065-3	Boat ramp	Urenui River Estuary	Boat ramp – use and maintain	1/6/2027	604889
4183-2	Protection	Urenui River Estuary	Riverbank protection works	1/6/2021	12621
4322-2	Outlet structure	Mangaotuku Stream	Flood control purposes	1/6/2026	434624
4523-1	Protection	East End Beach	Erect and maintain a rockwall	1/6/2025	13474 13475

Consent Number	Sub-type	Location	Purpose	Expiry Date	Document reference
4583-2	Protection	tection Oakura River Estuary Erect, place and maintain rock boulder protection works, and to occupy coastal space		1/6/2026	456862
4584-2	Protection	Oakura Beach	Erect and maintain a boat ramp, foreshore protection works and other associated structures	1/6/2025	457022
4585-2	Protection	Waiwhakaiho River Mouth	Rock groyne – erect and maintain.	1/6/2026	456929
4586-2	Protection	Fitzroy Beach	Erect and maintain a boat ramp, protection works and occupy coastal space	1/6/2026	456221
4587-2	Protection	Te Henui Stream Mouth	Rock groyne – erect and maintain	1/6/2026	456963
4588-3*	Outfall	Aquatic Centre New Plymouth	Occupy coastal marine area with a discharge pipe	1/6/2032	1384785
4590-2	Bridge	Onaero River Estuary	Bridge – use and maintain	1/6/2027	604990
4592-2	Outlet structure	Hongihongi Stream	Erect, place and maintain an outlet structure	1/6/2026	434699
4593-3*	Outfall	New Plymouth WWTP	Occupy coastal marine area with a marine outfall	1/6/2041	1401714
4594-2	Outlet structure	Mangaotuku Stream	Erect, place and maintain an outlet structure	1/6/2026	462960
4595-3	Outfall	Eliot Street Coastal Area	Occupy coastal marine area with a marine outfall	1/6/2032	1401778
4596-2	Outlet structure	East End and Fitzroy Beach	Erect, place and maintain 2 stormwater outlet structures	1/6/2026	466519
4598-2	Outlet structure	Waitara River Estuary	Use and maintain stormwater outlet	1/6/2027	605548
4599-2	Outfall	Waitara WWTP	Occupy coastal marine area with a marine outfall	1/6/2021	348992
4600-2	Protection	Waitara River	Use and maintain training walls	1/6/2027	381922
4602-1	Protection	New Plymouth Foreshore	Place and maintain rock protection works, rock revetment and stormwater outlet structures	1/6/2025	13765
4603-2	Bridge	Waiwhakaiho River Estuary	Erect, place and maintain a concrete foot bridge	1/6/2026	431738
4818-2	Protection	Tongaporutu Estuary	Use and maintain four groynes and rip rap	1/6/2027	605128
4900-2	Outlet	Waitara River Estuary	Use and maintain stormwater outfall	1/6/2027	606051
5035-1	Protection	Onaero Beach	Place and maintain boulder rock seawall	1/6/2026	864471
5102-4	Protection	Bell Block	Erect, place and maintain boulder rock seawall	1/6/2026	466086
5160-2	Outfall	New Plymouth Foreshore	Occupy coastal marine area with a stormwater outfall	1/6/2025	1401856
5182-2	Outfall	Ngamotu Beach	Occupy coastal marine area with a stormwater outfall	1/6/2032	1398343
5223-3	Protection	Oakura Beach	Occupy coastal marine area with a stormwater outfall and boulder rip rap minor toe protection	1/6/2048	1401929
5412-3	Protection	Oakura Beach	Occupy coastal marine area with a boulder rip rap	1/6/2048	1419440

Consent Number	Sub-type	Location	Purpose	Expiry Date	Document reference
5523-3	Protection	Wairau Stream, Oakura Beach	Occupy coastal marine area with a boulder rip rap	1/6/2048	1402104
5761-2	Protection	Urenui Beach Foreshore	Maintain boulder rock rip rap seawall	1/6/2050	1749570
5834-1*	Pipeline	Waiwhakaiho and Te Henui, New Plymouth	Erect sewage pipeline	1/6/2025	18611
6096-1	Outlet structure	East End Beach	Erect, place and maintain stormwater outlet structure	1/6/2021	20287
6242-1	Protection	Te Henui Stream Estuary	Erect, place and maintain gabion basket and rock rip rap protection	1/6/2020	21107
6270-1	Protection	Oakura River Estuary	Erect, place and maintain rock rip rap boulder protection	1/6/2020	21341
6411-1	Protection	Urenui River Estuary	Erect, place and maintain gabion basket and rock rip rap protection	1/6/2020	22276
6525-1	Other	Waitara River	Erect, place and maintain stormwater outlet structure	1/6/2021	23250
6553-1	Boat ramp	Paritutu/Back Beach	Erect, place and maintain existing boat ramp	1/6/2020	23434
7007-2	Protection	Urenui Beach	Erect, place and maintain a rock rip rap seawall	1/6/2033	1749580
7255-1	Boat ramp	Waitara River	Remove a boat ramp, to erect and maintain an upgraded boat ramp, jetties and pontoons	1/6/2027	428710
7442-1	Bridge	Waiwhakaiho River	Erect, place and maintain a footbridge	1/6/2026	569590
7649-1	Protection	Waiwhakaiho River	Erect, place and maintain rip rap seawall	1/6/2026	1479572
7718-1	Outlet	Waitara River	Install, use and maintain outlet structure	1/6/2027	834943
9287-1	Protection	Onaero River	Place and maintain rock groynes	1/6/2027	1069806
9328-1	Protection	Waitara River	Erect boulder wall	1/6/2027	1269067

^{*}Monitoring of consent covered in another report

Tongaporutu

NPDC held coastal permit **4004-2** to erect, place and maintain a boat ramp on the true left bank of the Tongaporutu River estuary within the coastal marine area.

This permit was issued by the Council on 29 November 1994 and was due to expire on 1 June 2009. This was replaced by coastal permit **4004-3**, to use and maintain a boat ramp on the true left bank of the Tongaporutu River estuary and to occupy the related coastal space, which was issued by the Council on 8 May 2009 as a resource consent under Section 87(c) of the RMA. It is due to expire on 1 June 2027.

There are four special conditions attached to the permit:

- Conditions 1 and 2 deal with maintenance of the structure.
- Condition 3 requires that the structure is removed if no longer required.
- Condition 4 deals with review of the consent.

NPDC held coastal permit **4818-1** to place and maintain the existing four groynes situated within the coastal marine area of the Tongaporutu estuary. The consent was originally issued 3 October 1995, with changes to the purpose of the consent made 21 May 1996. It expired on 1 June 2009. This was replaced by coastal permit **4818-2**, to use and maintain the existing four groynes and associated rip rap within the coastal marine area of the Tongaporutu estuary, and to occupy the related coastal space. This permit was

issued by the Council as a resource consent under Section 87(c) of the RMA on 8 May 2009. It is due to expire on 1 June 2027.

There are five special conditions attached to the permit:

- Conditions 1 and 3 deal with maintenance of the structures.
- Condition 2 requires an "as built" plan be provided.
- Condition 4 requires that the structures are removed, if and when they are no longer required.
- Condition 5 deals with review of the consent.

Urenui

NPDC holds coastal permit **4019-2** to construct place and maintain riverbank protection works at the Urenui Beach motor camp boat ramp in the coastal marine area of the Urenui River estuary. This permit was issued by the Council on 27 November 2002 as a resource consent under Section 87(c) of the RMA. It is due to expire on 1 June 2021.

There are five special conditions attached to the permit:

- Condition 1 required that the Council was notified prior to initial construction of the protection works, and again following any major maintenance works.
- Conditions 2 and 3 deal with best practicable option, and minimising disturbance to the estuary.
- Condition 4 requires that the structure is removed, if and when no longer required.
- Condition 5 deals with review of the consent.

NPDC held coastal permit **4065-2** to place and maintain a boat ramp within the coastal marine area on the true right bank of the Urenui River. This permit was issued by the Council on 26 January 1996 and expired on 1 June 2009. This was replaced by coastal permit **4065-3** to use and maintain a boat ramp in the Urenui River Estuary and occupy the related coastal space. This permit was issued by the Council as a resource consent under Section 87(c) of the RMA on 8 May 2009. It is due to expire on 1 June 2027.

There are five special conditions attached to the permit:

- Conditions 1 and 2 deal with maintenance of the ramp.
- Condition 3 requires that a survey plan of the structure is provided.
- Condition 4 requires that the boat ramp is removed when no longer required.
- Condition 5 deals with review of the consent.

NPDC holds coastal permit **4183-2** to construct, place and maintain riverbank protection works in the coastal marine area of the Urenui River estuary below the Camp Manager's residence at the Urenui Motor Camp. This permit was issued by the Council on 27 November 2002 as a resource consent under Section 87(c) of the RMA. It is due to expire on 1 June 2021.

There are five special conditions attached to the permit:

- Condition 1 required that the Council was notified prior to initial construction of the protection works, and again following any major maintenance works.
- Conditions 2 and 3 deal with best practicable option and minimising of disturbance to the estuary.
- Condition 4 requires that the structure is removed, if and when no longer required.
- Condition 5 deals with review of the consent.

NPDC holds coastal permit **5761-2.1** to occupy the coastal marine area with a 564 m long rock rip rap seawall located on the Urenui Beach foreshore. This permit was issued by the Council on 21 September 2016 as a resource consent under Section 87(c) of the RMA. It is due to expire on 1 June 2050.

There are 3 special conditions attached to the permit:

- Condition 1 authorises the occupation of the structure in the CMA.
- Condition 2 requires that the structure is maintained so that it is safe, sound and functions effectively.
- Condition 3 requires ongoing monitoring by a qualified Coastal Process Engineer
- Condition 4 deals with review of the consent.

NPDC holds coastal permit **6411-1** to erect, place and maintain gabion basket and rock rip rap protection on the true left bank within the coastal marine area of the Urenui River estuary for bank protection purposes. This permit was issued by the Council on 16 June 2004 as a resource consent under Section 87(c) of the RMA. It is due to expire on 1 June 2020.

There are five special conditions attached to the permit:

- Condition 1 required the consent holder to notify the Council prior to construction of the rip rap, and again when undertaking maintenance.
- Condition 2 deals with construction and maintenance of the structure.
- Conditions 3 and 4 deal with best practicable option and ensuring minimal disturbance to the riverbed.
- Condition 5 deals with review of the consent.

NPDC holds permit **7007-2** for a restricted coastal activity to erect and place up to 138 m of rock rip-rap seawall, in the coastal marine area, at Urenui Beach for the purpose of coastal erosion protection. This permit was issued by the Council on 21 September 2017, in accordance with Section 12(1)(b) of the RMA.

There are 13 special conditions attached to the permit:

- Conditions 1, 2 and 3 authorise the construction of a low level seawall structure in 2 stages.
- Condition 4 requires that loose unconsolidated beach material shall only be used for foreshore reinstatement purposes seaward of the structure.
- Condition 5 requires the consent holder to notify the Council prior to and upon the commencement and completion of any works.
- Condition 6 requires the consent holder to minimise disturbance to the foreshore as far as practicable.
- Condition 7 deals with public notification via signage, and public access while the wall is under construction.
- Condition 8 deals with noise standards.
- Condition 9 requires that the construction of the wall does not impact on little blue penguins.
- Condition 10 requires effects on archaeological remains to be avoided.
- Condition 11 required the consent holder to adopt the best practicable option.
- Conditions 12 and 13 deal with expiry and review of the consent.

Onaero

NPDC held coastal permit **4590-1** to erect, place and maintain a bridge over the Onaero River in the Onaero Motor Camp within the coastal marine area. This permit expired on 1 June 2009. It was replaced by coastal permit **4590-2**, to use and maintain a bridge in the coastal marine area of the Onaero River Estuary and to occupy the related coastal space. This permit was issued by the Council on 8 May 2009 as a resource consent under Section 87(c) of the RMA. It is due to expire on 1 June 2027.

There are five special conditions attached to the permit:

- Conditions 1 and 2 deal with maintenance of the structure.
- Condition 3 requires that an 'as built' survey plan of the structure is provided.
- Condition 4 states that the bridge is removed and the area reinstated, if and when it is no longer required.
- Condition 5 deals with review of the consent.

NPDC holds coastal permit **5035-1** to place and maintain a boulder rock revetment seawall of approximately 220 m length at Onaero Beach for coastal erosion protection purposes. This permit was issued by the Council on 12 September 1996 as a resource consent under Section 87(c) of the RMA. It is due to expire on 1 June 2026.

There are six special conditions attached to the permit:

- Condition 1 requires that the structure shall be maintained appropriately.
- Conditions 2, 3 and 4 deal with maintenance of the structure.
- Condition 5 requires the structure to be removed and the area reinstated, if and when it is no longer required.
- Condition 6 deals with review provisions.

Waitara

NPDC held coastal permit **4597-1** to erect, place and maintain a boat ramp and jetty on the left bank of the lower Waitara River Estuary within the coastal marine area. This permit was issued by the Council on 28 June 1994 as a resource consent under Section 87(c) of the RMA. It expired on 1 June 2009. This consent is no longer relevant as the old boat ramp and jetty have been removed and replaced, and are now covered by coastal permit **7255-1** (see 7255-1 below).

NPDC held coastal permit **4598-1** to erect, place and maintain a stormwater outlet structure situated within the coastal marine area at the confluence between an unnamed tributary of the Waitara River (which drains what is known as the Golf Course catchment) and the Waitara River itself. This permit expired on 1 June 2009. It was replaced by coastal permit **4598-2**, to use and maintain a stormwater outlet structure situated on the true right bank, and to occupy the related coastal space, within the coastal marine area of the Waitara River Estuary. This permit was, issued by the Council on 11 May 2009 as a resource consent under Section 87(c) of the RMA. It is due to expire on 1 June 2027.

- There are five special conditions attached to the permit:
- Conditions 1 and 2 deal with maintenance of the structure.
- Condition 3 requires that an 'as built' survey plan of the structure is provided.
- Condition 4 states that the outlet is removed and the area reinstated, if and when it is no longer required and condition 5 deals with review of the consent.

NPDC held coastal permit **4600-1** to erect, place and maintain the existing training works and associated structures, including a new groyne of approximately 77 m in length on the true right bank, but excluding the protection works upstream of the solid concrete wall on the true left bank situated within the coastal marine area at the mouth of the Waitara River. This permit was due to expire on 1 June 2009. It was replaced by coastal permit **4600-2**, to use and maintain the existing training works and associated structures at the mouth of the Waitara River, including the related occupation of the coastal marine area, issued by the Council on 29 May 2009 as a resource consent under Section 87(c) of the RMA. It is due to expire on 1 June 2027.

There are five special conditions attached to the permit:

- Conditions 1, 2 and 3 deal with maintenance of the structures.
- Condition 4 requires that the structures are removed and the area reinstated, if and when it is no longer required.
- Condition 5 deals with review of the consent.

NPDC held coastal permit **4900-1** to use and maintain a stormwater outfall structure in the coastal marine area on the true left bank of the Waitara River Estuary. This permit expired on 1 June 2009. It was replaced by coastal permit **4900-2**, to use and maintain a stormwater outfall structure (Photo 14) in the coastal marine area on the true left bank of the Waitara River Estuary, and to occupy the related coastal space, was issued by the Council on 11 May 2009 as a resource consent under Section 87(c) of the RMA. It is due to expire on 1 June 2027.

There are four special conditions attached to the permit:

- Conditions 1 and 2 deal with maintenance of the structure.
- Condition 3 requires that the structure is removed and the area reinstated, if and when it is no longer required.
- Condition 4 deals with review of the consent.




Photo 14 Stormwater outlet structure McNaughton Street, Waitara (June 2016)

NPDC holds coastal permit **6525-1** to erect, place and maintain a stormwater outlet structure in the coastal marine area on the true right stopbank of the Waitara River. This permit was issued by the Council on 4 February 2005 as a resource consent under Section 87(c) of the RMA. It is due to expire on 1 June 2021.

There are six special conditions attached to the permit:

• Conditions 1, 2 and 4 deal with installation of the outlet.

- Condition 3 deals with minimisation of disturbance during maintenance works.
- Conditions 5 and 6 deal with lapse and review of the consent.

NPDC holds coastal permit **7255-1** to remove a boat ramp, to erect and maintain an upgraded boat ramp, jetties and pontoons, and to occupy the associated coastal space on the Waitara River within the coastal marine area. This permit was issued by the Council on 12 March 2008 as a resource consent under Section 87(c) of the RMA. It is due to expire on 1 June 2027.

There are ten special conditions attached to the permit:

- Conditions 1 and 2 deal with best practicable option and undertaking the consent in accordance with information supplied in the application.
- Condition 3 requires that the consent holder maintain the structure in a safe and sound state.
- Condition 4 requires the consent holder to notify the Council prior to and following completion of the structure, and similarly for any maintenance.
- Conditions 5 and 6 deal with the disturbance and measures to prevent discharge of debris and/or contaminants to the river.
- Condition 7 requires the consent holder to erect signage to warn the public of potential hazards.
- Condition 8 requires the structures be removed, if and when no longer required.
- Conditions 9 and 10 deal with lapse and review of the consent.

Bell Block

NPDC held coastal permit **5102-3** to erect, place and maintain a boulder rock revetment seawall of approximately 740 m in length at Bell Block for coastal erosion protection purposes. This permit was issued by the Council on 10 May 2005 as a resource consent under Section 87(c) of the RMA. The consent for a 640 m seawall was initially granted on 11 July 1997, with a variation to the purpose in June 2004 to extend the seawall 70 m to the east (total length 710 m). A further variation was granted in May 2005 to extend the wall 30m to the west (total length 740 m). Coastal permit **5102-3** expired on 1 June 2008, and was replaced by **5102-4** on 30 May 2008. The purpose of the consent was varied slightly: to erect, place and maintain a boulder rock revetment seawall of approximately 740 m in length, and to occupy the associated coastal space, at Bell Block for coastal erosion protection purposes. It is due to expire on 1 June 2026.

There are seven special conditions attached to the consent:

- Condition 1 requires that the exercise of the consent is undertaken in accordance with documentation supplied with the application.
- Condition 2 requires that the structure be maintained in a safe and sound condition.
- Condition 3 requires the consent holder to provide an 'as built' plan of the structure.
- Conditions 4 and 5 deal with maintenance of the structure.
- Condition 6 requires that the structure is removed and the area reinstated, if and when no longer required.
- Condition 7 deals with review of the consent.

Waiwhakaiho

NPDC hold coastal permit **4585-2** to erect, place and maintain a rock groyne structure, and to occupy the associated coastal space, at the Waiwhakaiho River mouth. This permit was issued by the Council on 14 May 2008 as a resource consent under Section 87(c) of the RMA. It is due to expire on 1 June 2026.

There are six special conditions attached to the consent:

- Condition 1 requires that the exercise of the consent is undertaken in accordance with documentation submitted in support of the application.
- Condition 2 requires that the structure is maintained in a safe and sound condition, while condition 4 requires notice of any maintenance.
- Condition 3 requires the consent holder to provide a baseline "as built" survey plan of the structure within six months of granting the consent.
- Condition 5 requires the structure to be removed and the area reinstated if and when the structure is no longer required.
- Condition 6 deals with review of the consent.

NPDC holds coastal permit **4603-2** to erect, place and maintain a concrete foot bridge over the mouth of a small tidal inlet in the Waiwhakaiho River Estuary, and to occupy the associated coastal space. This permit was issued by the Council on 18 March 2008 as a resource consent under Section 87(c) of the RMA. It is due to expire on 1 June 2026.

There are five special conditions attached to the consent:

- Condition 1 requires that the exercise of the consent is undertaken in accordance with documentation submitted in support of the application.
- Condition 2 requires that the structure is maintained in a safe and sound condition.
- Condition 3 requires the consent holder to provide a baseline "as built" survey plan of the structure within six months of granting the consent.
- Condition 4 requires notice of any maintenance.
- Condition 5 deals with review of the consent.

NPDC holds coastal permit **7442-1** to erect, place and maintain a foot bridge over the Waiwhakaiho River, including the related occupation of coastal space. This permit was issued by the Council on 13 February 2009 as a resource consent under Section 87(c) of the RMA. It is due to expire on 1 June 2026.

There are seven special conditions attached to the consent:

- Condition 1 requires that the activity is carried out as specified in the application.
- Condition 2 deals with notification, both prior to works and with any subsequent maintenance.
- Conditions 3 and 4 are included to ensure the level of disturbance is minimised.
- Condition 5 requires that the bridge is removed and the area reinstated, if and when it is no longer required.
- Conditions 6 and 7 deal with lapse and review of the consent.

Fitzroy and East End

NPDC hold coastal permit **4586-2** to erect, place and maintain a boat ramp and rock protection works, and to occupy the associated coastal space, in front of and adjacent to the Fitzroy Surf Life Saving Club. This permit was issued by the Council on 18 March 2008 as a resource consent under Section 87(c) of the RMA and expired on 1 June 2026.

There are six special conditions attached to the consent:

- Condition 1 requires that the exercise of the consent is undertaken in accordance with documentation submitted in support of the application.
- Condition 2 requires that the structure is maintained in a safe and sound condition.

- Condition 3 requires the consent holder to provide a baseline "as built" survey plan of the structure within six months of granting the consent.
- Condition 4 requires notice of any maintenance.
- Condition 5 requires that the structure is removed, if and when no longer required.
- Condition 6 deals with review of the consent.

NPDC holds coastal permit **4596-2**, to erect, place and maintain two stormwater outlet structures, and to occupy the associated coastal space, on East End and Fitzroy Beaches within the coastal marine area, on 30 May 2008. The third stormwater outlet is now covered by consent **6096-1** (see below) and so is no longer included in 4596-2. This permit was issued by the Council on 30 May 2008 as a resource consent under Section 87(c) of the RMA. It is due to expire on 1 June 2026.

There are eight special conditions attached to the consent:

- Condition 1 requires that the consent is undertaken in accordance with documentation submitted with the application.
- Condition 2 requires the consent holder to maintain the structures in a safe and sound condition.
- Condition 3 requires the consent holder to supply 'as built' plans of the structures.
- Condition 4 requires the consent holder to notify the Council prior to any maintenance works.
- Conditions 5 and 6 are specific to the maintenance of the Fitzroy stormwater outlet.
- Condition 7 requires that the structures are removed and the area reinstated if and when they are no longer required.
- Condition 8 deals with review of the consent.

NPDC holds coastal permit **6096-1** to erect, place and maintain a stormwater outlet structure in the coastal marine area adjacent to the East End Reserve. This permit was issued by the Council on 12 December 2002 as a resource consent under Section 87(c) of the RMA. It is due to expire on 1 June 2021.

There are six special conditions attached to the consent:

- Conditions 1, 2, 3 and 4 deal with construction and maintenance of the structure.
- Condition 5 requires that the structure is removed and the area reinstated, if and when it is no longer required.
- Condition 6 deals with review of the consent.

NPDC holds coastal permit **4523-1** to erect and maintain (including the existing seawall) a rockwall from the Te Henui stream mouth to in front of the East End Surf Life Saving Club clubrooms totalling approximately 355 m. This permit was issued by the Council on 23 November 1994 as a resource consent under Section 87(c) of the RMA. A change to the consent was granted on 30 May 1995 to provide for a change in the cross-sectional design. A further change was granted on 10 May 2005, this allowed the wall to be extended from 290 to 355 m. It is due to expire on 1 June 2025.

There are eight special conditions attached to the consent:

- Condition 1 requires the consent holder to notify the Council prior to construction and maintenance.
- Condition 2 requires that the structure be constructed in accordance with documentation submitted with the application.
- Condition 3 states that there shall be no refuelling of construction machinery within the coastal marine area
- Condition 4 requires that all works comply with noise standards of the Regional Coastal Plan.

- Condition 5 states that in situ beach material shall be used only for foreshore reinstatement purposes seaward of the structure, and not for construction purposes.
- Condition 6 requires that the area and volume of foreshore disturbance is minimised.
- Condition 7 requires that the structure be removed and the area reinstated if no longer required.
- Condition 8 provides for review of the consent.

NPDC holds coastal permit **4587-2** to erect, place and maintain a rock groyne structure, and to occupy the associated coastal space, at the Te Henui Stream mouth. This permit was issued by the Council on 14 May 2008 as a resource consent under Section 87(c) of the RMA. This permit is due to expire on 1 June 2026.

There are six special conditions attached to consent:

- Condition 1 requires that the exercise of the consent is undertaken in accordance with documentation submitted in support of the application.
- Condition 2 requires that the structure is maintained in a safe and sound condition.
- Condition 3 requires the consent holder to provide a baseline "as built" survey plan of the structure within six months of granting the consent.
- Condition 4 requires notice of any maintenance.
- Condition 5 requires that the structure is removed, if and when it is no longer required.
- Condition 6 deals with review of the consent.

New Plymouth

NPDC hold coastal permit **4322-2** to erect an outfall structure on the foreshore or seabed, and to occupy the associated coastal space, for diversion of the Mangaotuku Stream in the Huatoki catchment for flood control purposes. This structure is located off Queen Street. This permit was issued by the Council on 27 March 2008 as a resource consent under Section 87(c) of the RMA. It is due to expire on 1 June 2026.

There are six special conditions attached to the consent:

- Condition 1 requires that the exercise of the consent is undertaken in accordance with documentation submitted in support of the application.
- Condition 2 requires that the structure is maintained in a safe and sound condition.
- Condition 3 requires notice of any maintenance, while condition 4 requires the best practicable option to prevent any adverse environmental effects during maintenance.
- Condition 5 requires that the structure is removed, if and when no longer required.
- Condition 6 deals with review of the consent.

NPDC hold coastal permit **4592-2** to erect, place and maintain an outlet structure from the Hongihongi Stream (Photo 15) within the coastal marine area and to occupy the associated coastal space. This permit was issued by the Council on 27 March 2008 as a resource consent under Section 87(c) of the RMA. It is due to expire on 1 June 2026.



Photo 15 Hongihongi Stream outlet structure (May 2017)

There are five special conditions attached to the consent:

- Condition 1 requires that the exercise of the consent is undertaken in accordance with documentation submitted in support of the application.
- Condition 2 requires that the structure is maintained in a safe and sound condition.
- Condition 3 requires notice of any maintenance.
- Condition 4 requires that the structure is removed, if and when no longer required.
- Condition 5 deals with review of the consent.

NPDC hold coastal permit **4594-2** to erect, place and maintain an outlet structure form the Mangaotuku Stream diversion tunnel, and to occupy the associated coastal space. This permit was issued by the Council on 27 May 2008 as a resource consent under Section 87(c) of the RMA and is due to expire on 1 June 2026.

There are six special conditions attached to the consent:

- Condition 1 requires that the exercise of the consent is undertaken in accordance with documentation submitted in support of the application.
- Condition 2 requires that the structure is maintained in a safe and sound condition.
- Condition 3 requires the consent holder to provide a baseline "as built" survey plan of the structure within six months of granting the consent.
- Condition 4 requires notice of any maintenance.
- Condition 5 requires that the structure is removed, if and when no longer required.
- Condition 6 deals with review of the consent.

NPDC holds coastal permit **4595-3** to occupy the coastal marine area with a marine outfall structure. The structure is located at the New Plymouth foreshore at Eliot Street and extends 150 metres into the Tasman Sea. It serves as an emergency overflow from the city sewer in case of a failure at the Te Henui pump station. This original permit was issued by the Council on 26 January 1996 as a resource consent under Section 87(c) of the RMA. It is due to expire on 1 June 2014. The consent was renewed on 10 September 2014 and is now set to expire 1 June 2032.

There are three special conditions attached to the permit:

• Condition 1 requires that any changes to the structure require authorisation.

- Conditions 2 requires that the outlet structure is maintained to the satisfaction of the Council.
- Condition 3 deals with review of the consent.

NPDC holds coastal permit **4602-1** to place and maintain the existing structure on the New Plymouth foreshore from the Lee Breakwater to the Te Henui Stream being the rock protection works, including rock revetment works in the vicinity of Kawaroa Park and the various associated stormwater outlet structures; but excluding those protection works between Kawaroa Park and Tasman Prospect. This permit was issued by the Council on 26 May 1996 as a resource consent under Section 87(c) of the RMA. It is due to expire on 1 June 2025. A change to conditions of the consent was granted in November 2007 to allow strengthening of the structure over a 100 m length.

There are eight special conditions attached to the permit:

- Condition 1 authorises modifications to the structure as detailed in application 4811.
- Condition 2 requires the consent holder to provide a plan of the structure between the Lee Breakwater and the Te Henui Stream.
- Condition 3 requires the consent holder to develop and implement a monitoring programme for the length of foreshore between the Lee Breakwater and the Te Henui Stream.
- Condition 4 requires the consent holder to produce a management strategy for the coastline between the Lee Breakwater and the Te Henui Stream.
- Condition 5 requires the consent holder to maintain the structure to the satisfaction of the Council.
- Condition 6 requires the consent holder to notify the Council at least 24 hours prior to undertaking any major maintenance works.
- Condition 7 requires that the structure is removed if no longer required.
- Condition 8 provides for review of the consent.

NPDC holds coastal permit **5160-2** to occupy the coastal marine area with a stormwater outfall structure on the New Plymouth Foreshore. This structure is located off Pari Street. This permit was issued by the Council on 11 July 1997 as a resource consent under Section 87(c) of the RMA. It expired on 1 June 2014. The renewed consent was granted on 10 September 2014 and is due to expire on 1 June 2025.

There are three special conditions attached to the permit.

- Condition 1 requires that any changes to the structure require authorisation.
- Conditions 2 requires that the outlet structure is maintained to the satisfaction of the Council.
- Condition 3 deals with review of the consent.

NPDC holds coastal permit **5182-2** to occupy the coastal marine area with a stormwater outfall structure on the Ngamotu Beach Foreshore. The permit was issued by the Council on 16 October 1997 as a resource consent under Section 87(c) of the RMA. It expired on 1 June 2014. The renewed consent was granted on 2 September 2014 and is due to expire on 1 June 2032.

There are three special conditions attached to the permit:

- Condition 1 requires that any changes to the structure require authorisation.
- Condition 2 requires that the outlet structure is maintained to the satisfaction of the Council.
- Condition 3 deals with review of the consent.

Back Beach

NPDC holds coastal permit **6553-1** to erect, place and maintain an existing boat ramp at Paritutu/Back Beach in the coastal marine area. This permit was issued by the Council on 17 February 2005 as a resource consent under Section 87(c) of the RMA. It is due to expire on 1 June 2020.

There are nine special conditions attached to the permit:

- Condition 1 requires the consent holder to adopt the best practicable option to prevent or minimise adverse effects on the environment.
- Conditions 2 and 3 deal with exercise of the consent.
- Condition 4 requires that there is no refuelling of construction machinery in the coastal marine area.
- Condition 5 requires that the area and volume of foreshore disturbance is minimised.
- Condition 6 requires that public signage warning of hazards is erected during construction and maintenance.
- Condition 7 requires that the consent holder adopt the best practicable option to avoid or minimise the discharge of debris or contaminants.
- Conditions 8 and 9 deal with lapse and expiry of the consent.

Oakura

NPDC hold coastal permit **4583-2** to erect, place and maintain rock boulder protection works, and to occupy the associated coastal space, in the Oakura River Estuary. This permit was issued by the Council on 14 May 2008 as a resource consent under Section 87(c) of the RMA, and is due to expire on 1 June 2026.

There are six special conditions attached to the consent:

- Condition 1 requires that the exercise of the consent is undertaken in accordance with documentation submitted in support of the application.
- Condition 2 requires that the structure is maintained in a safe and sound condition.
- Condition 3 requires the consent holder to provide a baseline "as built" survey plan of the structure within six months of granting the consent.
- Condition 4 requires notice of any maintenance.
- Condition 5 requires that the structure is removed, if and when no longer required.
- Condition 6 deals with review of the consent.

NPDC hold coastal permit **4584-2** to erect, place and maintain a boat ramp, foreshore protection works and other associated structures, and to occupy the associated coastal space, within the coastal marine area at Oakura Beach. This permit was issued by the Council on 14 May 2008 as a resource consent under Section 87(c) of the RMA, and is due to expire on 1 June 2025.

There are six special conditions attached to the consent:

- Condition 1 requires that the exercise of the consent is undertaken in accordance with documentation submitted in support of the application.
- Condition 2 requires that the structure is maintained in a safe and sound condition.
- Condition 3 requires the consent holder to provide a baseline "as built" survey plan of the structure within six months of granting the consent.
- Condition 4 requires notice of any maintenance.
- Condition 5 requires that the structure is removed, if and when no longer required.
- Condition 6 deals with review of the consent.

NPDC holds coastal permit **5223-3** to occupy the coastal marine area with a stormwater outfall structure including boulder rip rap minor toe protection in the coastal marine area of Oakura Beach. This structure is located between and adjacent to the properties at 63 and 65 Messenger Terrace. This permit was issued by the Council on 4 April 2002 as a resource consent renewal under Section 87(c) of the RMA, and expired on 1 June 2014. The renewed consent was granted on 10 September 2014 and is due to expire on 1 June 2048.

There are three special conditions attached to the permit:

- Condition 1 requires that any changes to the structure require authorisation.
- Condition 2 requires that the outlet structure is maintained to the satisfaction of the Council.
- Condition 3 deals with review of the consent.

NPDC holds coastal permit **5412-3** to occupy the coastal marine area with a boulder rip rap minor toe protection and a stormwater outlet for coastal erosion control purposes. This structure is located between and adjacent to the properties at 71 and 73 Messenger Terrace. This permit was issued by the Council on 4 April 2002 as a resource consent renewal under Section 87(c) of the RMA. The original consent was granted on 8 September 1999 with a June 2002 expiry date. It was renewed on 18 March 2002, and expired on 1 June 2014. The renewed consent was granted on 17 October 2014 and is due to expire on 1 June 2048.

There are three special conditions attached to the permit:

- Condition 1 requires that any changes to the structure require authorisation.
- Condition 2 requires that the outlet structure is maintained to the satisfaction of the Council.
- Condition 3 deals with review of the consent.

NPDC holds coastal permit **5523-3** to occupy the coastal marine area with a boulder rip rap minor toe protection at the mouth of the Wairau Stream for coastal erosion control purposes. This structure is located between the Wairau Stream and the property at 1 Messenger Terrace. This permit was issued by the Council on 21 March 2002 as a resource consent renewal under Section 87(c) of the RMA. The original consent was granted on 8 September 1999 with a June 2002 expiry date. It was renewed on 21 March 2002, and expired on 1 June 2014. The renewed consent was granted on 10 September 2014 and is due to expire on 1 June 2048.

There are three special conditions attached to the permit:

- Condition 1 requires that any changes to the structure require authorisation.
- Condition 2 requires that the outlet structure is maintained to the satisfaction of the Council.
- Condition 3 deals with review of the consent.

NPDC holds coastal permit **6270-1** to erect, place and maintain rock rip rap boulder protection in the coastal marine area on both banks of the Oakura River estuary for reclamation and erosion control purposes. This includes the disturbance of the bed by way of excavation and extraction of loose sediment from an upstream island shoal deposit for river control purposes. This permit was issued by the Council on 16 February 2004 as a resource consent under Section 87(c) of the RMA. It is due to expire on 1 June 2020.

There are eight special conditions attached to the permit:

- Conditions 1 and 4 require the consent holder to avoid or minimise environmental effects associated with exercise of the consent.
- Condition 2 required the consent holder to provide notification prior to the construction of the protection works and again prior to major maintenance works.
- Condition 3 deals with construction of the protection works.
- Condition 5 limits the dates disturbance may take place in the water covered river bed.
- Condition 6 requires that the structures are removed and the area reinstated, if and when they are no longer required.
- Conditions 7 and 8 deal with lapse and expiry of the consent.

Copies of the permits are attached to this report in Appendix I.

1.4 Monitoring programme

1.4.1 Introduction

Section 35 of the RMA sets obligations upon the Council to gather information, monitor and conduct research on the exercise of resource consents within the Taranaki region. The Council is also required to assess the effects arising from the exercising of these consents and report upon them.

The Council may therefore make and record measurements of physical and chemical parameters, take samples for analysis, carry out surveys and inspections, conduct investigations, and seek information from consent holders.

The monitoring programme for the NPDC coastal structures consisted of two primary components.

1.4.2 Programme liaison and management

There is generally a significant investment of time and resources by the Council in:

- ongoing liaison with resource consent holders over consent conditions and their interpretation and application;
- in discussion over monitoring requirements;
- preparation for any consent reviews, renewals or new consent applications;
- advice on the Council's environmental management strategies and content of regional plans; and
- consultation on associated matters.

1.4.3 Site inspections

Structures were visited once during the monitoring period. With regard to permits for coastal structures, the main points of interest were whether the structure was fulfilling its consented purpose (and complying with special conditions) and whether there were any resulting environmental effects (including end effects).

2 Results

2.1 Tongaporutu

An inspection took place at Tongaporutu on 9 May 2018. Overall, the boat ramp (permit 4004) and four groynes (permit 4818) appeared to be performing well, though some of the bank between two of the groynes was being undercut (Photo 16).



Photo 16 Undercut banks between groynes at Tongaporutu (May 2018)

2.2 Urenui Beach

Urenui Beach was visited on 9 May 2018. The riverbank protection works by the boat ramp (permit 4019) were in good condition. The riverbank protection works around the Manager's Residence (permit 4183) and the boat ramp itself (permit 4065) were satisfactory with no obvious end effects (Photo 17).



Photo 17 Urenui boat ramp (May 2018)

The rock rip rap seawall at the eastern end of Urenui Beach (permit 5761) was in good condition. Maintenance works had been undertaken at the top of the wall after it was scoured during Cyclone Fehi at the beginning of February (Photo 18).



Photo 18 Urenui Beach rip rap protection east seawall (May 2018)

The area of sand dune at the south west end of Urenui Beach had previously been prone to erosion due to end effects from existing seawall. Significant erosion of the bank and dunes occurred following a storm event in May 2016 associated with large swells. As a result of the storm, dune vegetation was removed and tree roots were left exposed. The trees growing above this section of dune were lost in the following months due to destabilisation of the dunes, which accelerated subsequent erosion (Photo 19).

NPDC were granted consent 7007-2 on 21 September 2016 to extend the length of the boulder rip rap seawall by 138 m to reduce further erosion. Construction of the wall commenced on 28 November 2016 following consultation with the Department of Conservation to agree on measures to avoid adverse effects on nesting penguins, giving effect to special condition 9, consent 7007-2 and Policy 11 of the New Zealand Coastal Policy Statement (2010).

The rock rip rap seawall extension was found in good condition and appeared to be protecting the dunes from further erosion, when inspected in May 2018. Sand binding grasses were beginning to establish on the dune (Photo 19). Blue Penguin footprints were found from the water leading up the beach and through the rip rap. Maintenance was undertaken on the seawall during the period under review, after a boulders were displaced from a small section near the steps.



Photo 19 Recovery from end effects at Urenui Beach (clockwise from top left May 2015, June 2016, May 2017 and May 2018)

The gabion basket and rip rap in the estuary (permit 6411) were all in good order at the time of inspection (Photo 20).



Photo 20 Urenui gabion basket (May 2018)

2.3 Onaero

An inspection was undertaken on 9 May 2018 at the camp bridge which crosses the Onaero River (permit 4590) and the Onaero settlement seawall (permit 5035).

The bridge did not appear to have caused any adverse environmental effects in the river at the time of inspection.

A maintenance contractor was on site replacing material during the inspection of the seawall (Photo 21). The repairs were required after the wall sustained storm damage earlier in the year. Overall, the structure appeared to be in good condition.



Photo 21 Onaero seawall repairs (May 2018)

2.4 Waitara

Coastal structures at Waitara were visited on 9 May 2018 in relation to five coastal permits. The stormwater outlet structure downstream of Atkinson Street (permit 4598) was in good condition and there was no evidence of erosion (Photo 22).



Photo 22 Stormwater outlet structure downstream of Atkinson Street (May 2018)

The stormwater outlet structure on McNaughton Street (permit 4900) appeared to be in satisfactory condition.

The stormwater outlet by the Atkinson Street/East Quay intersection (permit 6525) was also in good condition (Photo 23).



Photo 23 The stormwater outlet by the Atkinson Street/East Quay intersection (May 2018)

The groynes at the Waitara River mouth appeared to be in a reasonable condition at the time of the inspection (permit 4600; Photo 24). Maintenance works were required for structures on the eastern side of the river mouth to replace material lost during the period under review.




Photo 24 Groynes at Waitara River Mouth (May 2018)

The boat ramp and jetty (permit 7255) were in good condition at the time of inspection on 9 May 2018, with no end effects observed.

2.5 Bell Block

An inspection took place on 9 May 2018 of the seawall at Bell Block Beach (permit 5102). The structure itself appeared to be in a good condition and no end effects were apparent. The volume of cobble and rock on the beach appeared to have built up even more than what was observed the previous year (Photo 25, Photo 26). NPDC cleared rocks from the boat ramp in December.







Photo 25 Bell Block seawall (Clockwise from top left; May 2016, May 2017 and May 2018)







Photo 26 Bell Block seawall (Clockwise from top left; May 2016, May 2017 and May 2018)

2.6 Waiwhakaiho

An inspection of the three coastal structures (under permits 4585, 4603 and 7442) at Waiwhakaiho was undertaken on 9 May 2018.

The groyne and associated rock rip rap (permit 4585) appeared to be in a good condition (Photo 27).




Photo 27 Waiwhakaiho groyne (May 2018)

No issues were observed with the foot bridge or associated protection structures (permit 4603) during the May inspection (Photo 28). NPDC undertook minor repair works on the rip rap near the footbridge during the period under review.




Photo 28 Footbridge over the Waiwhakaiho River (May 2018)

The Te Rewa Rewa Bridge and protection structures (permit 7442) appeared to be in reasonable condition; there were no obvious signs of riverbank erosion or scouring in the vicinity of the bridge (Photo 29).



Photo 29 Te Rewa Rewa bridge over the Waiwhakaiho River (May 2018)

2.7 Fitzroy and East End

Council staff undertook an inspection for six separate coastal permits in the Fitzroy and East End area (4523, 4586, 4587, 4596, 6096 and 6242). The results from each inspection are discussed below.

Coastal permit 4586 covers both the boat ramp and rock protection works in front of and adjacent to the Fitzroy Surf Life Saving Club. The boat ramp was in satisfactory condition at the time of the inspection. The condition of the bank appears to have remained stable over the last four years, with sand having built up at the base of the structure (Photo 30).



Photo 30 Fitzroy Beach rock rip rap (clockwise from top left; May 2015, June 2016, May 2017 and May 2018)

No issues were observed along the western extent of the structure between the Fitzroy Surf Club and New Plymouth Boardriders Club (Photo 31).



Photo 31 Rock rip rap and vegetated bank between the Fitzroy Surf Club and New Plymouth Board Riders Club

Coastal permit 4596 enables the maintenance of two stormwater outlets, one being just north of the East End Surf Life Saving Club and the other west of the Fitzroy Surf Life Saving Club. No issues were observed at either structure during their inspection in May (Photo 32).



Photo 32 Fitzroy and East End stormwater outlets (permit 4596; May 2018)

Coastal permit 6096 provides for a stormwater structure located on the true right bank of the Te Henui river mouth. No problems were observed with this structure during the inspection.

The inspection of the rock rip rap wall (permit 4523) around East End Surf Life Saving Club found that the structure was in good condition. However, an area was identified on the eastern side of the main beach access which may be susceptible to end effects (Photo 33). Closer to the Te Henui river mouth, a section of bank had eroded behind the structure (Photo 34). Emergency repairs were carried out on this structure in February following flood damage.



Photo 33 Potential end effects at East End beach access (May 2018)



Photo 34 Scouring on true right bank of Te Henui river mouth (May 2018)

The rock rip rap protection on the right bank of the Te Henui Stream (associated with the bridge; permit 6242) appeared to be in good condition during the inspection.

No issues were found with the Te Henui groyne (permit 4587). A considerable volume of sand has now built up on the western side of the structure.

2.8 New Plymouth City

Inspections of the New Plymouth foreshore were undertaken on the 8th and 9th of May 2018, covering seven coastal permits; 4322, 4592, 4594, 4595, 4602, 5160 and 5182.

The sections of the foreshore rip rap protection between Te Henui and Kawaroa (permit 4602) that were inspected on 9 May 2018 were found in good condition. NPDC undertook maintenance on a section of the rip rap near Octavius Place in order to repair storm damage from earlier in the year.

Based on what was visible from the coastal walkway of the outfall off Elliot Street (permit 4595), no structural issues were apparent.

The stormwater outfall off Pari Street (permit 5160) appeared to be in good order.

The inspection found the outlet structure from the Mangaotuku Stream diversion (near the wind wand; permit 4322) to be in a suitable condition.

The outlet structure from the Mangaotuku Stream (at the Lee Breakwater; permit 4594) was in a satisfactory condition when inspected in May (Photo 35). Earlier in the year, maintenance works were required under permit 4602 to ensure adequate protection of the outlet after boulders had been moved following a storm.



Photo 35 Mangaotuku Stream outlet before and after repair works (top; 8 Mar 2018, bottom; 9 Mar 2018)

The stormwater outfall on Ngamotu Beach (permit 5182) appeared to be in a reasonable condition, though there was some minor scour beneath the concrete pad (Photo 36).

The gabion baskets at the outlet structure from the Hongihongi Stream (permit 4592) were continuing to rust and split (Photo 37).

Ngamotu Beach access structures, located outside the CMA, appeared to have suffered storm damage during the year under review (Photo 38).



Photo 36 The Bayly Road stormwater outfall on Ngamotu Beach (May 2018)



Photo 37 Hongihongi Stream outlet structure and rusted wire (May 2018)



Photo 38 Damaged access structure at Ngamotu Beach (May 2018)

2.9 Back Beach

An inspection of the boat ramp (permit 6553) was undertaken on 8 May 2018. The ramp was in good condition and was not being affected by any obvious erosion processes. The beach appeared to be in an accretion phase considering the volume of sand that had built up around the ramp (Photo 39). The eroding bank immediately west of the ramp did not appear to have worsened.



Photo 39 Boat ramp at Back Beach (top left; May 2015, top right; April 2016, bottom; May 2018)

2.10 Oakura

On 8 May 2018 various coastal structures at Oakura Beach, covered by six coastal permits (4583, 4584, 5223, 5412, 5523 and 6270), were inspected.

Coastal permits 4583 and 6270 essentially cover the same structure(s) in the Oakura River mouth and hence were inspected together. The boulder protection works were in a satisfactory condition.

The boulder rip rap protection and stormwater outlet at 71 Messenger Terrace (permit 5412) appeared to be in satisfactory condition.

The stormwater outfall and rip rap toe protection works down the beach access at 63-65 Messenger Terrace (permit 5223) also appeared to be in a good condition. Maintenance was carried out on the rock steps during the year under review.

No issues were identified with the Wairau Stream protection structure (permit 5523). The majority of the structure was buried under the considerable build-up of sand on the beach.

The boat ramp and foreshore protection works at Oakura Beach (permit 4584) appeared to be in a satisfactory condition. It was not possible to completely assess the integrity of the protection structure, due to partial sand burial (Photo 40), though it did appear that some material may have been lost from the top of the wall. The structure did not seem to be impacting the adjacent dunes. It was evident that the Wairau

Stream had begun meandering towards the Surf Club, though it had ultimately straightened towards the sea before undermining any of the structures.

NPDC straightened both the Wairau and Waimoku Streams during the year under review.



Photo 40 Oakura Beach change (clockwise from top left: June 2015, April 2016, May 2017, and May 2018).

2.11 Investigations, interventions, and incidents

The monitoring programme for the year was based on what was considered to be an appropriate level of monitoring, review of data, and liaison with the consent holder. During the year matters may arise which require additional activity by the Council, for example provision of advice and information, or investigation of potential or actual courses of non-compliance or failure to maintain good practices. A pro-active approach that in the first instance avoids issues occurring is favoured.

The Council operates and maintains a register of all complaints or reported and discovered excursions from acceptable limits and practices, including non-compliance with consents, which may damage the environment. The incident register includes events where the organisation/individual concerned has itself notified the Council. The register contains details of any investigation and corrective action taken.

Complaints may be alleged to be associated with a particular site. If there is potentially an issue of legal liability, the Council must be able to prove by investigation that the identified responsible party is indeed the source of the incident (or that the allegation cannot be proven).

In the 2017-2018 period, the Council was not required to undertake significant additional investigations and interventions, or record incidents, in association with NPDC's conditions in resource consents or provisions in Regional Plans.

3 Discussion

3.1 Discussion of structure performance

As is often the case, Taranaki's coastal environment received intermittent bouts of high energy, stormy conditions in the monitoring period under review. However, the beginning of February was marked by an extraordinary meteorological event. Coinciding with a king tide, Ex-Cyclone Fehi brought winds and storm surges that battered the Taranaki coastline beyond its typical threshold. A large amount of work was required to repair a number of hard protection structures which were damaged as a result. The cyclone also had a considerable impact on dune plantings along the coastline. The plantings at Ngamotu Beach and Te Rewa Rewa (Waiwhakaiho) were worst affected, with 90% of plantings lost from Te Rewa Rewa. NPDC were planning to replant 22,800 plants over the 2018 winter period.

Nearly all of the structures inspected in May appeared to be in a reasonable condition. Although a number of structures were significantly impacted by the cyclone at the beginning of February, NPDC responded to these issues in a timely manner. Further assessments have since been carried out on the Urenui and Onaero seawalls which have identified the need for major repair works.

The gabion baskets at the outlet of the Hongihongi Stream were continuing to rust and split. As the baskets continue to deteriorate and the wires become more exposed they may begin to pose a safety hazard. If the baskets fall apart completely then the base of the structure may begin to scour; undermining its integrity.

The rip rap protection at Oakura Beach may have lost some material since the previous year, though it was obscured by the volume of sand that had built up on the beach.

3.2 Environmental effects of exercise of consents

The seawall extension at Urenui Beach (permit 7007) appears to have been effective in preventing further erosion on the coast. Furthermore, the structure is still providing beach access for the Blue Penguins which nest in the back dune. Footprints were found leading up the beach and through the rip rap during the inspection in May (Photo 41).



Photo 41 Penguin tracks on Urenui Beach (May 2018)

None of the structures had definitive adverse effects on their surrounding environments, based on the observations in May. Minor instances of scour and erosion were noted in Tongaporutu, East End and the Te Henui River mouth, though it is difficult to discern the influence of the structures on these processes. Nonetheless, it will be important to continue monitoring these sites in order to detect further change.

Although the results from this year's monitoring did not identify any major adverse effects, the ability of the current programme to detect such effects is limited. The need for improved, fit for purpose monitoring is discussed further in Section 3.3.

3.3 Proposed future monitoring programme

The environmental effects caused by coastal structures can occur gradually over a long time period, and as previously stated, they can be difficult to discern from natural processes; therefore a more intensive monitoring programme is required for some of the structures.

In 2001, Tonkin & Taylor were commissioned by the Council to provide recommendations on compliance monitoring for coastal structures in Taranaki. The report included general monitoring requirements, as well as site specific recommendations (a brief overview is provided below). For various reasons, the proposed monitoring regime was never adopted in its entirety.

Tonkin & Taylor were employed again in 2012 to prepare monitoring specifications that would then be put to tender. In summary, the scope of works included a review of the original specifications, an assessment of what work had been carried out since 2001, and a revised approach to implement going forward. The documents were completed in 2014. However, for various reasons including change of staff, progress stalled and a request for proposal (RFP) was never finalised.

During the monitoring period under review, a meeting was held between TRC, NPDC and STDC to discuss the current status of coastal structure monitoring in the region. There was a general consensus across all parties that additional monitoring was necessary to adequately assess structures and their wider environmental effects. NPDC agreed to adopt Tonkin & Taylor's (2014) recommendations, though noted that a 'staggered' monitoring approach would be more financially viable. It was STDC's preference to take it upon themselves to ensure monitoring requirements were met. An updated RFP is expected to be finalised early in the 2018-2019 monitoring year.

3.3.1 Tonkin and Taylor (2001) recommendations

It was recommended that compliance monitoring programmes for structures on the Taranaki coast should include the following five areas:

Checking to ensure the structure is in good repair;

Checking structure following maintenance involving a change in structure size;

Checking compliance with any special conditions of the consent;

Identifying any adverse effects of the structure on the adjacent shoreline position, beach volumes and shore platform at the toe of the structure; and

Collection of "control" data from relevant unaffected sections of coast on which to assess the above effects.

Tonkin and Taylor (2001) also recommended the following:

- 1. That when constructing any structure a baseline "as built" survey of the structure is provided by the consent holder (this should be included as a standard condition for every new coastal structure consent that is granted). This would include: position, length, width and height and front slope (as appropriate).
- 2. That the consent holder report annually on any maintenance undertaken. This includes information on the location, timing and nature of maintenance undertaken during the year. For revetments, this information should include the volume of rock placed. If this maintenance includes significant changes to the structure dimensions, then a new survey "as built" for the altered area should be included.

3. That on a five yearly basis, Council undertakes a full audit of the compliance monitoring data, and any SEM data, to determine whether the structures are having any effect on the adjacent coast. This audit needs to be undertaken by a suitably qualified specialist with relevant knowledge of coastal processes. These reports should also recommend changes to the monitoring programme where appropriate, due to either additional effects or the lack of effects.

3.4 Evaluation of performance

A summary of NPDC's compliance record for the year under review is set out in Tables 2 - 41.

Tongaporutu

Table 2 Summary of performance for Consent 4004-3 boat ramp at Tongaporutu

	Condition requirement	Means of monitoring during period under review	Compliance achieved?
1.	Maintenance of boat ramp	Inspections	Yes
2.	Consent holder to notify Council prior to undertaking maintenance works		N/A
3.	Removal of structure when no longer required		N/A
4.	Review of consent	Next scheduled June 2021, if required	N/A
Ov	erall assessment of environmental p	High	
Ov	erall assessment administrative perf	High	

N/A = not applicable

Table 3 Summary of performance for Consent 4818-2 groynes at Tongaporutu

	Condition requirement	Means of monitoring during period under review	Compliance achieved?
1.	Maintenance of structures to satisfaction of Council	Inspection	Yes
2.	"As built" plan required	Supplied by consent holder	Yes
3.	Notification prior to maintenance works		N/A
4.	Structures removed, area reinstated when no longer required		N/A
5.	Review of consent	Next scheduled for June 2021, if required	N/A
Ov	Overall assessment of environmental performance in respect of this consent		High
Ov	erall assessment administrative perf	High	

Urenui

Table 4 Summary of performance for Consent 4019-2 riverbank protection at Urenui Beach

	Condition requirement	Means of monitoring during period under review	Compliance achieved?
1.	Notification prior to and following maintenance works	Notification Received	Yes
2.	Best practicable option (BPO) to avoid or minimise discharges of silt or contaminants		N/A
3.	Area of disturbance minimised		N/A
4.	Structure removed and area reinstated if no longer required		N/A
5.	Review of consent	No review before consent expires in June 2021	N/A
Ove	Overall assessment of environmental performance in respect of this consent		
Ove	Overall assessment administrative performance in respect of this consent		

N/A = not applicable

Table 5 Summary of performance for Consent 4065-3 boat ramp at Urenui

	Condition requirement	Means of monitoring during period under review	Compliance achieved?
1.	Structure maintained	Inspection	Yes
2.	Notification prior to undertaking maintenance works		N/A
3.	Minimisation of environmental effects during maintenance works		N/A
4.	Structure removed and area reinstated if no longer required		N/A
5.	Review of consent	Next scheduled in June 2021, if required	N/A
Ov	erall assessment of environmental p	erformance in respect of this consent	High
Ov	Overall assessment administrative performance in respect of this consent		

Table 6 Summary of performance for Consent 4183-2 riverbank protection at Urenui

	Condition requirement	Means of monitoring during period under review	Compliance achieved?
1.	Notification prior to and following construction and any maintenance works		N/A
2.	BPO to avoid or minimise discharge of silt or contaminants		N/A
3.	Area of disturbance minimised		N/A
4.	Structure removed and area reinstated if no longer required		N/A
5.	Review of consent	No review before consent expires in June 2021	N/A
Ove	erall assessment of environmental p	erformance in respect of this consent	N/A
Ove	erall assessment administrative perf	ormance in respect of this consent	N/A

Table 7 Summary of performance for Consent 5761-2 rock rip rap seawall at Urenui

	Condition requirement	Means of monitoring during period under review	Compliance achieved?
1.	Any changes to the structure require authorisation	Inspection	N/A
2.	Structure maintained to the satisfaction of the Council	Inspection	Yes
3.	Review of consent	Next scheduled in June 2021, if required	N/A
Ov	Overall assessment of environmental performance in respect of this consent		
Ov	erall assessment administrative perf	ormance in respect of this consent	High

Table 8 Summary of performance for Consent 6411-1 riverbank protection at Urenui

	Condition requirement	Means of monitoring during period under review	Compliance achieved?
1.	Notification prior to and following construction and any maintenance works	Received	Yes
2.	Structure to be maintained in accordance with documentation submitted in support of the application	Inspection	Yes
3.	BPO to avoid or minimise environmental effects		N/A

	Condition requirement	Means of monitoring during period under review	Compliance achieved?
4.	Consent holder to ensure area and volume of riverbed disturbance be minimised		N/A
5.	Review of consent	No review before consent expires in June 2021	N/A
Ov	Overall assessment of environmental performance in respect of this consent		
Ov	erall assessment administrative perf	ormance in respect of this consent	High

Table 9 Summary of performance for Consent 7007-2 rip-rap seawall at Urenui

	Condition requirement	Means of monitoring during period under review	Compliance achieved?
1.	Construction of a low level seawall in 2 stages as described in the application	Inspection	Yes
2.	Construction commence from east to west and be undertaken in a maximum of 2 stages	Inspection	Yes
3.	Dimensions of the wall as specified in the application	Inspection	Yes
4.	Excavated loose unconsolidated beach material only used for foreshore reinstatement purposes seaward of the structure	Inspection	Yes
5.	Notification prior to and following construction and any maintenance works	Notification received	Yes
6.	Area and volume of foreshore disturbance minimised as far as practicable	Inspection	Yes
7.	Erection of warning notices	Inspection	Yes
8.	Compliance with relevant noise standards	Inspection & no complaints received	Yes
9.	Construction of wall does not impact on areas, or access to areas, where penguins breed	Inspection confirmed nesting penguins were in the vicinity of the proposed wall. Measures were agreed with DOC that were implemented to avoid adverse effects.	Yes
10.	Works shall cease if archaeological remains are discovered	No archaeological remains discovered	Yes
11.	Adopt BPO	Inspection	Yes

Condition requirement	Means of monitoring during period under review	Compliance achieved?
12. Consent lapse in accordance with section 125 of the RMA		N/A
13. Review of consent	Next scheduled June 2021, if required	N/A
Overall assessment of environmental p	High	
Overall assessment administrative perfe	ormance in respect of this consent	High

Onaero

Table 10 Summary of performance for Consent 4590-2 bridge over Onaero River

	Condition requirement	Means of monitoring during period under review	Compliance achieved?
1.	Maintenance of bridge to satisfaction of Council	Inspections	Yes
2.	Consent holder to notify Council prior to undertaking maintenance works		N/A
3.	Consent holder to provide "As built" plan of structure	Supplied 2009	Yes
4.	Structure to be removed and area reinstated if and when required		N/A
5.	Review of consent	Next scheduled in June 2021, if required	N/A
Ove	erall assessment of environmental p	erformance in respect of this consent	High
Ove	Overall assessment administrative performance in respect of this consent		

Table 11 Summary of performance for Consent 5035-1 seawall at Onaero Beach

	Condition requirement	Means of monitoring during period under review	Compliance achieved?
1.	Structure to be maintained in accordance with documentation submitted in support of the application	Inspections	Yes
2.	Notification prior to maintenance works	Notification received	N/A
3.	Consent holder to prevent discharge of contaminants during maintenance		N/A

	Condition requirement	Means of monitoring during period under review	Compliance achieved?
4.	In situ beach material shall not be used for maintenance purposes		N/A
5.	Structure to be removed and area reinstated if and when no longer required		N/A
6.	Review of consent	Next scheduled in June 2016, if required	N/A
Ove	erall assessment of environmental p	erformance in respect of this consent	High
Ove	erall assessment administrative perf	ormance in respect of this consent	High

Waitara

Table 12 Summary of performance for Consent 4598-2 stormwater outlet, Waitara

	Condition requirement	Means of monitoring during period under review	Compliance achieved?
1.	Maintenance of structure to satisfaction of Council	Inspections	Yes
2.	Consent holder to notify Council prior to undertaking maintenance works		N/A
3.	Consent holder to provide "As built' survey of structure	Supplied	Yes
4.	Structure to be removed and reinstated if and when no longer required		N/A
5.	Review of consent	Next scheduled in June 2021, if required	N/A
	erall assessment of environmental perall assessment administrative perfe	High High	

Table 13 Summary of performance for Consent 4600-2 training works at Waitara

	Condition requirement	Means of monitoring during period under review	Compliance achieved?
1.	Consent holder to maintain structures	Inspections	Yes
2.	Notification prior to maintenance	Notification received	Yes

	Condition requirement	Means of monitoring during period under review	Compliance achieved?
3.	Maintenance does not increase the size of the structures		N/A
4.	Structures to be removed and area reinstated when no longer required		N/A
5.	Review of consent	Next scheduled June 2021, if required	N/A
Ove	erall assessment of environmental p	High	
Ov	erall assessment administrative perf	ormance in respect of this consent	High

Table 14 Summary of performance for Consent 4900-2 stormwater outfall structure at Waitara

	Condition requirement	Means of monitoring during period under review	Compliance achieved?
1.	Consent holder maintain structure	Inspections	Yes
2.	Notification prior to maintenance		N/A
3.	Structures to be removed and area reinstated when no longer required		N/A
4.	Review of consent	Next scheduled in June 2021, if required	N/A
Ove	erall assessment of environmental p	erformance in respect of this consent	High
Ov	erall assessment administrative perf	ormance in respect of this consent	High

Table 15 Summary of performance for Consent 6525-1 stormwater outlet structure at Waitara

	Condition requirement	Means of monitoring during period under review	Compliance achieved?
1.	Consent to be exercised in accordance with application	Inspection	Yes
2.	Consent holder to notify Council prior to commencement, and on completion of maintenance		N/A
3.	Area and volume of disturbance minimised		N/A
4.	In-situ materials not be used for construction purposes		N/A
5.	Lapse of consent		N/A

	Condition requirement	Means of monitoring during period under review	Compliance achieved?
6.	Review of consent	Next scheduled in June 2021, if required	N/A
Ov	rerall assessment of environmental p	High	
Ov	rerall assessment administrative perf	High	

Table 16 Summary of performance for Consent 7255-1 boat ramp, jetty and pontoons at Waitara

	Condition requirement	Means of monitoring during period under review	Compliance achieved?
1.	BPO to prevent or minimise adverse effects	Inspections	Yes
2.	Exercise of consent in accordance with documentation submitted in application	Inspections	Yes
3.	Structure to be maintained in safe and sound state		N/A
4.	Notification prior to and following construction and maintenance		N/A
5.	Area and volume of foreshore disturbance to be minimised and reinstated as practicable		N/A
6.	All practicable measures to prevent discharge of debris and/or contaminants to the river bed		N/A
7.	Signage required during construction and maintenance		N/A
8.	Structures removed and area reinstated when no longer required		N/A
9.	Lapse of consent		N/A
10.	Review of consent	Next scheduled in June 2021, if required	N/A
Ove	erall assessment of environmental p	erformance in respect of this consent	High
Ove	erall assessment administrative perf	ormance in respect of this consent	High

Bell Block

Table 17 Summary of performance for Consent 5102-4 rock wall at Bell Block

	Condition requirement	Means of monitoring during period under review	Compliance achieved?
1.	Consent to be exercised in accordance with documentation submitted with application	Inspections	Yes
2.	Structure to be maintained in a safe and sound condition	Inspections	Yes
3.	Baseline 'as built' survey plan required	Received	Yes
4.	Consent holder to notify Council prior to maintenance works		N/A
5.	Maintenance to comply with noise standards		N/A
6.	Structure to be removed and area reinstated if and when no longer required		N/A
7.	Review of consent	Next scheduled in June 2020, if required	N/A
Ov	erall assessment of environmental p	erformance in respect of this consent	High
Ov	erall assessment administrative perf	ormance in respect of this consent	High

N/A = not applicable

Waiwhakaiho

Table 18 Summary of performance for Consent 4585-2 groyne at Waiwhakaiho

	Condition requirement	Means of monitoring during period under review	Compliance achieved?
1.	Exercise of consent in accordance with application	Inspection	Yes
2.	Structure maintained in safe and sound condition	Inspection	Yes
3.	Baseline 'as built' survey required	Survey provided on 25 July 2008	Yes
4.	Notification prior to maintenance works		N/A
5.	Structure to be removed and area reinstated if no longer required		N/A
6.	Review of consent	Next scheduled in June 2020, if required	N/A
Ove	erall assessment of environmental p	erformance in respect of this consent	High
Ove	erall assessment administrative perf	High	

Table 19 Summary of performance for Consent 4603-2 footbridge at Waiwhakaiho

	Condition requirement	Means of monitoring during period under review	Compliance achieved?	
1.	Best practicable option to minimise environmental effects		N/A	
2.	Exercise of consent in accordance with application	Inspection	Yes	
3.	Structures to be maintained	Inspection	Yes	
4.	Notification prior to maintenance works	Notification received	Yes	
5.	Review of consent	Next scheduled in June 2020, if required	N/A	
Ov	erall assessment of environmental p	erformance in respect of this consent	High	
Ov	Overall assessment administrative performance in respect of this consent Hig			

Table 20 Summary of performance for Consent 7442-1 Te Rewa Rewa Bridge

	Condition requirement	Means of monitoring during period under review	Compliance achieved?
1.	Exercise of consent in accordance with application	Inspections	Yes
2.	Notification prior to works or maintenance		N/A
3.	Area and volume of disturbance minimised		N/A
4.	Sediment disturbance minimised		N/A
5.	Structure to be removed and area reinstated if no longer required		N/A
6.	Lapse of consent		N/A
7.	Review of consent	Next scheduled in June 2020, if required	N/A
	erall assessment of environmental p	High High	

Fitzroy and East End

Table 21 Summary of performance for Consent 4523-1 seawall (East End to Te Henui Stream)

	Condition requirement	Means of monitoring during period under review	Compliance achieved?
1.	Consent holder to notify Council prior to commencement, and on completion of maintenance		N/A
2.	Structure constructed and maintained in accordance with application	Inspections	Yes
3.	No refuelling of construction machinery within coastal marine area		N/A
4.	Construction to comply with noise standards		N/A
5.	In-situ beach material not to be used for construction purposes		N/A
6.	BPO to ensure minimal disturbance		N/A
7.	Structure to be removed and area reinstated, if and when no longer required		N/A
8.	Review of consent	No review before consent expires in June 2025	N/A
Ov	erall assessment of environmental p	High	
Ov	erall assessment administrative perf	High	

Table 22 Summary of performance for Consent 4586-2 boat ramp and rock protection at Fitzroy Beach

	Condition requirement	Means of monitoring during period under review	Compliance achieved?
1.	Exercise of consent in accordance with application	Inspection	Yes
2.	Structure maintained in safe and sound condition	Inspection	Yes
3.	Baseline "as built" survey required	Received	Yes
4.	Notification prior to maintenance works		N/A
5.	Structure to be removed and area reinstated if no longer required		N/A
6.	Review of consent	Next scheduled in June 2020, if required	N/A

Condition requirement	Means of monitoring during period under review	Compliance achieved?
Overall assessment of environmental performance in respect of this consent		High
Overall assessment administrative perfe	ormance in respect of this consent	High

Table 23 Summary of performance for Consent 4587-2 rock groyne at Te Henui Stream mouth

	Condition requirement	Means of monitoring during period under review	Compliance achieved?
1.	Exercise of consent in accordance with application	Inspection	Yes
2.	Structure maintained in safe and sound condition	Inspection	Yes
3.	Baseline "as built" survey required	Received	Yes
4.	Notification prior to maintenance works		N/A
5.	Structure to be removed and area reinstated if no longer required		N/A
6.	Review of consent	Next scheduled in June 2020, if required	N/A
Ove	erall assessment of environmental p	erformance in respect of this consent	High
Ove	erall assessment administrative perf	ormance in respect of this consent	High

Table 24 Summary of performance for Consent 4596-2 two stormwater outlet structures at Fitzroy and East End Beaches

	Condition requirement	Means of monitoring during period under review	Compliance achieved?
1.	Exercise of consent in accordance with documentation submitted in support of application	Inspections	Yes
2.	Consent holder to maintain structures in a safe and sound condition	Inspections	Yes
3.	Consent holder to supply 'as built' plan of structures	Provided	Yes
4.	Notification prior to maintenance		N/A

	Condition requirement	Means of monitoring during period under review	Compliance achieved?
5.	Gabions around the Fitzroy outlet to be covered at all times	Inspections	Yes
6.	Removal of foreign material should structure collapse		N/A
7.	Structures to be removed and area reinstated		N/A
8.	Review of consent	Next scheduled in June 2020, if required	N/A
Ov	erall assessment of environmental p	High	
Ov	erall assessment administrative perf	High	

Table 25 Summary of performance for Consent 6096-1 stormwater outlet structure at East End

	Condition requirement	Means of monitoring during period under review	Compliance achieved?
1.	Consent holder to notify Council prior to maintenance works		N/A
2.	Area and volume of disturbance minimised		N/A
3.	In-situ materials not be used for construction purposes		N/A
4.	Structure to be constructed and maintained in accordance with application	Inspections	Yes
5.	Structure to be removed and area reinstated, if and when no longer required		N/A
6.	Review of consent	No review before consent expires in June 2021	N/A
Ove	erall assessment of environmental p	erformance in respect of this consent	High
Ove	erall assessment administrative perf	ormance in respect of this consent	High

Table 26 Summary of performance for Consent 6242-1 rock rip rap at Te Henui

	Condition requirement	Means of monitoring during period under review	Compliance achieved?
1.	Consent holder to notify Council prior to construction and subsequent maintenance works	Notification received	Yes

	Condition requirement	Means of monitoring during period under review	Compliance achieved?
2.	Structure to be constructed in accordance with application	Inspection	Yes
3.	BPO to avoid or minimise environmental effects		N/A
4.	Area and volume of disturbance to be minimised		N/A
5.	Structure to be removed and area reinstated, if and when no longer required		N/A
6.	Review of consent	No review before consent expires in June 2020	N/A
Ov	erall assessment of environmental p	High	
Ov	erall assessment administrative perf	High	

New Plymouth City

Table 27 Summary of performance for Consent 4322-2 outfall structure for diversion of Mangaotuku Stream

	Condition requirement	Means of monitoring during period under review	Compliance achieved?
1.	Exercise of consent in accordance with application	Inspection	Yes
2.	Structure maintained in safe and sound condition	Inspection	Yes
3.	Notification prior to maintenance works		N/A
4.	BPO to prevent adverse environmental effects during maintenance		N/A
5.	Structure to be removed and area reinstated if no longer required		N/A
6.	Review of consent	Next scheduled in June 2020, if required	N/A
Ov	erall assessment of environmental p	High	
Ov	erall assessment administrative perf	High	

Table 28 Summary of performance for Consent 4592-2 outlet structure in Hongihongi Stream

	Condition requirement	Means of monitoring during period under review	Compliance achieved?
1.	Exercise of consent in accordance with application	Inspection	Yes
2.	Structure maintained in safe and sound condition	Inspection	No, gabion baskets to the left of outlet rusty and splitting
3.	Notification prior to maintenance works		N/A
4.	Structure to be removed and area reinstated if no longer required		N/A
5.	Review of consent	Next scheduled in June 2020, if required	N/A
Ove	erall assessment of environmental p	Improvement required	
Ove	erall assessment administrative perfe	ormance in respect of this consent	High

Table 29 Summary of performance for Consent 4594-2 outlet structure Mangaotuku Stream

	Condition requirement	Means of monitoring during period under review	Compliance achieved?
1.	Exercise of consent in accordance with application	Inspection	Yes
2.	Structure maintained in safe and sound condition	Inspection	Yes
3.	Baseline "as built" survey required	Received 4 November 2008	Yes
4.	Notification prior to maintenance works		N/A
5.	Structure to be removed and area reinstated if no longer required		N/A
6.	Review of consent	Next scheduled in June 2020, if required	N/A
Ov	erall assessment of environmental p	erformance in respect of this consent	High
Ov	erall assessment administrative perf	High	

Table 30 Summary of performance for Consent 4595-3 Eliot Street outfall

	Condition requirement	Means of monitoring during period under review	Compliance achieved?
1.	Any changes to the structure require authorisation	Inspection	N/A
2.	Structure maintained to the satisfaction of the Council	Inspection	Yes
3.	Review of consent	Next scheduled in June 2020, if required	N/A
Ov	erall assessment of environmental p	High	
Ov	erall assessment administrative perf	High	

Table 31 Summary of performance for Consent 4602-1 rock protection works along New Plymouth foreshore

	Condition requirement	Means of monitoring during period under review	Compliance achieved?
1.	Structural modifications to adhere to application		N/A
2.	Consent holder to provide plan of structure	Not received.	No – in progress
3.	Consent holder to develop and implement monitoring programme	Not recieved	No – in progress
4.	Consent holder to provide management strategy	Report ' A review of design and construction aspects of the New Plymouth walkway' received in November 2006	Yes
5.	Structure to be maintained to satisfaction of Council	Inspections	Yes
6.	Consent holder to notify Council prior to major maintenance	Notification received	Yes
7.	Structure to be removed, if and when no longer required		N/A
8.	Review of consent	No further review dates	N/A
Overall assessment of environmental performance in respect of this consent			High
Ov	erall assessment administrative perf	Good	

Table 32 Summary of performance for Consent 5160-2 stormwater outfall structure on New Plymouth foreshore

	Condition requirement	Means of monitoring during period under review	Compliance achieved?
1.	Any changes to the structure require authorisation	Inspection	N/A
2.	Structure maintained to the satisfaction of the Council	Inspection	Yes
3.	Review of consent	Next scheduled in June 2021, if required	N/A
Ov	Overall assessment of environmental performance in respect of this consent		High
Ov	erall assessment administrative perf	ormance in respect of this consent	High

Table 33 Summary of performance for Consent 5182-2 stormwater outfall structure on Ngamotu Beach

	Condition requirement	Means of monitoring during period under review	Compliance achieved?
1.	Any changes to the structure require authorisation	Inspection	N/A
2.	Structure maintained to the satisfaction of the Council	Inspection	Yes
3.	Review of consent	Next scheduled in June 2021, if required	N/A
Ov	Overall assessment of environmental performance in respect of this consent		High
Ov	erall assessment administrative perf	ormance in respect of this consent	High

N/A = not applicable

Back Beach

Table 34 Summary of performance for Consent 6553-1 boat ramp at Paritutu/Back Beach

	Condition requirement	Means of monitoring during period under review	Compliance achieved?
1.	BPO to avoid or minimise environmental effects		N/A
2.	Exercise of consent in accordance with application	Inspections	Yes
3.	Written notification prior to exercise of consent		N/A
4.	No re-fuelling of construction machinery within coastal marine area		N/A

	Condition requirement	Means of monitoring during period under review	Compliance achieved?
5.	Area and volume of foreshore disturbance minimised		N/A
6.	Signage to ensure public safety during construction		N/A
7.	BPO to avoid or minimise discharge of concrete slurry or debris		N/A
8.	Lapse of consent		N/A
9.	Review of consent	Due to expire June 2020	N/A
Ove	erall assessment of environmental p	erformance in respect of this consent	High
Ove	erall assessment administrative perf	ormance in respect of this consent	High

Oakura

Table 35 Summary of performance for Consent 4583-2 to erect, place and maintain rock boulder protection works, and to occupy coastal space at the mouth of the Oakura River

	Condition requirement	Means of monitoring during period under review	Compliance achieved?
1.	Exercise of consent in accordance with application	Inspection	Yes
2.	Structure maintained in safe and sound condition	Inspection	Yes
3.	Baseline "as built" survey required	Received	Yes
4.	Notification prior to maintenance works		N/A
5.	Structure to be removed and area reinstated if no longer required		N/A
6.	Review of consent	Next scheduled in June 2020, if required	N/A
Ov	erall assessment of environmental p	erformance in respect of this consent	High
Ov	erall assessment administrative perf	ormance in respect of this consent	High

N/A = not applicable

Table 36 Summary of performance for Consent 4584-2 boat ramp, foreshore protection works and other associated structures at Oakura

	Condition requirement	Means of monitoring during period under review	Compliance achieved?
1.	Exercise of consent in accordance with application	Inspection	Yes
2.	Structure maintained in safe and sound condition	Inspection	Yes
3.	Baseline "as built" survey required	Received	Yes
4.	Notification prior to maintenance works		N/A
5.	Structure to be removed and area reinstated if no longer required		N/A
6.	Review of consent	Next scheduled in June 2019, if required	N/A
Ov	erall assessment of environmental p	erformance in respect of this consent	High
Ov	erall assessment administrative perf	ormance in respect of this consent	High

Table 37 Summary of performance for Consent 5223-3 stormwater outfall structure, including boulder rip rap at Oakura

	Condition requirement	Means of monitoring during period under review	Compliance achieved?
1.	Any changes to the structure require authorisation	Inspection	N/A
2.	Structure maintained to the satisfaction of the Council	Inspection	Yes
3.	Review of consent	Next scheduled in June 2020, if required	N/A
	erall assessment of environmental perall assessment administrative perf	erformance in respect of this consent ormance in respect of this consent	High High

N/A = not applicable

Table 38 Summary of performance for Consent 5412-3 boulder rip rap protection at Oakura Beach

	Condition requirement	Means of monitoring during period under review	Compliance achieved?
1.	Any changes to the structure require authorisation	Inspection	N/A
2.	Structure maintained to the satisfaction of the Council	Inspection	Yes
3.	Review of consent	Next scheduled in June 2020, if required	N/A

Condition requirement	Means of monitoring during period under review	Compliance achieved?	
Overall assessment of environmental p	erformance in respect of this consent	High	
Overall assessment administrative perfo	ormance in respect of this consent	High	

Table 39 Summary of performance for Consent 5523-3 boulder rip rap protection around Wairau Stream,
Oakura Beach

	Condition requirement	Means of monitoring during period under review	Compliance achieved?
1.	Any changes to the structure require authorisation	Inspection	N/A
2.	Structure maintained to the satisfaction of the Council	Inspection	Yes
3.	Review of consent	Next scheduled in June 2020, if required	N/A
Overall assessment of environmental performance in respect of this consent Overall assessment administrative performance in respect of this consent		High High	

N/A = not applicable

Table 40 Summary of performance for Consent 6270-1 rock rip rap protection in Oakura River estuary

	Condition requirement	Means of monitoring during period under review	Compliance achieved?
1.	BPO to minimise effects on water quality		N/A
2.	Consent holder to notify Council prior to commencement of works or any major maintenance works		N/A
3.	Structures to be constructed in accordance with application	Inspections	Yes
4.	Area and volume of disturbance to be minimised		N/A
5.	Timing of works		N/A
6.	Structure to be removed and area reinstated, if and when no longer required		N/A
7.	Lapse of consent		N/A
8.	Review of consent	Consent expires 2020	N/A

Condition requirement	Means of monitoring during period under review	Compliance achieved?
Overall assessment of environmental p	erformance in respect of this consent	High
Overall assessment administrative perfo	ormance in respect of this consent	High

During the year, NPDC demonstrated a high level of environmental and high level of administrative performance with the resource consents as defined in Section 1.1.4.

3.5 Recommendations from the 2016-2017 Report

As a result of the 2016-2017 monitoring programme it was recommended:

- 1. THAT in the first instance an annual site visit is carried out by Council staff on all coastal structures in the New Plymouth district. These visits should include photographs from pre-determined photocontrol points.
- 2. THAT should there be issues with environmental or administrative performance in 2017-2018, monitoring may be adjusted to reflect any additional investigation or intervention as found necessary.
- 3. THAT additional visits and photographs should be taken following any alterations or additions, and after major storms.
- 4. THAT the monitoring recommendations outlined in Section 3.2 are adopted.
- 5. THAT NPDC should notify the Council via email to worknotification@trc.govt.nz prior to and following any maintenance work on coastal structures.
- 6. THAT NPDC should provide a summary of maintenance of coastal structures on an annual basis (preferably at the end of the monitoring period, in July).

Recommendations 1, 3, 5 and 6 were implemented during the year under review. It was not required to implement recommendation 2 during the monitoring year. The Council is working with NPDC to ensure additional, structure-specific monitoring is incorporated into the future monitoring of these structures, in order to address recommendation 4.

3.6 Alterations to monitoring programmes for 2017-2018

In designing and implementing the monitoring programmes for coastal structures in the region, the Council has taken into account:

- the extent of information already made available through monitoring or other means to date;
- its relevance under the RMA:
- the Council's obligations to monitor consented activities and their effects under the RMA;
- the record of administrative and environmental performances of the consent holder; and
- · reporting to the regional community.

The Council also takes into account the scope of assessments required at the time of renewal of permits, and the need to maintain a sound understanding of industrial processes within Taranaki exercising resource consents.

It is proposed that for the 2018-2019 programme the suggested changes regarding recommendations from the Tonkin and Taylor reports (2001 & 2014) and surveying begin as soon as possible. Recommendations 1, 2, 3, 5 and 6 from the 2016-2017 monitoring period should remain the same.

It should be noted that the proposed programme represents a reasonable and risk-based level of monitoring for the site(s) in question. The Council reserves the right to subsequently adjust the programme from that initially prepared, should the need arise if potential or actual non-compliance is determined at any time during 2018-2019.

4 Recommendations

As a result of the 2017-2018 monitoring programme it is recommended:

- 1. THAT in the first instance an annual site visit is carried out by Council staff on all coastal structures in the New Plymouth district. These visits should include photographs from pre-determined photocontrol points.
- 2. THAT should there be issues with environmental or administrative performance in 2018-2019, monitoring may be adjusted to reflect any additional investigation or intervention as found necessary.
- 3. THAT additional visits and photographs should be taken following any alterations or additions, and after major storms.
- 4. THAT NPDC finalises an RFP for additional monitoring of coastal structures, to the satisfaction of the Council, as soon as reasonably practicable.
- 5. THAT NPDC should notify the Council via email to worknotification@trc.govt.nz prior to and following any maintenance work on coastal structures.
- 6. THAT NPDC should provide a summary of maintenance of coastal structures on an annual basis (preferably at the end of the monitoring period, in July).
- 7. THAT the option for a review of resource consent 4584-2 in June 2019, as set out in condition six, not be exercised, on the grounds that the consents were adequately preventing adverse environmental effects.
- 8. THAT the structures authorised by the following consents are incorporated into 2018-2019 monitoring programme: 7649-1.1, 7718-1.1, 9287-1, 9328-1, 10132-1.1, 10437-1.1 and 10528-1.

For further information on analytical methods, contact a Science Services Manager.

Glossary of common terms and abbreviations

The following abbreviations and terms are used within this report:

g/m³ Grams per cubic metre, and equivalent to milligrams per litre (mg/L). In water, this is

also equivalent to parts per million (ppm), but the same does not apply to gaseous

mixtures.

Groyne A solid structure built from the shore out to the ocean that is designed to control

erosion. It may also be referred to as a spur or breakwater.

Incident An event that is alleged or is found to have occurred that may have actual or potential

environmental consequences or may involve non-compliance with a consent or rule in a regional plan. Registration of an incident by the Council does not automatically mean

such an outcome had actually occurred.

Incident Register Contains a list of events recorded by the Council on the basis that they may have the

potential or actual environmental consequences that may represent a breach of a

consent or provision in a Regional Plan.

Intervention Action/s taken by Council to instruct or direct actions be taken to avoid or reduce the

likelihood of an incident occurring.

Investigation Action taken by Council to establish what were the circumstances/events surrounding

an incident including any allegations of an incident.

MLWS Mean low water spring.

Mole A structure in the water usually made of stone used as a breakwater or a pier.

Resource consent Refer Section 87 of the RMA. Resource consents include land use consents (Sections 9

and 13 of the RMA), coastal permits (Sections 12, 14 and 15), water permits (Section 14)

and discharge permits (Section 15).

Revetment A facing of stones, sandbags etc., to protect a wall, embankment etc.

Rip rap A type of revetment style using loose but interlocked boulders.

RMA Resource Management Act 1991 and subsequent amendments.

Bibliography and references

- Gibb J. G., 1996a: Strategic options for the training moles at the Waitara River mouth, Tai Hauauru, New Plymouth District. Report for NPDC. CR 96/8.
- Gibb, Dr. J.G., 1997: Strategic Options for the Sustainable Management of Coastal Erosion along Urenui Beach, New Plymouth District.
- Gibb, Dr. J.G., 1999: Performance of the Waitara River mouth groynes. Unpublished report for New Plymouth District Council.
- Lumsden, J.L., 1993: Report on Shoreline Erosion Adjacent to Seawall at Bell Block North Taranaki.
 Unpublished Report to the Taranaki Regional Council.
- Lumsden, J.L., 1995: Report on Shoreline Erosion Adjacent to the Bell Block Seawall North Taranaki.

 Unpublished Report to the New Plymouth District Council.
- McComb, P. *et al.*, 2005: Urenui Beach: A review of coastal management and assessment options. ASR Marine Consulting and Research.
- MetOcean Solutions Limited, 2016: Waitara East Beach: Assessment and analysis of erosion.
- Todd, D., 2004: Taranaki Regional Council Coastal Survey Procedures Manual. Produced by DTec Consulting Limited for Taranaki Regional Council.
- Tonkin and Taylor Ltd. 2001. Taranaki Regional Council. Compliance Monitoring Programme for Coastal Structures. Unpublished Report to the Taranaki Regional Council.
- Tonkin and Taylor Ltd. (2014). Taranaki Regional Council. Coastal Structure Monitoring Specification.

 Unpublished Report to the Taranaki Regional Council.
- Taranaki Regional Council, 2007: NPDC Coastal Structures Monitoring Programme Annual Report 2002-2007. Technical Report 2007-92.
- Taranaki Regional Council, 2008: NPDC Coastal Structures Monitoring Programme Annual Report 2007-2008. Technical Report 2008-44.
- Taranaki Regional Council, 2009: NPDC Coastal Structures Monitoring Programme Annual Report 2008-2009. Technical Report 2009-76.
- Taranaki Regional Council, 2010: NPDC Coastal Structures Monitoring Programme Annual Report 2009-2010. Technical Report 2010-83.
- Taranaki Regional Council, 2011: NPDC Coastal Structures Monitoring Programme Annual Report 2010-2011. Technical Report 2011-51.
- Taranaki Regional Council, 2012: NPDC Coastal Structures Monitoring Programme Annual Report 2011-2012. Technical Report 2012-57.
- Taranaki Regional Council, 2013: NPDC Coastal Structures Monitoring Programme Report 2012-2014.

 Technical Report 2013-89.
- Taranaki Regional Council, 2015: NPDC Coastal Structures Monitoring Programme Report 2014-2015.

 Technical Report 2015-113.
- Taranaki Regional Council, 2016: NPDC Coastal Structures Monitoring Programme Report 2015-2016.

 Technical Report 2016-44.
- Taranaki Regional Council, 2017: NPDC Coastal Structures Monitoring Programme Report 2016-2017. Technical Report 2017-89.

Appendix I

Resource consents held by NPDC

(For a copy of the signed resource consent please contact the TRC consent department)

Name of New Plymouth District Council

Consent Holder: Private Bag 2025

NEW PLYMOUTH 4342

Consent Granted

Date:

8 May 2009

Conditions of Consent

Consent Granted: To use and maintain a boat ramp on the true left bank of

the Tongaporutu River Estuary and to occupy the related coastal space at or about (NZTM) 1738669E-5702104N

Expiry Date: 1 June 2027

Review Date(s): June 2015, June 2021

Site Location: Clifton Road, true left bank of the Tongaporutu River

Legal Description: Sec 35 Blk IV Mimi SD

Catchment: Tasman

Tongaporutu

General conditions

- a) On receipt of a requirement from the Chief Executive, Taranaki Regional Council the consent holder shall, within the time specified in the requirement, supply the information required relating to the exercise of this consent.
- b) Unless it is otherwise specified in the conditions of this consent, compliance with any monitoring requirement imposed by this consent must be at the consent holder's own expense.
- c) The consent holder shall pay to the Council all required administrative charges fixed by the Council pursuant to section 36 in relation to:
 - i) the administration, monitoring and supervision of this consent; and
 - ii) charges authorised by regulations.

Special conditions

- 1. The consent holder shall maintain the structure in a safe and sound condition, so that it continues to function effectively as a boat ramp.
- 2. The consent holder shall notify the Chief Executive, Taranaki Regional Council, in writing at least 48 hours prior to commencement and upon completion of any maintenance works which would involve disturbance of or deposition to the river bed or discharges to water. Notification shall include the consent number and a brief description of the activity consented and be emailed to worknotification@trc.govt.nz. Notification by fax or post is acceptable only if the consent holder does not have access to email.
- 3. Except with the written agreement of the Chief Executive, Taranaki Regional Council, the structure shall be removed and the area reinstated, if and when it is no longer required. A further resource consent may be required to authorise the removal of the structure, and the consent holder is advised to seek advice from the Council on this matter.
- 4. In accordance with section 128 and section 129 of the Resource Management Act 1991, the Taranaki Regional Council may serve notice of its intention to review, amend, delete or add to the conditions of this resource consent by giving notice of review during the month of June 2015 and/or June 2021, for the purpose of ensuring that the conditions are adequate to deal with any adverse effects on the environment arising from the exercise of this resource consent, which were either not foreseen at the time the application was considered or which it was not appropriate to deal with at the time.

Signed at Stratford on 8 May 2009

For and on behalf of Taranaki Regional Council

Director-Resource Management

Name of New Plymouth District Council

Consent Holder: Private Bag 2025 NEW PLYMOUTH

Consent Granted Date:

27 November 2002

Conditions of Consent

Consent Granted: To construct, place and maintain riverbank protection

works at the Urenui Beach Motor camp boat ramp in the coastal marine area of the Urenui River estuary at or about

GR: Q19:307-449

Expiry Date: 1 June 2021

Review Date(s): June 2009, June 2015

Site Location: Urenui Motor Camp Boat Ramp, Urenui Estuary

Legal Description: Pt Sec 29 Urenui Tn Belt Blk III Waitara SD

Catchment: Urenui

Consent 4019-2

General conditions

- a) On receipt of a requirement from the Chief Executive, Taranaki Regional Council (hereinafter the Chief Executive), the consent holder shall, within the time specified in the requirement, supply the information required relating to the exercise of this consent.
- b) Unless it is otherwise specified in the conditions of this consent, compliance with any monitoring requirement imposed by this consent must be at the consent holder's own expense.
- c) The consent holder shall pay to the Council all required administrative charges fixed by the Council pursuant to section 36 in relation to:
 - i) the administration, monitoring and supervision of this consent; and
 - ii) charges authorised by regulations.

Special conditions

- 1. The consent holder shall notify the Taranaki Regional Council at least 48 hours prior to the commencement and upon completion of the initial construction and again at least 48 hours prior to and upon completion of any maintenance works which would involve disturbance of or deposition to the estuary or discharges to water.
- 2. The consent holder shall adopt the best practicable option to avoid or minimise the discharge of silt or other contaminants into water or onto the estuary and to avoid or minimise the disturbance of the estuary and any adverse effects on water quality.
- 3. The consent holder shall ensure that the area and volume of estuary disturbance shall, so far as is practicable, be minimised and any areas which are disturbed shall, so far as is practicable, be reinstated.
- 4. The Structure authorised by this consent shall be removed and the area reinstated, if and when the structure is no longer required. The consent holder shall notify the Taranaki Regional Council at least 48 hours prior to the structure's removal and reinstatement.
- In accordance with section 128 and section 129 of the Resource Management Act 1991, the Taranaki Regional Council may serve notice of its intention to review, amend, delete or add to the conditions of this resource consent by giving notice of review during the month of June 2009 and/or June 2015, for the purpose of ensuring that the conditions are adequate to deal with any adverse effects on the environment arising from the exercise of this resource consent, which were either not foreseen at the time the application was considered or which it was not appropriate to deal with at the time.

For and on behalf of

Signed at Stratford on 27 November 2002

Taranaki Regional Council	
Director-Resource Management	

Name of New Plymouth District Council

Consent Holder: Private Bag 2025

NEW PLYMOUTH 4342

Consent Granted

Date:

8 May 2009

Conditions of Consent

Consent Granted: To use and maintain a boat ramp in the Urenui River

Estuary and occupy the related coastal space at or about

(NZTM) 1720465E-5683281N

Expiry Date: 1 June 2027

Review Date(s): June 2015, June 2021

Site Location: Urenui Domain

Legal Description: Urenui River Estuary Blk II Upper Waitara SD

Catchment: Tasman Sea

Urenui

General conditions

- a) On receipt of a requirement from the Chief Executive, Taranaki Regional Council the consent holder shall, within the time specified in the requirement, supply the information required relating to the exercise of this consent.
- b) Unless it is otherwise specified in the conditions of this consent, compliance with any monitoring requirement imposed by this consent must be at the consent holder's own expense.
- c) The consent holder shall pay to the Council all required administrative charges fixed by the Council pursuant to section 36 in relation to:
 - i) the administration, monitoring and supervision of this consent; and
 - ii) charges authorised by regulations.

Special conditions

- 1. The consent holder shall maintain the structure in a safe and sound condition, so that it continues to function effectively as a boat ramp.
- 2. The consent holder shall notify the Chief Executive, Taranaki Regional Council, in writing at least 48 hours prior to commencement and upon completion of any maintenance works which would involve disturbance of or deposition to the river bed or discharges to water. Notification shall include the consent number and a brief description of the activity consented and be emailed to worknotification@trc.govt.nz. Notification by fax or post is acceptable only if the consent holder does not have access to email.
- 3. The consent holder is required to provide, within six months of granting this consent, a baseline "as built" survey plan of the structure showing the position, length, width and height. This shall be updated following any maintenance that results in significant change to the dimensions of the structure.
- 4. Except with the written agreement of the Chief Executive, Taranaki Regional Council, the boat ramp shall be removed and the area reinstated, if and when it is no longer required. A further resource consent may be required to authorise the removal of the structure, and the consent holder is advised to seek advice from the Council on this matter.

Consent 4065-3

5. In accordance with section 128 and section 129 of the Resource Management Act 1991, the Taranaki Regional Council may serve notice of its intention to review, amend, delete or add to the conditions of this resource consent by giving notice of review during the month of June 2015 and/or June 2021, for the purpose of ensuring that the conditions are adequate to deal with any adverse effects on the environment arising from the exercise of this resource consent, which were either not foreseen at the time the application was considered or which it was not appropriate to deal with at the time.

Signed at Stra	atford on 8	3 May	2009
----------------	-------------	-------	------

For and on behalf of Taranaki Regional Council	
Director-Resource Management	

Name of New Plymouth District Council

Consent Holder: Private Bag 2025

NEW PLYMOUTH

Consent Granted

Date:

27 November 2002

Conditions of Consent

Consent Granted: To construct, place and maintain riverbank protection

works in the coastal marine area of the Urenui River estuary below the Camp Manager's residence at the Urenui Beach Motor Camp at or about GR: Q19:305-450

Expiry Date: 1 June 2021

Review Date(s): June 2009, June 2015

Site Location: Urenui Motor Camp Boat Ramp, Urenui Estuary

Legal Description: Pt Sec 29 Urenui Tn Blk Blk III Waitara SD

Catchment: Urenui

Consent 4183-2

General conditions

- a) On receipt of a requirement from the Chief Executive, Taranaki Regional Council (hereinafter the Chief Executive), the consent holder shall, within the time specified in the requirement, supply the information required relating to the exercise of this consent.
- b) Unless it is otherwise specified in the conditions of this consent, compliance with any monitoring requirement imposed by this consent must be at the consent holder's own expense.
- c) The consent holder shall pay to the Council all required administrative charges fixed by the Council pursuant to section 36 in relation to:
 - i) the administration, monitoring and supervision of this consent; and
 - ii) charges authorised by regulations.

Special conditions

- 1. The consent holder shall notify the Taranaki Regional Council at least 48 hours prior to the commencement and upon completion of the initial construction and again at least 48 hours prior to and upon completion of any maintenance works which would involve disturbance of or deposition to the estuary or discharges to water.
- 2. The consent holder shall adopt the best practicable option to avoid or minimise the discharge of silt or other contaminants into water or onto the estuary and to avoid or minimise the disturbance of the estuary and any adverse effects on water quality.
- 3. The consent holder shall ensure that the area and volume of estuary disturbance shall, so far as is practicable, be minimised and any areas which are disturbed shall, so far as is practicable, be reinstated.
- 4. The Structure authorised by this consent shall be removed and the area reinstated, if and when the structure is no longer required. The consent holder shall notify the Taranaki Regional Council at least 48 hours prior to the structure's removal and reinstatement.
- In accordance with section 128 and section 129 of the Resource Management Act 1991, the Taranaki Regional Council may serve notice of its intention to review, amend, delete or add to the conditions of this resource consent by giving notice of review during the month of June 2009 and/or June 2015, for the purpose of ensuring that the conditions are adequate to deal with any adverse effects on the environment arising from the exercise of this resource consent, which were either not foreseen at the time the application was considered or which it was not appropriate to deal with at the time.

For and on behalf of

Signed at Stratford on 27 November 2002

Taranaki Regional Council	
Director-Resource Management	

Coastal Permit

Pursuant to the Resource Management Act 1991 a resource consent is hereby granted by the Taranaki Regional Council

Name of New Plymouth District Council

Consent Holder: Private Bag 2025

NEW PLYMOUTH 4342

Consent Granted

Date:

27 March 2008

Conditions of Consent

Consent Granted: To erect an outfall structure on the foreshore or seabed,

and to occupy the associated coastal space, for diversion of the Mangaotuku Stream in the Huatoki catchment for flood control purposes at or about 2602721E-6238309N

Expiry Date: 1 June 2026

Review Date(s): June 2014, June 2020

Site Location: Foreshore, St Aubyn Street, adjacent to Egmont Street,

New Plymouth

Legal Description: Lot 1 DP 17494

Catchment: Tasman Sea

Huatoki

Tributary: Mangaotuku

General conditions

- a) On receipt of a requirement from the Chief Executive, Taranaki Regional Council the consent holder shall, within the time specified in the requirement, supply the information required relating to the exercise of this consent.
- b) Unless it is otherwise specified in the conditions of this consent, compliance with any monitoring requirement imposed by this consent must be at the consent holder's own expense.
- c) The consent holder shall pay to the Council all required administrative charges fixed by the Council pursuant to section 36 in relation to:
 - i) the administration, monitoring and supervision of this consent; and
 - ii) charges authorised by regulations.

Special conditions

- 1. The exercise of this consent shall be undertaken generally in accordance with the documentation submitted in support of application 5067. In the case of any contradiction between the documentation submitted in support of application 5067 and the conditions of this consent, the conditions of this consent shall prevail.
- 2. The consent holder shall maintain the structure in a safe and sound condition to the satisfaction of the Chief Executive, Taranaki Regional Council.
- 3. The consent holder shall notify the Chief Executive, Taranaki Regional Council, in writing at least 48 hours prior to the commencement and upon completion of any maintenance works which would involve disturbance of or deposition to the sea bed or discharges to water. Notification shall include the consent number and a brief description of the activity consented and be emailed to worknotification@trc.govt.nz. Notification by fax or post is acceptable only if the consent holder does not have access to email.
- 4. The consent holder shall at all times adopt the best practicable option, as defined in section 2 of the Resource Management Act 1991, to prevent or minimise any adverse effects on the environment while undertaking maintenance on the structure, as provided for in conditions 2 and 3 of this consent.
- 5. The resource consent holder shall remove all structures licensed by this consent, to the satisfaction of the Chief Executive, Taranaki Regional Council, if and when these structures become no longer necessary. A specific resource consent to remove any structure may be required.

Consent 4322-2

6. In accordance with section 128 and section 129 of the Resource Management Act 1991, the Taranaki Regional Council may serve notice of its intention to review, amend, delete or add to the conditions of this resource consent by giving notice of review during the month of June 2014 and/or June 2020, for the purpose of ensuring that the conditions are adequate to deal with any adverse effects on the environment arising from the exercise of this resource consent, which were either not foreseen at the time the application was considered or which it was not appropriate to deal with at the time.

Signed at Stratford on 27 March 2008

For and on behalf of
Taranaki Regional Council
Director-Resource Management

COASTAL PERMIT

Pursuant to the RESOURCE MANAGEMENT ACT 1991
a change to special condition 1 of
resource consent TRK944523
is hereby granted by the
Taranaki Regional Council

[The original consent was granted by the Minister of Conservation on 23 November 1994]

Name of NEW PLYMOUTH DISTRICT COUNCIL Consent Holder: PRIVATE BAG 2025 NEW PLYMOUTH

Change to

Conditions Date: 30 May 1995

CONDITIONS OF CONSENT

Consent Granted:TO ERECT AND MAINTAIN [INCLUDING THE EXISTING SEAWALL]

A ROCKWALL FROM THE TE HENUI STREAM MOUTH TO IN
FRONT OF THE EAST END SURF LIFESAVING CLUBROOMS
TOTALLING APPROXIMATELY 290 METRES

Expiry Date:1 June 2025 [Granted: 23 November 1994]

Review Date[s]:June 1995, June 2005 and June 2015

For General, Standard and Special Conditions pertaining to this consent please see reverse side of this document.

GENERAL CONDITIONS

- a)The consent holder shall provide on request by the General Manager, Taranaki Regional Council, plans, specifications and maintenance programmes of works associated with the exercise of the consent, showing that the conditions of the consent are able to be met.
- b)The standards, techniques and frequency of monitoring of the consent shall be to the specific approval of the General Manager, Taranaki Regional Council.
- c)The consent holder shall pay all charges required by the General Manager, Taranaki Regional Council, to enable recovery of the actual and reasonable costs incurred in administration, monitoring and supervision of the consent.

SPECIAL CONDITIONS

- 1)THAT the seawall shall be designed, constructed and maintained in the manner, and to the specifications, outlined in the plans and documentation submitted in support of application 95/066.
- 2)THAT immediately following completion of the seawall, the consent holder shall suitably revegetate the construction site, to the satisfaction of the General Manager, Taranaki Regional Council.
- 3)THAT the consent holder shall monitor the beach profile of both East End and Fitzroy beaches at: -six month intervals; or
- -immediately following storm events as requested by the Taranaki Regional Council in order to determine whether erosion of the beach profile is occurring.
- 4)THAT if the monitoring required by special condition 3 above shows that long term erosion of the beach profile is occurring which results in deterioration of the recreational value of East End beach and/or Fitzroy beach, the consent holder shall mitigate such erosion to the satisfaction of the General Manager, Taranaki Regional Council.
- 5)THAT the consent holder shall produce, via an appropriate public process, a coastal erosion management strategy for that part of the coast between the Te Henui Stream and the Waiwhakaiho River, which outlines how long term stabilisation and preservation of the beach profile through this area will be achieved. Such a plan is to be produced by 1 June 1995.
- 6)THAT the Taranaki Regional Council may review any or all of the conditions of this consent by giving notice of review during the six months following production of the coastal erosion management strategy [required by special condition 5 above], for the purpose of ensuring that the conditions are adequate to deal with the implications of the coastal erosion management strategy.

TRK944523

7)THAT the Taranaki Regional Council may review any or all of the conditions of this consent by giving notice of review during June 1995 and/or June 2005 and/or June 2015, for the purpose of ensuring that the conditions are adequate to deal with any adverse effects of the seawall on the environment.
Signed at Stratford on 30 May 1995

igned at Stratford on 30 May 1995	For and on behalf of TARANAKI REGIONAL COUNCIL	
	OPERATIONS MANAGER	_

Name of New Plymouth District Council

Consent Holder: Private Bag 2025

NEW PLYMOUTH 4342

Consent Granted

Date:

14 May 2008

Conditions of Consent

Consent Granted: To erect, place and maintain rock boulder protection works,

and to occupy the associated coastal space, in the Oakura River Estuary within the coastal marine area at or about

2592827E-6232210N

Expiry Date: 1 June 2026

Review Date(s): June 2014, June 2020

Site Location: Oakura River Estuary, Oakura

Legal Description: Pt Section 12 Oakura TN Belt II Wairau SD

Catchment: Tasman

Oakura

General conditions

- a) On receipt of a requirement from the Chief Executive, Taranaki Regional Council the consent holder shall, within the time specified in the requirement, supply the information required relating to the exercise of this consent.
- b) Unless it is otherwise specified in the conditions of this consent, compliance with any monitoring requirement imposed by this consent must be at the consent holder's own expense.
- c) The consent holder shall pay to the Council all required administrative charges fixed by the Council pursuant to section 36 in relation to:
 - i) the administration, monitoring and supervision of this consent; and
 - ii) charges authorised by regulations.

Special conditions

- 1. The exercise of this consent shall be undertaken generally in accordance with the documentation submitted in support of application 5080. In the case of any contradiction between the documentation submitted in support of application 5080 and the conditions of this consent, the conditions of this consent shall prevail.
- 2. The consent holder shall maintain the structure[s] in a safe and sound condition to the satisfaction of the Chief Executive, Taranaki Regional Council.
- 3. The consent holder is required to provide, within six months of granting this consent, a baseline "as built" survey plan of the structure showing its position, length, width and height, and front slope. This shall be updated following any maintenance that results in significant change to the dimensions of the structure.
- 4. The consent holder shall notify the Chief Executive, Taranaki Regional Council, in writing at least 48 hours prior to the commencement and upon completion of any maintenance works which would involve disturbance of or deposition to the river/sea bed or discharges to water. Notification shall include the consent number and a brief description of the activity consented and be emailed to worknotification@trc.govt.nz. Notification by fax or post is acceptable only if the consent holder does not have access to email.
- 5. The structure authorised by this consent shall be removed and the area reinstated, if and when the structure is no longer required. A further resource consent may be required to authorise removal of the structure and the consent holder is advised to seek advice from the Council on this matter.

Consent 4583-2

6. In accordance with section 128 and section 129 of the Resource Management Act 1991, the Taranaki Regional Council may serve notice of its intention to review, amend, delete or add to the conditions of this resource consent by giving notice of review during the month of June 2014 and/or June 2020, for the purpose of ensuring that the conditions are adequate to deal with any adverse effects on the environment arising from the exercise of this resource consent, which were either not foreseen at the time the application was considered or which it was not appropriate to deal with at the time.

Signed at Stratford on 14 May 2008

For and on behalf of Taranaki Regional Council
Director-Resource Management

Name of New Plymouth District Council

Consent Holder: Private Bag 2025

NEW PLYMOUTH 4342

Consent Granted

Date:

14 May 2008

Conditions of Consent

Consent Granted: To erect, place and maintain a boat ramp, foreshore

protection works and other associated structures, and to occupy the associated coastal space, within the coastal

marine area at Oakura Beach at or about 1681997E-5670029N to 1681424E-5669775N

Expiry Date: 1 June 2025

Review Date(s): June 2013, June 2019

Site Location: Foreshore Oakura Beach, Oakura

Legal Description: Beach/foreshore area adjacent to Lots 20, 37 & Pt Lot 17

DP 6580 Lot 4 DP 7870 Lot 3 DP 11994

Catchment: Tasman

Waimoku Wairau

General conditions

- a) On receipt of a requirement from the Chief Executive, Taranaki Regional Council the consent holder shall, within the time specified in the requirement, supply the information required relating to the exercise of this consent.
- b) Unless it is otherwise specified in the conditions of this consent, compliance with any monitoring requirement imposed by this consent must be at the consent holder's own expense.
- c) The consent holder shall pay to the Council all required administrative charges fixed by the Council pursuant to section 36 in relation to:
 - i) the administration, monitoring and supervision of this consent; and
 - ii) charges authorised by regulations.

Special conditions

- 1. The exercise of this consent shall be undertaken generally in accordance with the documentation submitted in support of application 5081. In the case of any contradiction between the documentation submitted in support of application 5081 and the conditions of this consent, the conditions of this consent shall prevail.
- 2. The consent holder shall maintain the structures[s] in a safe and sound condition to the satisfaction of the Chief Executive, Taranaki Regional Council.
- 3. The consent holder is required to provide, within six months of granting this consent, a baseline "as built" survey plan of the structures showing position, length, width and height, and front slope (where appropriate). This shall be updated following any maintenance that results in significant change to the dimensions of the structures.
- 4. The consent holder shall notify the Chief Executive, Taranaki Regional Council, in writing at least 48 hours prior to the commencement and upon completion of any maintenance works which would involve disturbance of or deposition to the river/sea bed or discharges to water. Notification shall include the consent number and a brief description of the activity consented and be emailed to worknotification@trc.govt.nz. Notification by fax or post is acceptable only if the consent holder does not have access to email.
- 5. The structures authorised by this consent shall be removed and the area reinstated, if and when the structure is no longer required. A further resource consent may be required to authorise removal of the structure and the consent holder is advised to seek advice from the Council on this matter.

Consent 4584-2

6. In accordance with section 128 and section 129 of the Resource Management Act 1991, the Taranaki Regional Council may serve notice of its intention to review, amend, delete or add to the conditions of this resource consent by giving notice of review during the month of June 2013 and/or June 2019, for the purpose of ensuring that the conditions are adequate to deal with any adverse effects on the environment arising from the exercise of this resource consent, which were either not foreseen at the time the application was considered or which it was not appropriate to deal with at the time.

Signed at Stratford on 14 May 2008

Name of New Plymouth District Council

Consent Holder: Private Bag 2025

NEW PLYMOUTH 4342

Consent Granted

Date:

14 May 2008

Conditions of Consent

Consent Granted: To erect, place and maintain a rock groyne structure, and

to occupy the associated coastal space, at the

Waiwhakaiho River mouth within the coastal marine area

at or about 2605623E-6240282N

Expiry Date: 1 June 2026

Review Date(s): June 2014, June 2020

Site Location: Waiwhakaiho River mouth, New Plymouth

Legal Description: Coastal reserve adjacent to Pukeweka 17A

Catchment: Tasman

Waiwhakaiho

- a) On receipt of a requirement from the Chief Executive, Taranaki Regional Council the consent holder shall, within the time specified in the requirement, supply the information required relating to the exercise of this consent.
- b) Unless it is otherwise specified in the conditions of this consent, compliance with any monitoring requirement imposed by this consent must be at the consent holder's own expense.
- c) The consent holder shall pay to the Council all required administrative charges fixed by the Council pursuant to section 36 in relation to:
 - i) the administration, monitoring and supervision of this consent; and
 - ii) charges authorised by regulations.

- 1. The exercise of this consent shall be undertaken generally in accordance with the documentation submitted in support of application 5082. In the case of any contradiction between the documentation submitted in support of application 5082 and the conditions of this consent, the conditions of this consent shall prevail.
- 2. The consent holder shall maintain the structure[s] in a safe and sound condition to the satisfaction of the Chief Executive, Taranaki Regional Council.
- 3. The consent holder is required to provide, within six months of granting this consent, a baseline "as built" survey plan of the structure showing its position, length, width and height, and front slope. This shall be updated following any maintenance that results in significant change to the dimensions of the structure.
- 4. The consent holder shall notify the Chief Executive, Taranaki Regional Council, in writing at least 48 hours prior to the commencement and upon completion of any maintenance works which would involve disturbance of or deposition to the river/sea bed or discharges to water. Notification shall include the consent number and a brief description of the activity consented and be emailed to worknotification@trc.govt.nz. Notification by fax or post is acceptable only if the consent holder does not have access to email.
- 5. The structure authorised by this consent shall be removed and the area reinstated, if and when the structure is no longer required. A further resource consent may be required to authorise removal of the structure and the consent holder is advised to seek advice from the Council on this matter.

Consent 4585-2

6. In accordance with section 128 and section 129 of the Resource Management Act 1991, the Taranaki Regional Council may serve notice of its intention to review, amend, delete or add to the conditions of this resource consent by giving notice of review during the month of June 2014 and/or June 2020, for the purpose of ensuring that the conditions are adequate to deal with any adverse effects on the environment arising from the exercise of this resource consent, which were either not foreseen at the time the application was considered or which it was not appropriate to deal with at the time.

Signed at Stratford on 14 May 2008

For and on behalf of Taranaki Regional Council	
Director-Resource Management	

Name of New Plymouth District Council

Consent Holder: Private Bag 2025

NEW PLYMOUTH 4342

Consent Granted

Date:

13 May 2008

Conditions of Consent

Consent Granted: To erect, place and maintain a boat ramp and rock

protection works, and to occupy the associated coastal space, in front of and adjacent to the Fitzroy Surf Club

within the coastal marine area at or about

2605080E-6239344N

Expiry Date: 1 June 2026

Review Date(s): June 2014, June 2020

Site Location: Fitzroy Beach, New Plymouth

Legal Description: Lot 2 DP 5697 & Sec 97 Fitzroy Dist

Catchment: Tasman

Tributary: Waiwhakaiho

- a) On receipt of a requirement from the Chief Executive, Taranaki Regional Council the consent holder shall, within the time specified in the requirement, supply the information required relating to the exercise of this consent.
- b) Unless it is otherwise specified in the conditions of this consent, compliance with any monitoring requirement imposed by this consent must be at the consent holder's own expense.
- c) The consent holder shall pay to the Council all required administrative charges fixed by the Council pursuant to section 36 in relation to:
 - i) the administration, monitoring and supervision of this consent; and
 - ii) charges authorised by regulations.

- 1. The exercise of this consent shall be undertaken generally in accordance with the documentation submitted in support of application 5083. In the case of any contradiction between the documentation submitted in support of application 5083 and the conditions of this consent, the conditions of this consent shall prevail.
- 2. The consent holder shall maintain the structure[s] in a safe and sound condition to the satisfaction of the Chief Executive, Taranaki Regional Council.
- 3. The consent holder shall provide, within six months of granting this consent, a baseline "as built" survey plan of the structure showing its position, length, width and height, and front slope. This shall be updated following any maintenance that results in significant change to the dimensions of the structure.
- 4. The consent holder shall notify the Chief Executive, Taranaki Regional Council, in writing at least 48 hours prior to the commencement and upon completion of any maintenance works which would involve disturbance of or deposition to the sea bed or discharges to water. Notification shall include the consent number and a brief description of the activity consented and be emailed to worknotification@trc.govt.nz. Notification by fax or post is acceptable only if the consent holder does not have access to email.
- 5. The structure authorised by this consent shall be removed and the area reinstated, if and when the structure is no longer required. A further resource consent may be required to authorise removal of the structure and the consent holder is advised to seek advice from the Council on this matter.

Consent 4586-2

6. In accordance with section 128 and section 129 of the Resource Management Act 1991, the Taranaki Regional Council may serve notice of its intention to review, amend, delete or add to the conditions of this resource consent by giving notice of review during the month of June 2014 and/or June 2020, for the purpose of ensuring that the conditions are adequate to deal with any adverse effects on the environment arising from the exercise of this resource consent, which were either not foreseen at the time the application was considered or which it was not appropriate to deal with at the time.

Signed at Stratford on 13 May 2008

For and on behalf of Taranaki Regional Council	
Director-Resource Management	

Name of New Plymouth District Council

Consent Holder: Private Bag 2025

NEW PLYMOUTH 4342

Consent Granted

Date:

14 May 2008

Conditions of Consent

Consent Granted: To erect, place and maintain a rock groyne structure, and

to occupy the associated coastal space, at the Te Henui Stream mouth within the coastal marine area at or about

2604329E-6238842N

Expiry Date: 1 June 2026

Review Date(s): June 2014, June 2020

Site Location: True left bank of the Te Henui Stream mouth,

New Plymouth

Legal Description:

Catchment: Tasman

Te Henui

- a) On receipt of a requirement from the Chief Executive, Taranaki Regional Council the consent holder shall, within the time specified in the requirement, supply the information required relating to the exercise of this consent.
- b) Unless it is otherwise specified in the conditions of this consent, compliance with any monitoring requirement imposed by this consent must be at the consent holder's own expense.
- c) The consent holder shall pay to the Council all required administrative charges fixed by the Council pursuant to section 36 in relation to:
 - i) the administration, monitoring and supervision of this consent; and
 - ii) charges authorised by regulations.

- 1. The exercise of this consent shall be undertaken generally in accordance with the documentation submitted in support of application 5084. In the case of any contradiction between the documentation submitted in support of application 5084 and the conditions of this consent, the conditions of this consent shall prevail.
- 2. The consent holder shall maintain the structure[s] in a safe and sound condition to the satisfaction of the Chief Executive, Taranaki Regional Council.
- 3. The consent holder is required to provide, within six months of granting this consent, a baseline "as built" survey plan of the structure showing its position, length, width and height, and front slope. This shall be updated following any maintenance that results in significant change to the dimensions of the structure.
- 4. The consent holder shall notify the Chief Executive, Taranaki Regional Council, in writing at least 48 hours prior to the commencement and upon completion of any maintenance works which would involve disturbance of or deposition to the sea bed or discharges to water. Notification shall include the consent number and a brief description of the activity consented and be emailed to worknotification@trc.govt.nz. Notification by fax or post is acceptable only if the consent holder does not have access to email.
- 5. The structure authorised by this consent shall be removed and the area reinstated, if and when the structure is no longer required. A further resource consent may be required to authorise removal of the structure and the consent holder is advised to seek advice from the Council on this matter.

Consent 4587-2

6. In accordance with section 128 and section 129 of the Resource Management Act 1991, the Taranaki Regional Council may serve notice of its intention to review, amend, delete or add to the conditions of this resource consent by giving notice of review during the month of June 2014 and/or June 2020, for the purpose of ensuring that the conditions are adequate to deal with any adverse effects on the environment arising from the exercise of this resource consent, which were either not foreseen at the time the application was considered or which it was not appropriate to deal with at the time.

Signed at Stratford on 14 May 2008

For and on behalf of Taranaki Regional Council	
Director-Resource Management	

Coastal Permit

Pursuant to the Resource Management Act 1991 a resource consent is hereby granted by the Taranaki Regional Council

Name of New Plymouth District Council

Consent Holder: Private Bag 2025

New Plymouth 4342

Decision Date 06 August 2014

Commencement Date 06 August 2014

Conditions of Consent

Consent Granted: To occupy the Coastal Marine Area with a discharge pipe

from the New Plymouth Aquatic Centre

Expiry Date: 01 June 2032

Review Date(s): June 2020, June 2026

Site Location: Tisch Avenue, New Plymouth

Legal Description: Adjacent to Pt Sec E Tn of New Plymouth

Grid Reference (NZTM) 1692028E-5676596N

Catchment: Tasman Sea

For General, Standard and Special conditions pertaining to this consent please see reverse side of this document

a. The consent holder shall pay to the Taranaki Regional Council all the administration, monitoring and supervision costs of this consent, fixed in accordance with section 36 of the Resource Management Act 1991.

Special conditions

- 1. This consent authorises the occupation of space in the Coastal Marine Area by the outlet structure existing at the time the application for this consent was lodged, and as described in the application. Any change to the nature or scale of the structure may therefore need to be authorised by a formal process in accordance with the Resource Management Act, 1991.
- 2. The consent holder shall maintain the structure in a safe and sound condition such that it continues to function effectively as an outlet structure.
- 3. In accordance with section 128 and section 129 of the Resource Management Act 1991, the Taranaki Regional Council may serve notice of its intention to review, amend, delete or add to the conditions of this resource consent by giving notice of review during the month of June 2020 and/or June 2026 for the purpose of ensuring that the conditions are adequate to deal with any adverse effects on the environment arising from the exercise of this resource consent, which were either not foreseen at the time the application was considered or which it was not appropriate to deal with at the time.

Signed at Stratford on 06 August 2014

For and on behalf of Taranaki Regional Council

A D McLav

Director - Resource Management

Name of New Plymouth District Council

Consent Holder: Private Bag 2025

NEW PLYMOUTH 4342

Consent Granted

Date:

8 May 2009

Conditions of Consent

Consent Granted: To use and maintain a bridge in the coastal marine area of

the Onaero River Estuary and to occupy the related coastal

space at or about (NZTM) 1718284E-5682890N

Expiry Date: 1 June 2027

Review Date(s): June 2015, June 2021

Site Location: Onaero River Estuary

Legal Description: Onaero River Reserve Blk III Waitara SD

Catchment: Tasman

Onaero

- a) On receipt of a requirement from the Chief Executive, Taranaki Regional Council the consent holder shall, within the time specified in the requirement, supply the information required relating to the exercise of this consent.
- b) Unless it is otherwise specified in the conditions of this consent, compliance with any monitoring requirement imposed by this consent must be at the consent holder's own expense.
- c) The consent holder shall pay to the Council all required administrative charges fixed by the Council pursuant to section 36 in relation to:
 - i) the administration, monitoring and supervision of this consent; and
 - ii) charges authorised by regulations.

- 1. The consent holder shall maintain the structure in a safe and sound condition so that it continues to function effectively as a bridge.
- 2. The consent holder shall notify the Chief Executive, Taranaki Regional Council, in writing at least 48 hours prior to commencement and upon completion of any maintenance works which would involve disturbance of or deposition to the river bed or discharges to water. Notification shall include the consent number and a brief description of the activity consented and be emailed to worknotification@trc.govt.nz. Notification by fax or post is acceptable only if the consent holder does not have access to email.
- 3. The consent holder is required to provide, within six months of granting this consent, a baseline "as built" survey plan of the structure showing the position, length, width and height. This shall be updated following any maintenance that results in significant change to the dimensions of the structure.
- 4. Except with the written agreement of the Chief Executive, Taranaki Regional Council, the bridge shall be removed and the area reinstated, if and when it is no longer required. A further resource consent may be required to authorise the removal of the structure, and the consent holder is advised to seek advice from the Council on this matter.

Consent 4590-2

5. In accordance with section 128 and section 129 of the Resource Management Act 1991, the Taranaki Regional Council may serve notice of its intention to review, amend, delete or add to the conditions of this resource consent by giving notice of review during the month of June 2015 and/or June 2021, for the purpose of ensuring that the conditions are adequate to deal with any adverse effects on the environment arising from the exercise of this resource consent, which were either not foreseen at the time the application was considered or which it was not appropriate to deal with at the time.

Signed at Stratford on 8 May 2009

For and on behalf of Taranaki Regional Council	
Director-Resource Management	-

Name of New Plymouth District Council

Consent Holder: Private Bag 2025

NEW PLYMOUTH 4342

Consent Granted

Date:

27 March 2008

Conditions of Consent

Consent Granted: To erect, place and maintain an outlet structure from the

Hongihongi Stream within the coastal marine area and to

occupy the associated coastal space at or about

2599790E-6237885N

Expiry Date: 1 June 2026

Review Date(s): June 2014, June 2020

Site Location: Mouth Of The Hongihongi Stream, western end of

Ngamotu Beach, Port Taranaki, New Plymouth

Legal Description: Lot 1 DP 17440

Catchment: Tasman Sea

Tributary: Hongihongi

- a) On receipt of a requirement from the Chief Executive, Taranaki Regional Council the consent holder shall, within the time specified in the requirement, supply the information required relating to the exercise of this consent.
- b) Unless it is otherwise specified in the conditions of this consent, compliance with any monitoring requirement imposed by this consent must be at the consent holder's own expense.
- c) The consent holder shall pay to the Council all required administrative charges fixed by the Council pursuant to section 36 in relation to:
 - i) the administration, monitoring and supervision of this consent; and
 - ii) charges authorised by regulations.

- 1. The exercise of this consent shall be undertaken generally in accordance with the documentation submitted in support of application 5085. In the case of any contradiction between the documentation submitted in support of application 5085 and the conditions of this consent, the conditions of this consent shall prevail.
- 2. The consent holder shall maintain the structure in a safe and sound condition to the satisfaction of the Chief Executive, Taranaki Regional Council.
- 3. The consent holder shall notify the Chief Executive, Taranaki Regional Council, in writing at least 48 hours prior to the commencement and upon completion of any maintenance works which would involve disturbance of or deposition to the river bed or discharges to water. Notification shall include the consent number and a brief description of the activity consented and be emailed to worknotification@trc.govt.nz. Notification by fax or post is acceptable only if the consent holder does not have access to email.
- 4. The resource consent holder shall remove all structures licensed by this consent, to the satisfaction of the Chief Executive, Taranaki Regional Council, if and when these structures become no longer necessary. A specific resource consent to remove any structure may be required.

Consent 4592-2

5. In accordance with section 128 and section 129 of the Resource Management Act 1991, the Taranaki Regional Council may serve notice of its intention to review, amend, delete or add to the conditions of this resource consent by giving notice of review during the month of June 2014 and/or June 2020, for the purpose of ensuring that the conditions are adequate to deal with any adverse effects on the environment arising from the exercise of this resource consent, which were either not foreseen at the time the application was considered or which it was not appropriate to deal with at the time.

Signed at Stratford on 27 March 2008

For and on behalf of
Taranaki Regional Council
Director-Resource Management

Name of New Plymouth District Council

Consent Holder: Private Bag 2025

New Plymouth 4342

Decision Date: 10 September 2014

Commencement Date: 10 September 2014

Conditions of Consent

Consent Granted: To occupy the Coastal Marine Area with a marine outfall as

part of the New Plymouth wastewater treatment system

Expiry Date: 01 June 2041

Review Date(s): June 2020, June 2026, June 2032, June 2038

Site Location: 115 Rifle Range Road, Waiwakaiho

Legal Description: Secs 5-6 SO 314271 Pt Sec 224 Hua Dist Blk II Paritutu SD

(Site of structure)

Grid Reference (NZTM) 1696272E-5679362N

Catchment: Tasman Sea

For General, Standard and Special conditions pertaining to this consent please see reverse side of this document

a. The consent holder shall pay to the Taranaki Regional Council all the administration, monitoring and supervision costs of this consent, fixed in accordance with section 36 of the Resource Management Act 1991.

Special conditions

- 1. This consent authorises the occupation of space in the Coastal Marine Area by the structure existing at the time the application for this consent was lodged, and as described in the application. Any change to the nature or scale of the structure may therefore need to be authorised by a formal process in accordance with the Resource Management Act 1991.
- 2. The consent holder shall maintain the structure in a safe and sound condition such that it continues to function effectively as an outfall and as required in the conditions of any consent to discharge through it.
- 3. In accordance with section 128 and section 129 of the Resource Management Act 1991, the Taranaki Regional Council may serve notice of its intention to review, amend, delete or add to the conditions of this resource consent by giving notice of review during the month of June 2020 and/or June 2026 and/or June 2032 and/or June 2038, for the purpose of ensuring that the conditions are adequate to deal with any adverse effects on the environment arising from the exercise of this resource consent, which were either not foreseen at the time the application was considered or which it was not appropriate to deal with at the time.

Signed at Stratford on 10 September 2014

For and on behalf of
Taranaki Regional Council

A D McLay

Director - Resource Management

Name of New Plymouth District Council

Consent Holder: Private Bag 2025

NEW PLYMOUTH 4342

Consent Granted

Date:

27 May 2008

Conditions of Consent

Consent Granted: To erect, place and maintain an outlet structure from the

Mangaotuku Stream diversion tunnel, and to occupy the associated coastal space, within the coastal marine area at

or about (NZTM) 1691043E-5676236N

Expiry Date: 1 June 2026

Review Date(s): June 2014, June 2020

Site Location: Immediately north of the Lee Breakwater,

Ocean View Parade, New Plymouth

Legal Description: E On So 13022 Sec 2 So 14684

Catchment: Tasman

Huatoki

Tributary: Mangaotuku

- a) On receipt of a requirement from the Chief Executive, Taranaki Regional Council the consent holder shall, within the time specified in the requirement, supply the information required relating to the exercise of this consent.
- b) Unless it is otherwise specified in the conditions of this consent, compliance with any monitoring requirement imposed by this consent must be at the consent holder's own expense.
- c) The consent holder shall pay to the Council all required administrative charges fixed by the Council pursuant to section 36 in relation to:
 - i) the administration, monitoring and supervision of this consent; and
 - ii) charges authorised by regulations.

- 1. The exercise of this consent shall be undertaken generally in accordance with the documentation submitted in support of application 5086. In the case of any contradiction between the documentation submitted in support of application 5086 and the conditions of this consent, the conditions of this consent shall prevail.
- 2. The consent holder shall maintain the structure[s] to the satisfaction of the Chief Executive, Taranaki Regional Council.
- 3. The consent holder is required to provide, within six months of granting this consent, a baseline "as built" survey plan of the structure showing its position, length, width and height. This shall be updated following any maintenance that results in significant change to the dimensions of the structure.
- 4. The consent holder shall notify the Chief Executive, Taranaki Regional Council, in writing at least 48 hours prior to the commencement and upon completion of any maintenance works which would involve disturbance of or deposition to the sea bed or discharges to water. Notification shall include the consent number and a brief description of the activity consented and be emailed to worknotification@trc.govt.nz. Notification by fax or post is acceptable only if the consent holder does not have access to email.
- 5. The structure authorised by this consent shall be removed and the area reinstated, if and when the structure is no longer required. A further resource consent may be required to authorise the removal of the structure, and the consent holder is advised to seek advice from the Council on this matter.

Consent 4594-2

6. In accordance with section 128 and section 129 of the Resource Management Act 1991, the Taranaki Regional Council may serve notice of its intention to review, amend, delete or add to the conditions of this resource consent by giving notice of review during the month of June 2014 and/or June 2020, for the purpose of ensuring that the conditions are adequate to deal with any adverse effects on the environment arising from the exercise of this resource consent, which were either not foreseen at the time the application was considered or which it was not appropriate to deal with at the time.

Signed at Stratford on 27 May 2008

For and on behalf of Taranaki Regional Council
Director-Resource Management

Name of New Plymouth District Council

Consent Holder: Private Bag 2025

New Plymouth 4342

Decision Date: 10 September 2014

Commencement Date: 10 September 2014

Conditions of Consent

Consent Granted: To occupy the Coastal Marine Area with a marine outfall

structure

Expiry Date: 01 June 2032

Review Date(s): June 2020, June 2026

Site Location: 35 Octavius Place, East End

Legal Description: Pt Sec 2402 Tn of New Plymouth (Site of structure)

Grid Reference (NZTM) 1693440E-5677078N

Catchment: Tasman Sea

For General, Standard and Special conditions pertaining to this consent please see reverse side of this document

a. The consent holder shall pay to the Taranaki Regional Council all the administration, monitoring and supervision costs of this consent, fixed in accordance with section 36 of the Resource Management Act 1991.

Special conditions

- 1. This consent authorises the occupation of space in the Coastal Marine Area by the structure existing at the time the application for this consent was lodged, and as described in the application. Any change to the nature or scale of the structure may therefore need to be authorised by a formal process in accordance with the Resource Management Act 1991.
- 2. The consent holder shall maintain the structure in a safe and sound condition such that it continues to function effectively as an outfall.
- 3. In accordance with section 128 and section 129 of the Resource Management Act 1991, the Taranaki Regional Council may serve notice of its intention to review, amend, delete or add to the conditions of this resource consent by giving notice of review during the month of June 2020 and/or June 2026, for the purpose of ensuring that the conditions are adequate to deal with any adverse effects on the environment arising from the exercise of this resource consent, which were either not foreseen at the time the application was considered or which it was not appropriate to deal with at the time.

Signed at Stratford on 10 September 2014

For and on behalf of							
Taranaki Regional Council							
A D McLay							
Director - Resource Management							

Name of New Plymouth District Council

Consent Holder: Private Bag 2025

NEW PLYMOUTH 4342

Consent Granted

Date:

30 May 2008

Conditions of Consent

Consent Granted: To erect, place and maintain two stormwater outlet

structures, and to occupy the associated coastal space, on East End and Fitzroy Beaches within the coastal marine area at or about (NZTM) 1694457E-5677219N and

1695049E-5677690N

Expiry Date: 1 June 2026

Review Date(s): June 2014, June 2020

Site Location: Fitzroy and East End Beaches, New Plymouth

Legal Description: Lot 2 DP 5697 & Sec 97 Fitzroy Dist

Catchment: Tasman Sea

Te Henui

- a) On receipt of a requirement from the Chief Executive, Taranaki Regional Council the consent holder shall, within the time specified in the requirement, supply the information required relating to the exercise of this consent.
- b) Unless it is otherwise specified in the conditions of this consent, compliance with any monitoring requirement imposed by this consent must be at the consent holder's own expense.
- c) The consent holder shall pay to the Council all required administrative charges fixed by the Council pursuant to section 36 in relation to:
 - i) the administration, monitoring and supervision of this consent; and
 - ii) charges authorised by regulations.

- 1. The exercise of this consent shall be undertaken generally in accordance with the documentation submitted in support of application 5087. In the case of any contradiction between the documentation submitted in support of application 5087 and the conditions of this consent, the conditions of this consent shall prevail.
- 2. The consent holder shall maintain the structures in a safe and sound condition, to the satisfaction of the Chief Executive, Taranaki Regional Council.
- 3. The consent holder is required to provide, within six months of granting this consent, a baseline "as built" survey plan of each structure showing their position, length, width and height. This shall be updated following any maintenance that results in significant change to the dimensions of the structures.
- 4. The consent holder shall notify the Chief Executive, Taranaki Regional Council, in writing at least 48 hours prior to the commencement and upon completion of any maintenance works which would involve disturbance of or deposition to the sea bed or discharges to water. Notification shall include the consent number and a brief description of the activity consented and be emailed to worknotification@trc.govt.nz. Notification by fax or post is acceptable only if the consent holder does not have access to email.
- 5. The consent holder shall ensure that the gabions around the Fitzroy stormwater outlet are covered with cobbles and boulders at all times, so as not to be visible to the public.
- 6. Should the Fitzroy outlet structure collapse the consent holder shall take immediate steps to secure and remove all foreign material including mesh, steel, and concrete from the coastal marine area.
- 7. The structures authorised by this consent shall be removed and the area reinstated, if and when the structures are no longer required. A specific resource consent may be required to remove the structure.

Consent 4596-2

8. In accordance with section 128 and section 129 of the Resource Management Act 1991, the Taranaki Regional Council may serve notice of its intention to review, amend, delete or add to the conditions of this resource consent by giving notice of review during the month of June 2014 and/or June 2020, for the purpose of ensuring that the conditions are adequate to deal with any adverse effects on the environment arising from the exercise of this resource consent, which were either not foreseen at the time the application was considered or which it was not appropriate to deal with at the time.

Signed at Stratford on 30 May 2008

For and on behalf of Taranaki Regional Council
Director-Resource Management

Name of

New Plymouth District Council

Consent Holder: Private Bag 2025

NEW PLYMOUTH 4342

Consent Granted

Date:

11 May 2009

Conditions of Consent

Consent Granted: To use and maintain a stormwater outlet structure situated

> on the true right bank, and to occupy the related coastal space, within the coastal marine area of the Waitara River

Estuary at or about (NZTM) 1706605E-5683656N

1 June 2027 **Expiry Date:**

Review Date(s): June 2015, June 2021

Site Location: True right bank of the Waitara River, at the confluence of

> an unnamed tributary of the Waitara River [which drains what is known as the Golf Course catchment] and the

Waitara River itself

Legal Description: Soil conservation and river control reserve, adjacent to Lot

2 DP 10589

Catchment: Tasman Sea

Waitara

- a) On receipt of a requirement from the Chief Executive, Taranaki Regional Council the consent holder shall, within the time specified in the requirement, supply the information required relating to the exercise of this consent.
- b) Unless it is otherwise specified in the conditions of this consent, compliance with any monitoring requirement imposed by this consent must be at the consent holder's own expense.
- c) The consent holder shall pay to the Council all required administrative charges fixed by the Council pursuant to section 36 in relation to:
 - i) the administration, monitoring and supervision of this consent; and
 - ii) charges authorised by regulations.

Special conditions

- 1. The consent holder shall maintain the structure in a safe and sound condition, so that it continues to function effectively as a stormwater outlet, to the satisfaction of the Chief Executive, Taranaki Regional Council.
- 2. The consent holder shall notify the Chief Executive, Taranaki Regional Council, in writing at least 48 hours prior to prior to and upon completion of any maintenance works which would involve disturbance of or deposition to the river bed or discharges to water. Notification shall include the consent number and a brief description of the activity consented and be emailed to worknotification@trc.govt.nz. Notification by fax or post is acceptable only if the consent holder does not have access to email.
- 3. The consent holder is required to provide, within six months of granting this consent, a baseline "as built" survey plan of the structure showing the position, length, width and height. This shall be updated following any maintenance that results in significant change to the dimensions of the structure.
- 4. Except with the written agreement of the Chief Executive, Taranaki Regional Council, the structure shall be removed and the area reinstated, if and when it is no longer required. A further resource consent may be required to authorise the removal of the structure, and the consent holder is advised to seek advice from the Council on this matter.

Consent 4598-2

5. In accordance with section 128 and section 129 of the Resource Management Act 1991, the Taranaki Regional Council may serve notice of its intention to review, amend, delete or add to the conditions of this resource consent by giving notice of review during the month of June 2015 and/or June 2021, for the purpose of ensuring that the conditions are adequate to deal with any adverse effects on the environment arising from the exercise of this resource consent, which were either not foreseen at the time the application was considered or which it was not appropriate to deal with at the time.

Signed at Stratford on 11 May 2009

For and on behalf of
Taranaki Regional Council
Director-Resource Management

Name of New Plymouth District Council & Methanex Motunui Ltd

Consent Holder: Private Bag 2025

NEW PLYMOUTH 4340

Consent Granted

Date:

14 September 2007

Conditions of Consent

Consent Granted: To erect, place and maintain a structure [known as the

"Waitara Marine Outfall"] and to occupy the associated

space in the coastal marine area at or about

2615700E-6246700N

Expiry Date: 1 June 2021

Review Date(s): June 2009, June 2015

Site Location: Tasman Sea

Catchment: Tasman Sea

Waitara

- a) On receipt of a requirement from the Chief Executive, Taranaki Regional Council the consent holder shall, within the time specified in the requirement, supply the information required relating to the exercise of this consent.
- b) Unless it is otherwise specified in the conditions of this consent, compliance with any monitoring requirement imposed by this consent must be at the consent holder's own expense.
- c) The consent holder shall pay to the Council all required administrative charges fixed by the Council pursuant to section 36 in relation to:
 - i) the administration, monitoring and supervision of this consent; and
 - ii) charges authorised by regulations.

Special conditions

- 1. The structure authorised by this consent is as shown in drawing DR-960312-005 [prepared by OCEL Consultants Ltd and provided with the application]. The consent holder shall ensure that at all times the structure is maintained to standard fit for the purpose it was designed and substantially in accordance with drawing DR-960312-005.
- 2. That the consent holders shall notify the Taranaki Regional Council at least 24 hours prior to undertaking any maintenance works. Notification shall include the consent number and a brief description of the activity consented and be emailed to worknotification@trc.govt.nz. Notification by fax or post is acceptable only if the consent holder does not have access to email.
- 3. In accordance with section 128 and section 129 of the Resource Management Act 1991, the Taranaki Regional Council may serve notice of its intention to review, amend, delete or add to the conditions of this resource consent by giving notice of review during the month of June 2009 and/or June 2015, for the purpose of ensuring that the conditions are adequate to deal with any adverse effects on the environment arising from the exercise of this resource consent, which were either not foreseen at the time the application was considered or which it was not appropriate to deal with at the time.

For and on behalf of

Signed at Stratford on 14 September 2007

anaki Regional		
O		
ef Executive	 	



CHIEF EXECUTIVE
PRIVATE BAG 713
47 CLOTEN ROAD
STRATFORD
NEW ZEALAND
PHONE: 06-765 7127
FAX: 06-765 5097
www.trc.govt.nz

Please quote our file number on all correspondence

Name of

Consent Holder:

New Plymouth District Council

Private Bag 2025

NEW PLYMOUTH 4342

Consent Granted

Date:

29 May 2009

Conditions of Consent

Consent Granted:

To use and maintain the existing training works and associated structures at the mouth of the Waitara River, including the related occupation of the coastal marine area

at or about (NZTM) 1706384E-5683931N

Expiry Date:

1 June 2027

Review Date(s):

June 2012, June 2015, June 2021

Site Location:

Waitara River Mouth, Waitara

Legal Description:

Pt Sec 15 Blk I Waitara SD

Catchment:

Tasman Sea

Waitara

Consent 4600-2

General conditions

- a) On receipt of a requirement from the Chief Executive, Taranaki Regional Council the consent holder shall, within the time specified in the requirement, supply the information required relating to the exercise of this consent.
- b) Unless it is otherwise specified in the conditions of this consent, compliance with any monitoring requirement imposed by this consent must be at the consent holder's own expense.
- c) The consent holder shall pay to the Council all required administrative charges fixed by the Council pursuant to section 36 in relation to:
 - i) the administration, monitoring and supervision of this consent; and
 - ii) charges authorised by regulations.

Special conditions

- 1. The consent holder shall maintain, to the satisfaction of the Chief Executive, Taranaki Regional Council, the structures in the condition that they are as of the date this consent is issued.
- 2. The consent holder shall notify the Chief Executive, Taranaki Regional Council, in writing at least 48 hours prior to the commencement and upon completion of any maintenance works which would involve disturbance of or deposition to the sea bed or discharges to water. Notification shall include the consent number and a brief description of the activity consented and be emailed to worknotification@trc.govt.nz. Notification by fax or post is acceptable only if the consent holder does not have access to email.
- 3. Maintenance does not include remedial work on the structures, or any work which results in an increase in the area of foreshore, seabed or riverbed occupied by the structure. This work would require a further resource consent[s] or a change to conditions depending on the scale of the work proposed.
- 4. The structures authorised by this consent shall be removed and the area reinstated, if and when the structures are no longer required. A further resource consent may be required to authorise removal of the structures and the consent holder is advised to seek advice from the Council on this matter.

5. In accordance with section 128 and section 129 of the Resource Management Act 1991, the Taranaki Regional Council may serve notice of its intention to review, amend, delete or add to the conditions of this resource consent by giving notice of review during the month of June 2012 and/or 2015 and/or June 2021, for the purpose of ensuring that the conditions are adequate to deal with any adverse effects on the environment arising from the exercise of this resource consent, which were either not foreseen at the time the application was considered or which it was not appropriate to deal with at the time.

Signed at Stratford on 29 May 2009

For and on behalf of Taranaki Regional Council

Director-Resource Management

Name of New Plymouth District Council

Consent Holder: Private Bag 2025

NEW PLYMOUTH 4342

Change To Conditions Date:

22 November 2007 [Granted: 26 May 1995]

Conditions of Consent

Consent Granted: To place and maintain the existing structure on the New

Plymouth foreshore from the lee breakwater to the Te Henui Stream being the rock protection works, including rock revetment works in the vicinity of Kawaroa Park, and the various associated stormwater outlet structures; but excluding those protection works between Kawaroa Park and the Tasman Prospect at or about 2603803E-6238837

to 2603903E-6238845N

Expiry Date: 1 June 2025

Review Date(s): June 2015

Site Location: New Plymouth Foreshore, New Plymouth

Legal Description: New Plymouth Coastal Reserve

Catchment: Tasman Sea

- a) On receipt of a requirement from the Chief Executive, Taranaki Regional Council the consent holder shall, within the time specified in the requirement, supply the information required relating to the exercise of this consent.
- b) Unless it is otherwise specified in the conditions of this consent, compliance with any monitoring requirement imposed by this consent must be at the consent holder's own expense.
- c) The consent holder shall pay to the Council all required administrative charges fixed by the Council pursuant to section 36 in relation to:
 - i) the administration, monitoring and supervision of this consent; and
 - ii) charges authorised by regulations.

Special conditions

Condition 1 - new

1. This consent authorises modifications to the profile of the structure from chainage 760 to 860 as detailed in application 4811. The modifications authorised are as shown on drawing DR-070103-008, prepared by Ocel Consultants NZ Limited, and provided with application 4811.

Conditions 2 to 8 – previously conditions 1 - 7

- 2. That the consent holder shall provide a plan of the structure between the Lee Breakwater and the Te Henui Stream by 1 November 1995, to the satisfaction of the Chief Executive, Taranaki Regional Council.
- 3. That the consent holder shall develop and implement a monitoring programme for the length of foreshore between the Lee Breakwater and the Te Henui Stream, by 1 November 1995, to the satisfaction of the Chief Executive, Taranaki Regional Council.
- 4. That the consent holder shall produce a management strategy for the coastline between the Lee Breakwater and the Te Henui Stream, including: options for access improvement/enhancement; an erosion strategy indicating how long-term stabilisation and preservation and/or improvement of the beach profile will be achieved; and a contingency plan covering the possibility of seawall failure; by 1 June 1996, to the satisfaction of the Chief Executive, Taranaki Regional Council.
- 5. That the consent holder shall maintain the structure to the satisfaction of the Chief Executive, Taranaki Regional Council.
- 6. That the consent holder shall notify the Taranaki Regional Council at least 24 hours prior to undertaking any major maintenance works.
- 7. That if the structure is no longer required it shall be removed to the satisfaction of the Chief Executive, Taranaki Regional Council.

Consent 4602-1

8.

consent by giving notice of review during the month of June 2015, for the purpose of ensuring that the conditions are adequate to deal with any adverse effects of the structure on the environment, arising from the exercise of this consent.

Signed at Stratford on 22 November 2007

For and on behalf of Taranaki Regional Council

That the Taranaki Regional Council may review any or all of the conditions of this

Director-Resource Management

Name of New Plymouth District Council

Consent Holder: Private Bag 2025

NEW PLYMOUTH 4342

Consent Granted

Date:

18 March 2008

Conditions of Consent

Consent Granted: To erect, place and maintain a concrete foot bridge over

the mouth of a small tidal inlet in the Waiwhakaiho River estuary, and to occupy the associated coastal space at or

about 2606036E-6240142N

Expiry Date: 1 June 2026

Review Date(s): June 2014, June 2020

Site Location: Left bank of the Waiwhakaiho River estuary, Peringa Park

Reserve, New Plymouth

Legal Description: Recreation Reserve adjacent to Pukeweka 17A & 17B

Catchment: Tasman

Tributary: Waiwhakaiho

- a) On receipt of a requirement from the Chief Executive, Taranaki Regional Council the consent holder shall, within the time specified in the requirement, supply the information required relating to the exercise of this consent.
- b) Unless it is otherwise specified in the conditions of this consent, compliance with any monitoring requirement imposed by this consent must be at the consent holder's own expense.
- c) The consent holder shall pay to the Council all required administrative charges fixed by the Council pursuant to section 36 in relation to:
 - i) the administration, monitoring and supervision of this consent; and
 - ii) charges authorised by regulations.

Special conditions

- 1. The consent holder shall at all times adopt the best practicable option, as defined in section 2 of the Resource Management Act 1991, to prevent or minimise any adverse effects on the environment from the exercise of this consent.
- 2. The exercise of this consent shall be undertaken generally in accordance with the documentation submitted in support of application 5088. In the case of any contradiction between the documentation submitted in support of application 5088 and the conditions of this consent, the conditions of this consent shall prevail.
- 3. The consent holder shall maintain the structure[s] to the satisfaction of the Chief Executive, Taranaki Regional Council.
- 4. The consent holder shall notify the Chief Executive, Taranaki Regional Council, in writing at least 48 hours prior to the commencement and upon completion of any maintenance works which would involve disturbance of or deposition to the river bed or discharges to water. Notification shall include the consent number and a brief description of the activity consented and be emailed to worknotification@trc.govt.nz. Notification by fax or post is acceptable only if the consent holder does not have access to email.

Consent 4603-2

5. In accordance with section 128 and section 129 of the Resource Management Act 1991, the Taranaki Regional Council may serve notice of its intention to review, amend, delete or add to the conditions of this resource consent by giving notice of review during the month of June 2014 and/or June 2020, for the purpose of ensuring that the conditions are adequate to deal with any adverse effects on the environment arising from the exercise of this resource consent, which were either not foreseen at the time the application was considered or which it was not appropriate to deal with at the time.

Signed at Stratford on 18 March 2008

For and on behalf of
Taranaki Regional Council
Director-Resource Management

Name of New Plymouth District Council

Consent Holder: Private Bag 2025

NEW PLYMOUTH 4342

Consent Granted

Date:

8 May 2009

Conditions of Consent

Consent Granted: To use and maintain the existing four groynes and

associated rip rap within the coastal marine area of the Tongaporutu Estuary, and to occupy the related coastal space at or about (NZTM) 1738160E-5702327N to

1738282E-5702325N

Expiry Date: 1 June 2027

Review Date(s): June 2015, June 2021

Site Location: True Right Bank Tongaporutu Domain, Clifton Road,

Tongaporutu

Legal Description: Adjacent to Pt Lot 1 DP 4866 Sec 1 SO Plan 10359

Catchment: Tasman

Tongaporutu

- a) On receipt of a requirement from the Chief Executive, Taranaki Regional Council the consent holder shall, within the time specified in the requirement, supply the information required relating to the exercise of this consent.
- b) Unless it is otherwise specified in the conditions of this consent, compliance with any monitoring requirement imposed by this consent must be at the consent holder's own expense.
- c) The consent holder shall pay to the Council all required administrative charges fixed by the Council pursuant to section 36 in relation to:
 - i) the administration, monitoring and supervision of this consent; and
 - ii) charges authorised by regulations.

Special conditions

- 1. The consent holder shall maintain the structures in a safe and sound condition, so that they continue to function effectively as groynes, to the satisfaction of the Chief Executive, Taranaki Regional Council.
- 2. The consent holder is required to provide, within six months of granting this consent, a baseline "as built" survey plan of the structures showing their position, length, width and height, and front slope.
- 3. The consent holder shall notify the Chief Executive, Taranaki Regional Council, in writing at least 48 hours prior to the commencement and upon completion of any maintenance works which would involve disturbance of or deposition to the sea bed or discharges to water. Notification shall include the consent number and a brief description of the activity consented and be emailed to worknotification@trc.govt.nz. Notification by fax or post is acceptable only if the consent holder does not have access to email.
- 4. The structures authorised by this consent shall be removed and the area reinstated, if and when the structures are no longer required. A further resource consent may be required to authorise removal of the structures and the consent holder is advised to seek advice from the Council on this matter.

Consent 4818-2

5. In accordance with section 128 and section 129 of the Resource Management Act 1991, the Taranaki Regional Council may serve notice of its intention to review, amend, delete or add to the conditions of this resource consent by giving notice of review during the month of June 2015 and/or June 2021, for the purpose of ensuring that the conditions are adequate to deal with any adverse effects on the environment arising from the exercise of this resource consent, which were either not foreseen at the time the application was considered or which it was not appropriate to deal with at the time.

Signed at Stratford on 8 May 2009

For and on behalf of Taranaki Regional Council
Director-Resource Management

Name of New Plymouth District Council

Consent Holder: Private Bag 2025

NEW PLYMOUTH 4342

Consent Granted

Date:

11 May 2009

Conditions of Consent

Consent Granted: To use and maintain a stormwater outfall structure in the

coastal marine area on the true left bank of the Waitara River Estuary, and to occupy the related coastal space at

or about (NZTM) 1706608E-5683272N

Expiry Date: 1 June 2027

Review Date(s): June 2015, June 2021

Site Location: Waitara River Estuary, adjacent to McNaughton Street,

Waitara

Legal Description: Reserve adjacent to Sec 4 Blk XXXV TN of Waitara W

Catchment: Tasman Sea

Waitara

- a) On receipt of a requirement from the Chief Executive, Taranaki Regional Council the consent holder shall, within the time specified in the requirement, supply the information required relating to the exercise of this consent.
- b) Unless it is otherwise specified in the conditions of this consent, compliance with any monitoring requirement imposed by this consent must be at the consent holder's own expense.
- c) The consent holder shall pay to the Council all required administrative charges fixed by the Council pursuant to section 36 in relation to:
 - i) the administration, monitoring and supervision of this consent; and
 - ii) charges authorised by regulations.

Special conditions

- 1. The consent holder shall maintain the structure in a safe and sound condition, so that it continues to function effectively as a stormwater outfall structure.
- 2. The consent holder shall notify the Chief Executive, Taranaki Regional Council, in writing at least 48 hours prior to the commencement and upon completion of any maintenance works which would involve disturbance of or deposition to the sea bed or discharges to water. Notification shall include the consent number and a brief description of the activity consented and be emailed to worknotification@trc.govt.nz. Notification by fax or post is acceptable only if the consent holder does not have access to email.
- 3. The structures authorised by this consent shall be removed and the area reinstated, if and when the structures are no longer required. A further resource consent may be required to authorise removal of the structures and the consent holder is advised to seek advice from the Council on this matter.
- 4. In accordance with section 128 and section 129 of the Resource Management Act 1991, the Taranaki Regional Council may serve notice of its intention to review, amend, delete or add to the conditions of this resource consent by giving notice of review during the month of June 2015 and/or June 2021, for the purpose of ensuring that the conditions are adequate to deal with any adverse effects on the environment arising from the exercise of this resource consent, which were either not foreseen at the time the application was considered or which it was not appropriate to deal with at the time.

Signed at Stratford on 11 May 2009

For and on behalf of
Taranaki Regional Council
<u> </u>
Director-Resource Management

COASTAL PERMIT

Pursuant to the RESOURCE MANAGEMENT ACT 1991 a resource consent is hereby granted by the Taranaki Regional Council

Name of NEW PLYMOUTH DISTRICT COUNCIL Consent Holder: PRIVATE BAG 2025 NEW PLYMOUTH

Change to

Conditions Date: 12 September 1996

CONDITIONS OF CONSENT

Consent Granted:TO PLACE AND MAINTAIN A BOULDER ROCK REVETMENT SEAWALL OF APPROXIMATELY 220 METRES LENGTH AT ONAERO BEACH FOR COASTAL EROSION PROTECTION PURPOSES AT OR ABOUT GR: Q19:271-448 TO Q19:273-448

Expiry Date: 1 June 2026 [Granted: 5 June 1991]

Review Date[s]: June 2006 and June 2016

Site Location: ONAERO BEACH ROAD, ONAERO

Legal Description:LOT 9 DP6685 LOT 11 DP5090 BLK III UPPER WAITARA SD

Catchment: TASMAN SEA 900.000

For General, Standard and Special Conditions pertaining to this consent please see reverse side of this document.

TRK965035

GENERAL CONDITIONS

- (a)That on receipt of a requirement from the General Manager, Taranaki Regional Council (hereinafter the General Manager), the consent holder shall, within the time specified in the requirement, supply the information required relating to the exercise of this consent.
- (b)That unless it is otherwise specified in the conditions of this consent, compliance with any monitoring requirement imposed by this consent must be at the consent holder's own expense.
- (c)That the consent holder shall pay to the Council all required administrative charges fixed by the Council pursuant to section 36 in relation to:
- (i)the administration, monitoring and supervision of this consent;
- (ii)charges for the carrying out of the Council's functions under section 35 in relation to this consent; and (iii)charges authorised by regulations.

SPECIAL CONDITIONS

- 1.THAT the structure shall be maintained in accordance with the documentation submitted in support of the proposed reconstruction, including a smooth transition/blending into the adjacent boulder rock revetment seawall licensed by TRK964986.
- 2.THAT the consent holder shall notify the Taranaki Regional Council at least 48 hours prior to undertaking any major maintenance works which could involve disturbance of, or discharge to, the coastal marine area.
- 3.THAT during any subsequent maintenance works, the consent holder must observe every practicable measure to prevent the discharge of contaminants to, and to minimise the disturbance of, the coastal marine area.
- 4.THAT in situ beach materials shall not be used for maintenance purposes.
- 5.THAT the structure licensed by this consent shall be removed, and the area reinstated, if and when it is no longer required.
- 6.THAT the Taranaki Regional Council may review any or all of the conditions of this consent by giving notice of review during the month of June 2006 and/or June 2016, for the purpose of ensuring that the conditions are adequate to deal with any adverse effects on the environment arising from the exercise of this consent.

Signed at Stratford on 12 September 1996

For and on behalf of TARANAKI REGIONAL COUNCIL

OPERATIONS MANAGER	

Name of New Plymouth District Council

Consent Holder: Private Bag 2025

NEW PLYMOUTH 4342

Consent Granted

Date:

30 May 2008

Conditions of Consent

Consent Granted: To erect, place and maintain a boulder rock revetment

seawall of approximately 740 metres in length, and to occupy the associated coastal space, at Bell Block for coastal erosion protection purposes at or about (NZTM)

1699199E-5680428N to 1699830E-5680640N

Expiry Date: 1 June 2026

Review Date(s): June 2014, June 2020

Site Location: Wanaka Terrace / Mangati Road / Tiromoana Crescent,

Bell Block

Legal Description: Lot 2 DP 9924, Lot 1 Pt Lots 2 - 17 DP 7607, Mangati C2

Blk II Paritutu SD, Pt Lot 16 DP 8550, Lot 1 DP 11037 Blk

II Paritutu SD

Catchment: Tasman Sea

- a) On receipt of a requirement from the Chief Executive, Taranaki Regional Council the consent holder shall, within the time specified in the requirement, supply the information required relating to the exercise of this consent.
- b) Unless it is otherwise specified in the conditions of this consent, compliance with any monitoring requirement imposed by this consent must be at the consent holder's own expense.
- c) The consent holder shall pay to the Council all required administrative charges fixed by the Council pursuant to section 36 in relation to:
 - i) the administration, monitoring and supervision of this consent; and
 - ii) charges authorised by regulations.

Special conditions

- 1. The exercise of this consent shall be undertaken generally in accordance with the documentation submitted in support of applications 97/021, 2972, 3578 and 5102. In the case of any contradiction between the documentation submitted in support of applications 97/021, 2972, 3578 and 5102 and the conditions of this consent, the conditions of this consent shall prevail.
- 2. The consent holder shall maintain the structure[s] in a safe and sound condition to the satisfaction of the Chief Executive, Taranaki Regional Council.
- 3. The consent holder is required to provide, within six months of granting this consent, a baseline "as built" survey plan of the structure showing its position, length, width and height, and front slope. This shall be updated following any maintenance that results in significant change to the dimensions of the structure.
- 4. The consent holder shall notify the Chief Executive, Taranaki Regional Council, in writing at least 48 hours prior to the commencement and upon completion of any maintenance works which would involve disturbance of or deposition to the sea bed or discharges to water. Notification shall include the consent number and a brief description of the activity consented and be emailed to worknotification@trc.govt.nz. Notification by fax or post is acceptable only if the consent holder does not have access to email.
- 5. Maintenance and removal of the structure authorised by this consent shall comply with the noise standards as outlined in section 4.4.3 of the Regional Coastal Plan for Taranaki.
- 6. The structure authorised by this consent shall be removed and the area reinstated, if and when the structure is no longer required. A further resource consent may be required to authorise the removal of the structure, and the consent holder is advised to seek advice from the Council on this matter.

Consent 5102-4

7. In accordance with section 128 and section 129 of the Resource Management Act 1991, the Taranaki Regional Council may serve notice of its intention to review, amend, delete or add to the conditions of this resource consent by giving notice of review during the month of June 2014 and/or June 2020, for the purpose of ensuring that the conditions are adequate to deal with any adverse effects on the environment arising from the exercise of this resource consent, which were either not foreseen at the time the application was considered or which it was not appropriate to deal with at the time.

Signed at Stratford on 30 May 2008

For and on behalf of Taranaki Regional Council	
-	
Director-Resource Management	

Name of New Plymouth District Council

Consent Holder: Private Bag 2025

New Plymouth 4342

Decision Date: 10 September 2014

Commencement Date: 10 September 2014

Conditions of Consent

Consent Granted: To occupy the Coastal Marine Area with a stormwater outfall

structure on the New Plymouth Foreshore

Expiry Date: 01 June 2025

Review Date(s): June 2020

Site Location: Woolcombe Terrace, New Plymouth

Legal Description: Adjacent to Lot 1 DP 13963 Lot 4 DP 14064

(Site of structure)

Grid Reference (NZTM) 1693268E-5676736N

Catchment: Tasman Sea

Huatoki

For General, Standard and Special conditions pertaining to this consent please see reverse side of this document

a. The consent holder shall pay to the Taranaki Regional Council all the administration, monitoring and supervision costs of this consent, fixed in accordance with section 36 of the Resource Management Act 1991.

Special conditions

- 1. This consent authorises the occupation of space in the Coastal Marine Area by the outlet structure existing at the time the application for this consent was lodged, and as described in the application. Any change to the nature or scale of the structure may therefore need to be authorised by a formal process in accordance with the Resource Management Act 1991.
- 2. The consent holder shall maintain the structure in a safe and sound condition such that it continues to function effectively as an outlet structure.
- 3. In accordance with section 128 and section 129 of the Resource Management Act 1991, the Taranaki Regional Council may serve notice of its intention to review, amend, delete or add to the conditions of this resource consent by giving notice of review during the month of June 2020 for the purpose of ensuring that the conditions are adequate to deal with any adverse effects on the environment arising from the exercise of this resource consent, which were either not foreseen at the time the application was considered or which it was not appropriate to deal with at the time.

Signed at Stratford on 10 September 2014

For and on behalf of Taranaki Regional Council

A D McLay **Director - Resource Management**

Name of New Plymouth District Council

Consent Holder: Private Bag 2025

New Plymouth 4342

Decision Date: 02 September 2014

Commencement Date: 02 September 2014

Conditions of Consent

Consent Granted: To occupy the Coastal Marine Area with a stormwater outfall

structure on the Ngamotu Beach foreshore

Expiry Date: 01 June 2032

Review Date(s): June 2020, June 2026

Site Location: Ngamotu Beach, Ocean View Parade, New Plymouth

Legal Description: Coastal Reserve Blk IV Paritutu SD (Site of structure)

Grid Reference (NZTM) 1690093E-56759725N

Catchment: Tasman Sea

Huatoki

For General, Standard and Special conditions pertaining to this consent please see reverse side of this document

a. The consent holder shall pay to the Taranaki Regional Council all the administration, monitoring and supervision costs of this consent, fixed in accordance with section 36 of the Resource Management Act 1991.

Special conditions

- 1. This consent authorises the occupation of space in the Coastal Marine Area by the outlet structure existing at the time the application for this consent was lodged, and as described in the application. Any change to the nature or scale of the structure may therefore need to be authorised by a formal process in accordance with the Resource Management Act 1991.
- 2. The consent holder shall maintain the structure in a safe and sound condition such that it continues to function effectively as an outlet structure.
- 3. In accordance with section 128 and section 129 of the Resource Management Act 1991, the Taranaki Regional Council may serve notice of its intention to review, amend, delete or add to the conditions of this resource consent by giving notice of review during the month of June 2020 and/or June 2026 for the purpose of ensuring that the conditions are adequate to deal with any adverse effects on the environment arising from the exercise of this resource consent, which were either not foreseen at the time the application was considered or which it was not appropriate to deal with at the time.

Signed at Stratford on 02 September 2014

For and on behalf of
Taranaki Regional Council

A D McLay
Director - Resource Management

Name of New Plymouth District Council

Consent Holder: Private Bag 2025

New Plymouth 4342

Decision Date: 10 September 2014

Commencement Date: 10 September 2014

Conditions of Consent

Consent Granted: To occupy the Coastal Marine Area with a stormwater outfall

structure including boulder rip rap minor toe protection in the

Coastal Marine Area of Oakura Beach

Expiry Date: 01 June 2048

Review Date(s): June 2020 and every 6 years thereafter

Site Location: 63 & 65 Messenger Terrace, Oakura

Legal Description: Lot 54 DP 7538 (Site of structure)

Grid Reference (NZTM) 1682363E-5670303N

Catchment: Tasman Sea

Oakura

For General, Standard and Special conditions pertaining to this consent please see reverse side of this document

a. The consent holder shall pay to the Taranaki Regional Council all the administration, monitoring and supervision costs of this consent, fixed in accordance with section 36 of the Resource Management Act 1991.

Special conditions

- 1. This consent authorises the occupation of space in the Coastal Marine Area by the outlet structure existing at the time the application for this consent was lodged, and as described in the application. Any change to the nature or scale of the structure may therefore need to be authorised by a formal process in accordance with the Resource Management Act 1991.
- 2. The consent holder shall maintain the structure in a safe and sound condition such that it continues to function effectively as a stormwater outlet and protection structure.
- 3. In accordance with section 128 and section 129 of the Resource Management Act 1991, the Taranaki Regional Council may serve notice of its intention to review, amend, delete or add to the conditions of this resource consent by giving notice of review during the month of June 2020 and at 6-yearly intervals thereafter, for the purpose of ensuring that the conditions are adequate to deal with any adverse effects on the environment arising from the exercise of this resource consent, which were either not foreseen at the time the application was considered or which it was not appropriate to deal with at the time.

Signed at Stratford on 10 September 2014

For and on behalf of
Taranaki Regional Council

A D McLay

Director - Resource Management

Name of New Plymouth District Council

Consent Holder: Private Bag 2025

New Plymouth 4342

Decision Date: 17 October 2014

Commencement Date: 17 October 2014

Conditions of Consent

Consent Granted: To occupy the Coastal Marine Area with boulder rip rap

minor toe protection and a stormwater outlet for coastal

erosion control purposes

Expiry Date: 01 June 2048

Review Date(s): June 2020 and every 6 years thereafter

Site Location: 71 Messenger Terrace, Oakura

Legal Description: Lot 54 DP 7538 (Site of structure)

Grid Reference (NZTM) Between 1682410E-5670334N and 1682420E-5670338N

Catchment: Tasman

Oakura

For General, Standard and Special conditions pertaining to this consent please see reverse side of this document

General condition

a. The consent holder shall pay to the Taranaki Regional Council all the administration, monitoring and supervision costs of this consent, fixed in accordance with section 36 of the Resource Management Act, 1991.

Special conditions

- 1. This consent authorises the occupation of space in the Coastal Marine Area by the protection structure existing at the time the application for this consent was lodged, and as described in the application. Any change to the nature or scale of the structure may therefore need to be authorised by a formal process in accordance with the Resource Management Act, 1991.
- 2. The consent holder shall maintain the structure in a safe and sound condition such that it continues to function effectively as a protection structure and stormwater outlet.
- 3. In accordance with section 128 and section 129 of the Resource Management Act 1991, the Taranaki Regional Council may serve notice of its intention to review, amend, delete or add to the conditions of this resource consent by giving notice of review during the month of June 2020 and at 6-yearly intervals thereafter, for the purpose of ensuring that the conditions are adequate to deal with any adverse effects on the environment arising from the exercise of this resource consent, which were either not foreseen at the time the application was considered or which it was not appropriate to deal with at the time.

For and on behalf of

Signed at Stratford on 17 October 2014

Taranaki Regional Council

A D McLay

Director - Resource Management

Name of New Plymouth District Council

Consent Holder: Private Bag 2025

New Plymouth 4342

Decision Date: 10 September 2014

Commencement Date: 10 September 2014

Conditions of Consent

Consent Granted: To occupy the Coastal Marine Area with a stormwater outfall

structure including boulder rip rap minor toe protection in the

Coastal Marine Area of Oakura Beach

Expiry Date: 01 June 2048

Review Date(s): June 2020 and every 6 years thereafter

Site Location: 63 & 65 Messenger Terrace, Oakura

Legal Description: Lot 54 DP 7538 (Site of structure)

Grid Reference (NZTM) 1682363E-5670303N

Catchment: Tasman Sea

Oakura

For General, Standard and Special conditions pertaining to this consent please see reverse side of this document

General condition

a. The consent holder shall pay to the Taranaki Regional Council all the administration, monitoring and supervision costs of this consent, fixed in accordance with section 36 of the Resource Management Act 1991.

Special conditions

- 1. This consent authorises the occupation of space in the Coastal Marine Area by the outlet structure existing at the time the application for this consent was lodged, and as described in the application. Any change to the nature or scale of the structure may therefore need to be authorised by a formal process in accordance with the Resource Management Act 1991.
- 2. The consent holder shall maintain the structure in a safe and sound condition such that it continues to function effectively as a stormwater outlet and protection structure.
- 3. In accordance with section 128 and section 129 of the Resource Management Act 1991, the Taranaki Regional Council may serve notice of its intention to review, amend, delete or add to the conditions of this resource consent by giving notice of review during the month of June 2020 and at 6-yearly intervals thereafter, for the purpose of ensuring that the conditions are adequate to deal with any adverse effects on the environment arising from the exercise of this resource consent, which were either not foreseen at the time the application was considered or which it was not appropriate to deal with at the time.

Signed at Stratford on 10 September 2014

For and on behalf of
Taranaki Regional Council

A D McLay

Director - Resource Management

Name of New Plymouth District Council

Consent Holder: Private Bag 2025

New Plymouth 4342

Decision Date: 10 November 2015

Commencement Date: 10 November 2015

Conditions of Consent

Consent Granted: To occupy the coastal marine area with a 426 metre long

rock rip rap seawall located on the Urenui Beach foreshore

Expiry Date: 1 June 2050

Review Date(s): June 2021, June 2027, June 2033, June 2039, June 2045

Site Location: Beach Road, Urenui

Legal Description: Adjacent to Sec 29 Blk III SD (Site of structure)

Grid Reference (NZTM) Between 1720433E-5683506N & 1720838E-5683626N

Catchment: Tasman

Urenui

For General, Standard and Special conditions pertaining to this consent please see reverse side of this document

General condition

a. The consent holder shall pay to the Taranaki Regional Council [the Council] all the administration, monitoring and supervision costs of this consent, fixed in accordance to section 36 of the Resource Management Act 1991.

Special conditions

- 1. This consent authorises the occupation of space in the Coastal Marine Area by the protection structure existing at the time the application for this consent was lodged, and as described in the application. Any change to the nature or scale of the structure may therefore need to be authorised by a formal process in accordance with the Resource Management Act, 1991.
- 2. The consent holder shall maintain the structure in a safe and sound condition such that it continues to function effectively as a protection structure.
- 3. In accordance with section 128 and section 129 of the Resource Management Act 1991, the Taranaki Regional Council may serve notice of its intention to review, amend, delete or add to the conditions of this resource consent by giving notice of review during the month June 2021 and/or June 2027 and/or June 2033 and/or June 2039 and/or June 2045, for the purpose of ensuring that the conditions are adequate to deal with any adverse effects on the environment arising from the exercise of this resource consent, which were either not foreseen at the time the application was considered or which it was not appropriate to deal with at the time.

Signed at Stratford on 10 November 2015

For and on behalf of
Taranaki Regional Council

A D McLay

Director - Resource Management

Name of

New Plymouth District Council

Consent Holder:

Private Bag 2025 NEW PLYMOUTH

Consent Granted

Date:

22 June 2001

Conditions of Consent

Consent Granted: To place, use and maintain a main trunk sewage pipeline

under the coastal marine area of the beds of the Te Henui Stream and Waiwhakaiho River estuaries at or about GR:

P19:043-388 and P19:066-402

Expiry Date: 1 June 2025

Review Date(s): June 2005, June 2015

Site Location: Te Henui Stream and Waiwhakaiho River estuaries, New

Plymouth

Legal Description: Coastal Reserve Blks IV & II Paritutu SD

Catchment: Te Henui

Waiwhakaiho

Consent 5834-1

General conditions

- a) That on receipt of a requirement from the Chief Executive, Taranaki Regional Council (hereinafter the Chief Executive), the consent holder shall, within the time specified in the requirement, supply the information required relating to the exercise of this consent.
- b) That unless it is otherwise specified in the conditions of this consent, compliance with any monitoring requirement imposed by this consent must be at the consent holder's own expense.
- c) That the consent holder shall pay to the Council all required administrative charges fixed by the Council pursuant to section 36 in relation to:
 - i) the administration, monitoring and supervision of this consent; and
 - ii) charges authorised by regulations.

Special conditions

- 1. The consent holder shall notify the Taranaki Regional Council at least 48 hours prior to undertaking any major maintenance works which could involve disturbance of, or discharge to, the coastal marine area.
- 2. During any subsequent maintenance works, the consent holder must observe every practicable measure to prevent the discharge of silt and/or debris and/or any other contaminants to, and to minimise the disturbance of, the bed of the coastal marine area.
- 3. Where practicable, the structures licensed by this consent shall be removed and the area reinstated, if and when they are no longer required, to the satisfaction of the Chief Executive, Taranaki Regional Council.
- 4. In accordance with section 128 and section 129 of the Resource Management Act 1991, the Taranaki Regional Council may serve notice of its intention to review, amend, delete or add to the conditions of this resource consent by giving notice of review during the month of June 2005 and/or June 2015, for the purpose of ensuring that the conditions are adequate to deal with any adverse effects on the environment arising from the exercise of this resource consent, which were either not foreseen at the time the application was considered or which it was not appropriate to deal with at the time.

Signed at Stratford on 22 June 2001

For and on behalf of Taranaki Regional Council
-
Director-Resource Management

Name of

New Plymouth District Council

Consent Holder:

Private Bag 2025 NEW PLYMOUTH

Consent Granted

Date:

12 December 2002

Conditions of Consent

Consent Granted: To erect, place and maintain a stormwater outlet structure

in the coastal marine area adjacent to the East End

Reserve at or about GR: P19:043-388

Expiry Date: 1 June 2021

Review Date(s): June 2009, June 2015

Site Location: East End Reserve, Nobbs Line, New Plymouth

Legal Description: Coastal Esplanade Reserve New Plymouth City

Catchment: Te Henui

Consent 6096-1

General conditions

- a) On receipt of a requirement from the Chief Executive, Taranaki Regional Council (hereinafter the Chief Executive), the consent holder shall, within the time specified in the requirement, supply the information required relating to the exercise of this consent.
- b) Unless it is otherwise specified in the conditions of this consent, compliance with any monitoring requirement imposed by this consent must be at the consent holder's own expense.
- c) The consent holder shall pay to the Council all required administrative charges fixed by the Council pursuant to section 36 in relation to:
 - i) the administration, monitoring and supervision of this consent; and
 - ii) charges authorised by regulations.

Special conditions

- 1. The consent holder shall notify the Taranaki Regional Council at least 48 hours prior to undertaking any maintenance works which could involve disturbance of the coastal marine area.
- 2. During any subsequent maintenance works, the consent holder shall ensure that the area and volume of foreshore disturbance shall, so far as practicable, be minimised and any areas that are disturbed shall, so far as practicable, be reinstated.
- 3. In situ beach materials shall be used seaward of the structure for foreshore reinstatement purposes only, and shall not be used for construction purposes.
- 4. The structure licensed by this consent shall be constructed and maintained in accordance with conditions 1 to 3 above, and the information submitted in support of the application.
- 5. The structure authorised by this consent shall be removed and the area reinstated, if and when the structure is no longer required. The consent holder shall notify the Taranaki Regional Council at least 48 hours prior to the structure's removal.
- 6. In accordance with section 128 and section 129 of the Resource Management Act 1991, the Taranaki Regional Council may serve notice of its intention to review, amend, delete or add to the conditions of this resource consent by giving notice of review during the month of June 2009 and/or June 2015, for the purpose of ensuring that the conditions are adequate to deal with any adverse effects on the environment arising from the exercise of this resource consent, which were either not foreseen at the time the application was considered or which it was not appropriate to deal with at the time.

For and on behalf of

Signed at Stratford on 12 December 2002

Director-Resource Management	
Taranaki Regional Council	

Name of

New Plymouth District Council

Consent Holder:

Private Bag 2025 NEW PLYMOUTH

Consent Granted

Date:

8 January 2004

Conditions of Consent

Consent Granted: To erect, place and maintain gabion basket and rock rip

rap protection on the true right bank within the coastal marine area of the Te Henui Stream estuary for bank

protection purposes at or about GR: P19:043-388

Expiry Date: 1 June 2020

Review Date(s): June 2008, June 2014

Site Location: Est End Reserve, Buller Street, New Plymouth

Legal Description: East End Recreation Reserve City of New Plymouth

Catchment: Te Henui

General conditions

- a) On receipt of a requirement from the Chief Executive, Taranaki Regional Council the consent holder shall, within the time specified in the requirement, supply the information required relating to the exercise of this consent.
- b) Unless it is otherwise specified in the conditions of this consent, compliance with any monitoring requirement imposed by this consent must be at the consent holder's own expense.
- c) The consent holder shall pay to the Council all required administrative charges fixed by the Council pursuant to section 36 in relation to:
 - i) the administration, monitoring and supervision of this consent; and
 - ii) charges authorised by regulations.

Special conditions

- 1. The consent holder shall notify the Chief Executive, Taranaki Regional Council, at least 48 hours prior to the commencement and upon completion of the initial construction and again at least 48 hours prior to and upon completion of any subsequent maintenance works which would involve disturbance of or deposition to the riverbed or discharges to water.
- 2. The structure[s] authorised by this consent shall be constructed generally in accordance with the documentation submitted in support of the application and shall be maintained to ensure the conditions of this consent are met.
- 3. The consent holder shall adopt the best practicable option, as defined in section 2 of the Resource Management Act 1991, to avoid or minimise the discharge of silt or other contaminants into water or onto the riverbed and to avoid or minimise the disturbance of the riverbed and any adverse effects on water quality.
- 4. The consent holder shall ensure that the area and volume of riverbed disturbance shall, so far as is practicable, be minimised and any areas which are disturbed shall, so far as is practicable, be reinstated.
- 5. The structure[s] authorised by this consent shall be removed and the area reinstated, if and when the structure[s] are no longer required. The consent holder shall notify the Taranaki Regional Council at least 48 hours prior to structure[s] removal and reinstatement.
- 6. In accordance with section 128 and section 129 of the Resource Management Act 1991, the Taranaki Regional Council may serve notice of its intention to review, amend, delete or add to the conditions of this resource consent by giving notice of review during the month of June 2008 and/or June 2014, for the purpose of ensuring that the conditions are adequate to deal with any adverse effects on the environment arising from the exercise of this resource consent, which were either not foreseen at the time the application was considered or which it was not appropriate to deal with at the time.

For and on behalf of

Signed at Stratford on 8 January 2004

Taranaki Regional Council	
Director-Resource Management	

Name of

New Plymouth District Council

Consent Holder: Private Bag 2025

NEW PLYMOUTH

Consent Granted

Date:

16 February 2004

Conditions of Consent

Consent Granted: To erect, place and maintain rock rip rap boulder protection

> in the coastal marine area on both banks of the Oakura River estuary for reclamation and erosion control purposes, and including the disturbance of the bed by way of excavation and extraction of loose sediment from an upstream island shoal deposit for river control purposes at

or about GR: P19:927-324

1 June 2020 Expiry Date:

Review Date(s): June 2008, June 2014

Site Location: South Road, Oakura

Legal Description: Oakura River Reserve Blk II Wairau SD

Catchment: Oakura

General conditions

- a) On receipt of a requirement from the Chief Executive, Taranaki Regional Council the consent holder shall, within the time specified in the requirement, supply the information required relating to the exercise of this consent.
- b) Unless it is otherwise specified in the conditions of this consent, compliance with any monitoring requirement imposed by this consent must be at the consent holder's own expense.
- c) The consent holder shall pay to the Council all required administrative charges fixed by the Council pursuant to section 36 in relation to:
 - i) the administration, monitoring and supervision of this consent; and
 - ii) charges authorised by regulations.

Special conditions

- 1. The consent holder shall at all times adopt the best practicable option, as defined in section 2 of the Resource Management Act 1991, to avoid or minimise the discharge of silt or other contaminants into water or onto the riverbed and to avoid or minimise the disturbance of the riverbed and any adverse effects on water quality.
- 2. The consent holder shall notify the Chief Executive, Taranaki Regional Council, in writing at least 48 hours prior to the commencement and upon completion of the initial construction and again at least 48 hours prior to and upon completion of any subsequent maintenance works which would involve disturbance of or deposition to the riverbed or discharges to water.
- 3. The structure[s] authorised by this consent shall be constructed generally in accordance with the documentation submitted in support of the application and shall be maintained to ensure the conditions of this consent are met.
- 4. The consent holder shall ensure that the area and volume of disturbance shall, so far as is practicable, be minimised and any areas which are disturbed shall, so far as is practicable, be reinstated.
- 5. Any disturbance of parts of the riverbed covered by water and/or any works which may result in downstream discolouration of water shall be undertaken only between 1 December and 1 March, except where this requirement is waived in writing by the Chief Executive, Taranaki Regional Council.
- 6. The structure[s] authorised by this consent shall be removed and the area reinstated, if and when the structure[s] are no longer required. The consent holder shall notify the Taranaki Regional Council at least 48 hours prior to structure[s] removal and reinstatement.
- 7. This consent shall lapse on the expiry of five years after the date of issue of this consent, unless the consent is given effect to before the end of that period or the Taranaki Regional Council fixes a longer period pursuant to section 125(1)(b) of the Resource Management Act 1991.

8. In accordance with section 128 and section 129 of the Resource Management Act 1991, the Taranaki Regional Council may serve notice of its intention to review, amend, delete or add to the conditions of this resource consent by giving notice of review during the month of June 2008 and/or June 2014, for the purpose of ensuring that the conditions are adequate to deal with any adverse effects on the environment arising from the exercise of this resource consent, which were either not foreseen at the time the application was considered or which it was not appropriate to deal with at the time.

Signed at Stratford on 16 February 2004

For and on behalf of Taranaki Regional Council
Director-Resource Management

Name of

New Plymouth District Council

Consent Holder:

Private Bag 2025 NEW PLYMOUTH

Consent Granted

Date:

16 June 2004

Conditions of Consent

Consent Granted: To erect, place and maintain gabion basket and rock rip

rap protection on the true left bank within the coastal marine area of the Urenui River estuary for bank protection

purposes at or about GR: Q19:305-448

Expiry Date: 1 June 2020

Review Date(s): June 2008, June 2014

Site Location: Whakapaki Street, Urenui

Legal Description: Sec 8 SO 9491 Urenui Town Belt

Catchment: Urenui

Consent 6411-1

General conditions

- a) On receipt of a requirement from the Chief Executive, Taranaki Regional Council the consent holder shall, within the time specified in the requirement, supply the information required relating to the exercise of this consent.
- b) Unless it is otherwise specified in the conditions of this consent, compliance with any monitoring requirement imposed by this consent must be at the consent holder's own expense.
- c) The consent holder shall pay to the Council all required administrative charges fixed by the Council pursuant to section 36 in relation to:
 - i) the administration, monitoring and supervision of this consent; and
 - ii) charges authorised by regulations.

Special conditions

- 1. The consent holder shall notify the Chief Executive, Taranaki Regional Council, at least 48 hours prior to the commencement and upon completion of the initial construction and again at least 48 hours prior to and upon completion of any subsequent maintenance works which would involve disturbance of or deposition to the riverbed or discharge to water.
- 2. The structure authorised by this consent shall be constructed generally in accordance with the documentation submitted in support of application 3152 and shall be maintained to ensure the conditions of this consent are met.
- 3. The consent holder shall at all times adopt the best practicable option, as defined in section 2 of the Resource Management Act 1991, to avoid or minimise the discharge of silt or other contaminants into water or onto the riverbed and to avoid or minimise the disturbance of the riverbed and any adverse effects on water quality from the exercise of this resource consent.
- 4. The consent holder shall ensure that the area and volume of riverbed disturbance shall, so far as is practicable, be minimised and any areas which are disturbed shall, so far as is practicable, be reinstated.
- 5. In accordance with section 128 and section 129 of the Resource Management Act 1991, the Taranaki Regional Council may serve notice of its intention to review, amend, delete or add to the conditions of this resource consent by giving notice of review during the month of June 2008 and/or June 2014, for the purpose of ensuring that the conditions are adequate to deal with any adverse effects on the environment arising from the exercise of this resource consent, which were either not foreseen at the time the application was considered or which it was not appropriate to deal with at the time.

Signed at Stratford on 16 June 2004

For and on behalf of Taranaki Regional Council
•
Director-Resource Management

Name of

New Plymouth District Council

Consent Holder:

Private Bag 2025 NEW PLYMOUTH

Consent Granted

Date:

4 February 2005

Conditions of Consent

Consent Granted: To erect, place and maintain a stormwater outlet structure

in the coastal marine area on the true right stopbank of the

Waitara River at or about GR: Q19:168-452

Expiry Date: 1 June 2021

Review Date(s): June 2009, June 2015

Site Location: Atkinson Street / East Quay Intersection, Waitara

Legal Description: Lots 1-3 DP 20635 Lot 1 DP 20861 Lot 12 DP 2822 Lots

18-20 DP 3542 Lots 27-29 DP 4670 Sec 2 SO 13391 Sec

2 SO 13393 Sec 3 SO 13395 Town of Waitara

Catchment: Waitara

General conditions

- a) On receipt of a requirement from the Chief Executive, Taranaki Regional Council the consent holder shall, within the time specified in the requirement, supply the information required relating to the exercise of this consent.
- b) Unless it is otherwise specified in the conditions of this consent, compliance with any monitoring requirement imposed by this consent must be at the consent holder's own expense.
- c) The consent holder shall pay to the Council all required administrative charges fixed by the Council pursuant to section 36 in relation to:
 - i) the administration, monitoring and supervision of this consent; and
 - ii) charges authorised by regulations.

Special conditions

- 1. The exercise of this consent shall be undertaken generally in accordance with the documentation submitted in support of application 3533. In the case of any contradiction between the documentation submitted in support of application 3533and the conditions of this consent, the conditions of this consent shall prevail.
- 2. The consent holder shall notify the Chief Executive, Taranaki Regional Council, in writing at least 48 hours prior to the commencement and upon completion of the initial installation and again at least 48 hours prior to and upon completion of any subsequent maintenance works which would involve disturbance of the coastal marine area.
- 3. During any subsequent maintenance works, the consent holder shall ensure that the areas and volume of foreshore disturbance shall, so far as practicable, be minimised and any areas that are disturbed shall, so far as practicable be reinstated.
- 4. In situ materials shall be used seaward of the structure for foreshore reinstatement purposes only, and shall not be used for construction purposes.
- 5. This consent shall lapse on the expiry of five years after the date of issue of this consent, unless the consent is given effect to before the end of that period or the Taranaki Regional Council fixes a longer period pursuant to section 125(1)(b) of the Resource Management Act 1991.
- 6. In accordance with section 128 and section 129 of the Resource Management Act 1991, the Taranaki Regional Council may serve notice of its intention to review, amend, delete or add to the conditions of this resource consent by giving notice of review during the month of June 2009 and/or June 2015, for the purpose of ensuring that the conditions are adequate to deal with any adverse effects on the environment arising from the exercise of this resource consent,

Consent 6525-1

which were either not foreseen at appropriate to deal with at the time	the time the application was considered or which it was not e.
Signed at Stratford on 4 February 2005	
	For and on behalf of Taranaki Regional Council
	Director-Resource Management

Name of

New Plymouth District Council

Consent Holder:

Private Bag 2025 NEW PLYMOUTH

Consent Granted

Date:

17 February 2005

Conditions of Consent

Consent Granted: To erect, place and maintain an existing boat ramp at

Paritutu/Back Beach in the coastal marine area at or about

GR: P19:982-368

Expiry Date: 1 June 2020

Review Date(s): June 2010, June 2015

Site Location: Paritutu/Back Beach, 200 Centennial Drive, New Plymouth

Legal Description: Lots 63 & 64 DP 10427 Coastal Reserve Blk IV Paritutu

SD

Catchment: Tasman Sea

General conditions

- a) On receipt of a requirement from the Chief Executive, Taranaki Regional Council the consent holder shall, within the time specified in the requirement, supply the information required relating to the exercise of this consent.
- b) Unless it is otherwise specified in the conditions of this consent, compliance with any monitoring requirement imposed by this consent must be at the consent holder's own expense.
- c) The consent holder shall pay to the Council all required administrative charges fixed by the Council pursuant to section 36 in relation to:
 - i) the administration, monitoring and supervision of this consent; and
 - ii) charges authorised by regulations.

Special conditions

- 1. The consent holder shall at all times adopt the best practicable option, as defined in section 2 of the Resource Management Act 1991, to prevent or minimise any adverse effects on the environment from the exercise of this consent.
- 2. The exercise of this consent shall be undertaken generally in accordance with the documentation submitted in support of application 3547. In the case of any contradiction between the documentation submitted in support of application 3547 and the conditions of this consent, the conditions of this consent shall prevail.
- 3. The consent holder shall notify the Chief Executive, Taranaki Regional Council, in writing at least forty eight hours prior to the exercise of this consent.
- 4. There shall be no refuelling of construction machinery within the coastal marine area.
- 5. The consent holder shall ensure that the area and volume of foreshore disturbance shall, so far as practicable, be minimised and any areas which are disturbed shall, so far as practicable, be reinstated.
- 6. During construction and maintenance periods the area subject to works shall have sufficient signage to ensure public safety of any potential safety hazards.
- 7. During maintenance and construction the consent holder shall adopt the best practicable option to avoid or minimise the discharge of any concrete slurry or any other debris or contaminants into water or onto the foreshore or seabed.
- 8. This consent shall lapse on the expiry of five years after the date of issue of this consent, unless the consent is given effect to before the end of that period or the Taranaki Regional Council fixes a longer period pursuant to section 125(1)(b) of the Resource Management Act 1991.
- 9. In accordance with section 128 and section 129 of the Resource Management Act 1991, the Taranaki Regional Council may serve notice of its intention to review, amend, delete or add to the conditions of this resource consent by giving notice of review during the month of June 2010 and/or June 2015, for the purpose of ensuring that the conditions are adequate to deal with any adverse effects on the environment arising from the exercise of this resource consent,

Consent 6553-1

Signed at Stratford on 17 February 200:	5	
	For and on behalf of Taranaki Regional Council	
	Director-Resource Management	

which were either not foreseen at the time the application was considered or which it was not appropriate to deal with at the time.

Name of New Plymouth District Council

Consent Holder: Private Bag 2025

New Plymouth 4342

Decision Date: 21 September 2016

Commencement Date: 21 September 2016

Conditions of Consent

Consent Granted: To erect and place a boulder rock rip rap seawall, up to 138

metre long, in the coastal marine area at the Urenui Beach

foreshore for coastal erosion protection purposes

Expiry Date: 1 June 2033

Review Date(s): June 2021 and June annually thereafter

Site Location: Urenui Beach Road, Urenui

Grid Reference (NZTM) Between 1720304E-5683454N and 1720437E-5683506N

Catchment: Tasman Sea

Urenui

For General, Standard and Special conditions pertaining to this consent please see reverse side of this document

General condition

a. The consent holder shall pay to the Taranaki Regional Council all the administration, monitoring and supervision costs of this consent, fixed in accordance with section 36 of the Resource Management Act, 1991.

Special conditions

- 1. This consent authorises the construction of a low level seawall structure in 2 stages (Stages 2 and 3), as described in the documents attached to the application and specifically:
 - a) Assessment of Environmental Effects prepared by OCEL Consultants NZ Limited, referenced 001001 and dated August 2016; and
 - b) *Plan of New Low level Seawall, Stage 2 and Stage 3*, prepared by Bland and Jackson Surveyors Limited, Drawing No: DR-001001-015, Revision 1 and dated 19/08/2016;
 - c) *Urenui Seawall Extension Cross Sections*, prepared by Bland and Jackson Surveyors Limited, Drawing No: DR-001001-011, Revision 6 and dated 06/07/2016.

In the case of any contradiction between the application details and the conditions of this consent, the conditions of this consent shall prevail.

- 2. The construction shall commence from the eastern end to the western end and undertaken in a maximum of 2 stages.
- 3. The consent holder shall ensure that:
 - the vertical height of the seawall is no less than 2.5 metres, with the top of the wall, no lower than RL+5.75 metre and the toe of wall, no higher than RL+3.25 metre (Chart Datum New Plymouth);
 - b) the slope of the seawall is no steeper than 1V:2H; and
 - c) the toe of the wall is extended 1 metre horizontal of the face of the wall and set as low as practicable in the foredune area.
- 4. The excavated loose unconsolidated beach material shall only be used for foreshore reinstatement purposes seaward of the structure, and shall not be used for construction purposes. Further, all excavated baserock material shall be used for foundation reshaping or be removed from the coastal marine area.
- 5. The consent holder shall notify the Chief Executive, Taranaki Regional Council, in writing at least 48 hours prior to commencement and upon completion of any works. Notification shall include the consent number and a brief description of the activity consented and shall be emailed to worknotification@trc.govt.nz.
- 6. The consent holder shall ensure that the area and volume of foreshore disturbance shall, as far as practicable, be minimised and any areas which are disturbed shall, so far as practicable, be reinstated.
- 7. During construction the area subject to works shall have sufficient signage to advise the public of the potential hazards.

- 8. The exercise of this consent shall comply with the relevant noise standards set out in New Zealand Standard NZS6803P:1984. The measurement and assessment of noise from construction, maintenance and demolition work. Provided that when the background sound level exceeds these limits (due to noise of the sea, wind noise, traffic noise or other uncontrollable types of noise) the limits shall not apply.
- 9. The consent holder shall ensure that as far as is practicable, the construction of the coastal protection works does not impact on areas, or access to areas, where penguins breed. In the event that any penguins or active penguin nest sites are found in the immediate vicinity of the construction works, the works shall cease immediately at the affected sites and the Chief Executive, Taranaki Regional Council, notified within one working day. Notification shall include the consent number and a brief description of the activity consented and shall be emailed to works may re-commence at the affected site when advised to do so by the Chief Executive, Taranaki Regional Council.
- 10. In the event that any archaeological remains are discovered as a result of works authorised by this consent, the works shall cease immediately at the affected site and tangata whenua and the Chief Executive, Taranaki Regional Council, shall be notified within one working day. Works may recommence at the affected area when advised to do so by the Chief Executive, Taranaki Regional Council. Such advice shall be given after the Chief Executive has considered: tangata whenua interest and values, the consent holder's interests, the interests of the public generally, and any archaeological or scientific evidence. The New Zealand Police, Coroner, and Historic Places Trust shall also be contacted as appropriate, and the works shall not recommence in the affected area until any necessary statutory authorisations or consents have been obtained.
- 11. The consent holder shall adopt the best practicable option, as defined in section 2 of the Resource Management Act 1991, to avoid or minimise the discharge of any contaminants into coastal water or onto the foreshore or seabed and to avoid or
- 12. This consent shall lapse, in accordance with Section 125 of the Resource Management Act 1991, on 1 June 2033.
- 13. In accordance with section 128 and section 129 of the Resource Management Act 1991, the Taranaki Regional Council may serve notice of its intention to review, amend, delete or add to the conditions of this resource consent by giving notice of review during the month of June 2021 and annually thereafter, for the purpose of ensuring that the conditions are adequate to deal with any adverse effects on the environment arising from the exercise of this resource consent, which were either not foreseen at the time the application was considered or which it was not appropriate to deal with at the time.

Signed at Stratford on 21 September 2016

For and on behalf of Taranaki Regional Council

A D McLay **Director - Resource Management**

Name of New Plymouth District Council

Consent Holder: Private Bag 2025

NEW PLYMOUTH 4342

Consent Granted

Date:

12 March 2008

Conditions of Consent

Consent Granted: To remove a boat ramp, to erect and maintain an upgraded

boat ramp, jetties and pontoons, and to occupy the

associated coastal space on the Waitara River within the coastal marine area at or about 2616518E-6245316N

Expiry Date: 1 June 2027

Review Date(s): June 2015, June 2021

Site Location: Waitara Boat Ramp, Waitara

Legal Description: Lot 3 DP 20635

Catchment: Tasman

Tributary: Waitara

General conditions

- a) On receipt of a requirement from the Chief Executive, Taranaki Regional Council the consent holder shall, within the time specified in the requirement, supply the information required relating to the exercise of this consent.
- b) Unless it is otherwise specified in the conditions of this consent, compliance with any monitoring requirement imposed by this consent must be at the consent holder's own expense.
- c) The consent holder shall pay to the Council all required administrative charges fixed by the Council pursuant to section 36 in relation to:
 - i) the administration, monitoring and supervision of this consent; and
 - ii) charges authorised by regulations.

Special conditions

- 1. The consent holder shall at all times adopt the best practicable option, as defined in section 2 of the Resource Management Act 1991, to prevent of minimise any adverse effects on the environment from the exercise of this consent.
- 2. The exercise of this consent shall be undertaken generally in accordance with the documentation submitted in support of application 4914. Specifically, this includes: Drawings 77250, Sheets 1 5; Q-WBC-001; Q-WBC-002, 10m Gangway; Details A & B; End View & Section Z-Z; and Details C, D, E & F. In the case of any contradiction between the documentation submitted in support of application 4914 and the conditions of this consent, the conditions of this consent shall prevail.
- 3. The consent holder shall maintain the structure[s] in a safe and sound state, to the satisfaction of the Chief Executive, Taranaki Regional Council.
- 4. The consent holder shall notify the Chief Executive, Taranaki Regional Council, in writing at least 48 hours prior to the commencement and upon completion of the initial construction, and again at least 48 hours prior to and upon completion of any subsequent maintenance works which would involve disturbance of or deposition to the river bed or discharges to water. Notification shall include the consent number and a brief description of the activity consented and be emailed to worknotification@trc.govt.nz. Notification by fax or post is acceptable only if the consent holder does not have access to email.
- 5. The consent holder shall ensure that the area and volume of foreshore disturbance shall, so far as practicable, be minimised and any areas which are disturbed shall, so far as practicable, be reinstated.
- 6. The consent holder shall undertake to the satisfaction of the Chief Executive, Taranaki Regional Council, all practicable measures to prevent the discharge of debris and/or contaminants into the river and to minimise disturbance of the river bed.

Consent 7255-1

- 7. During construction and maintenance periods the area subject to works shall have sufficient signage to warn the public of any potential hazards.
- 8. The consent holder shall remove those structures covered by this consent and reinstate the area to the satisfaction of the Chief Executive, Taranaki Regional Council, if and when the structures are no longer required.
- 9. This consent shall lapse on the expiry of five years after the date of issue of this consent, unless the consent is given effect to before the end of that period or the Taranaki Regional Council fixes a longer period pursuant to section 125(1)(b) of the Resource Management Act 1991.
- 10. In accordance with section 128 and section 129 of the Resource Management Act 1991, the Taranaki Regional Council may serve notice of its intention to review, amend, delete or add to the conditions of this resource consent by giving notice of review during the month of June 2015 and/or June 2021, for the purpose of ensuring that the conditions are adequate to deal with any adverse effects on the environment arising from the exercise of this resource consent, which were either not foreseen at the time the application was considered or which it was not appropriate to deal with at the time.

Signed at Stratford on 12 March 2008

Taranaki Regional Council	
Director-Resource Management	

Name of New Plymouth District Council

Consent Holder: Private Bag 2025

NEW PLYMOUTH 4342

Consent Granted

Date:

13 February 2009

Conditions of Consent

Consent Granted: To erect, place and maintain a foot bridge over the

Waiwhakaiho River, including the related occupation of coastal space at or about (NZTM) 1696269E-5678414N

Expiry Date: 1 June 2026

Review Date(s): June 2014, June 2020

Site Location: Approximately 600 metres upstream of the Waiwhakaiho

River mouth

Legal Description: Pukeweka 17B & 161 Hua District

Catchment: Tasman Sea

Waiwhakaiho

General conditions

- a) On receipt of a requirement from the Chief Executive, Taranaki Regional Council the consent holder shall, within the time specified in the requirement, supply the information required relating to the exercise of this consent.
- b) Unless it is otherwise specified in the conditions of this consent, compliance with any monitoring requirement imposed by this consent must be at the consent holder's own expense.
- c) The consent holder shall pay to the Council all required administrative charges fixed by the Council pursuant to section 36 in relation to:
 - i) the administration, monitoring and supervision of this consent; and
 - ii) charges authorised by regulations.

Special conditions

- 1. The exercise of this consent shall be undertaken in accordance with the documentation submitted in support of application 6191. Specifically this includes diagrams: Plan, Section A-A Arch Setout Layout, Ribs 1-19 and elevation B-B. If there is any conflict between the documentation submitted in support of application 6191 and the conditions of this consent, the conditions of this consent shall prevail.
- 2. The consent holder shall notify the Chief Executive, Taranaki Regional Council, in writing at least 48 hours prior to the commencement and upon completion of the initial installation and again at least 48 hours prior to and upon completion of any subsequent maintenance works which would involve disturbance of or deposition to the riverbed or discharges to water. Notification shall include the consent number and a brief description of the activity consented and be emailed to worknotification@trc.govt.nz. Notification by fax or post is acceptable only if the consent holder does not have access to email.
- 3. The consent holder shall ensure that the area and volume of riverbed disturbance shall, so far as is practicable, be minimised and any areas which are disturbed shall, so far as is practicable, be reinstated.
- 4. The consent holder shall take all reasonable steps to:
 - a. minimise the amount of sediment discharged to the stream;
 - b. minimise the amount of sediment that becomes suspended in the stream; and
 - c. mitigate the effects of any sediment in the stream.

Undertaking work in accordance with *Guidelines for Earthworks in the Taranaki region,* by the Taranaki Regional Council, will achieve compliance with this condition.

5. Except with the written agreement of the Chief Executive, Taranaki Regional Council, the structure[s] authorised by this consent shall be removed and the area reinstated, if and when the structure is no longer required. A further resource consent may be required to authorise the removal of the structure, and the consent holder is advised to seek advice from the Council on this matter.

Consent 7442-1

- 6. This consent shall lapse on 31 March 2014, unless the consent is given effect to before the end of that period or the Taranaki Regional Council fixes a longer period pursuant to section 125(1)(b) of the Resource Management Act 1991.
- 7. In accordance with section 128 and section 129 of the Resource Management Act 1991, the Taranaki Regional Council may serve notice of its intention to review, amend, delete or add to the conditions of this resource consent by giving notice of review during the month of June 2014 and/or June 2020, for the purpose of ensuring that the conditions are adequate to deal with any adverse effects on the environment arising from the exercise of this resource consent, which were either not foreseen at the time the application was considered or which it was not appropriate to deal with at the time.

Signed at Stratford on 13 February 2009

For and on behalf of Taranaki Regional Council
Director-Resource Management

Name of New Plymouth District Council

Consent Holder: Private Bag 2025

NEW PLYMOUTH 4342

Consent Granted

Date:

5 May 2010

Conditions of Consent

Consent Granted: To erect, place and maintain a rock rip rap protection, and

to occupy the associated coastal marine space, in the

Waiwhakaiho River between (NZTM)

1695982E-5678400N and 1696079E-5678390N

Expiry Date: 1 June 2026

Review Date(s): June 2014, June 2020

Site Location: Approximately 450 metres from the mouth of the

Waiwhakaiho River

Legal Description: Adjacent to Pukeweka 17B

Catchment: Tasman

Waiwhakaiho

a. The consent holder shall pay to the Taranaki Regional Council [the Council] all the administration, monitoring and supervision costs of this consent, fixed in accordance to section 36 of the Resource Management Act.

Special conditions

- 1. The consent authorises the placement of up to 80 metres of rock rip rap to protect the coastal walkway between grid references [NZTM] 1695982E-5678400N and 1696079E-5678390N.
- 2. The consent holder shall notify the Chief Executive, Taranaki Regional Council, in writing at least 48 hours prior to the commencement and upon completion of the initial installation and again at least 48 hours prior to and upon completion of any subsequent maintenance works which would involve disturbance of or deposition to the riverbed or discharges to water. Notification shall include the consent number and a brief description of the activity consented and be emailed to worknotification@trc.govt.nz.
- 3. The consent holder shall ensure that the area and volume of foreshore disturbance shall, so far as is practicable, be minimised and any areas which are disturbed shall, so far as is practicable, be reinstated. To achieve this no machinery shall operate on the bed of the estuary.
- 4. The consent holder shall take all reasonable steps to:
 - a. minimise the amount of sediment discharged to the estuary;
 - b. minimise the amount of sediment that becomes suspended in the estuary; and
 - c. mitigate the effects of any sediment in the estuary.

Undertaking work in accordance with *Guidelines for Earthworks in the Taranaki region*, by the Taranaki Regional Council, will achieve compliance with this condition.

5. In accordance with section 128 and section 129 of the Resource Management Act 1991, the Taranaki Regional Council may serve notice of its intention to review, amend, delete or add to the conditions of this resource consent by giving notice of review during the month of June 2014 and/or June 2020, for the purpose of ensuring that the conditions are adequate to deal with any adverse effects on the environment arising from the exercise of this resource consent, which were either not foreseen at the time the application was considered or which it was not appropriate to deal with at the time.

Signed at Stratford on 5 May 2010

For and on behalf of Taranaki Regional Council

Director-Resource Management

Coastal Permit

Pursuant to the Resource Management Act 1991 a resource consent is hereby granted by the Taranaki Regional Council

New Plymouth District Council Name of

Consent Holder: Private Bag 2025

New Plymouth 4342

05 March 2015 **Decision Date:**

Commencement Date: 05 March 2015

Conditions of Consent

Consent Granted: To erect, place and maintain a rock rip rap protection, and to

occupy the associated coastal marine space, in the

Waiwhakaiho River

01 June 2026 **Expiry Date:**

Review Date(s): June 2020

Site Location: Approximately 450 metres from the mouth of the Waiwhakiho

River

Lot D DP 1100 Lots 1-11 16 17 DP 1910 Lots 5 6 DP 6496 & Legal Description:

Pt Sec 159 Hua Dist & Pukeweka 17a 17b

Grid Reference (NZTM) Between:

(NZTM) 1696044E-5678379N and 1695966E-5678400N; and

(NZTM) 1695949E-5678393E and 1695706E-5678466N

Catchment: Tasman Sea

Waiwhakaiho

For General, Standard and Special conditions pertaining to this consent please see reverse side of this document

a. The consent holder shall pay to the Taranaki Regional Council all the administration, monitoring and supervision costs of this consent, fixed in accordance with section 36 of the Resource Management Act 1991.

Special conditions

- 1. The consent authorises the placement of approximately:
 - 80 metres of rock rip rap between grid references (NZTM) 1696044E-5678379N and 1695966E-5678400N; and
 - 245 metres of rock rip rap between grid references (NZTM) 1695949E-5678393E-1695706E-5678466N;

along the left bank of the Waiwhakaiho River to protect the coastal walkway.

- 2. The consent holder shall notify the Chief Executive, Taranaki Regional Council, in writing at least 48 hours prior to commencement and upon completion of:
 - the initial installation:
 - installation of approximately 12 metres of rock rip rap in accordance with the application received by the Council on 5 February 2015; and
 - any subsequent maintenance works which would involve disturbance of or deposition to the riverbed or discharges to water.

Notification shall include the consent number and a brief description of the activity consented and be emailed to worknotification@trc.govt.nz.

- 3. The consent holder shall ensure that the area and volume of foreshore disturbance shall, so far as is practicable, be minimised and any areas which are disturbed shall, so far as is practicable, be reinstated. To achieve this no machinery shall operate on the bed of the estuary.
- 4. The consent holder shall take all reasonable steps to:
 - a. minimise the amount of sediment discharged to the estuary;
 - b. minimise the amount of sediment that becomes suspended in the estuary; and
 - c. mitigate the effects of any sediment in the estuary.

Undertaking work in accordance with *Guidelines for Earthworks in the Taranaki region*, by the Taranaki Regional Council, will achieve compliance with this condition.

Consent 7649-1.1

5. In accordance with section 128 and section 129 of the Resource Management Act 1991, the Taranaki Regional Council may serve notice of its intention to review, amend, delete or add to the conditions of this resource consent by giving notice of review during the month of June 2020, for the purpose of ensuring that the conditions are adequate to deal with any adverse effects on the environment arising from the exercise of this resource consent, which were either not foreseen at the time the application was considered or which it was not appropriate to deal with at the time.

Signed at Stratford on 05 March 2015

For and on behalf of Taranaki Regional Council

A D McLay

Director - Resource Management

Coastal Permit Pursuant to the Resource Management Act 1991 a resource consent is hereby granted by the

Taranaki Regional Council

Name of

New Plymouth District Council

Consent Holder:

Private Bag 2025

NEW PLYMOUTH 4342

Decision Date:

25 November 2010

Commencement

Date:

25 November 2010

Conditions of Consent

Consent Granted: To install, use and maintain an outlet structure and to

occupy the related coastal space, in the bed of an

unnamed tributary and on the foreshore, within the Waitara River Estuary at or about (NZTM) 1706631E-5683630N

Expiry Date: 1 June 2027

Review Date(s): June 2015, June 2021

Site Location: Howard Street, Waitara

Legal Description: Lot 3 DP 20635 [Site of outlet]

Catchment: Waitara

Unnamed Stream 64

a. The consent holder shall pay to the Taranaki Regional Council [the Council] all the administration, monitoring and supervision costs of this consent, fixed in accordance to section 36 of the Resource Management Act.

Special conditions

- 1. The structure shall be constructed in accordance with D17/567 & 17/525, dated 26 July 2005 and provided to the Council on 22 October 2010. In the case of any contradiction between the drawing[s] and the conditions of this consent, the conditions of this consent shall prevail.
- 2. The consent holder shall notify the Chief Executive, Taranaki Regional Council, in writing at least 2 working days prior to the commencement and upon completion of the initial installation. Notification shall include the consent number and a brief description of the activity consented, be emailed to worknotification@trc.govt.nz.
- 3. The consent holder shall ensure that the area and volume of foreshore disturbance shall, so far as is practicable, be minimised and any areas which are disturbed shall, so far as is practicable, be reinstated. To achieve this no machinery shall operate on the bed of the estuary.
- 4. The works authorised by this consent will be undertaken in accordance with the '*Typical requirements for pipes through stopbanks*' as stated in Appendix 1.
- 5. The consent holder shall provide a report prepared by a qualified engineer that assesses the compliance of the installation against the requirements of special condition 4. A copy of this report will be provided to the Chief Executive of the Taranaki Regional Council within 30 days of the completion of the installation.
- 6. The consent holder shall ensure that any works associated with the installation shall only commence if the river is in a state of low flow and the weather forecast does not predict any significant rain at any time over the duration of the work.
- 7. The works shall remain the responsibility of the consent holder and be maintained so that:
 - the outlet does not become blocked and at all times allows the free flow of water through it;
 - any erosion, scour or instability of the stream bed or banks that is attributable to the works carried out as part of this consent is remedied by the consent holder.
- 8. Except with the written agreement of the Chief Executive, Taranaki Regional Council, the structure[s] authorised by this consent shall be removed and the area reinstated, if and when the structure is no longer required. A further resource consent may be required to authorise the removal of the structure, and the consent holder is advised to seek advice from the Council on this matter.

Consent 7718-1

- 9. This consent shall lapse on 31 December 2015, unless the consent is given effect to before the end of that period or the Taranaki Regional Council fixes a longer period pursuant to section 125(1)(b) of the Resource Management Act 1991.
- 10. In accordance with section 128 and section 129 of the Resource Management Act 1991, the Taranaki Regional Council may serve notice of its intention to review, amend, delete or add to the conditions of this resource consent by giving notice of review during the month of June 2015 and/or June 2021, for the purpose of ensuring that the conditions are adequate to deal with any adverse effects on the environment arising from the exercise of this resource consent, which were either not foreseen at the time the application was considered or which it was not appropriate to deal with at the time.

Signed at Stratford on 25 November 2010

For and on behalf of
Taranaki Regional Council
Director-Resource Management

Appendix 1: Typical requirements for pipes through stopbanks

Compaction and backfilling around the pipe

- a. The trench through the stopbank must be excavated wide enough to allow good compaction of the backfill material around the pipe and above the pipe up to the original ground level.
- b. Backfilling shall not commence until the concrete bedding, referred to below, is hard enough that it will not crack under the forces applied by backfilling and compaction.
- c. Backfill material shall be free of humus, vegetation and other organic material and consist of material similar to that excavated from the existing stopbank. The maximum thickness of each layer of fill, before compaction, shall be 200 mm.
- d. The Consent Holder shall identify the Maximum Dry Density and Optimum Moisture Content of the material to be used to backfill the excavated stopbank. This shall be done in accordance with Test 4.1.1, NZS4402 [also known as the Proctor Test].
- e. The Consent Holder shall confirm that the fill is compacted so that its dry density is not less than 95% of NZ Standard Compaction. Upon the completion of each 0.60 m vertical lift, testing of the backfill shall be carried out at three well-spaced locations.
- f. The Consent Holder shall confirm that the number of blows per 150 mm penetration of compacted fill is more than 6 using a Scala Penetrometer, as per NZS 4402: 1988 Test 6.5.2. Upon the completion of each 0.60 m vertical lift, testing of the backfill shall be carried out at three well-spaced locations. Material failing the tests shall be removed, re-compacted, and re-tested. The length of material to be removed shall extend in both directions, to the location of the nearest successful test, or one metre beyond the nearest toe of the stopbank, whichever is nearer.

Concrete bedding

- g. The pipe shall be laid on a concrete bedding and haunching extending from the granular filter collar, referred to below, to the outlet structure at the river end of the pipe. A high strength concrete is required given the need to place and compact the backfill as soon as possible after the pipe and concrete bedding has been placed. The concrete shall be poured directly against the bottom and sides of the trench, with no longitudinal boxing being used.
- h. One third of the pipe circumference shall be bedded in concrete with a minimum thickness of 200 mm of concrete placed under the pipe. The bedding shall have transverse construction joints at the pipe collars to accommodate shrinkage and settlement.
- i. If the bedding and the haunching are placed as two separate pours, keying will be required to ensure that haunching does not crack longitudinally and move relative to the bedding. The key shall consist of steel dowels, extending the full depth of the concrete pours, less 50 mm cover at each end. The dowels shall be made from 20 mm diameter deformed steel and placed at 1.2 m centres on both sides of the pipe.

Granular filter collar

- j. Starting at the land-side of the pipe, a collar of granular fill shall be placed so as to completely surround the pipe for a length equal to one quarter of the base width of the stopbank. The thickness of the collar above, below and beside the pipe shall be sufficient to allow the necessary compaction, but not less than 300 mm.
- k. The granular material shall be compacted in 200 mm layers with a vibrating plate compactor. Compaction of each layer shall continue until further passes of the compaction equipment produce no further discernable compaction.

I. The granular filter material shall conform to the following grading:

Sieve Size (mm)	% by weight
0.000 0.20 (11111)	passing the sieve
	passing the sieve
25	100%
13.2	75 - 95%
9.5	70 – 90 %
4.75	55 – 75%
2.36	40 – 60%
1.18	25 – 45%
0.6	10 – 30%
0.3	0 – 15%
0.15	0 – 5%
0.075	0%

A well graded river run gravel with a maximum sixe of 25 mm will generally meet this specification.

Finishing work

m. Any work that disturbs the stopbank must be reinstated as soon as practicable on completion of the works. Reinstatement will involve trimming and shaping to its as-built dimensions, and the placement of an additional 50 mm minimum thickness of topsoil regrassed.

Name of New Plymouth District Council

Consent Holder: Private Bag 2025

New Plymouth 4342

Decision Date (Review): 6 August 2015

Commencement Date

(Review):

6 August 2015 (Granted Date: 25 November 2010)

Conditions of Consent

Consent Granted: To install, use and maintain an outlet structure and to

occupy the related coastal space, in the bed of an unnamed tributary and on the foreshore, within the Waitara River

Estuary

Expiry Date: 1 June 2027

Review Date(s): June 2021

Site Location: Howard Street, Waitara

Legal Description: Lot 3 DP 20635 (Site of outlet)

Grid Reference (NZTM) 1706630E-5683630N

Catchment: Waitara

For General, Standard and Special conditions pertaining to this consent please see reverse side of this document

a. The consent holder shall pay to the Taranaki Regional Council all the administration, monitoring and supervision costs of this consent, fixed in accordance with section 36 of the Resource Management Act 1991.

Special conditions

- 1. The structure shall be constructed in accordance with D17/567 & 17/525, dated 26 July 2005 and provided to the Council on 22 October 2010. In the case of any contradiction between the drawing(s) and the conditions of this consent, the conditions of this consent shall prevail.
- 2. The consent holder shall notify the Chief Executive, Taranaki Regional Council, in writing at least 2 working days prior to the commencement and upon completion of the initial installation. Notification shall include the consent number and a brief description of the activity consented, be emailed to worknotification@trc.govt.nz.
- 3. The consent holder shall ensure that the area and volume of foreshore disturbance shall, so far as is practicable, be minimised and any areas which are disturbed shall, so far as is practicable, be reinstated. To achieve this no machinery shall operate on the bed of the estuary.
- 4. The works authorised by this consent will be undertaken in accordance with the '*Typical requirements for pipes through stopbanks*' as stated in Appendix 1.
- 5. The consent holder shall provide a report prepared by a qualified engineer that assesses the compliance of the installation against the requirements of special condition 4. A copy of this report will be provided to the Chief Executive of the Taranaki Regional Council within 30 days of the completion of the installation.
- 6. The consent holder shall ensure that any works associated with the installation shall only commence if the river is in a state of low flow and the weather forecast does not predict any significant rain at any time over the duration of the work.
- 7. The works shall remain the responsibility of the consent holder and be maintained so that:
 - the outlet does not become blocked and at all times allows the free flow of water through it;
 - any erosion, scour or instability of the stream bed or banks that is attributable to the works carried out as part of this consent is remedied by the consent holder.
- 8. The structure shall not restrict fish passage.
- 9. Except with the written agreement of the Chief Executive, Taranaki Regional Council, the structure(s) authorised by this consent shall be removed and the area reinstated, if and when the structure is no longer required. A further resource consent may be required to authorise the removal of the structure, and the consent holder is advised to seek advice from the Council on this matter.

Consent 7718-1.1

- 10. This consent shall lapse on 31 December 2015, unless the consent is given effect to before the end of that period or the Taranaki Regional Council fixes a longer period pursuant to section 125(1)(b) of the Resource Management Act 1991.
- 11. In accordance with section 128 and section 129 of the Resource Management Act 1991, the Taranaki Regional Council may serve notice of its intention to review, amend, delete or add to the conditions of this resource consent by giving notice of review during the month of June 2015 and/or June 2021, for the purpose of ensuring that the conditions are adequate to deal with any adverse effects on the environment arising from the exercise of this resource consent, which were either not foreseen at the time the application was considered or which it was not appropriate to deal with at the time.

Signed at Stratford on 6 August 2015

For and on behalf of
Taranaki Regional Council

A D McLay

Director - Resource Management

Name of New Plymouth District Council

Consent Holder: Private Bag 2025

NEW PLYMOUTH 4342

Decision Date: 10 July 2012

Commencement

Date:

10 July 2012

Conditions of Consent

Consent Granted: To place and maintain four rock groynes within the Coastal

Marine Area of the Onaero River for erosion protection purposes at or about (NZTM) 1718136E-5682934N

Expiry Date: 1 June 2027

Review Date(s): June 2015, June 2021

Site Location: Onaero Campground, Main North Road, Onaero

Legal Description: River reserve adjacent to Sec 22 Blk III Waitara SD

(Site of structure)

Catchment: Onaero

For General, Standard and Special conditions pertaining to this consent please see reverse side of this document

a. The consent holder shall pay to the Taranaki Regional Council [the Council] all the administration, monitoring and supervision costs of this consent, fixed in accordance to section 36 of the Resource Management Act.

Special conditions

- 1. The exercise of this consent shall be undertaken in accordance with the documentation submitted in support of application 7120, in terms of the location and the nature and scale of the structure. In the case of any contradiction between the documentation submitted in support of application 7120 and the conditions of this consent, the conditions of this consent shall prevail.
- 2. The consent holder shall notify the Chief Executive, Taranaki Regional Council, in writing at least 48 hours prior to commencement and upon completion of any works which would involve disturbance of, or deposition, or discharge to, the coastal marine area.
- 3. The consent holder shall provide a sediment control plan, to the satisfaction of the Chief Executive, Taranaki Regional Council prior to the commencement of works. This plan shall include control of sediments both within the water and on the river bank.
- 4. The consent holder shall ensure that the area and volume of foreshore disturbance shall, so far as practicable, be minimised and any areas which are disturbed shall, so far as practicable, be reinstated.
- 5. The consent holder shall undertake all practicable measures to minimise disturbance of the river bed and to remove all excess construction materials from the river bed.
- 6. The consent holder shall ensure that all imported rock material is free of vegetative and/or humus material.
- 7. The consent holder shall adopt the best practicable option, as defined in section 2 of the Resource Management Act 1991, to avoid or minimise the discharge of any contaminants into coastal water or onto the foreshore or seabed and to avoid or minimise any adverse effects on coastal water quality or ecosystems.
- 8. The consent holder shall ensure that during construction and maintenance periods, the area subject to works shall have sufficient signage to warn the public of any potential hazards.
- 9. The consent holder shall maintain the structure[s] in a safe and sound state, to the satisfaction of the Chief Executive, Taranaki Regional Council, such that:
 - a. Structures continue to function effectively for the purpose they were designed; and

Consent 9287-1

- b. Any erosion, scour or instability of the riverbed that is attributed to the works carried out as part of this consent is monitored and if significant deterioration to the bed or true right bank occurs, remedied by the consent holder
- 10. Except with the written agreement of the Chief Executive, Taranaki Regional Council, the structure(s) authorised by this consent shall be removed and the area reinstated, if and when the structure is no longer required. A further resource consent may be required to authorise the removal of the structure, and the consent holder is advised to seek advice from the Council on this matter.
- 11. In the event that any archaeological remains are discovered as a result of works authorised by this consent, the works shall cease immediately at the affected site and tangata whenua and the Chief Executive, Taranaki Regional Council, shall be notified within one working day. Works may recommence at the affected area when advised to do so by the Chief Executive, Taranaki Regional Council. Such advice shall be given after the Chief Executive has considered: tangata whenua interest and values, the consent holder's interests, the interests of the public generally, and any archaeological or scientific evidence. The New Zealand Police, Coroner, and Historic Places Trust shall also be contacted as appropriate, and the work shall not recommence in the affected area until any necessary statutory authorisations or consents have been obtained.
- 12. This consent shall lapse on 30 September 2017, unless the consent is given effect to before the end of that period or the Taranaki Regional Council fixes a longer period pursuant to section 125(1)(b) of the Resource Management Act 1991.
- 13. In accordance with section 128 and section 129 of the Resource Management Act 1991, the Taranaki Regional Council may serve notice of its intention to review, amend, delete or add to the conditions of this resource consent by giving notice of review during the month of June 2015 and/or June 2021, for the purpose of ensuring that the conditions are adequate to deal with any adverse effects on the environment arising from the exercise of this resource consent, which were either not foreseen at the time the application was considered or which it was not appropriate to deal with at the time.

For and on behalf of

Signed at Stratford on 10 July 2012

Taranak	i Regional	Council		
Director	-Resource	Manage	ment	

Name of New Plymouth District Council

Consent Holder: Private Bag 2025

NEW PLYMOUTH 4342

Decision Date: 25 October 2013

Commencement Date: 25 October 2013

Conditions of Consent

Consent Granted: To erect a boulder wall in the coastal marine area and to

occupy the associated coastal marine space at the mouth of

the Waitara River

Expiry Date: 1 June 2027

Review Date(s): June 2015, June 2021

Site Location: Eastern side of Waitara River mouth,

150 East Quay, Waitara

Legal Description: Pt Sec 15 Blk I Waitara SD - Foreshore Res

(Site of structure)

Grid Reference (NZTM) Between 1706466E-5683870N and 1706385E-5683923N

Catchment: Tasman Sea

Waitara

For General, Standard and Special conditions pertaining to this consent please see reverse side of this document

a. The consent holder shall pay to the Taranaki Regional Council all the administration, monitoring and supervision costs of this consent, fixed in accordance with section 36 of the Resource Management Act 1991.

Special conditions

- 1. The construction of the half tide cut-off wall shall be in accordance with:
 - a. the details provided in the 'Waitara River East Training Wall Remedial 2012 Scope of Works' document attached to the application; and
 - b. the following drawings prepared by OCEL Consultants NZ Limited:
 - Drawing No. DR-120207-001, Revision 4 and dated 31/05/12;
 - Drawing No. DR-120207-003, Revision 1 and dated 04/04/12;
 - Drawing No. DR-120207-004, Revision 3 and dated 01/06/12; and
 - Drawing No. DR-120207-005, Revision A and dated 04/07/12;

In the case of any contradiction between the drawings and the conditions of this consent, the conditions of this consent shall prevail.

- 2. The consent holder shall notify the Chief Executive, Taranaki Regional Council, in writing at least 48 hours prior to commencement and upon completion of any works which would involve disturbance of, or deposition, or discharge to, the coastal marine area. Notification shall include the consent number and a brief description of the activity consented and shall be emailed to worknotification@trc.govt.nz.
- 3. The consent holder shall ensure that the area and volume of foreshore disturbance shall, so far as practicable, be minimised and any areas which are disturbed shall, so far as practicable, be reinstated.
- 4. During construction and maintenance periods the area subject to works shall have sufficient signage to ensure public safety of any potential safety hazards.
- 5. The exercise of this consent shall comply with the noise standards as outlined within section 4.4.3 of the Regional Coastal Plan for Taranaki.
- 6. The consent holder shall adopt the best practicable option, as defined in section 2 of the Resource Management Act 1991, to avoid or minimise the discharge of any contaminants into coastal water or onto the foreshore or seabed and to avoid or minimise any adverse effects on coastal water quality or ecosystems.
- 7. The consent holder shall maintain the structure in a safe and sound state so that it continues to function effectively for its intended purpose.

Consent 9328-1

- 8. Except with the written agreement of the Chief Executive, Taranaki Regional Council, the structure(s) authorised by this consent shall be removed and the area reinstated, if and when the structure is no longer required. A further resource consent may be required to authorise the removal of the structure, and the consent holder is advised to seek advice from the Council on this matter.
- 9. This consent shall lapse on 31 December 2018, unless the consent is given effect to before the end of that period or the Taranaki Regional Council fixes a longer period pursuant to section 125(1)(b) of the Resource Management Act 1991.
- 10. In accordance with section 128 and section 129 of the Resource Management Act 1991, the Taranaki Regional Council may serve notice of its intention to review, amend, delete or add to the conditions of this resource consent by giving notice of review during the month of June 2015 and/or June 2021, for the purpose of ensuring that the conditions are adequate to deal with any adverse effects on the environment arising from the exercise of this resource consent, which were either not foreseen at the time the application was considered or which it was not appropriate to deal with at the time.

Signed at Stratford on 25 October 2013

For and on behalf of	
Taranaki Regional Council	
C .	
Chief Executive	