## RECEIVED

3 0 NOV 2017

Taranaki Regional Council

## APPENDIX 'A'

Site Drawings &

Copy of Title



#### COMPUTER FREEHOLD REGISTER **UNDER LAND TRANSFER ACT 1952**

# R.W. Muir Registrar-General of Land

#### Search Copy

Identifier

TNA1/1284

Land Registration District Taranaki

**Date Issued** 

16 December 1963

**Prior References** 

WA 132237

Estate

Fee Simple

Area

5347 square metres more or less

Legal Description Section 34 Block II Upper Waitara Survey

District

**Proprietors** 

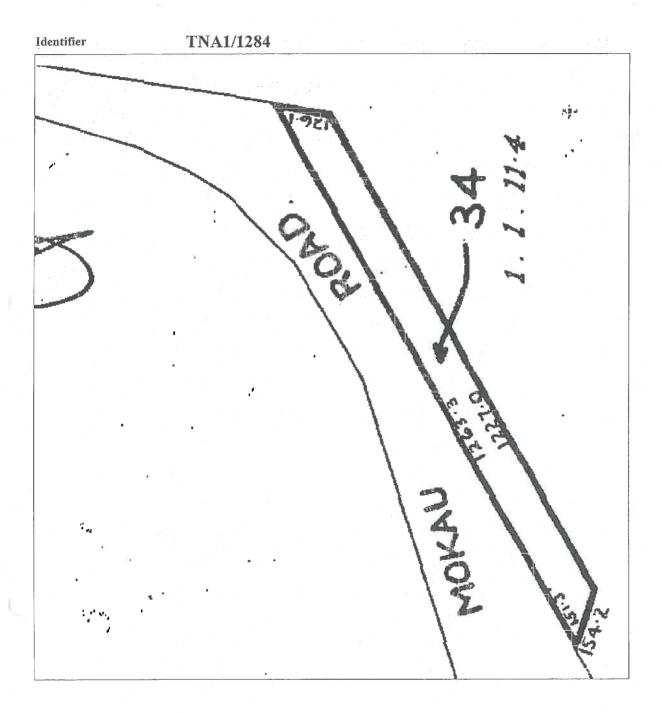
Remediation (NZ) Limited

#### Interests

Subject to Section 8 Coal Mines Amendment Act 1950

482749.4 Forestry Right pursuant to the Forestry Rights Registration Act 1983 to Bruce James Newton and Lynne Newton Term 30 years as from and including 6.7.2001 - 5.10.2001 at 9.18 am

8861871.3 Mortgage to ANZ National Bank Limited - 2.11.2011 at 3:39 pm





### COMPUTER FREEHOLD REGISTER **UNDER LAND TRANSFER ACT 1952**



#### Search Copy

Identifier Land Registration District Taranaki

TNA1/1241 28 November 1963

Date Issued

#### Prior References

TN32/108

Estate

Fee Simple

Area

640.7927 hectares more or less

Legal Description Part Section 4 Block II Upper Waitara

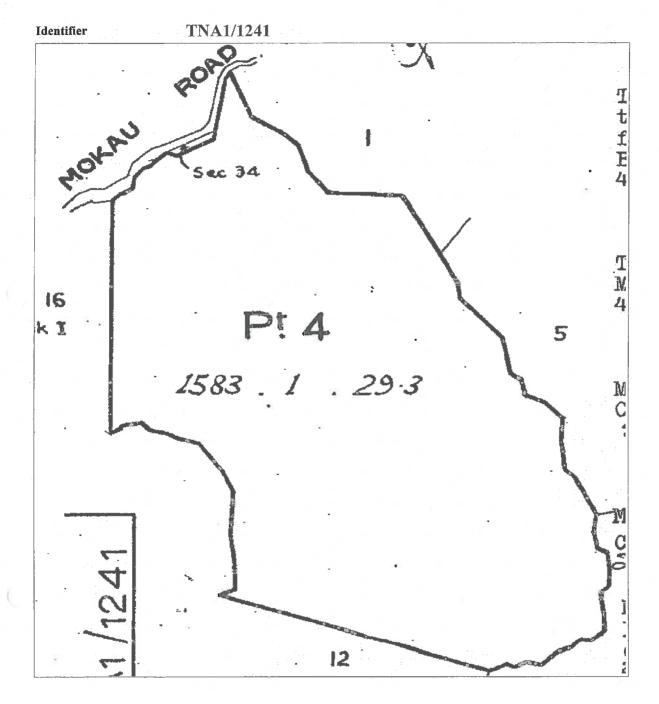
Survey District

**Proprietors** 

Remediation (NZ) Limited

#### Interests

482749.4 Forestry Right pursuant to the Forestry Rights Registration Act 1983 to Bruce James Newton and Lynne Newton Term 30 years as from and including 6.7.2001 - 5.10.2001 at 9.18 am 8861871.3 Mortgage to ANZ National Bank Limited - 2.11.2011 at 3:39 pm

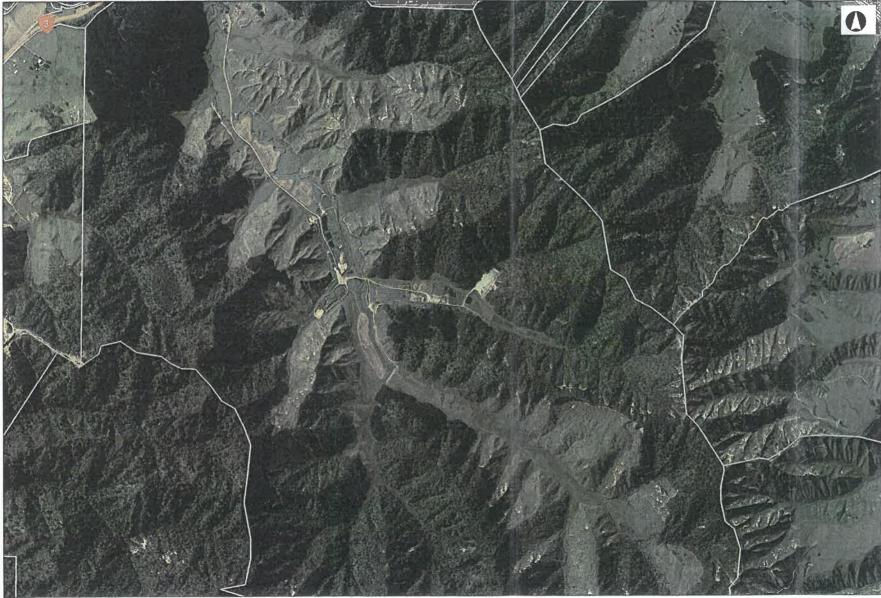


Date Printed: 04-October-2017

812.8

SCALE 1: 16,000

Projection: NZGD\_2000\_New\_Zealand\_Transverse\_Mercator



812.8

Legend

- Road (-35k)

State Highway (-47.5k Land Parcel Boundari Layers

Taranaki Regional Xplorer accepts no responsibility for incomplete or inaccurate information contained on this map. Use of this website is subject to, and constitutes acceptance of the conditions set out in our disclaimer.

This publication is copyright reserved by Taranaki Regional Xplorer.

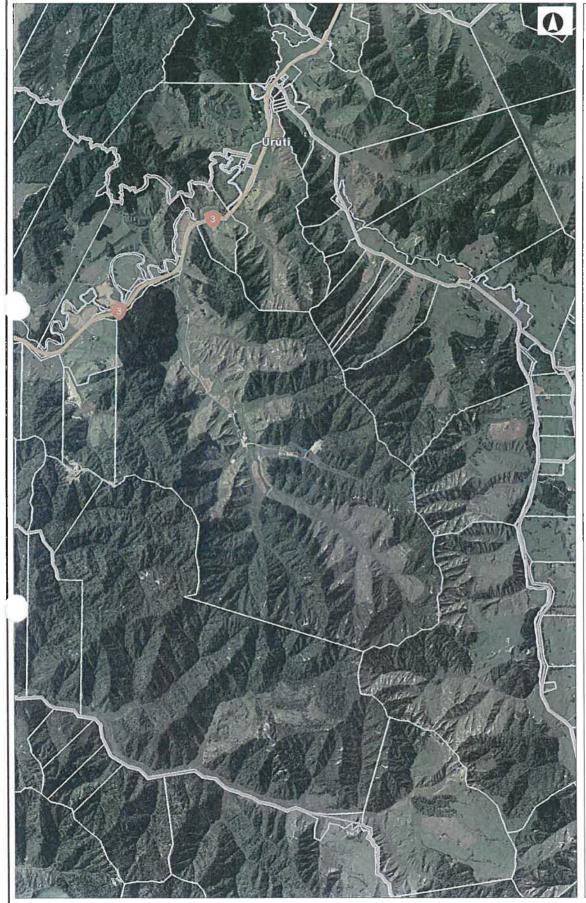
Cadastral and Topographic information is derived from Land Information

New Zealand, CROWN COPYRIGHT RESERVED.



## **Uruti Composting Site**

Date Printed: 02-November-2017



#### Legend

- Road (-35k)
- State Highway (-47.5k
  Land Parcel Boundari
  - Land Parcer E

Taranaki Regional Xplorer accepts no responsibility for incomplete or inaccurate information contained on this map. Use of this website is subject to, and constitutes acceptance of the conditions set out in our disclaimer.

This publication is copyright reserved by Taranaki Regional Xplorer. Cadastral and Topographic information is derived from Land Information New Zealand, CROWN COPYRIGHT RESERVED.

SCALE 1: 32,000

1,625.6

0
1,625.6

Meters

Projection N2GD\_2000\_New\_Zealand\_Transverse\_Mercator



## Site Layout

Date Printed: 02-November-2017

Projection: NZGD\_2000\_New\_Zealand\_Transverse\_Mercator



Legend Land Parcel Boundarie Layers

Taranaki Regional Xplorer accepts no responsibility for incomplete or inaccurate information contained on this map. Use of this website is subject to, and constitutes acceptance of the conditions set out in our disclaimer.

This publication is copyright reserved by Taranaki Regional Xplorer.

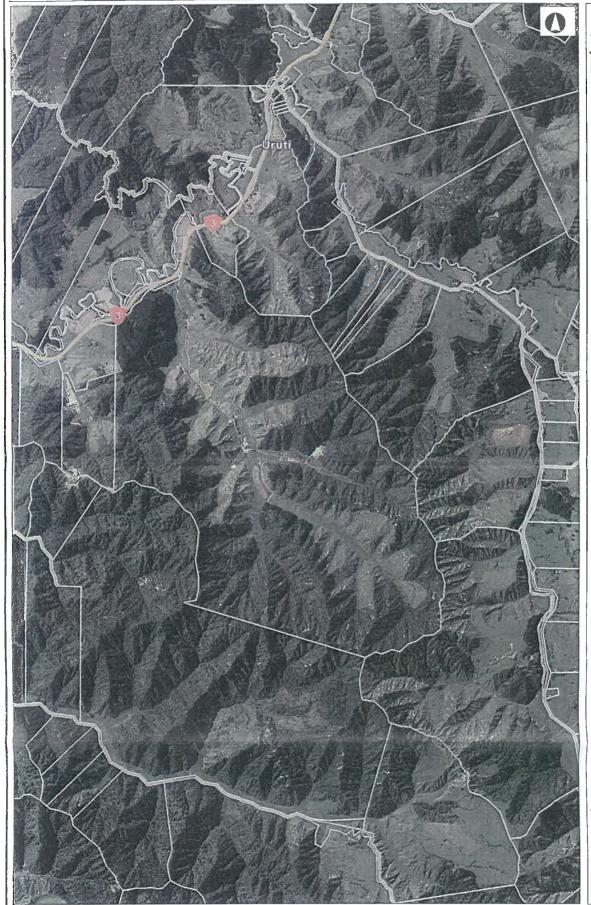
Cadastral and Topographic information is derived from Land Information

New Zealand, CROWN COPYRIGHT RESERVED.



## **Uruti Composting Site**

Date Printed: 02-November-2017



Legend

Road (-35k)

State Highway (-47.5k
Land Parcel Boundari

Layers

Taranaki Regional Xplorer accepts no responsibility for incomplete or inaccurate information contained on this map. Use of this website is subject to, and constitutes acceptance of the conditions set out in our disc

This publication is copyright reserved by Taranaki Regional Xplorer. Cadastral and Topographic information is derived from Land Information New Zealand, CROWN COPYRIGHT RESERVED.

SCALE 1: 32,000

0

1,625.6

Meters
Projection: NZGD\_2000\_New\_Zealand\_Transverse\_Mercator

Talon and Salar Sa



#### **Culvert-Catchment**

Date Printed: 02-November-2017

SCALE 1: 8,000

Projection: NZGD\_2000\_New\_Zealand\_Transverse\_Mercator



Legend

Land Parcel Boundari Layers

Runoff Coefficient 0.2 0 = 0.835 m3/s 4,502 m3/hr. where v= 1.5(0)d.

Taranaki Regional Xplorer accepts no responsibility for incomplete or inaccurate information contained on this map. Use of this website is subject to, and constitutes acceptance of the conditions set out in our disclaimer.

This publication is copyright reserved by Taranaki Regional Xplorer.

Certairel and Topographic information is derived from Land Information

New Zealand, CROWN COPYRIGHT RESERVED.



## Pad 2 Treatment System



Projection: NZGD\_2000\_New\_Zealand\_Transverse\_Mercator

PLORER

This publication is copyright reserved by Taranaki Regional Xplorer.

Ceriford and Topographic information is derived from Land Information

New Zealand, CRQWN COPYRIGHT RESERVED.

## Pad 1 Composting

Date Printed: 02-November-2017



Legend

Land Parcel Boundaric

Taranaki Regional Xplorer accepts no responsibility for incomplete or inaccurate information contained on this map. Use of this website is subject to, and constitutes acceptance of the conditions set out in our disclaimer.

This publication is copyright reserved by Taranaki Regional Xplorer.

Cadastral and Topographic Information is derived from Land Information

New Zealand, CROWN COPYRIGHT RESERVED.



SCALE 1: 2,000 101.6 0 101 Meters

Projection: NZGD\_2000\_New\_Zealand\_Transverse\_Mercator

## **Drilling Mud Pad (Pad 3)**

Date Printed: 22-November-2017



Taranaxi Regional Xplorer accepts no responsibility for incomplete or inaccurate information contained on this map. Use of this website is subject to, and constitutes acceptance of the conditions set out in our disclaimer.

This publication is copyright reserved by Taranaki Regional Xplorer.

Cadastral and Topographic information is derived from Land Information

New Zealand, CROWN COPYRIGHT RESERVED.



Legend

**La**yers

Land Parcel Boundarie

Meters Projection: NZGD\_2000\_New\_Zealand\_Transverse\_Mercalor

SCALE 1: 2,000

## **Irrigation Pond Capacity**

Date Printed: 22-November-2017



Legend

Land Parcel Boundario

SCALE 1: 1,000

Motors

Projection: NZGD\_2000\_New\_Zealand\_Transverse\_Mercator

Taranaki Regional Xplorer accepts no responsibility for incomplete or inaccurate information contained on this map. Use of this website is subject to, and constitutes acceptance of the conditions set out in our disclaimer.

This publication is copyright reserved by Taranaki Regional Xplorer.
Cadastral and Topographic information is derived from Land Information
New Zealand, CROWN COPYRIGHT RESERVED.

