Form No: 401



Office use only				
Consent number:				
Application number:				
Date received:				
Document number:				
AEE Document number:				
New/Renewal				
Draft report to be viewed: Yes / No				
Eftpos / Cash / Cheque/Int Banking/Credit Card				
Amount Paid \$ Date Pd				

Resource Consent Application

(Pursuant to sections 12 and 88 of the Resource Management Act 1991)

Coastal Permit

[to erect a structure and to occupy the associated coastal space]

(A separate application form is required for each consent being applied for)

Important: Please read carefully before completing the form

All applicants need to respond to all of the questions. If a particular section is not applicable to your application, please say so; do not leave the question blank. Questions may be answered in attached documentation if it is more convenient or insufficient space is provided on the form. If that is done, state specifically on the application form where the answer can be found (include page numbers if referring to a separate report).

If you have any questions relating to completion of this application form, please contact the Consents Department, Taranaki Regional Council on telephone (06)765-7127 or email consents@trc.govt.nz.

Marine and Coastal Area (Takutai Moana) Act 2011

Before lodging this application please contact consents Administration Staff at consents@trc.govt.nz to determine if you are required to seek comment from any Iwi Group under the Marine and Coastal Area (Takutai Moana) Act 2011 or visit www.justice.govt.nz/maori-land-treaty/marine-and-coastal-area/applications/taranaki-region/.

Lodge the application by signing below and sending the completed form to:

Mail: Taranaki Regional Council, Private Bag 713, Stratford 4352.

Attention: Consents Administration Officer

Email: consents@trc.govt.nz (if application is emailed please do not mail a hard copy unless requested to do so by the consents department.)

If you have not received an email acknowledgement for this application within 5 working days (for new

applications) or 10 working days (for renewals) please contact <u>consents@trc.govt.nz</u>.

Application is hereby made for the resource consent detailed in this form
Signature of applicant or authorised agent:
Name: Stephen O'Sullivan Date:1-02-18 Please print full name of person who signed above.

1.1	What is the purp	ose of this applica	tion?				
	New consent						
	Replacement for consent (renewa		☑ Co	onsent number of expiring cons	sent 4563-2		
		applying to change mplete form 510 i		ditions of your consent, do not	complete this form. You wil		
2	Applicant D	Details					
0.1	Applicant's name	e (full name of pro	posed co	nsent holder)			
	Please complete e	ither (a), (b) or (c)	to whom	consent is to be issued.			
(a)	Company Opuna	ke Power Ltd					
(b)	Individual(s)	First Name		Middle Name	Surname		
(c)	Trust/Partnershi	p Name					
	If Trust/Partnership: Full names of Trustees/Partners:						
	First Name		Middl	le Name Sui	rname		
0.2	E-mail steve.os	ess for service [no ullivan@xtra.co.nz na Place, Stratford		ant's address]			
	Phone 06 765 52	.37 Mob. ()274 474	555			
	Name of person	to contact regardi	ng this a _l	pplication			
	Contact Person	Stephen O'Sullivar	1				
	Phone	ent from 2.2)		Email (if differe	nt from 2.2)		

Application Purpose

05/18-#641205 Page 2 of 17

2.3	Address for service (if different from above, i.e. consultant, lawyer, or other person handling application)
	Contact Person
	E-mail
	Postal
	Phone Mob
	The Council will serve all formal documents electronically via the email address in 2.2 and 2.3 (if provided).
3	Site Details
J	Site Details
1.1	Name and address of owner or occupier at the site (if different from 2.1 and 2.2)
1.2	Location of activity (Including: Street/road name, number, and locality)
	Beach Road – Opunake Beach
1.3	Map Co-ordinates at point of works (either Longitude/Latitude or NZTM):
	Longitude Latitude OR
	1673748 E -5632044 N (NZTM)
1.4	Legal description of property at site of activity (refer to land title or rates notice)
1.5	Assessment/Valuation number of property (refer to land title or rates notice)
	Lot1 SS6265 Sub Sec 47 Borough of Opunake Blk IX Opunake SD
	ESTE SSSESS Sub Sec 47 Borough of Opunake Bik IX Opunake Sb
1.6	What is the name of the closest river or stream to where the structure is to be installed? Tasman Sea

05/18-#641205 Page 3 of 17

Location Map

2.1 The application must include an aerial photograph or clear map showing the location of the proposed works.

An aerial photograph of the site can be obtained free of charge from Taranaki Regional Explorer; http://www.trc.govt.nz/taranaki-regional-xplorer/.Alternatively, contact the Consents Department at the Council and request an aerial photograph to be provided.

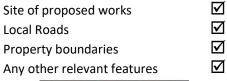
 \square Aerial photograph (or map) included

Please make sure the following is shown on your aerial photograph or map:


Site of proposed works

Local Roads

Property boundaries







5 Details of the Activity

3.1	If you have o		sal with council staff, p	lease give the pe	rson's name here:
3.2	In your own	words, briefly descr	ibe the activity you are	undertaking:	
	Tasman Sea			•	nd discharges it to the is a concrete bulkhead with a
3.3	Describe the	e proposed structure	e and its purpose.		
			nstalled in 1923, the ar		nodified in 1995 when the e generator.
3.4	This can be applicable b	done by completing	the diagram on page 6		ded with this application. other drawings. (Tick the
	, , , , , , , , , , , , , , , , , , ,	γ		G	
3.5	The structur	re is to be <i>(Tick the c</i>	applicable box)		
		Permanent			
		Temporary	Give details of dura	ition	
3.6			will be undertaken, incl nstruction, and any exc	-	nachinery to be used, any occur.
	The concret	e anchor block is alr	eady installed		

3.7 Indicate your intended post construction maintenance programme to ensure the structure continues to function as intended.

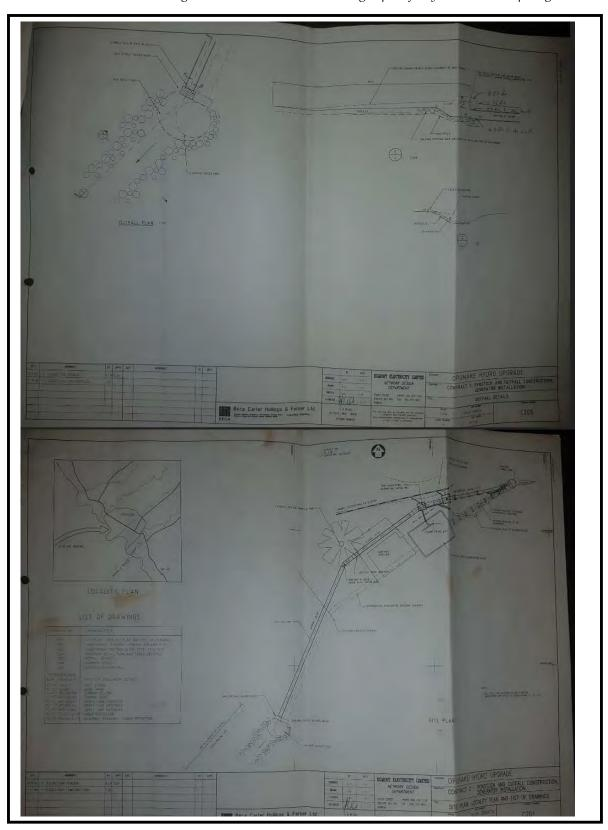
Annual inspections.

- Confirm no movement
- Confirm no damage

05/18-#641205 Page 6 of 17

6 Dimensions of proposed structure

Please fill in the diagram below showing all dimensions. Or attach any engineering plans if available. *Ensure drawing shows all dimensions including depth of any excavation or piling.*



7	Works Timetable
5.1	How long will the work take? NA Days
5.2	Proposed start date for work?
5.3	Proposed duration of works in the water?
	Days or No work in water proposed
8	Assessment of Environmental Effects
	assessment of environmental effects [AEE] in accordance with schedule 4 of the Resource Management Act 1991 must be provided th the application. The AEE detail must correspond to the scale of the effects that the activity may have on the environment.
Con tha	mpleting the AEE section of this form will be sufficient for most applications. However for activities with actual or potential effects tare significant, a separate comprehensive AEE report including specific investigations may be required.
Sch	nedule 4 can be viewed at <u>www.trc.govt.nz/resource-consent-application-forms</u>
	The anchor block has been in place since 1923,
6.1	If the application is to renew a consent, summarise the monitoring that has been undertaken and the environmental effects as identified by that monitoring.
	Annual TRC monitoring reports are available that generally included monthly inspections and that included visual check of the outfall.
	OR
	☐ New Consent/No monitoring data

05/18-#641205 Page 8 of 17

	Identify any other structures and the following coastal features in the vicinity: archaeological sites of significance, surf breaks, significant surfing areas, sites of significance to Maori, reefs, marine reserves and marine protected areas. Their locations are shown at: https://maps.trc.govt.nz/LocalMapsViewer/?map=14083dae18734b83a3a7a0fc51b34283 Specifically consider the environmental effects on these features when responding to the questions below.						
-	This v	was in	stalled	in 1923	3.		
3	Will t	the wo	ork caus	se any o	conspicuous change in colour or clarity of water		
	No	$\overline{\checkmark}$	Expla	ain why	not below		
	Yes		Desc	cribe be	elow, including description of the extent and duration of any change		
,	Alrea	ndy ins	talled				
		the act		estrict p	oublic access to the coast, either temporarily [eg, during works activity] or		
	A)	N	lo l	V			
	В)	Υ	es		Describe effects and any mitigation proposed		
I	 NA –	alread	dy insta	illed			

05/18-#641205 Page 9 of 17

Will th			
۹)	No		
В)	Yes		Detail the changes, the effects of the change and any mitigation proposed
——— Гhe co	ncrete b	lock will b	e in the tidal reaches during high tides.
Could [.]	the work	cause ad	verse erosion or deposition effects?
۹)	No	$\overline{\checkmark}$	
3)	Yes		Detail how and what mitigation is proposed
			Detail how and what mitigation is proposed
 Nil			
Nil Descril			

05/18-#641205 Page 10 of 17

	•		ironmental effects likely to occur and if so, how will they be mitigated? Eg. ing used in Coastal Marine Area
A)	No	$\overline{\checkmark}$	
В)	Yes		Detail other effects and what mitigation is proposed
The co	oncrete b	ock is uti	lised for White Baiting

6.8

05/18-#641205 Page 11 of 17

9 Assessment of Part 2 Matters and Policy

An assessment of the activity against the matters set out in Part 2 of the RMA and against any relevant provision of policy documents and regulations must be provided with the application. The assessment must be in sufficient detail to satisfy the purpose for which its required.

For most applications, the brief assessment provided below will be adequate. However for activities with significant policy implications, a specific, more comprehensive assessment is likely to be required.

•	proposal is consistent with Part 2 of the RMA (the focus of which is to promote sustainable gement of natural resources) and supported by the relevant Regional Plan.
mana	generit of natural resources) and supported by the relevant Regional Flan.
\checkmark	I will adopt the RMA assessment above; or
	I will attach an alternative assessment

10 Other Consents Required

8.1	What consents are r	equired from	other authorities	for the p	proposed activit	:y?
-----	---------------------	--------------	-------------------	-----------	------------------	-----

NIA	nn	
No	ne	_

Consent Required Authority: Taranaki Regional Council

Consent No Expiry Date	Location	Activity authorised
1795-4 1 st June 2018	South Road, (State Highway 45), Opunake	To take water from the Waiaua River in association with the Opunake hydro electric power scheme.
1796-3 1 st june 2018	Lake Opunake, Layard Street, Opunake	To take and use water from Lake Opunake for hydroelectric power generation in association with the Opunake hydroelectric power scheme
1797-3 1 st June 2018	Lake Opunake, Layard St, Opunake	To discharge sand and silt deposits from a diversion canal sand trap via a spillway to the Waiaua River in association with the Opunake hydroelectric power scheme
4658-2 1 st June 2024	Lake Opunake, Layard St, Opunake	To disturb the bed of Lake Opunake in the Waiaua catchment by removing reeds and flaxes from the edge of the lake.
4563-2 1 st June 2018	Opunake Beach, Beach Road, Opunake	To erect, place and maintain an outfall structure in the coastal marine area on the Opunake Beach foreshore in association with the Opunake hydroelectric power scheme
4744-2 1 st June 2018	Beach Road, Opunake	To discharge water from hydroelectric power generation through two marine outfall pipes into the Tasman Sea
5692-1 1 st June 2018	South Road [State Highway 45], Opunake	To disturb the bed of the Waiaua River by removing sediment build-up upstream of a weir for the purpose of maintaining the Opunake hydroelectric scheme intake
5581-1 1 st June 2018	South Road [State Highway 45], Opunake	To dam the Waiaua River in association with the Opunake hydroelectric power scheme

All are being applied for	Yes 🗹	No 🗖
---------------------------	-------	------

05/18-#641205 Page 12 of 17

11 Consultation / Affected Parties

9.1 Please provide details of consultation with people/organisations who have made applications for customary rights under the Marine and Coastal Area (Takutai Moana) Act 2011. Include how you consulted, who you consulted with and their response. A list of applicants can be found here:

www.justice.govt.nz/maori-land-treaty/marine-and-coastal-area/applications/taranaki-region/

Previous stakeholder meetings include a meeting in November 2011, the agenda is below:

- Sediment loadings in the Waiaua and the lake
- Returning lake sediment to the river
- Consent 1795-4
 - o Fish Passage
 - Residual Flow
 - Monitoring programme
 - Lake weeds

During the 2018 renewal process discussions had taken place with the key stakeholders notably Rex Langton, Heather Sharp, Fish and Game, and Counsellors from the STDC

A stakeholders meeting is programmed for 1st June 2018 with the Taranaki Fish and Game Council and the Department of Conservation and others to canvass key issues of concern.

They are expected to be as follows: (this will be updated once the meetings have been held)

- . The impact of bed load movement, debris and silt entering the canal and lake
- · Residual flows downstream of the diversion weir;
- The high water velocities at the top of the fish pass are presently posing a barrier to fish passage;

Further discussions are to be undertaken with the affected parties as listed below

- Taranaki lwi Authorised voice is Te Kāhui o Taranaki Trust Leanne Horo
- STDC Brent Manning, Group Manager Engineering Services
- Department of Conservation Nikki Palmer
- Fish and Game New Zealand Allen Stancliff
- Lions Club of Opunake.
- Rex Langton
- Gloria Kahupukoro
- Heather Sharpe

Local residents around the lake.										

05/18-#641205 Page 13 of 17

9.2	consulted. Attach correspondence if appropriate. The consultation undertaken and the information provided is to aid the Council in determining who may be adversely affected by the proposal.											
	Nil											
Please	note:	Council may determine that your application is to be notified. But generally it will be non-notified if there are no more than minor adverse effects beyond the adjacent land, and if written approval is obtained from all those people who are likely to be adversely affected in a minor or more than minor way. Council will determine the people who are likely to be adversely affected and you will have the option of obtaining their written approval so that your application can be non-notified.										
40	Drof	t veneut and conditions										
12	Drai	t report and conditions										
10.1	-	u wish to review and make comment on a draft report and recommendation [including consent ions] before any consent is issued?										
	Yes	☑ No □										
	If you	answered 'Yes' please consider agreeing to a timeframe extension [See section 13 below.]										
13	Proc	cessing Timeframes										
		MA specifies timeframes for processing resource consent applications, [for example 20 working or a non-notified application], however these timeframes can be extended with the applicant's ment.										
11.1	Do you	agree to the Taranaki Regional Council extending RMA consent processing timeframes?										
		Yes, provided that I can continue to exercise my existing consent until processing of this application is completed [renewal applications].										
		Yes, provided that the extension is for the specific purpose of discussing and trying to agree on consent conditions.										
		Yes, provided that the application process is completed before/[enter date]										

05/18-#641205 Page 14 of 17

14	Value of investn	nent (renewa	l applications)										
	Please complete this sec	tion only if your ap	plication is to renew an exis	sting consent									
12.1	Provide an assessment of	of the value of you	r investment that is depend	ent on this consent.									
	< \$10,000		\$10,000 to \$50,000										
	\$50,000 to \$250,000	$\overline{\checkmark}$	\$250,000 to \$1,000,000										
	\$1 M to \$5 M		\$5 M to \$50 M										
	>\$50 M												
15	Surrender of exi	stina conser	nt [renewal applica	tions onlyl									
				•									
	Please note that your e	xisting consent is t	o be surrendered on the gr	anting of this application.									
16	Fees and charge	es											
14.1	Initial Deposit payment application will begin.	– All applications n	nust have a deposit paid be	fore processing of the									
	Non-notified appli												
	Amount to be Paid \$1196.00 (GST incl.) per application x 1 no. of applications lodged												
	= Total Amount Pai	d \$1196.00	Payment da	ate 29-05-18									
	_												
	Notified applicatio												
	Amount to be Paid <u>\$</u>	8,050.00 (GST inc	l <u>usive)</u> per proposal										
	= Total Amount Pai	d <u>\$8,050.00</u>	Payment da	nte									
	Note:												
	1) Assume your appli	cation is non-notifi	ed unless Council has inforn	ned you otherwise.									
	2) Purchase orders a	re not acceptable a	s payment for the deposit.										
	3) An invoice/receipt	for the deposit will	l be issued shortly <u>after</u> payı	ment has been received.									

05/18-#641205 Page 15 of 17

14.2	Paym	ent me	thod	for in	itial	dep	osit														
		Chequ	ie ma	de pa	ıyabl	e to	Tara	anaki	Regi	ional	Coui	ncil (to be	e lodg	jed v	vith a	pplic	atio	วท (documents)	
		Cash/Eftpos (to be made at Taranaki Regional Council offices, 47 Cloten Rd, Stratford) Credit card payment made via Online Services at https://onlineservices.trc.govt.nz																			
	$\overline{\mathbf{V}}$	Internet Banking – please complete below, and enter all details on your internet banking payment to enable us to correctly identify your payment, otherwise processing of your application may be delayed.																			
		Paye	r Part	icular	rs:		С	0	N	S	E	N	Т		D	E	Р				
		Paye	r Refe	erence	e:		0	Р	К	-	4	5	6	3	-	2					
	<u>Tar</u>	We ap coi	ter the sugg plicat	gest i	usin use	g yo the	ur d loca	om _l atio	any	nan	ne o	r sur	nam	e, or	if y	ou m	ake	mu	ılti		
		<u>a</u>		I	<u>aran</u>	aki I	Regi	onal	Cou	ncil A	ιςςοι	ınt D	etail	s for	Inte	rnet l	3ank	ing			
		_	Bank		Bra	nch				Acco	unt N	0.					Suffi:	x		_	
			0 2		0	7	5	6		0	0 4	4 0	5	5	5		0	0	2		
		lease no																		ımber to where	!
14.3	Invoi	cing de	tails: ('wher	e to	senc	l the	invo	oice f	or th	is coı	nsent	арр	licatio	on)						
	Арр	licant	✓	1			or		Con	sulta	nt	[
14.4	Is the Yes No	Counc	il requ		to qu		·		ase o	rder	num	ber o	n fut	cure i	nvoi	ces fo	or thi	s ap	pli	cation?	

05/18-#641205 Page 16 of 17

The deposit amount is required when an application is submitted and is an **initial deposit** towards the final cost of processing the application. Processing of the application will begin when the deposit is received. Purchase orders are not acceptable as payment for the deposit and we are unable to issue you an invoice/receipt until payment has been received. The final cost of processing is based on actual and reasonable staff time and disbursements spent processing the application. The final cost (less the deposit) is invoiced at the end of the application process, but there may also be interim invoices during the process.

Where there is more than one application required for the same proposal, an initial deposit is required for each application (non notified applications).

If the consent is notified, a larger deposit will be required. We will advise if the application is to be notified.

Withdrawn applications will incur the cost for work done up to the date of withdrawal.

Applications returned due to inadequate information will incur the cost of work done in receiving the application, assessing the information and returning the application.

All collection costs incurred in the recovery of a debt will be added to the invoice amount due. Overdue invoices will incur an interest charge of 12% per annum.

Details of Council's charging policy are in its 2015/2025 Long-Term Plan. (www.trc.govt.nz/council/plans-and-reports/strategy-policy-and-plans)

Official information

The information you provide with your application is official information. It is used to help process your resource consent application and assess the impact of your activity on the environment and other people.

Your information is held and administered by the Taranaki Regional Council in accordance with the Local Government Official Information and Meetings Act 1987 and the Privacy Act 1993. This means that your information may be disclosed to other people who request it in accordance with the terms of these Acts. It is therefore important you let us know if your application includes trade secrets, commercially sensitive material or any other information you consider should not be disclosed.

Please lodge the application by signing the front page and sending the completed form to:

Mail: Taranaki Regional Council, Private Bag 713, Stratford 4352.

Attention: Consents Administration Officer

Email: consents@trc.govt.nz (if application is emailed please do not mail a hard copy unless requested to do so by the consents department.)

05/18-#641205 Page 17 of 17