

APPENDIX B

Records of Title



Search Copy



Identifier Land Registration District Taranaki **Date Issued**

TNK3/623 24 November 1998

Prior References

TNL1/195 TN129/80

Fee Simple **Estate**

Area 6225 square metres more or less Legal Description Lot 9 Deposited Plan 19328

Registered Owners Trustpower Limited

Interests

Subject to a right of way over part created by Conveyance 34499 (46R 188) (affects formerly part Section 1 Hua and Waiwakaiho Hundred)

Subject to a right of way over parts marked N, O, H, D and F on DP 19328 created by Transfer 454829.13 produced 9.10.1998 at 9.50 am and entered 24.11.1998 at 9.00 am

The easements created by Transfer 454829.13 are subject to Section 243 (a) Resource Management Act 1991 Subject to a right of way and a right to convey water over parts marked N, O, H, D & F on DP 19328 created by Transfer 454829.14 - produced 9.10.1998 at 9.50 am and entered 24.11.1998 at 9.00 am

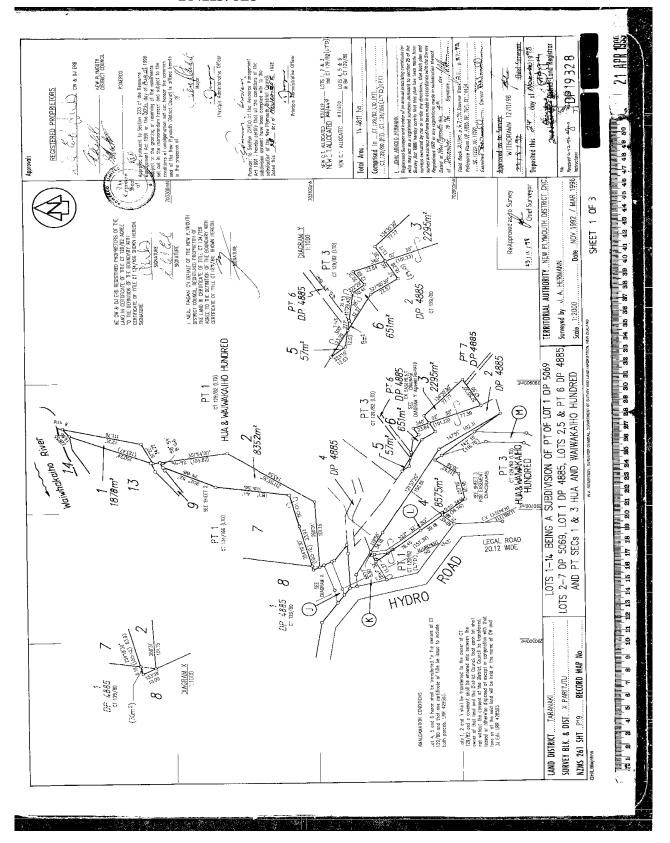
The easements created by Transfer 454829.14 are subject to Section 243 (a) Resource Management Act 1991 Subject to a right (in gross) to convey water over parts marked D, F & H on DP 19328 in favour of The New Plymouth District Council created by Transfer 454829.15 - produced 9.10.1998 at 9.50 am and entered 24.11.1998 at 9.00 am

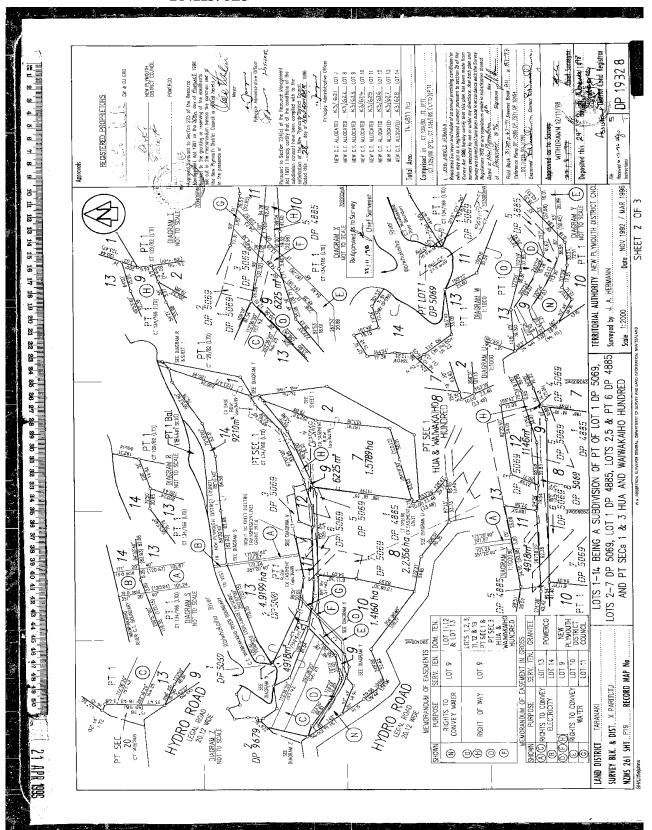
The easements created by Transfer 454829.15 are subject to Section 243 (a) Resource Management Act 1991 Subject to a right of way over parts marked N, H, O, D & F on DP 19328 specified in Easement Certificate 454829.22 - produced 9.10.1998 at 9.50 am and entered 24.11.1998 at 9.00 am

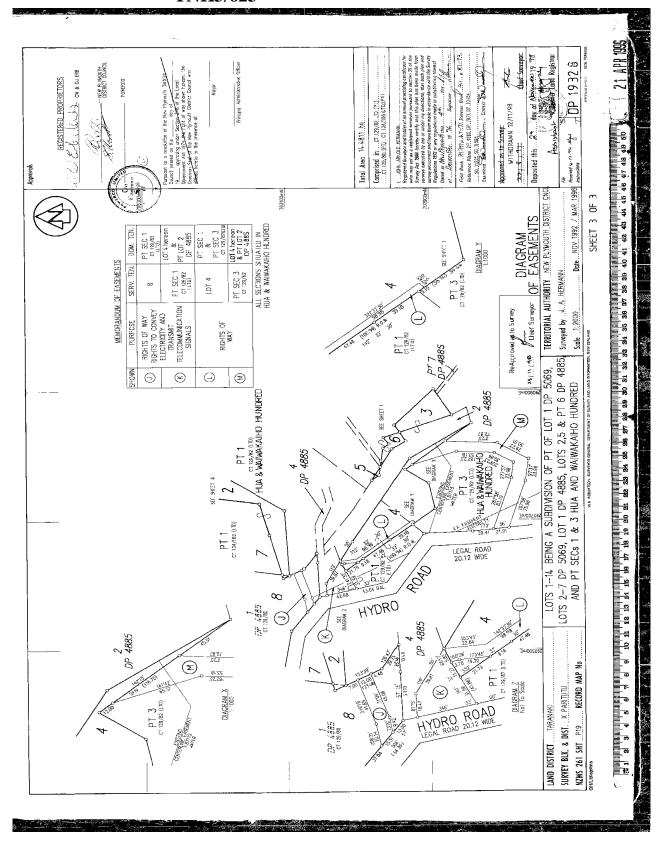
The easements specified in Easement Certificate 454829.22 are subject to Section 243 (a) Resource Management Act 1991

Subject to a right of way over the part marked A on DP 313562 created by Easement Instrument 5707226.4 -27.8.2003 at 9:00 am

The easements created by Easement Instrument 5707226.4 are subject to Section 243 (a) Resource Management Act 1991









Search Copy



Identifier Land Registration District Taranaki **Date Issued**

TNK3/624 24 November 1998

Prior References

TNL1/195

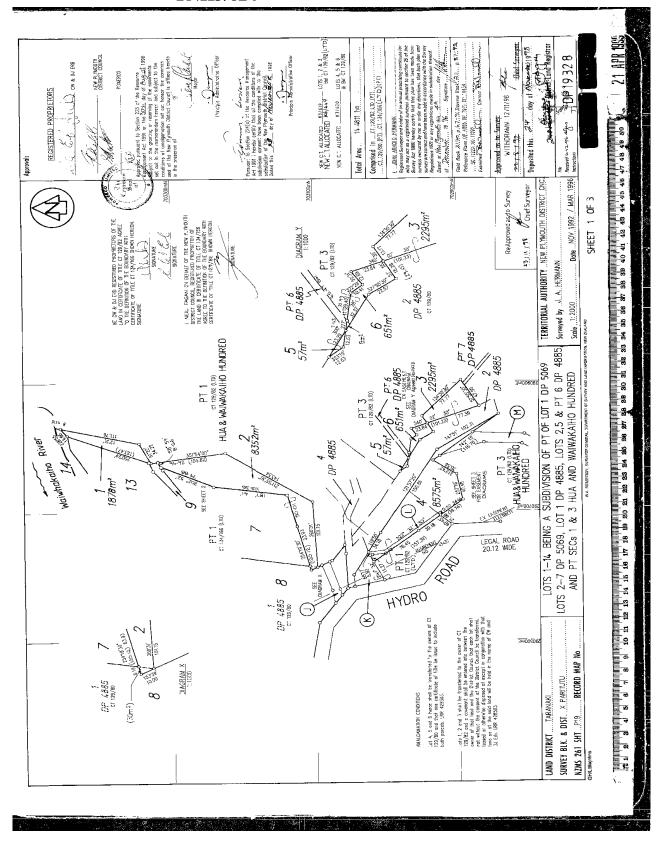
Fee Simple **Estate**

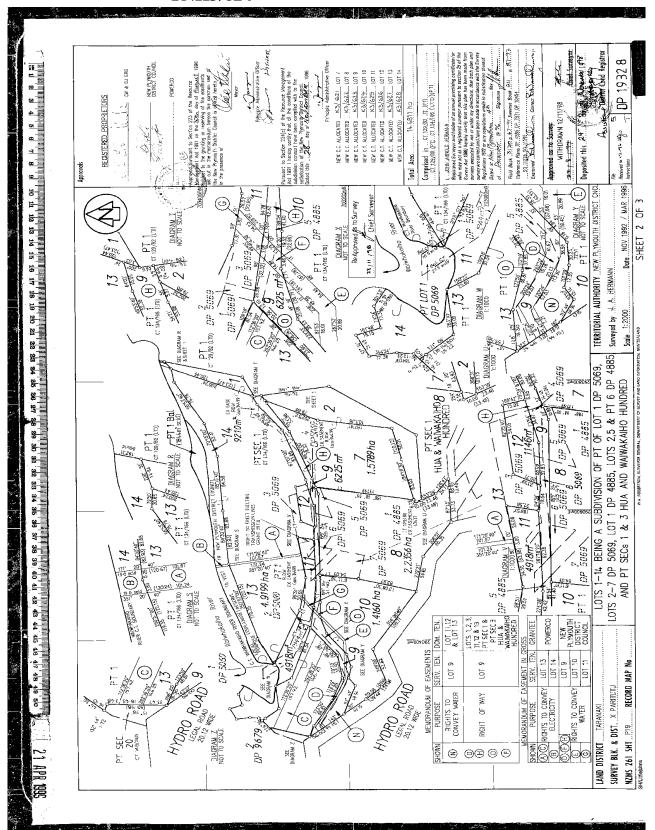
Area 1.4160 hectares more or less Legal Description Lot 10 Deposited Plan 19328

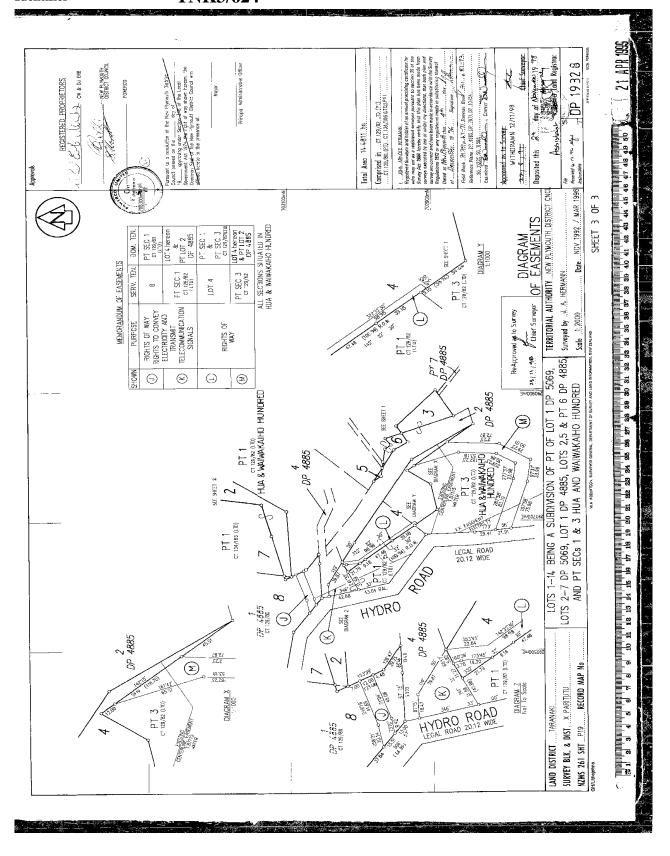
Registered Owners Trustpower Limited

Interests

Subject to a right (in gross) to convey water over part marked E on DP 19328 in favour of The New Plymouth District Council created by Transfer 454829.15 - produced 9.10.1998 at 9.50 and entered 24.11.1998 at 9.00 am The easements created by Transfer 454829.15 are subject to Section 243 (a) Resource Management Act 1991









Search Copy



Identifier Land Registration District Taranaki **Date Issued**

TNK3/625 24 November 1998

Prior References

TNL1/195 TN129/80

Fee Simple **Estate**

4918 square metres more or less Area Legal Description Lot 11 Deposited Plan 19328

Registered Owners Trustpower Limited

Interests

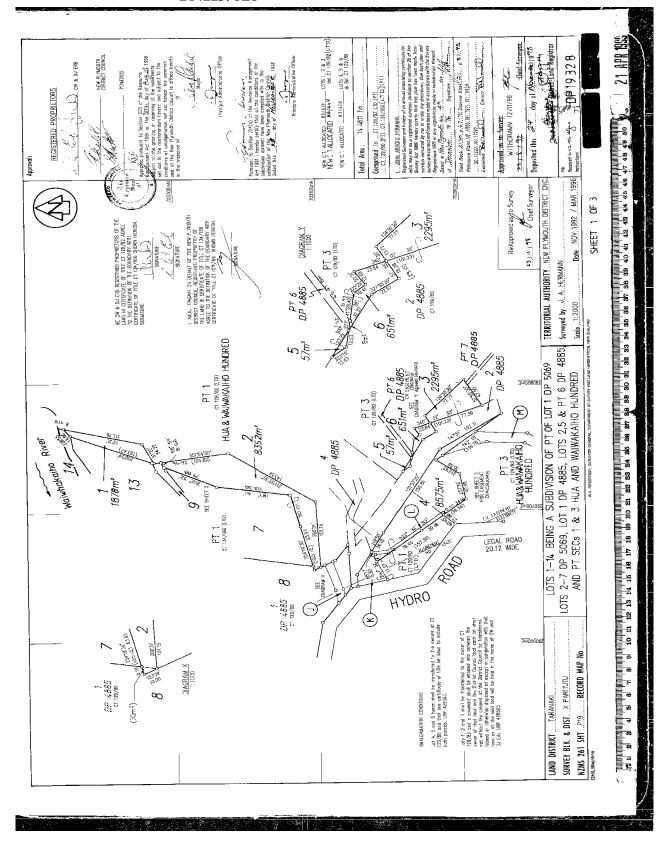
Subject to a right of way over part created by Conveyance 34499 (46R.188) (affects part formerly part Lot 1 DP 4885 & part Lots 2 & 8 DP 5069)

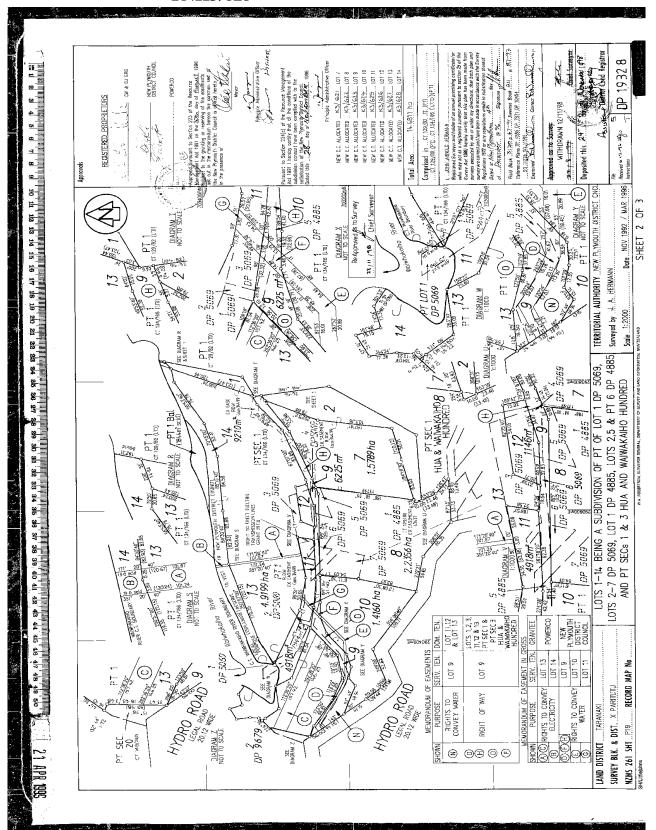
Subject to a right (in gross) to convey water over part marked G on DP 19328 in favour of The New Plymouth District Council created by Transfer 454829.15 - produced 9.10.1998 at 9.50 am and entered 24.11.1998 at 9.00 am

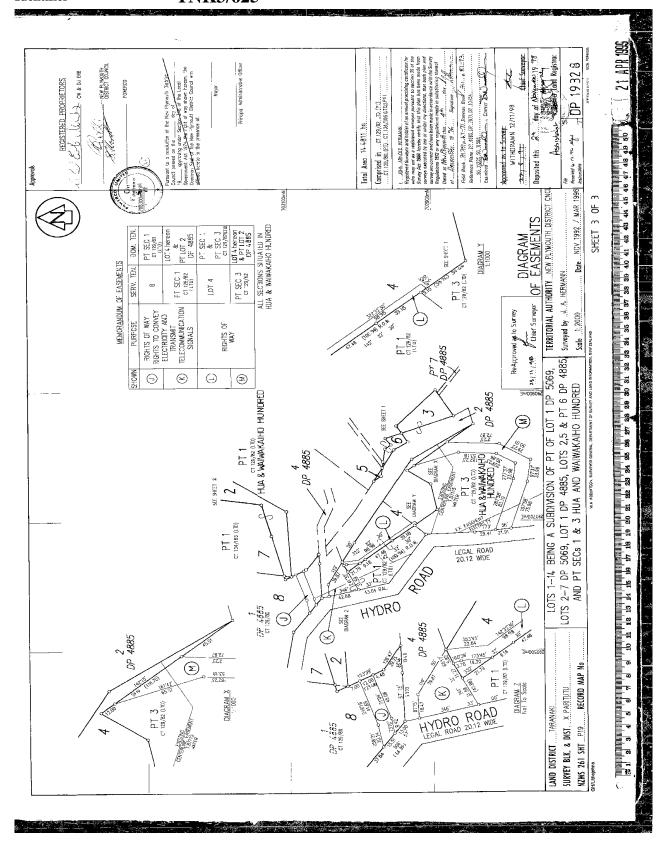
The easements created by Transfer 454829.15 are subject to Section 351E (1) (a) Municipal Corporations Act 1954

Appurtenant hereto is a right of way and right to convey water specified in Easement Certificate 454829.22 produced 9.10.1998 at 9.50 am and entered 24.11.1998 at 9.00 am

The easements specified in Easement Certificate 454829.22 are subject to Section 243 (a) Resource Management Act 1991









Limited as to Parcels Search Copy



Identifier Land Registration District Taranaki **Date Issued**

TNK4/449 24 November 1998

Prior References

TN129/82

Fee Simple **Estate**

161.3580 hectares more or less Area Legal Description Part Section 1 Hua & Waiwakaiho

Hundred and Part Section 3-4 Hua and Waiwakaiho Hundred and Lot 4, 7 Deposited Plan 4885 and Part Lot 6 Deposited Plan 4885 and Lot 8 Deposited

Plan 4886

Registered Owners Walter Gold Limited

Interests

Subject to a right of way (in gross) over part coloured yellow on the diagram on CT TN129/82 and rights to lay pipes between Albert Road and part hatched blue on the diagram on CT TN129/82, trench and lay pipes over part coloured hatched blue on the diagram on CT TN129/82 (affects Lot 4 DP 4885), tunnelling and other rights over part coloured pink on the diagram on CT TN129/82 (affects Lot 7 DP 4885) and part coloured yellow and intersecting with the said Lot 7 (affects Lot 4 DP 4885) and to lay and maintain scour pipes shown on DP 4992 and by orange lines on the diagram on CT TN129/82 in favour of The New Plymouth District Council created by Conveyance 29801 (34R 8)

Subject to a right of way (in gross) over part coloured yellow on the diagram on CT TN129/82 and rights to lay pipes between Albert Road and part hatched blue on the diagram on CT TN129/82 and to trench and lay pipes over part coloured hatched blue on the diagram on CT TN129/82 in favour of The New Plymouth District Council created by Agreement 45478 (69R 228) (affects Lot 4 DP 4885)

Subject to a right (in gross) to erect electric transmission lines over part shown on DP's 4885 and 4886 and shown by red lines on the diagram on CT TN129/82 in favour of The New Plymouth District Council created by Agreement 43437 (66R 32)

Subject to water pipeline rights (in gross) over part in favour of The New Plymouth District Council created by Transfer 87115

Subject to a right (in gross) to lay and maintain drainage pipes over part coloured grey on diagram CT TN129/82 in favour of The New Plymouth District Council created by Agreement 45478 (69R 228 - Clause 2b) (affects part Lot 6 DP 4885)

Subject to a right (in gross) to construct and maintain tunnel and other rights over part coloured purple on diagram on CT TN129/82 in favour of The New Plymouth City Council created by Agreement 45478 (69R 228 -Clause 2c) (affects Lot 8 DP 4886)

Subject to a right (in gross) to pump move convey and transport natural gas products, petroleum products, water, other liquids and gases and mixtures of any of the foregoing over part shown D-E on DP 15155 in favour of Methanex Motunui Limited created by Transfer 347221.1

The easement created by Transfer 347221.1 is subject to Section 27B of the State-Owned Enterprises Act 1986

Search Copy Dated 19/10/20 2:30 pm, Page 1 of 3 Register Only

Identifier TNK4/449

(which provides for the resumption of land on the recommendation of the Waitangi Tribunal and which does not provide for third parties, such as the owner of the land, to be heard in relation to the making of any such recommendation) (affects only the easement created by Transfer 347221.1 and not the fee simple estate herein)

Subject to a right (in gross) to pump move convey and transport natural gas products, petroleum products, water, other liquids and gases and mixtures of any of the foregoing over part shown D-E on DP 15149 in favour of (now) Todd Taranaki Limited created by Transfer 347221.2

264290 Pipeline Certificate pursuant to Section 70A of the Petroleum Act 1937 to (now) First Gas Limited - 7.1.1980 at 9.04 am (affects part)

264289 Pipeline Certificate pursuant to Section 70A of the Petroleum Act 1937 to (now) First Gas Limited - 7.1.1980 at 9.04 am

284477 Proclamation under Section 71 Petroleum Act 1937 defining the middle line of part of the Waitara-New Plymouth Methanol pipeline (Waitara to Herekawe Stream section) - 30.11.1981 at 9.08 am

303431 Pipeline Certificate pursuant to Section 70 of the Petroleum Act 1937 - 19.9.1983 at 2.41 pm (affects part)

306074 Proclamation defining the middle line of the Motunui-Omata Petrol Product Pipeline - 13.12.1983 at 10.36 am (affects part)

306075 Proclamation defining the middle line of the McKee-Omata Crude Oil Pipeline - 13.12.1983 at 10.37 am (affects part)

309027 Compensation Certificate pursuant to Section 19 Public Works Act 1981 - 9.4.1984 at 9.38 am

454829.7 COVENANT UNDER SECTION 240 RESOURCE MANAGEMENT ACT 1991 (ALSO AFFECTS CT TNK3/619) - PRODUCED 9.10.1998 AT 9.50 AM AND ENTERED 24.11.1998 AT 9.00 AM

Appurtenant hereto is a right of way created by Transfer 454829.13 - produced 9.10.1998 at 9.50 am and entered 24.11.1998 at 9.00 am

Some of the easements created by Transfer 454829.13 are subject to Section 243 (a) Resource Management Act 1991 (see DP 19328)

Appurtenant hereto is a right of way and rights to convey electricity and transmit telecommunication signals created by Transfer 454829.18 - produced 9.10.1998 at 9.50 am and entered 24.11.1998 at 9.00 am

Some of the easements created by Transfer 454829.18 are subject to Section 243 (a) Resource Management Act 1991 (see DP 19328)

Subject to a right of way and rights to convey electricity and transmit telecommunication signals over part marked K on DP 19328 created by Transfer 454829.19 - produced 9.10.1998 at 9.50 am and entered 24.11.1998 at 9.00 am

Some of the easements created by Transfer 454829.19 are subject to Section 243 (a) Resource Management Act 1991 (see DP 19328)

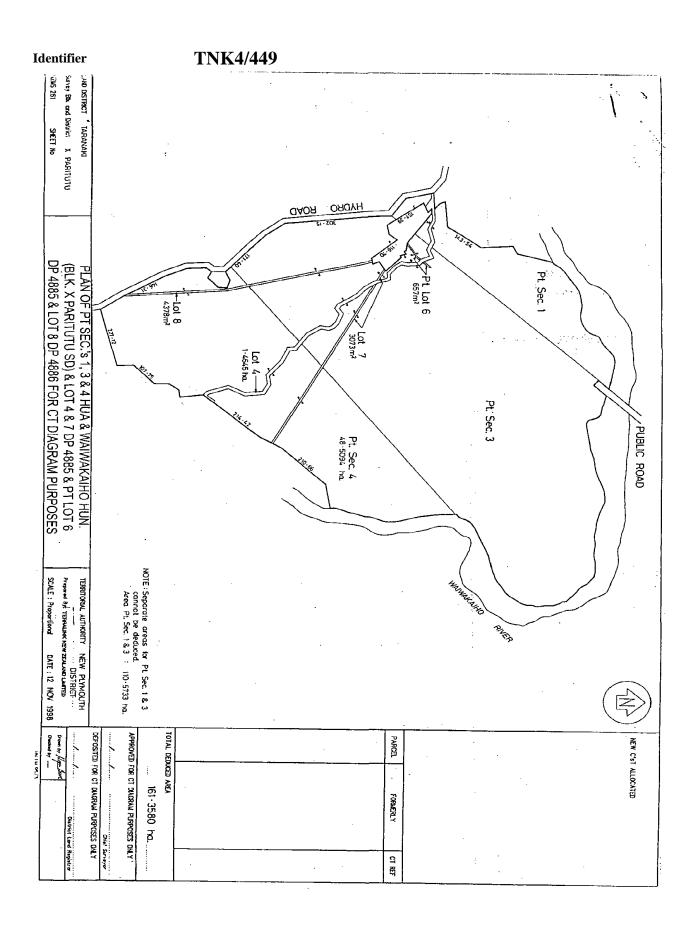
Appurtenant hereto is a right of way created by Transfer 454829.20 - produced 9.10.1998 at 9.50 am and entered 24.11.1998 at 9.00 am

Some of the easements created by Transfer 454829.20 are subject to Section 243 (a) Resource Management Act 1991 (see DP 19328)

Subject to a right of way over part marked M on DP 19328 created by Transfer 454829.21 - produced 9.10.1998 at 9.50 am and entered 24.11.1998 at 9.00 am

Some of the easements created by Transfer 454829.21 are subject to Section 243 (a) Resource Management Act 1991 (see DP 19328)

8529883.3 Mortgage to Bank of New Zealand - 21.7.2010 at 10:23 am





Search Copy



Identifier Land Registration District Taranaki **Date Issued**

TNL1/695 28 May 2001

Prior References

TNK3/620

Fee Simple **Estate**

Area 3767 square metres more or less Legal Description Lot 2 Deposited Plan 20241

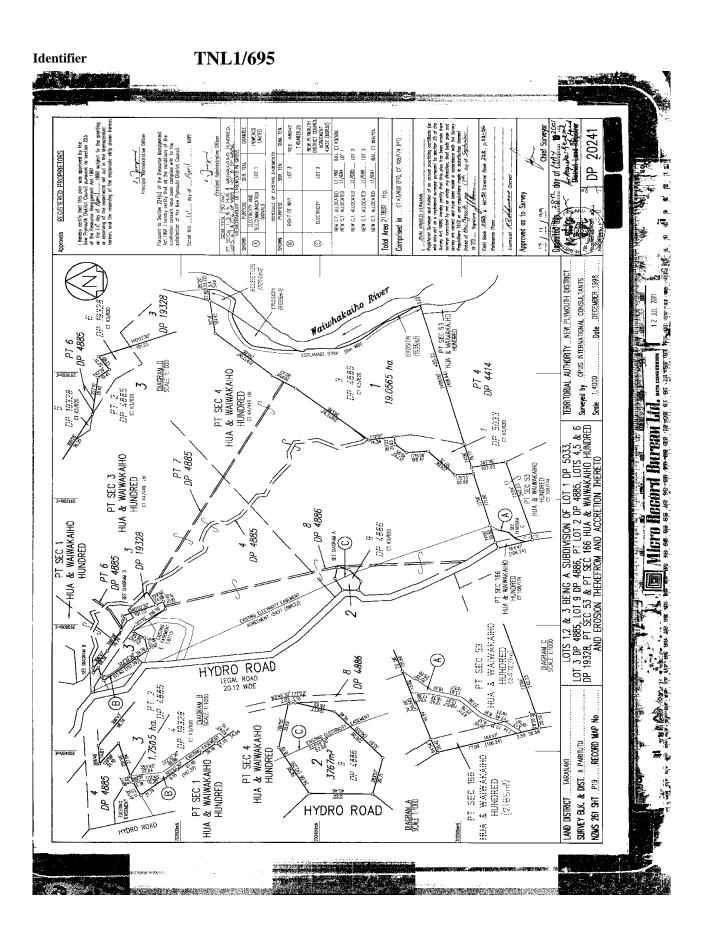
Registered Owners Trustpower Limited

Interests

Subject to a right (in gross) to transmit power transmission lines over part marked C on DP 20241 in favour of The New Plymouth District Council created by Agreement 43437 (66R.32)

Appurtenant hereto is a right of way and rights to convey electricity and transmit telecommunication signals created by Transfer 454829.19

Appurtenant hereto is a right of way created by Transfer 454829.21





Search Copy



Identifier Land Registration District Taranaki **Date Issued**

TNL1/696 28 May 2001

Prior References

TNK3/620

Fee Simple **Estate**

Area 1.7505 hectares more or less Legal Description Lot 3 Deposited Plan 20241

Registered Owners Trustpower Limited

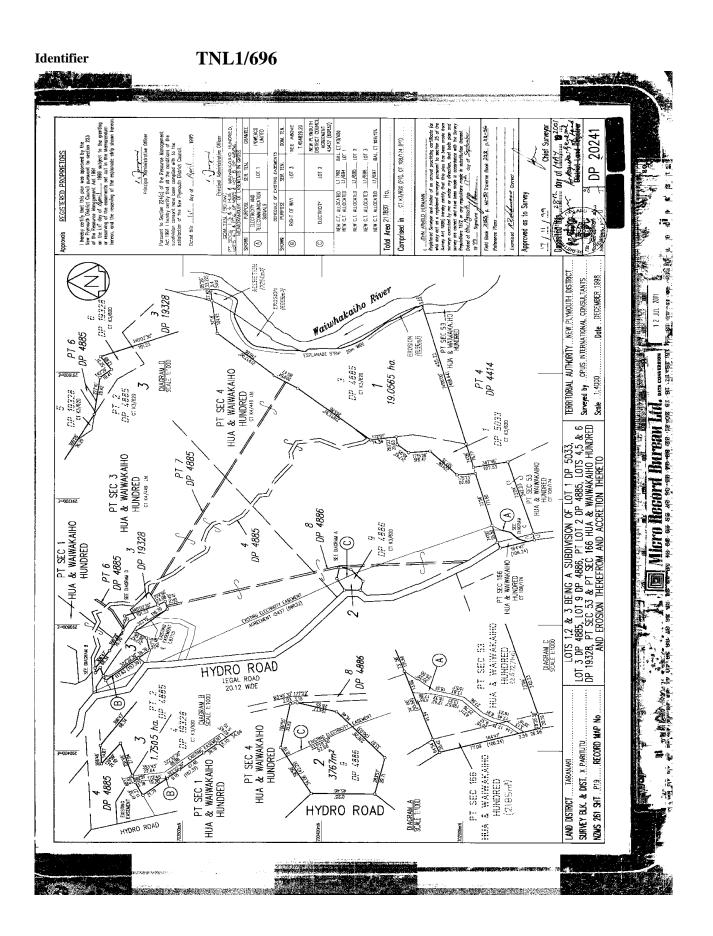
Interests

Appurtenant hereto is a right of way and rights to convey electricity and transmit telecommunication signals created by Transfer 454829.19 - produced 9.10.1998 at 9.50 and entered 24.11.1998 at 9.00 am

The easements created by Transfer 454829.19 are subject to Section 243 (a) Resource Management Act 1991 Subject to a right of way over part marked B on DP 20241created by Transfer 454829.20 - produced 9.10.1998 at 9.50 and entered 24.11.1998 at 9.00 am

The easements created by Transfer 454829.20 are subject to Section 243 (a) Resource Management Act 1991 Appurtenant hereto is a right of way created by Transfer 454829.21 - produced 9.10.2001 at 9.50 am and entered 24.11.1998 at 9.00 am

The easements created by Transfer 454829.21 are subject to Section 243 (a) Resource Management Act 1991





Search Copy



Identifier Land Registration District Taranaki **Date Issued**

TNL2/193 05 June 2002

Prior References

TNL1/697

Fee Simple **Estate**

37.1136 hectares more or less Area Legal Description Lot 3 Deposited Plan 20530

Registered Owners Trustpower Limited

Interests

171537 Certificate declaring State Highway 3 adjoining the within land to be a Limited Access Road - 26.9.1969 at

Subject to rights (in gross) to convey water marked V, W, X, Y & Z, an electricity and telecommunication signals easement marked B, D, V, W and K, a water easement marked I & U and a water, electricity and telecommunication signals easement marked R on DP 316323 in favour of New Plymouth District Council created by Transfer 5939869.1 - 22.3.2004 at 9:00 am

Appurtenant hereto is a right of way, an electricity & telecommunication signals easement and a right to convey water (tunnel) created by Transfer 5939869.2 - 22.3.2004 at 9:00 am

Subject to a right of way over part marked B, D, V & W on DP 316323 created by Transfer 5939869.2 - 22.3.2004 at 9:00 am

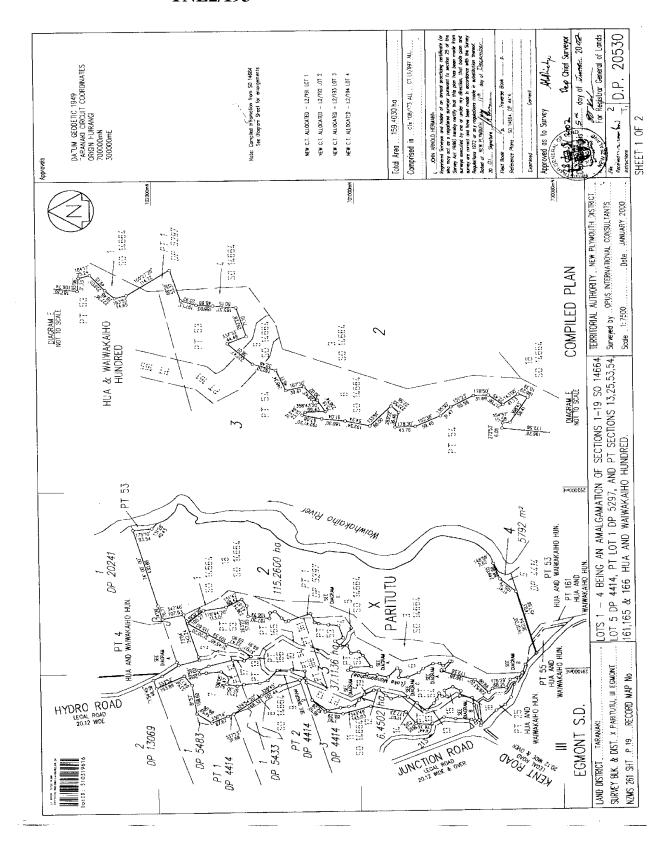
5961378.2 Encumbrance to New Plymouth District Council - 8.4.2004 at 9:00 am

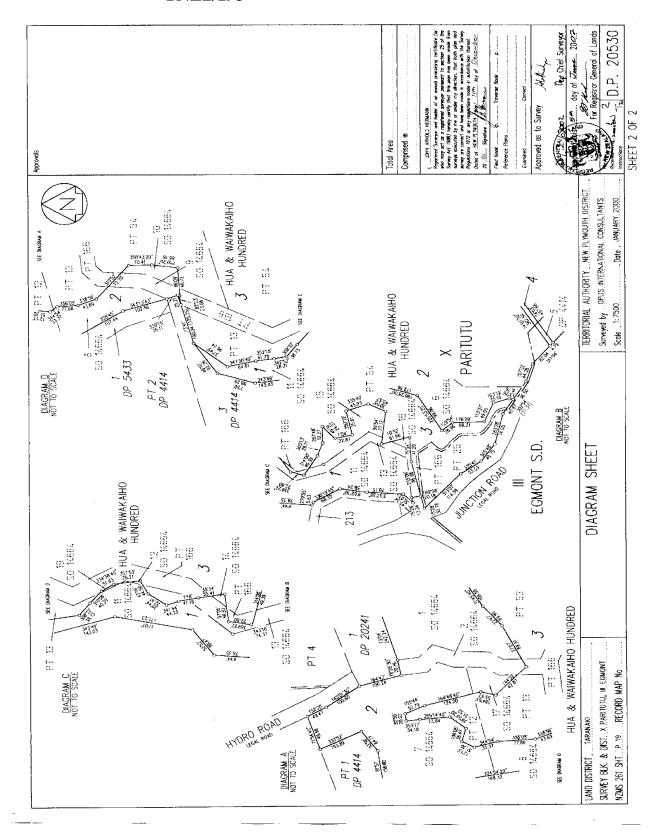
6110384.1 CAVEAT BY NEW PLYMOUTH DISTRICT COUNCIL - 11.8.2004 at 9:00 am

Subject to a electricity and telecommunication signals right over part marked U on DP 439032 created by Easement Instrument 8697434.5 - 23.12.2011 at 8:55 am

The easements created by Easement Instrument 8697434.5 are subject to Section 243 (a) Resource Management Act 1991

Client Reference polly smith=mdl000729







Search Copy



Identifier Land Registration District Taranaki **Date Issued**

TNL2/194 05 June 2002

Prior References

TNL1/697

Fee Simple **Estate**

5792 square metres more or less Area Legal Description Lot 4 Deposited Plan 20530

Registered Owners Trustpower Limited

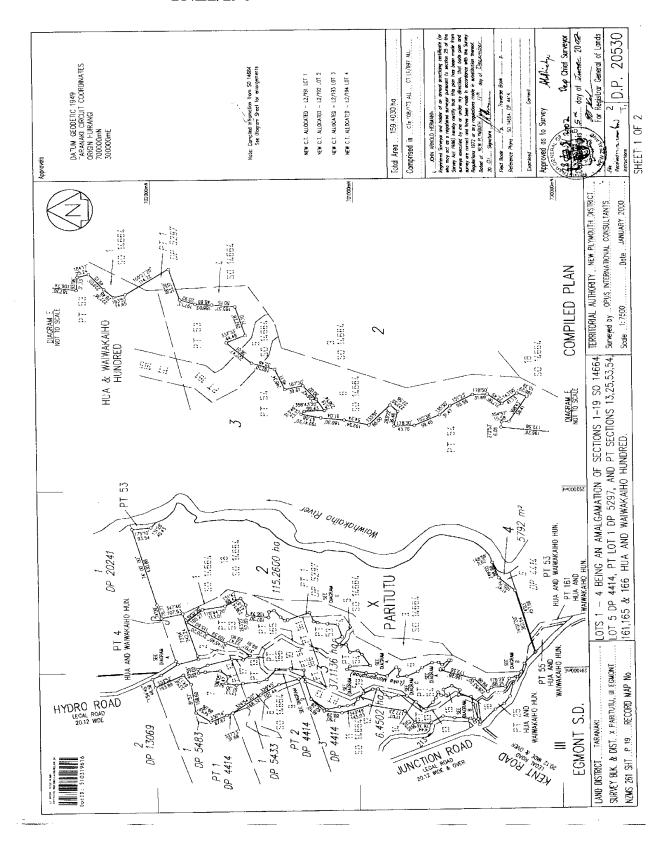
Interests

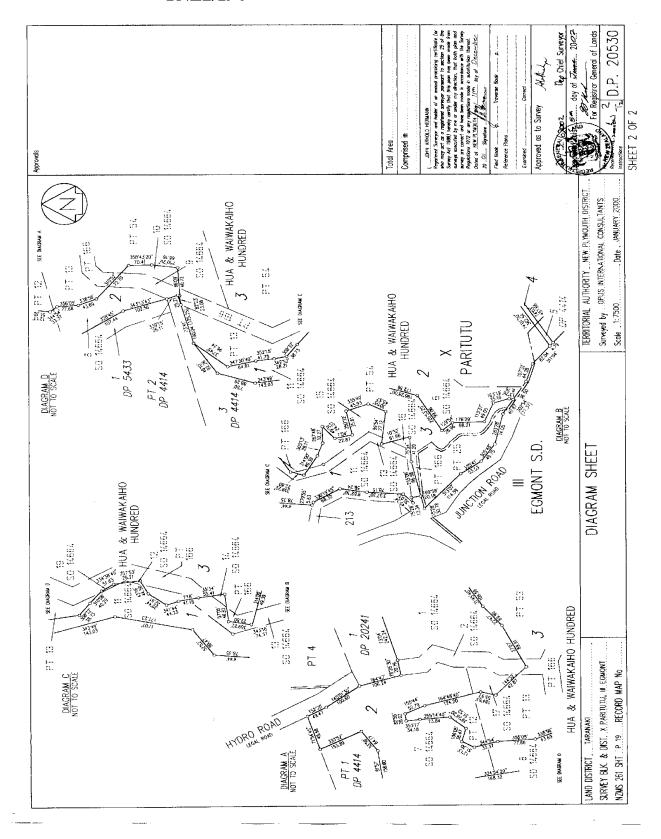
171537 Certificate declaring State Highway 3 adjoining the within land to be a Limited Access Road - 26.9.1969 at

Appurtenant hereto is a right of way and an electricity & telecommunication signals easement created by Transfer 5939869.2 - 22.3.2004 at 9:00 am

5961378.2 Encumbrance to New Plymouth District Council - 8.4.2004 at 9:00 am

6110384.1 CAVEAT BY NEW PLYMOUTH DISTRICT COUNCIL - 11.8.2004 at 9:00 am







Search Copy



Identifier Land Registration District Taranaki **Date Issued**

53660 27 August 2003

Prior References

TNK3/622

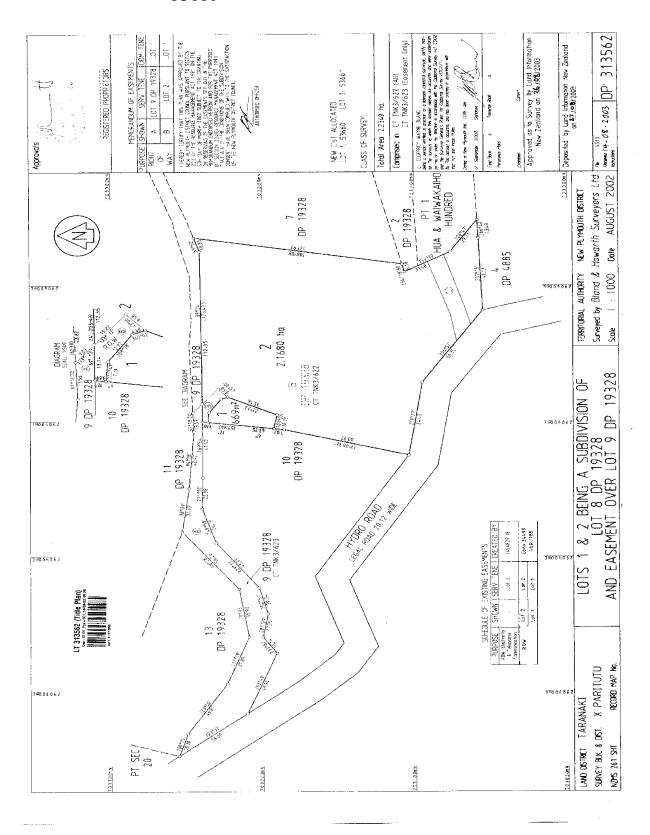
Fee Simple **Estate**

Area 669 square metres more or less Legal Description Lot 1 Deposited Plan 313562

Registered Owners Powerco Limited

Interests

Subject to a right of way over part created by Conveyance 34499 (46R .188) (affects formerly part Lot 1 DP 4885) Appurtenant hereto is a right of way created by Easement Instrument 5707226.4 - 27.8.2003 at 9:00 am The easements created by Easement Instrument 5707226.4 are subject to Section 243 (a) Resource Management Act 1991





Search Copy



Identifier Land Registration District Taranaki **Date Issued**

53661 27 August 2003

Prior References

TNK3/622

Fee Simple **Estate**

Area 2.1680 hectares more or less Legal Description Lot 2 Deposited Plan 313562

Registered Owners Trustpower Limited

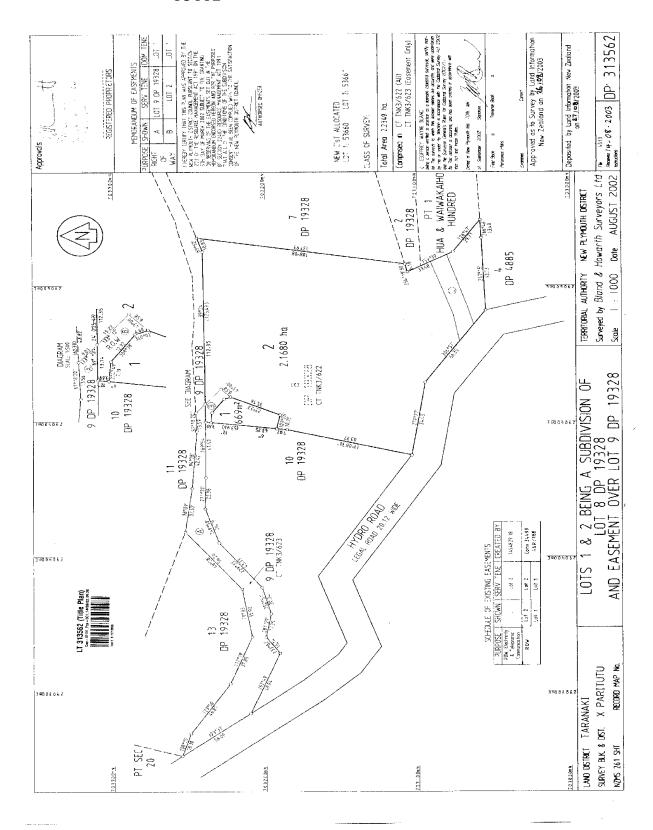
Interests

Subject to a right of way over part created by Conveyance 34499 (46R .188) (affects formerly part Lot 1 DP 4885) Subject to a right of way and rights to convey electricity and transmit telephonic communication signals over

the part marked J on DP 313562 created by Transfer 454829.18 - produced 9.10.1998 at 9.50 am and entered 24.11.1998 at 9.00 am

The easements created by Transfer 454829.18 are subject to Section 243 (a) Resource Management Act 1991 Subject to a right of way over the part marked B on DP 313562 created by Easement Instrument 5707226.4 -27.8.2003 at 9:00 am

The easements created by Easement Instrument 5707226.4 are subject to Section 243 (a) Resource Management Act 1991





Search Copy



Identifier Land Registration District Taranaki **Date Issued**

543567 23 December 2011

Prior References

234334

Fee Simple **Estate**

115.6720 hectares more or less Area Legal Description Lot 3 Deposited Plan 439032

Purpose Catchment protection

Registered Owners

New Plymouth District Council

Interests

171537 Certificate declaring State Highway 3 adjoining the within land to be a Limited Access Road - 26.9.1969 at 10.24 am (affects part formerly Lot 2 DP 20530)

Appurtenant to part formerly Lot 2 DP 20530 is a right of way and an electricity & telecommunication signals easement created by Transfer 5939869.2 - 22.3.2004 at 9:00 am

Subject to a right of way over parts marked A, W, C and T, an electricity & telecommunication signals easement over parts marked J, L, M, N, R, Y and Z and a right to convey water (tunnel) over parts marked H, L, M, O, R, Y and Z all on DP 439032 created by Transfer 5939869.2 - 22.3.2004 at 9:00 am

Subject to Section 11 Crown Minerals Act 1991 (affects part formerly Section 37 SO 323897)

Subject to Part IVA Conservation Act 1987 (affects part formerly Section 37 SO 323897)

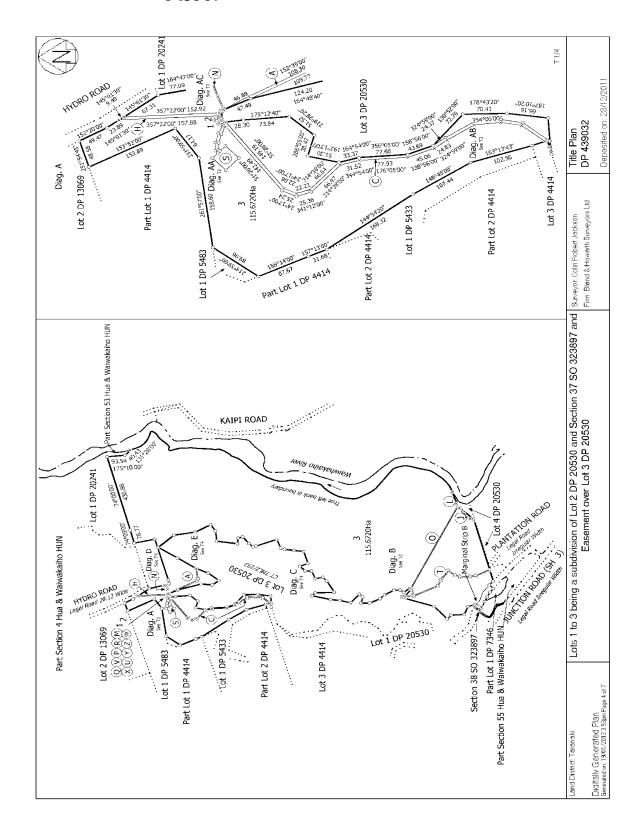
8910184.1 Notice pursuant to Section 195(2) Climate Change Response Act 2002 - - 9.11.2011 at 4:30 pm (affects part formerly Lot 2 DP 20530)

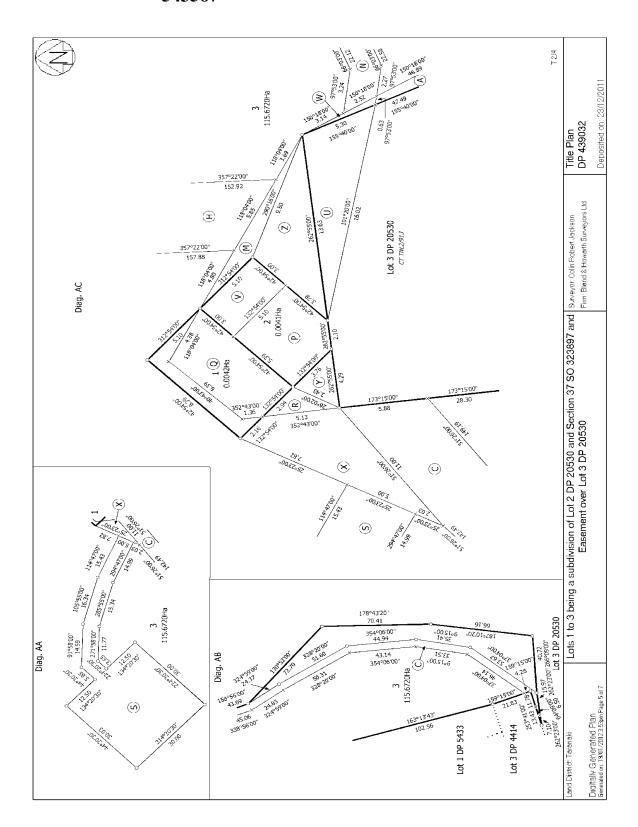
Subject to a right of way over parts marked Z, C, X, R and Y and electricity and telecommunication signals rights over parts marked T, W and Z all on DP 439032 created by Easement Instrument 8697434.6 - 23.12.2011 at 8:55 am

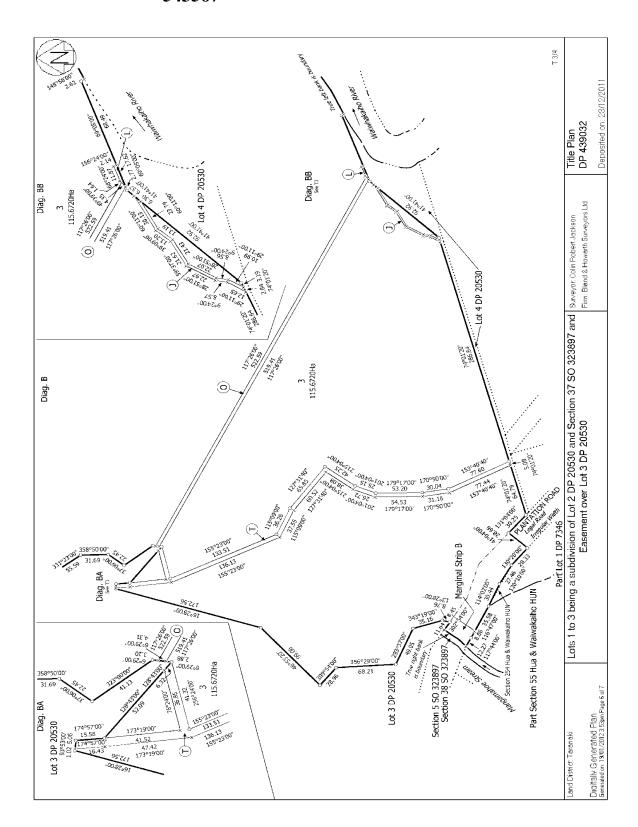
The easements created by Easement Instrument 8697434.6 are subject to Section 243 (a) Resource Management

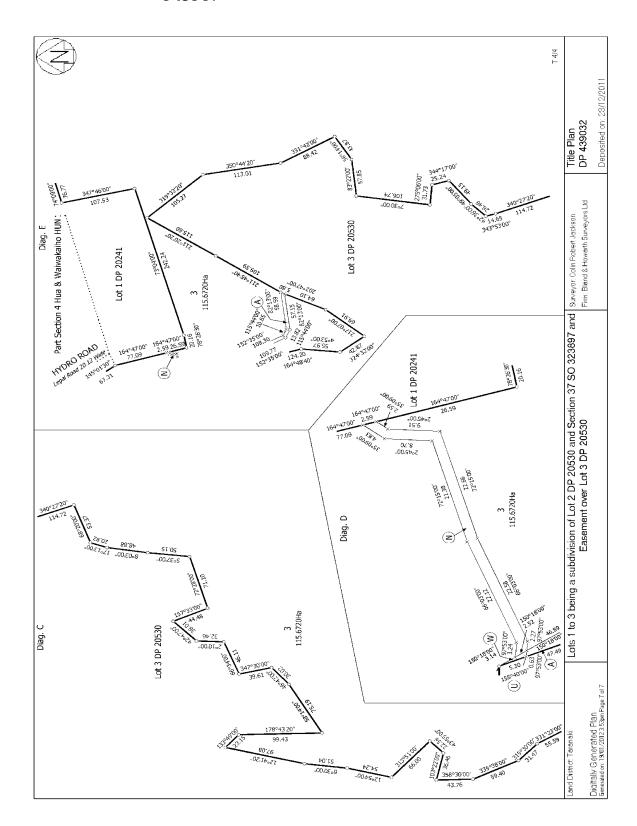
Subject to a dump site right over part marked S on DP 439032 created by Easement Instrument 8697434.7 -23.12.2011 at 8:55 am

The easements created by Easement Instrument 8697434.7 are subject to Section 243 (a) Resource Management Act 1991











Search Copy



Identifier Land Registration District Taranaki **Date Issued**

TNK3/621 24 November 1998

Prior References

TN129/80 TNL1/195

Fee Simple Estate

Area 1.5789 hectares more or less Legal Description Lot 7 Deposited Plan 19328

Registered Owners Trustpower Limited

Interests

