

Taranaki Regional Transport Committee



CIP connectivity programmes update

Overview – Taranaki region



Funding

• Crown Infrastructure funding: ~\$47 million

• UFB: ~\$37 million

• Rural broadband/mobile: ~\$10 million

Coverage

• UFB -~77% Taranaki population

-17 cities/towns

Rural Broadband ~-2,415 end users

-only 0.3% of regional population left

Mobile black spots: -78 km new State Highway

-3 tourism sites

-17 new mobile towers

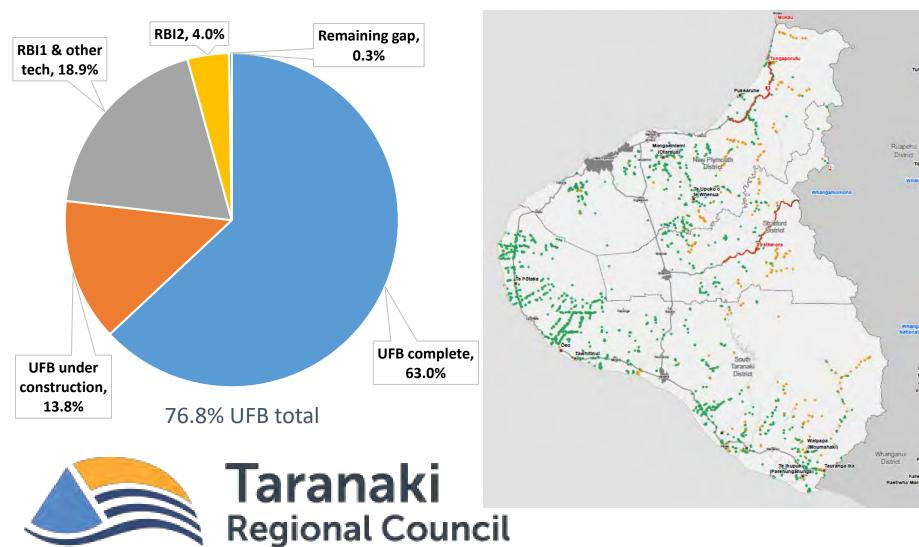
41 Marae eligible for broadband coverage

Overall, 99.8% of New Zealand's population will have access to broadband

New coverage in Taranaki by programme



Including the recently announced RBI2/MBSF expansion, the Taranaki region will have the following broadband coverage, by programme:



Progress – UFB programme



TARANAKI REGION	Town	District/City	End User	Pop Est	Completion	Partner	
	New Plymouth	New Plymouth	25,593	56,512	COMPLETE	UFF	
	Oakura	New Plymouth	680	1,976	COMPLETE	UFF	
	Inglewood	New Plymouth	1,546	3,535	2H_2019	UFF	
	Lepperton	New Plymouth	109	247	1H_2020	Chorus	
	Waitara	New Plymouth	2,863	7,133	1H_2020	UFF	
	Okato	New Plymouth	284	594	2H_2020	Chorus	
	Urenui	New Plymouth	229	344	1H_2021	Chorus	
	Hawera	South Taranaki	4,494	9,756	COMPLETE	UFF	
	Normanby	South Taranaki	418	1,253	COMPLETE	UFF	
	Opunake	South Taranaki	847	1,326	COMPLETE	Chorus	
	Eltham	South Taranaki	1,018	1,791	COMPLETE	UFF	
	Manaia	South Taranaki	668	1,014	2H_2019	Chorus	
	Waverley	South Taranaki	422	688	2H_2019	Chorus	
	Kaponga	South Taranaki	174	271	1H_2020	Chorus	
	Patea	South Taranaki	689	1,020	1H_2020	Chorus	
	Stratford	Stratford	2,804	5,758	COMPLETE	UFF	
	Midhirst	Stratford	86	163	1H_2020	Chorus	
	Grand Total	Taranaki Region	42,924	93,380			
-			and the same of the same of			No. of Concession, Name of Street, or other party of the Concession, Name of Street, or other party of the Concession, Name of Street, or other party of the Concession, Name of Street, or other party of the Concession, Name of Street, or other party of the Concession, Name of Street, or other party of the Concession, Name of Street, or other party of the Concession, Name of Street, or other party of the Concession, Name of Street, or other party of the Concession, Name of Street, or other party of the Concession, Name of Street, or other party of the Concession, Name of Street, or other party of the Concession, Name of Street, or other party of the Concession, Name of Street, or other party of the Concession, Name of Street, or other party of the Concession, Name of Street, or other party of the Concession, Name of Street, or other party of the Concession, Name of Street, or other party of the Concession, Name of Street, or other party of the Concession, Name of Street, or other party of the Concession, Name of Street, or other party of the Concession, Name of Street, or other party of the Concession, Name of Street, or other party of the Concession, Name of Street, or other party of the Concession, Name of Street, or other party of the Concession, Name of Street, or other party of the Concession, Name of Street, or other party of the Concession, Name of Street, or other party of the Concession, Name of Street, or other party of the Concession, Name of Street, or other party of the Concession, Name of Street, or other party of the Concession, Name of Street, or other party of the Concession, Name of Street, or other party of the Concession, Name of Street, or other party of the Concession, Name of Street, or other party of the Concession, Name of Street, or other party of the Concession, Name of Street, or other party of the Concession, Name of Street, or other party of the Concession, Name of Street, or other party of the Concession, Name of Street, or other party of the Concession, Name of Street, or other pa	

Inglewood has just been handed over

REGION COMPLETED TO DATE:

34,836 EU

82% BUILD COMPLETE

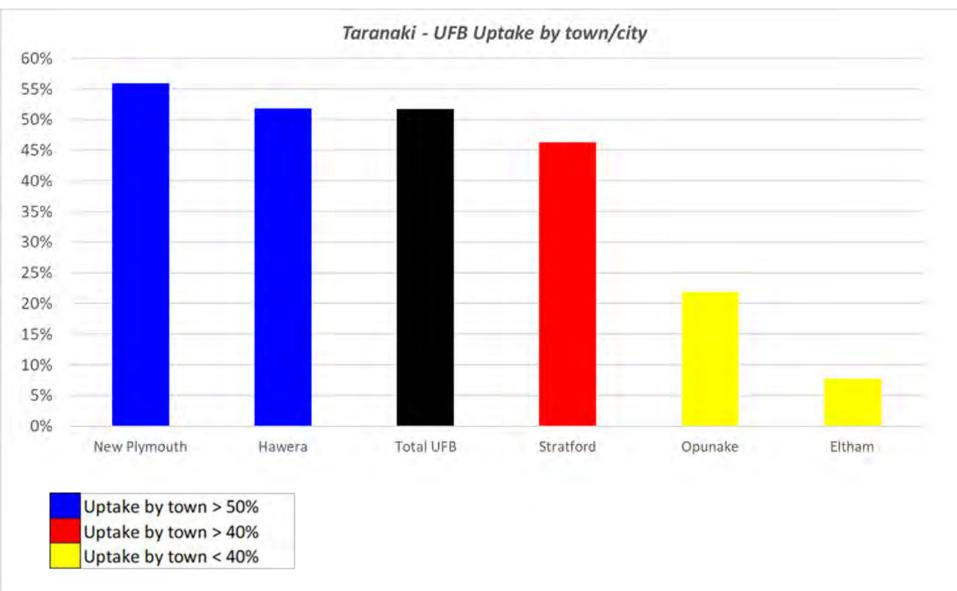
UFB coverage in Taranaki

- 7 cities/towns (~32,800 premises) completed
- 3 towns underway, 7 to go
- ~42,900 premises total



UFB uptake





Progress – RBI2/MBSF programme



RBI2/MBSF coverage to date in **Taranaki**

- ~1,065 rural households and businesses with new RBI2 broadband coverage
- RCG and mobile network operators have been building this summer, and a number of sites in Taranaki under way:
 - Junction Rd (just completed)
 - Te Wera
 - Douglas
- Primo Wireless build underway (~270 sites so far)

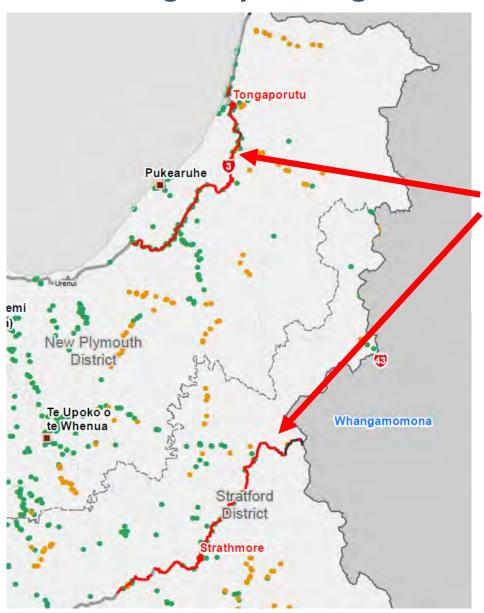






MBSF – State Highway coverage





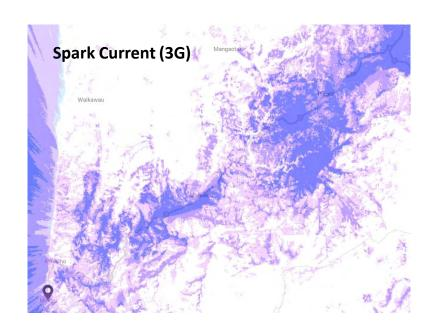
78 km new State Highway coverage

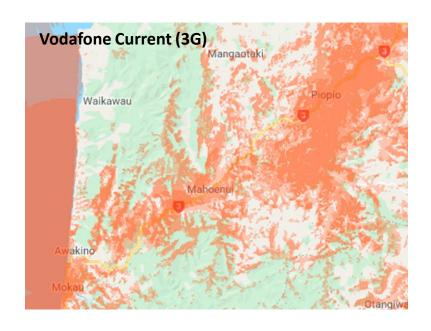
- State Highway New Coverage Expansion Contracts*
- State Highway New Coverage Base Contracts*
- State Highway Remaining

31 km remaining

Existing Mobile Coverage State Highway 3





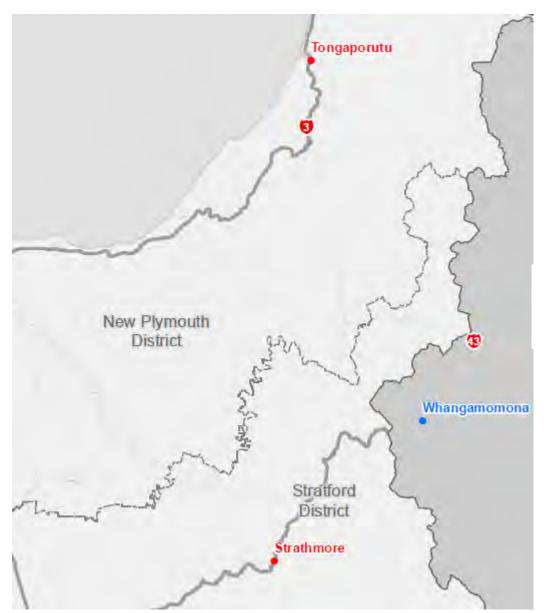


HIGHWAY BLACK SPOT ZONE ID	STATE HIGHWAY LOCATION	STATE HIGHWAY	APPROXIMATE START AND END POINTS	REGION/S	MAXIMUM DRIVETIME FROM COVERAGE (MINUTES)	DAILY	APPROXIMATE LENGTH OF STRETCH (KM)
34	North Taranaki	3	Awakino River, Mangamaio Road	Taranaki, Waikato	10	2,509	68

~ 31 Km of SHW 3 will receive mobile coverage from 5 mobile towers

MBSF – Tourism site coverage







3 tourism sites

- Tourism New Coverage Expansion Contacts*
- Tourism New Coverage Base Contracts*



Commercial in Confidence

Progress – RBI2/MBSF programme







Source: Primo Wireless



Progress – RBI2/MBSF programme














Rural broadband offers











PGF Marae Digital Connectivity programme







- 41 eligible
 Marae in
 Taranaki region
- 112 applications
- ~57 in progress
- RFP in July





Taranaki region eligible Marae

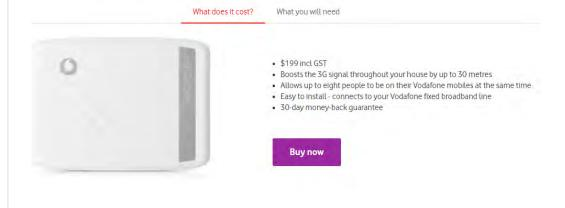


- Infrastructure coverage
- Assisting connectivity package
- Assisting equipment package

On-farm mobile solutions

Let our Sure Signal device give you a boost





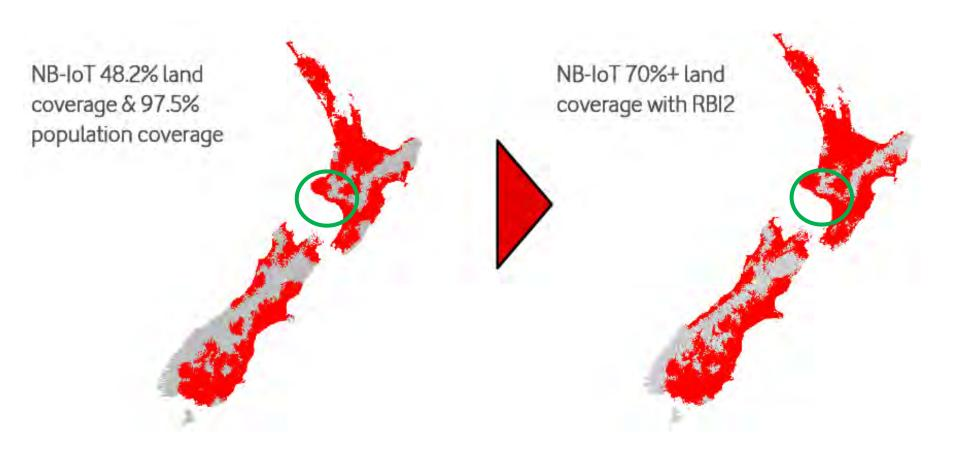






Expansion of IOT coverage due to RBI2/MBSF



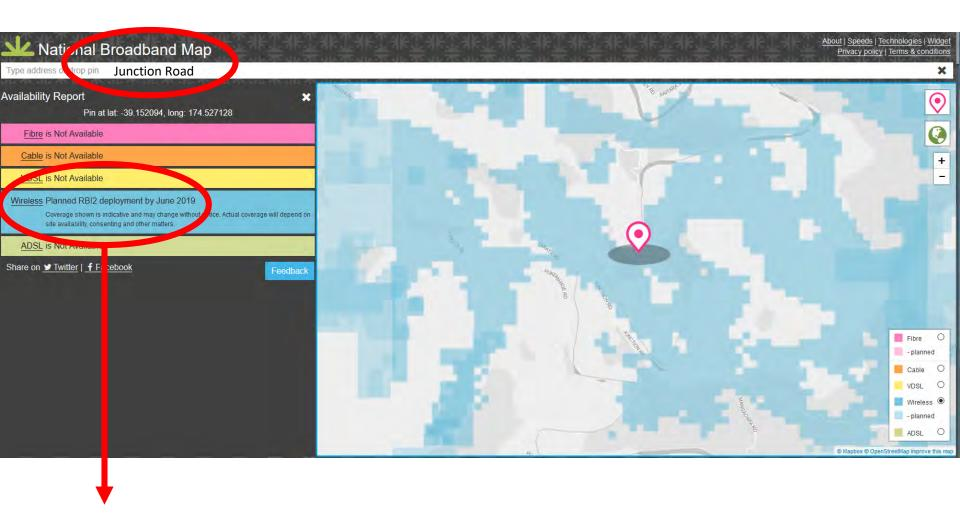


Note: DOC land/national parks: 30% of NZ's land mass



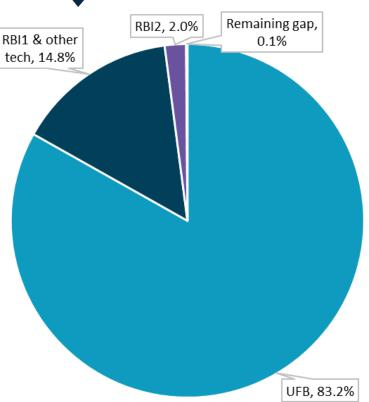
National Broadband Map: Wireless coverage



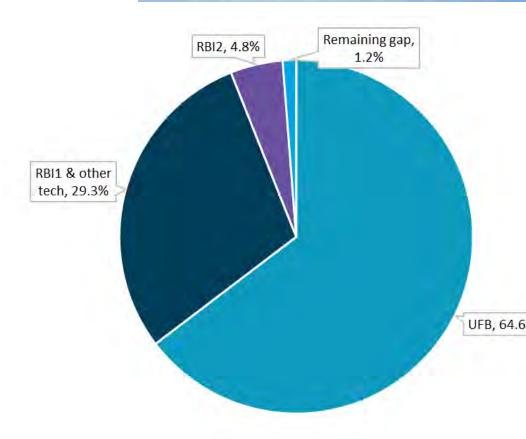


Junction Road tower now complete

NPDC



Stratford District In the heart of Taranaki



State Highway km: 30

Tourism sites: 1

Mobile towers: 6

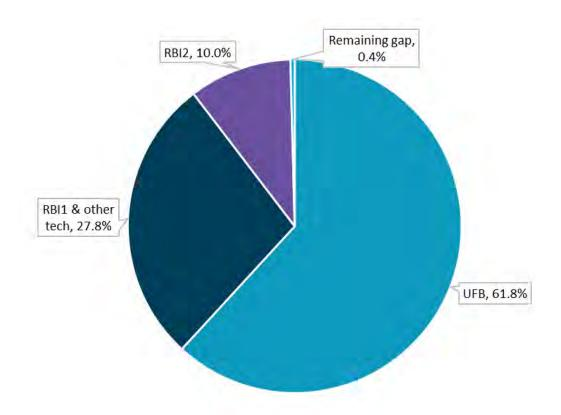
State Highway km: 48

Tourism sites: 2

Mobile towers: 5



South Taranaki Alive with Opportunity



State Highway km: 0

Tourism sites: 0

Mobile towers: 6

Questions?







RCG MOCN tower – Fisher Riley, Northland