South Taranaki District Council Ōpunake WWTP

Monitoring Programme
Annual Report
2022-2023

Technical Report 2023-65





Taranaki Regional Council Private Bag 713 Stratford

ISSN: 1178-1467 (Online)

Document: 3206328 (Word)

Document: 3211458 (Pdf)

February 2024

South Taranaki District Council Ōpunake WWTP

Monitoring Programme
Annual Report
2022-2023

Technical Report 2023-65

South Taranaki District Council Ōpunake WWTP

Monitoring Programme
Annual Report
2022-2023

Technical Report 2023-65

Taranaki Regional Council Private Bag 713 Stratford

ISSN: 1178-1467 (Online)

Document: 3206328 (Word)

Document: 3211458 (Pdf)

February 2024

Executive summary

South Taranaki District Council (STDC) operates a municipal wastewater treatment plant (WWTP) located on South Road at Ōpunake, in the Otahi and Heimama catchments. This is a three-stage treatment system comprised of a primary oxidation pond, a wetlands treatment system, and a subsurface, reticulated soakage trench system that subsequently discharges to an unnamed coastal stream between the Otahi Stream and the Heimama Stream.

This report for the period July 2022 to June 2023 describes the monitoring programme implemented by the Taranaki Regional Council (the Council) to assess STDC's environmental and consent compliance performance during the period under review. The report also details the results of the monitoring undertaken and assesses the environmental effects of STDC's activities.

During the monitoring period, STDC demonstrated a high level of environmental performance and high level of administrative performance.

STDC holds one resource consent to discharge treated wastewater, which includes a total of 10 conditions setting out the requirements that it must satisfy. It also holds one resource consent allowing the (emergency) discharge of screened wastewater from an ocean outfall in Middleton Bay, and another to occupy the coastal marine area with the outfall structure. These include a total of 11 conditions setting out requirements that STDC must satisfy.

The Council's monitoring programme for the year under review included four inspections and 57 water samples collected for physicochemical analysis (ten samples analysing the effluent quality from the system, and 47 samples monitoring water quality at nearby contact recreational beach bathing sites).

As in previous years, the monitoring indicated that the treatment system was treating the municipal wastewater to the extent that no significant effects were noted in the receiving waters of the Tasman Sea. The water quality of nearby popular beach bathing sites was generally very good.

For reference, in the 2022-2023 year, consent holders were found to achieve a high level of environmental performance and compliance for 878 (87%) of a total of 1007 consents monitored through the Taranaki tailored monitoring programmes, while for another 96 (10%) of the consents a good level of environmental performance and compliance was achieved. A further 27 (3%) of consents monitored required improvement in their performance, while the remaining one (<1%) achieved a rating of poor.

In terms of overall environmental and compliance performance by the consent holder over the last several years, this report shows that the consent holder's performance remains at a high level.

This report includes recommendations for the 2023-2024 year, including a recommendation relating to optional reviews of consents 4248-3 and 4577-4 due in June 2024.

Table of contents

					Page
1		Introducti	on		1
	1.1	Complia	ance monito	ring programme reports and the Resource Management Act 1991	1
		1.1.1	Introducti	on	1
		1.1.2	Structure	of this report	1
		1.1.3	The Resor	urce Management Act 1991 and monitoring	1
		1.1.4	Evaluation	n of environmental performance	2
	1.2	WWTP s	system		2
	1.3	Resourc	e consents		3
	1.4	Monitor	ring prograr	nme	4
		1.4.1	Introducti	on	4
		1.4.2	Programn	ne liaison and management	4
		1.4.3	Site inspe	ctions	4
		1.4.4	Water qu	ality	4
2		Results			5
	2.1	Water			5
		2.1.1	Inspection	ns	5
	2.2	Results	of effluent r	nonitoring	6
		2.2.1	Dissolved	oxygen levels	6
		2.2.2	Microflora	al component	7
		2.2.3	Wetlands	effluent monitoring	9
		2.2.4	Trench sy	stem effluent monitoring	9
	2.3	Results	of receiving	environment monitoring	9
		2.3.1	Tasman S	ea monitoring	11
		2.3.2	Bacteriolo	ogical recreation water quality monitoring	11
			2.3.2.1	MfE guidelines for contact recreation	11
			2.3.2.2	Water quality at Ōpunake Beach	11
			2.3.2.3	Water quality at Middleton Bay	13
	2.4	Incident	ts, investigat	tions, and interventions	14
3		Discussion	า		15
	3.1	Discussi	on of site p	erformance	15
	3.2	Environ	mental effec	cts of exercise of consents	16
	3.3		on of perfor		16
	3.4	Recomn	nendations	from the 2021-2022 Annual Report	18

3.5	Alterations to monitoring programmes for 2023-2024	19
3.6	Exercise of optional review of consent	19
4	Recommendations	20
Glossary of	common terms and abbreviations	21
Bibliograph	y and references	23
Appendix I	Resource consents held by South Taranaki District Council	
Appendix II	Categories used to evaluate environmental and administrative performance	
	List of tables	
Table 1	Summary of resource consents held by STDC in relation to Ōpunake WWTP	3
Table 2	Dissolved oxygen levels at the surface of the Ōpunake WWTP primary pond	7
Table 3	Chlorophyll-a levels and primary pond appearance	7
Table 4	Results of effluent analysis monitoring at each stage of the treatment plant	10
Table 5	Guideline levels for coastal contact recreation bathing sites	11
Table 6	Statistical summary of bacteriological monitoring at Ōpunake Beach	11
Table 7	Statistical summary of bacteriological monitoring at Middleton Bay	14
Table 8	Incidents, investigations, and interventions summary table	14
Table 9	Summary of performance for consent 0236-7	16
Table 10	Summary of performance for consent 4248-3	17
Table 11	Summary of performance for consent 4577-4	18
Table 12	Evaluation of environmental performance over time	18
	List of figures	
Figure 1	Schematic of Ōpunake WWTP design and layout	3
Figure 2	Ōpunake WWTP and sampling locations (sites SEA904073 and SEA904074 were not san during the year due to no access)	mpled 8
Figure 3	Location of receiving water sampling sites for Ōpunake WWTP	9
Figure 4	Enterococci results for Ōpunake Beach summer 2022-2023	12
Figure 5	Median bacteriological results at Ōpunake Beach since summer 1993-1994	12
Figure 6	Bacteriological (enterococci) results from Middleton Bay during summer 2022-2023	13
	List of photos	
Photo 1	Ōpunake WWTP wetlands	6
Photo 2	High levels in the pond and wetlands in August 2022	15

1 Introduction

1.1 Compliance monitoring programme reports and the Resource Management Act 1991

1.1.1 Introduction

This report is for the period July 2022 to June 2023 by the Council describing the monitoring programme associated with resource consents held by South Taranaki District Council (STDC). STDC operates a municipal wastewater treatment plant (WWTP) situated on South Road at Ōpunake.

This report covers the results and findings of the monitoring programme implemented by the Council in respect of the consents held by STDC that relate to the discharge of treated wastewater in the Otahi and Heimama catchments. This report is the 33rd annual report to be prepared by the Council to cover the STDC's discharge and its effects.

1.1.2 Structure of this report

Section 1 of this report is a background section. It sets out general information about:

- consent compliance monitoring under the RMA Resource Management Act 1991 (RMA) and the Council's obligations;
- the Council's approach to monitoring sites though annual programmes;
- the resource consents held by STDC in the Otahi/Heimama catchments and the Tasman Sea;
- the nature of the monitoring programme in place for the period under review; and
- a description of the activities and operations conducted at the Öpunake WWTP.

Section 2 presents the results of monitoring during the period under review, including scientific and technical data.

Section 3 discusses the results, their interpretations, and their significance for the environment.

Section 4 presents recommendations to be implemented in the 2023-2024 monitoring year.

A glossary of common abbreviations and scientific terms, and a bibliography, are presented at the end of the report.

1.1.3 The Resource Management Act 1991 and monitoring

The RMA primarily addresses environmental 'effects' which are defined as positive or adverse, temporary or permanent, past, present or future, or cumulative. Effects may arise in relation to:

- a. the neighbourhood or the wider community around an activity, and may include cultural and socialeconomic effects;
- b. physical effects on the locality, including landscape, amenity and visual effects;
- c. ecosystems, including effects on plants, animals, or habitats, whether aquatic or terrestrial;
- d. natural and physical resources having special significance (for example recreational, cultural, or aesthetic); and
- e. risks to the neighbourhood or environment.

In drafting and reviewing conditions on discharge permits, and in implementing monitoring programmes, the Council is recognising the comprehensive meaning of 'effects' in as much as is appropriate for each activity. Monitoring programmes are not only based on existing permit conditions, but also on the

2

obligations of the RMA to assess the effects of the exercise of consents. In accordance with Section 35 of the RMA, the Council undertakes compliance monitoring for consents and rules in regional plans, and maintains an overview of the performance of resource users and consent holders. Compliance monitoring, including both activity and impact monitoring, enables the Council to continually re-evaluate its approach and that of consent holders to resource management and, ultimately, through the refinement of methods and considered responsible resource utilisation, to move closer to achieving sustainable development of the region's resources.

1.1.4 Evaluation of environmental performance

Besides discussing the various details of the performance and extent of compliance by the consent holders, this report also assigns a rating as to each Company's environmental and administrative performance during the period under review. The rating categories are high, good, improvement required and poor for both environmental and administrative performance. The interpretations for these ratings are found in Appendix II.

For reference, in the 2022-2023 year, consent holders were found to achieve a high level of environmental performance and compliance for 878 (87%) of a total of 1007 consents monitored through the Taranaki tailored monitoring programmes, while for another 96 (10%) of the consents a good level of environmental performance and compliance was achieved. A further 27 (3%) of consents monitored required improvement in their performance, while the remaining one (<1%) achieved a rating of poor. ¹

1.2 WWTP system

The Ōpunake WWTP services approximately 1360 people with around 765 sewer connections. The WWTP comprises two distinct components. The first is the interception of the town sewage by diverting the terminal sewer into a pumping station. This pumping station is located on Hector Place, adjacent to the terminal sewer leading to the outfall and diverts the sewage to a land-based treatment system located on a headland bounded by State Highway 45 and the Heimama and Otahi Streams. Installation of storage at the pump station has been provided in the event of power outages, faults or breakdowns in the pumping system.

The second component is a land-based treatment system (Figure 1) and is comprised of an initial 1.25 hectare primary oxidation pond. Provision for aeration of this pond was made, but has not been required to date. After treatment in this pond the effluent passes through a series of two combined secondary oxidation pond/wetland systems (Photo 1). Final disposal of the effluent is via a series of soakage trenches, which are backfilled with gravel and permit effluent flow along the trenches and through the side walls into a silty sand layer. This series of trenches has been designed to allow regular intervals between the use of individual trenches. The trenches are located a minimum of 30 metres from the coastal cliff face. The end of the trenches are connected by a common pipe that then discharges any wastewater that has not soaked into the ground to an unnamed stream, via an overland rock filter along the stream bank. The land-based treatment system was constructed during the 1993-1994 period and has been operational during subsequent monitoring years. This system operates under consent 4248-2, which was renewed in November 2019.

¹ The Council has used these compliance grading criteria for more than 19 years. They align closely with the 4 compliance grades in the MfE Best Practice Guidelines for Compliance, Monitoring and Enforcement, 2018

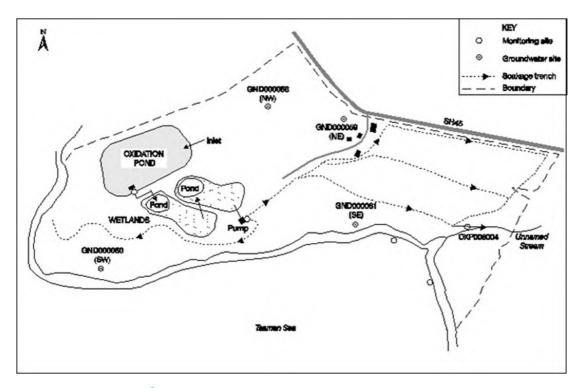


Figure 1 Schematic of Ōpunake WWTP design and layout

The site is currently leased for sheep farming in the sewage treatment area and two other areas of land in the treatment plant have been leased out for grazing of cattle (STDC, 2015).

In association with this land based sewage treatment scheme, a consent (coastal permit) was granted to allow for the use of the ocean outfall when storm and groundwater inflows exceed the capacity of the pump station. This allowed for the emergency discharge of untreated wastewater via the ocean outfall. This consent expired at the end of the period under review and will not be renewed, instead STDC will focus on preventing inflow and infiltration in the area in order to prevent exceedance of pump capacity.

1.3 Resource consents

STDC holds three resource consents the details of which are summarised in the table below. Summaries of the conditions attached to each permit are set out in Section 3 of this report.

A summary of the various consent types issued by the Council is included in Appendix I, as are copies of all permits held by the STDC during the period under review.

Table 1 Summary of resource consents held by STDC in relation to Ōpunake WWTP

Consent number	Purpose	Granted	Review	Expires				
	Water discharge permits							
0236-7	To discharge screened wastewater from the Ōpunake treatment plant through an outfall to the Tasman Sea on occasions when the capacity of the pump station and storage is exceeded	November 2019	-	June 2023				
4248-3	To discharge treated municipal wastewater from the Ōpunake municipal oxidation pond and wetlands treatment system onto and into land and into Unnamed Stream 34	November 2019	June 2024	June 2036				
	Coastal permits							

Consent number	Purpose	Granted	Review	Expires
4577-4	To occupy the coastal marine area with the Ōpunake marine outfall structure	November 2019	June 2024	June 2036

1.4 Monitoring programme

1.4.1 Introduction

Section 35 of the RMA sets obligations upon the Council to gather information, monitor and conduct research on the exercise of resource consents within the Taranaki region. The Council is also required to assess the effects arising from the exercising of these consents and report upon them.

The Council may therefore make and record measurements of physical and chemical parameters, take samples for analysis, carry out surveys and inspections, conduct investigations and seek information from consent holders.

The monitoring programme for the Ōpunake WWTP consisted of three primary components.

1.4.2 Programme liaison and management

There is generally a significant investment of time and resources by the Council in:

- ongoing liaison with resource consent holders over consent conditions and their interpretation and application;
- discussion over monitoring requirements;
- preparation for any consent reviews, renewals or new consent applications;
- advice on the Council's environmental management strategies and content of regional plans; and
- · consultation on associated matters.

1.4.3 Site inspections

The Ōpunake WWTP was visited four times during the monitoring period. With regard to consents for the discharge to water, the main points of interest were plant processes with potential or actual discharges to receiving watercourses. Air inspections focused on plant processes with associated actual and potential emission sources and characteristics, including potential odour, dust, noxious or offensive emissions. Sources of data being collected by STDC were identified and accessed, so that performance in respect of operation, internal monitoring, and supervision could be reviewed by the Council. The neighbourhood was surveyed for environmental effects.

1.4.4 Water quality

The Council undertook sampling of the discharges from the site, the water quality either side of the discharge point and mixing zone, and the summer water quality at nearby recreational bathing sites.

The Ōpunake WWTP primary pond effluent was analysed for dissolved oxygen and microfloral component on four occasions. The primary pond and wetland effluents were analysed for pH, conductivity, BOD, suspended solids, and bacterial components (*E.coli*) on three occasions.

Sampling of the soakage trench treated effluent was carried out on three occasions, and the samples analysed for conductivity and *E.coli* bacteria.

Contact recreational bacteriological water quality at Ōpunake Beach and at Middleton Bay was monitored by the Council on 24 and 23 occasions, respectively, between 1 November 2022 and 31 March 2023.

2 Results

2.1 Water

2.1.1 Inspections

19 July 2022

A winter Inspection was carried out during wet weather following a period of rain throughout the catchment. The influent screen was operating and wastes were fully contained. The main pond was dark green/brown with a turbid appearance. A mild odour was noted downwind. Wildlife was numerous, with over 450 mallard, paradise and teal ducks, Canadian geese and black swans.

Both wetland pond levels were normal. These were dark green/brown in colour and slightly turbid. No ponding was noted in the vicinity of the overland soakage trench system. Surface water (following the heavy rain) was flowing via the open trenches towards the coast. A colony of pied stilts were feeding in the shallow water around the wetland edge.

The Hector Place pumping station and the emergency overflow were also inspected and found to be satisfactory.

31 October 2022

The step screen was operating and wastes were fully contained. The main pond was brown and turbid. Wildlife was estimated at around 100 birds, consisting of Canadian Geese, mallard, teal and paradise ducks, and several black swans.

Both wetland ponds were green/brown and turbid. The wetland sump was operating at the time of the inspection. The overland soakage trench system was inspected with no issues noted. Surface water was not observed in the open trenches.

The Hector Place pumping station and the emergency overflow were also inspected and found to be satisfactory.

30 January 2023

The step screen was operating and wastes were fully contained. The main pond had a turbid lime green appearance. There was a slightly noticeable odour. Wildlife was abundant, in excess of 1,000 birds, the majority of which were paradise ducks.

The wetland ponds were also a lime green colour. The effluent discharge sump pump was running. No boggy areas were showing on the overland trench system, with all trenches dry. The treated wastewater discharge flow rate was estimated at 8 L/s.

The Hector Place pump station and the emergency outfall were also inspected and found to be satisfactory.

8 May 2023

The step screen was operating and wastes were fully contained. The main pond was turbid and green. There was a slightly noticeable odour around the outlet area. Approximately 200 Canadian geese, mallard ducks and black swans were observed.

The wetland ponds were pale green. The effluent discharge sump pump was running. No wildlife was observed. No boggy areas were observed and all trenches were discharging towards the coast. The treated wastewater discharge flow rate was estimated at 8 L/s.

The Hector Place pump station and the emergency outfall were satisfactory.



2.2 Results of effluent monitoring

Effluent analyses were carried out at three locations throughout the treatment system, for the purpose of monitoring the effectiveness of each stage of treatment. These locations were the primary pond effluent (OXP001002), the partially treated wetlands effluent (OXP006001), and the fully treated final discharge from the subsurface trench system (OXP006004). The results of effluent monitoring at all three sites are displayed in Table 4 and discussed in section 2.2.4.

Along with a visual survey of each component of the system, dissolved oxygen levels (DO) and the microfloral component of the pond were measured during routine monitoring inspections. These are discussed in Sections 2.2.1 and 2.2.2 respectively.

All sampling sites are displayed below in Figure 2.

2.2.1 Dissolved oxygen levels

The dissolved oxygen concentration in WWTPs varies both seasonally and during the day as a result of a combination of factors. The photosynthetic activity of the pond's microflora together with fluctuations in influent waste loadings on the system are major influencing factors. Minimum dissolved oxygen concentrations are generally recorded in the early hours of daylight, and therefore pond performance has been evaluated by standardising sampling times toward mid-morning for all regular inspection visits during the monitoring period.

The results of dissolved oxygen monitoring in the primary pond recorded adjacent to outlet are included in Table 2.

Table 2 Dissolved oxygen levels at the surface of the Ōpunake WWTP primary pond

Data	T: (NIZCT)	Temperature	Dissolved Oxygen		
Date	Time (NZST)	(°C)	Concentration (g/m³)	Saturation (%)	
19 July 2022	11:05	12.2	10.2	95	
31 October 2022	31 October 2022 10:10		4.39	54	
30 January 2023	10:10	20.9	3.94	44	
8 May 2023	11:50	17.6	6.74	70	

The results in Table 2 show a wide range of dissolved oxygen concentrations (between 44 to 95% saturation) in the surface layer of the primary pond near the outlet. These were typical of the levels generally recorded in this oxidation pond (the median of the 113 samples collected since 1994 is 41%), and reflect seasonal influences. No mechanical aeration of the pond occurs and super-saturation is uncommon.

STDC monitor the pond continuously via an inline DO meter, this showed that dissolved oxygen levels were compliant during the 2022-2023 year.

2.2.2 Microfloral component

Pond microflora are very important for the stability of the symbiotic relation between aerobic bacteria in the primary pond. These phytoplankton may be used as a bio-indicator of pond conditions, for example cyanobacteria are often present in under-loaded conditions and chlorophyceae are present in overloaded conditions. To maintain facultative conditions in a pond system there must be an algal community present in the surface layer.

The principal function of algae is the production of oxygen which maintains aerobic conditions while the main nutrients are reduced by biomass consumption. Elevated pH (due to algal photosynthetic activity) and solar radiation combine to reduce faecal bacteria numbers significantly.

Samples of the primary pond effluent were collected during the four routine monitoring inspections for chlorophyll-a analyses. Chlorophyll-a concentration can be a useful indicator of the algal population present in the system. Pearson (1996) suggested that a minimum in-pond chlorophyll-a concentration of 300 mg/m³ was necessary to maintain stable facultative conditions. However, seasonal change in algal populations and also dilution by stormwater infiltration might be expected to occur in any WWTP which, together with fluctuations in waste loadings, would result in chlorophyll-a variability.

The results of primary pond chlorophyll-a analyses are provided in Table 3 together with field observations of pond appearance. Chlorophyll-a levels were moderate to high during the monitoring period. Historically relatively high concentrations of chlorophyll-a are found in the pond, indicative of a significant phytoplankton component.

Table 3 Chlorophyll-a levels and primary pond appearance

Date	Time Appearance		Chlorophyll-a		lorophyll-a (m m July 2013 to	= -
	(mg	(mg/m³)	N	Range	Median	
19 July 2022	11:05	Turbid, dark green/brown	230		<2-1,400	
31 October 2022	10:10	Turbid, brown	250	36		220
30 January 2023	10:10	Turbid, lime green	610	36		339
8 May 2023	11:50	Turbid, green	450			

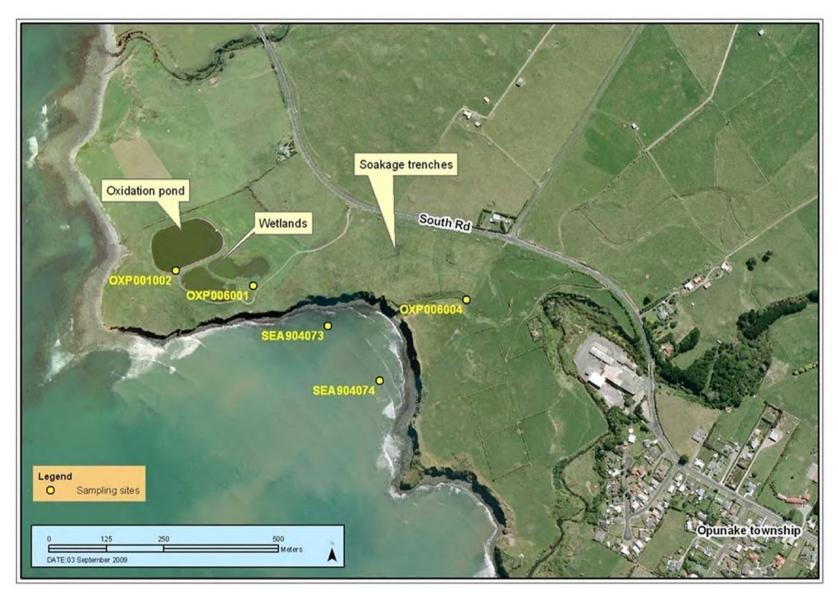


Figure 2 Ōpunake WWTP and sampling locations (sites SEA904073 and SEA904074 were not sampled during the year due to no access)

2.2.3 Wetlands effluent monitoring

No odours were associated with the system at the time of any inspection visit. Effluent levels in the wetlands are controlled by the wetland discharge pump. Minor bird numbers were observed on this section of the treatment plant, which has implications for the level of bacteria in the wetland effluent. Results of the wetlands effluent sampling are presented in Table 4.

2.2.4 Trench system effluent monitoring

When discharging, flow rates from the trench system, estimated at the outfall of the final trench, were around 8 L/s, prior to the rock rip-rap outfall through which the final effluent discharged into the stream.

Three samples of the trench system treated effluent were collected from the discharge point (OXP006004); the results are presented in Table 4.

2.3 Results of receiving environment monitoring

Previously monitoring of the impacts of the Ōpunake WWTP on receiving waters has been measured using both water quality surveys of the receiving waters of the Tasman Sea beyond the boundary of the mixing zone with the unnamed coastal stream; and contact recreational bacteriological quality surveys of the Tasman Sea at Middleton Bay and Ōpunake Beach (Figure 3).



Figure 3 Location of receiving water sampling sites for Ōpunake WWTP

=

Table 4 Results of effluent analysis monitoring at each stage of the treatment plant

Site	Site		Primary pond effluent			Wetlands polished effluent			Final treated	discharge	from soal	age trenches	
Date	e	31 Oct 2022	30 Jan 2023	8 May 2023	2004-2022	31 Oct 2022	30 Jan 2023	8 May 2023	2004-2022	31 Oct 2022	30 Jan 2023	8 May 2023	2004-2022
Tim	e	1010	1010	1150	Range	1035	1025	1200	Range	1100	1050	1220	Range
Parameter	Unit												
Temp	°C	19.4	20.9	17.6	7.7 – 23.6	23.2	22.1	18.6	4.9 – 23.6	22.8	22.0	18.2	7.9 – 23.4
рН	рН	7.3	7.5	7.3	6.8 – 9.3	7.3	8.8	8.6	7.1 – 9.8	-	-	-	-
BOD₅	g/m³	11.0	3	28	3.2 - 140	5.6	6	28	1.2 - 92	-	-	-	-
Conductivity @25°C	mS/m	44.8	46.6	31.2	34.4-82.1	37.2	42.9	30.4	33.1-55.0	37.1	44.3	31.2	33.2 – 57.0
Enterococci	/100ml	5,000	26,000	16,000	155 – 68,000	140	2,500	320	10 – 20,000	-	-	-	-
E.coli*	/100ml	37,000	350,000	63,000	2,100 – 160,000	1,200	16,000	1,200	7 – 17,330	3,000	3,300	580	10 – 7,750
SS	g/m³	28	113	51	4 - 195	43	105	47	5 -111	-	-	-	-

^{*} *E.coli* replaces FC as a bacterial indicator following 2017 TRC protocol

2.3.1 Tasman Sea monitoring

A storm in April 2022 destroyed the track that provided access to the coast below to sample the receiving waters of the Tasman Sea either side of the discharge. The track is irreparable and investigation found no other suitable safe alternative so this monitoring has been discontinued.

2.3.2 Bacteriological recreation water quality monitoring

Contact recreational bacteriological water quality at Ōpunake Beach and at Middleton Bay was monitored by the Council on 24 and 23 occasions, respectively, between 1 November 2022 and 31 March 2023. Samples are collected as part of the regional 'Can I swim here?' (CISH) monitoring programme, these are collected once per week on the same day, regardless of weather or tide.

2.3.2.1 MfE guidelines for contact recreation

Guidelines for microbiological water quality of marine recreational areas have been prepared by the Ministry for the Environment in conjunction with the Ministry of Health (MfE, 2003). The guidelines use a combination of a qualitative risk grading of the catchment, together with direct measurements of appropriate faecal indicators to assess the suitability of a site for recreation.

Table 5 Guideline levels for coastal contact recreation bathing sites

	Enterococci (nos/100 ml)					
Mode	'Acceptable' (green)	'Alert' (amber)	'Action' (red)			
Marine	<u><</u> 140	141-280	>280 (2 consecutive samples)			

In addition, 'Alert' and 'Action' guideline levels are used for surveillance throughout the bathing season. These guideline levels are summarized in Table 5 and are based on keeping illness risk associated with recreational water use to less than approximately 2%. Levels are based on enterococci counts as these bacteria are the preferred indicators for marine waters. Research has shown that enterococci are the indicator most closely correlated with health effects in New Zealand marine waters, in common with general findings overseas. 'Alert' and 'Action' guideline levels are used for surveillance throughout the bathing season.

2.3.2.2 Water quality at Opunake Beach

Contact recreational bacteriological water quality at Ōpunake Beach was monitored by the Council on 24 occasions between early November 2022 and late March 2023. Two of the samples were collected as follow-up as a result of the previous sample exceeding guideline levels.

The results of this sampling are summarised in Table 6 and illustrated in Figure 4.

Table 6 Statistical summary of bacteriological monitoring at Ōpunake Beach

Parameter	Units	Number of samples	Minimum	Maximum	Median
Conductivity	μS/cm@25°C	24	50,400	53,800	51,700
Enterococci	MPN/100 ml	24	<10	6,870	<10
Temperature	°C	24	16.2	22.1	18.9

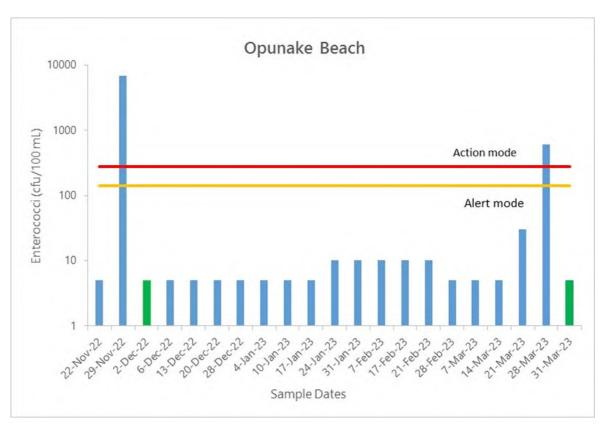


Figure 4 Enterococci results for Ōpunake Beach summer 2022-2023

Blue = routine weekly sample, green = follow up sample, Results of <10 are displayed on the graph as 5

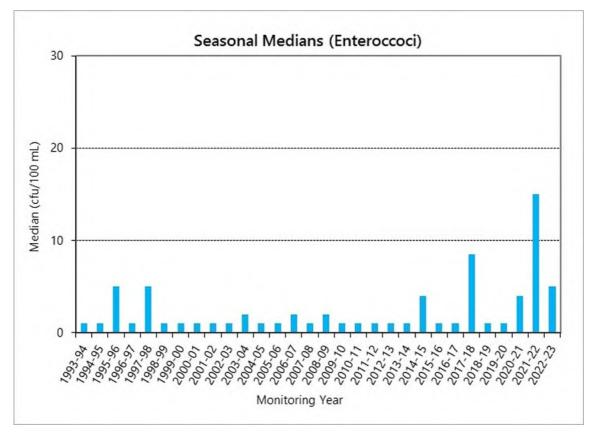


Figure 5 Median bacteriological results at Ōpunake Beach since summer 1993-1994

The coastal bacteriological water quality at Ōpunake Beach was generally very good throughout the monitoring period, with a median enterococci of <10 cfu/100 ml. Samples collected on 29 November 2022 and 28 March 2023 exceeded the 'Action mode' guideline and follow-up samples were collected as a result. Both follow-up samples contained low numbers of enterococci.

Figure 5 shows that, in terms of median numbers of enterococci, the contact recreational water quality at this site is generally very good. It is noted that the protocol for sampling has changed in the last couple of years so that samples are collected irrespective of weather or tide, unlike previously where samples were collected around high tide in fine weather only. Prolonged and/or heavy rainfall will often result in high levels of enterococci in the samples as these are washed down flooded streams and rivers from farmland. This can be exacerbated by a low tide where a sea sample collected from a site near a stream mouth may contain a high proportion of freshwater.

2.3.2.3 Water quality at Middleton Bay

Contact recreational bacteriological water quality at Middleton Bay was monitored by the Council on 23 separate occasions between 1 November 2022 and 31 March 2023. One additional sample was collected following the exceedance of guideline levels. The results of this sampling are summarised in Table 7 and illustrated in Figure 6.



Figure 6 Bacteriological (enterococci) results from Middleton Bay during summer 2022-2023

Blue = routine weekly sample, green = follow up sample, Results of <10 are displayed on the graph as 5

Although not an intensively used contact recreational area, this site is monitored due to the potential for occasional discharges of untreated domestic sewage (generally following high stormwater infiltration conditions) into the coastal waters from the nearby ocean outfall.

Table 7 Statistical summary of bacteriological monitoring at Middleton Bay

Parameter	Units	Number of samples	Minimum	Maximum	Median
Specific conductivity	μS/cm@25°C	23	48,800	54,200	51,300
Enterococci	MPN/100 ml	23	<10	>24,200	10
Temperature	°C	23	16.5	21.5	18.6

The generally high water quality was emphasised by the seasonal median count of 10 enterococci (cfu/100 ml) for the 23 samples collected during the survey period. The numbers of enterococci were extremely high on one occasion (>24,200 cfu/110 ml), however a follow-up sample found numbers had reduced.

2.4 Incidents, investigations, and interventions

The monitoring programme for the year was based on what was considered to be an appropriate level of monitoring, review of data, and liaison with STDC. During the year matters may arise which require additional activity by the Council, for example provision of advice and information, or investigation of potential or actual causes of non-compliance or failure to maintain good practices. A pro-active approach, that in the first instance avoids issues occurring, is favoured.

For all significant compliance issues, as well as complaints from the public, the Council maintains a database record. The record includes events where the individual/organisation concerned has itself notified the Council. Details of any investigation and corrective action taken are recorded for non-compliant events.

Complaints may be alleged to be associated with a particular site. If there is potentially an issue of legal liability, the Council must be able to prove by investigation that the identified individual/organisation is indeed the source of the incident (or that the allegation cannot be proven).

Table 8 below sets out details of any incidents recorded, additional investigations, or interventions required by the Council in relation to STDC's activities during the 2022-2023 period. This table presents details of all events that required further investigation or intervention regardless of whether these were found to be compliant or not.

Table 8 Incidents, investigations, and interventions summary table

Date	Details	Compliant (Y/N)	Enforcement Action Taken?	Outcome
20 Feb 2023	A compliant was received from a member of the public regarding a sewage overflow	Y	No	The 'sewage overflow' was confirmed to be the coastal discharge of the treated effluent. An inspection was undertaken by Council staff which found no visual effects beyond the mixing zone stipulated by the consent. STDC have installed a UV filter which should remove the algae (green colour) in the discharge.
12 April 2023	A complaint was received from a resident concerning unusually strong odour from the WWTP	Υ	No	An inspection of the area in the vicinity of the WWTP did not find any odour. The wind was blowing offshore at the time. The complainant was advised to call the Council every time he noticed an offensive odour so that a record could be established.

3 Discussion

3.1 Discussion of site performance

The STDC Ōpunake WWTP was found to be generally well managed during the 2022-2023 year. Good liaison was maintained between STDC and the Council.

An inflow and infiltration program is in place to reduce the amount of storm water entering the system. During the 2022-2023 year this consisted of 669 m of pipe relining, 18 manhole inspections, seven manhole repairs, and patch repairs on the Tasman Street sewer. A new generator was installed at the Hector Place pump station.

Consent 0236-7, to discharge screened wastewater from the Ōpunake treatment plant through an outfall to the Tasman Sea on occasions when the capacity of the pump station and storage is exceeded, expired in June 2023 and will not be replaced. Instead STDC will be putting an emphasis on inflow and infiltration in the area to ensure that capacity is not exceeded. This consent was exercised once during the monitoring period when the Hector Place pump station overflowed on 26 August 2022 for three and a half hours after sustained heavy rainfall and flooding at the Ōpunake campground (which resulted in stormwater entering the sewer).

Heavy rainfall between 1 and 12 of August 2022 resulted in high levels in the pond and wetlands (Photo 2) and the overflow pipelines from the wetlands were opened, these pipelines divert some flow to go over the cliff, and not to the normal disposal fields/creek discharge point.



Photo 2 High levels in the pond and wetlands in August 2022

A project has been initiated with a strategy being developed to determine the appropriate technical solution to resolve the issue of poor soakage soil infiltration of wastewater into the wetland and adjacent soakage trenches during winter months. The land becomes saturated due to high rainfall and inflow and infiltration load. The project will investigate minor improvements to the current soakage trenches and produce a

concept study for future upgrade options. A review of the project design inputs is required to establish the details of the required upgrades as a result of the Ōpunake residential developments and estimated population increases as this will place additional strain and demand on the wastewater system which is already showing signs of being at capacity.

Metaled track access was installed to the pond inlet for vacuum tankers should they be needed during heavy rain to relieve pressure on any overloaded reticulation systems.

In February 2023 a complaint was received about green slime on the coast. None was found when inspected by STDC staff. Photos of the area are now being taken during the weekly inspections and stored in WaterOutlook.

In March 2023 the dissolved oxygen probe was temporarily out of action after being struck by lightning. A new meter was installed.

3.2 Environmental effects of exercise of consents

Monitoring of system performance indicated that a high standard of effluent quality was produced by the oxidation pond and series of two wetlands. Wastewater quality from the wetlands was very good, reflecting the consistently high performance of the WWTP system, with significant reductions in bacterial loadings. Visual effects (discolouration due to algae) were noted in the stream, although this did not extend past the mixing zone in the receiving waters.

Bacteriological contact recreational water quality surveyed throughout the summer period at the principal coastal recreational area on Ōpunake Beach and at the nearby Middleton Bay was generally very good.

3.3 Evaluation of performance

A tabular summary of the consent holder's compliance record for the year under review is set out in Tables 9-11.

Table 9 Summary of performance for consent 0236-7

	Purpose: To discharge screened wastewater from the Ōpunake treatment plant through an outfall to the Tasman Sea on occasions when the capacity of the pump station and storage is exceeded				
	Condition requirement	Means of monitoring during period under review	Compliance achieved?		
1.	Adopt best practicable option	Inspection	Yes		
2.	Report by 1 September each year re inflow and infiltration	Consent holder reporting	Yes		
3.	No discharge of unscreened solids through outfall	Inspections	Yes		
4.	Notification following any discharge	Notification received	Yes		
5.	Details of any discharge to be provided	Liaison with consent holder	Yes		
6.	Consent holder to place signage to advise of any discharges	Inspection and liaison with consent holder	Yes		
7.	Consent holder to prepare and maintain contingency plan	Updated plan received July 2023	Yes		
8.	Optional review of consent	Consent expired June 2023	N/A		

Purpose: To discharge screened wastewater from the Ōpunake treatment plant through an outfall to the Tasman Sea on occasions when the capacity of the pump station and storage is exceeded Condition requirement Means of monitoring during period under review Compliance achieved? Overall assessment of consent compliance and environmental performance in respect of this consent Overall assessment of administrative performance in respect of this consent High

N/A = not applicable

Table 10 Summary of performance for consent 4248-3

Purpose: To discharge up to 2,074 cubic metres per day of treated municipal wastewater from the Ōpunake municipal oxidation pond and wetlands treatment system onto and into land and into an unnamed stream between the Otahi Stream and the Heimama Stream

	Condition requirement	Means of monitoring during period under review	Compliance achieved?
1.	Effluent to be treated via oxidation ponds, wetlands and other facilities as described in application	Inspections	Yes
2.	Adopt best practicable option	Inspections, liaison with consent holder	Yes
3.	DO to exceed 0 g/m³ for at least 3 out of 24 hours per day	Consent holder reporting	Yes
4.	Consent holder to measure DO continuously and make results available to TRC	Information available on WaterOutllook	Yes
5.	Discharge not to give rise to effects beyond mixing zone	Inspections, sampling	Yes
6.	Discharge not to result in ponding on the land surface	Inspections	Yes
7.	Discharge not to result in the overland flow of wastewater	Inspections	Yes
8.	Requirements for waste transported by tanker	Liaison with consent holder	Yes
9.	Consent holder to prepare and maintain contingency plan for the site	Updated contingency plan received July 2023	Yes
10.	Review of consent	Option to review consent in June 2024, recommendation attached in section 3.6	N/A
Overall assessment of consent compliance and environmental performance in respect of this consent			High
Ove	erall assessment of administrative	High	

N/A = not applicable

Table 11 Summary of performance for consent 4577-4

Purpose: To occupy the coastal marine area with the Ōpunake marine outfall structure			
Condition requirement Means of monitoring during period und review		Compliance achieved?	
Authorises occupation by current outlet structure		N/A	
Consent holder to maintain structure in safe, sound and functional condition	Inspections	Yes	
3. Optional review of consent	N/A		
Overall assessment of consent comp this consent	High		
Overall assessment of administrative	High		

Table 12 Evaluation of environmental performance over time

Year	High	Good	Improvement req	Poor
2010-11	1	-	-	-
2011-12	1	-	-	-
2012-13	1	-	-	-
2013-14	1	-	-	-
2014-15	1	-	-	-
2015-16	1	-	-	-
2016-17	-	1	-	-
2017-18	-	1	-	-
2018-19	1	-	-	-
2019-20	1	-	-	-
2020-21	1	-	-	-
2021-22	1			
Totals	9	2	0	0

During the year, STDC demonstrated an overall high level of environmental and administrative performance with the resource consents as defined in Appendix II

3.4 Recommendations from the 2021-2022 Annual Report

In the 2021-2022 Annual Report, it was recommended:

1. THAT in the first instance, monitoring of consented activities at Ōpunake WWTP in the 2022-2023 year continue at the same level as in 2021-2022.

2. THAT should there be issues with environmental or administrative performance in 2022-2023, monitoring may be adjusted to reflect any additional investigation or intervention as found necessary.

Recommendation one was implemented, while it was not considered necessary to implement recommendation two.

3.5 Alterations to monitoring programmes for 2023-2024

In designing and implementing the monitoring programmes for air/water discharges in the region, the Council has taken into account:

- the extent of information already made available through monitoring or other means to date;
- its relevance under the RMA;
- the Council's obligations to monitor consented activities and their effects under the RMA;
- the record of administrative and environmental performances of the consent holder; and
- · reporting to the regional community.

The Council also takes into account the scope of assessments required at the time of renewal of permits, and the need to maintain a sound understanding of industrial processes within Taranaki exercising resource consents.

No planned changes have been made to the 2023-2024 monitoring programme.

It should be noted that the proposed programme represents a reasonable and risk-based level of monitoring for the site in question. The Council reserves the right to subsequently adjust the programme from that initially prepared, should the need arise if potential or actual non-compliance is determined at any time during 2023-2024.

3.6 Exercise of optional review of consent

Resource consents 4248-3 and 4577-4 provide for an optional review of the consent in June 2024. Conditions 10 and 3, respectively, allow the Council to review the consent, for the purpose of ensuring that the conditions are adequate to deal with any adverse effects on the environment.

Based on the results of monitoring in the year under review, and in previous years as set out in earlier annual compliance monitoring reports, it is considered that there are no grounds that require a review to be pursued.

4 Recommendations

- 1. THAT in the first instance, monitoring of consented activities at Ōpunake WWTP in the 2023-2024 year continue at the same level as in 2022-2023.
- 2. THAT should there be issues with environmental or administrative performance in 2023-2024, monitoring may be adjusted to reflect any additional investigation or intervention as found necessary.
- 3. THAT the option for a review of resource consents 4248-3 and 4577-4 in June 2024, as set out in conditions of the consents, not be exercised, on the grounds that the current conditions are adequate.

Glossary of common terms and abbreviations

The following abbreviations and terms may be used within this report:

Biomonitoring Assessing the health of the environment using aquatic organisms.

BOD Biochemical oxygen demand. A measure of the presence of degradable organic

matter, taking into account the biological conversion of ammonia to nitrate.

BODF Biochemical oxygen demand of a filtered sample.

cfu Colony forming units. A measure of the concentration of bacteria usually expressed

as per 100 millilitre sample.

Conductivity Conductivity, an indication of the level of dissolved salts in a sample, usually

measured at 25°C and expressed in mS/m.

DO Dissolved oxygen.

DRP Dissolved reactive phosphorus.

E.coli Escherichia coli, an indicator of the possible presence of faecal material and

pathological micro-organisms. Usually expressed as colony forming units per 100

millilitre sample.

Ent Enterococci, an indicator of the possible presence of faecal material and

pathological micro-organisms. Usually expressed as colony forming units per 100

millilitre of sample.

Fresh Elevated flow in a stream, such as after heavy rainfall.

g/m³ Grams per cubic metre, and equivalent to milligrams per litre (mg/L). In water, this is

also equivalent to parts per million (ppm), but the same does not apply to gaseous

mixtures.

Incident An event that is alleged or is found to have occurred that may have actual or

potential environmental consequences or may involve non-compliance with a consent or rule in a regional plan. Registration of an incident by the Council does

not automatically mean such an outcome had actually occurred.

Intervention Action/s taken by Council to instruct or direct actions be taken to avoid or reduce

the likelihood of an incident occurring.

Investigation Action taken by Council to establish what were the circumstances/events

surrounding an incident including any allegations of an incident.

Incident Register The Incident Register contains a list of events recorded by the Council on the basis

that they may have the potential or actual environmental consequences that may

represent a breach of a consent or provision in a Regional Plan.

L/s Litres per second. m² Square metres.

MfE Ministry for the Environment

mS/m Millisiemens per metre.

NH₄⁺ Ammonium, normally expressed in terms of the mass of nitrogen (N).

NH₃ Unionised ammonia, normally expressed in terms of the mass of nitrogen (N).

 NO_3^- Nitrate, normally expressed in terms of the mass of nitrogen (N). NO_2^- Nitrite, normally expressed in terms of the mass of nitrogen (N). NTU Nephelometric Turbidity Unit, a measure of the turbidity of water. pH A numerical system for measuring acidity in solutions, with 7 as neutral. Numbers

lower than 7 are increasingly acidic and higher than 7 are increasingly alkaline. The scale is logarithmic i.e. a change of 1 represents a ten-fold change in strength. For

example, a pH of 4 is ten times more acidic than a pH of 5.

Physicochemical Measurement of both physical properties (e.g. temperature, clarity, density) and

chemical determinants (e.g. metals and nutrients) to characterise the state of an

environment.

Resource consent Refer Section 87 of the RMA. Resource consents include land use consents (refer

Sections 9 and 13 of the RMA), coastal permits (Sections 12, 14 and 15), water

permits (Section 14) and discharge permits (Section 15).

RMA Resource Management Act 1991 and including all subsequent amendments.

SFRG Suitability for Recreational Grading. Describes the general condition of a site based

on risk as well as indicator bacteria water quality.

SS Suspended solids.
SEM State of Environment

Temp Temperature, measured in °C (degrees Celsius).

TKN Total Kjeldahl nitrogen. Combination of organic nitrogen, NH₃, and NH₄⁺.

Turb Turbidity, expressed in NTU.

WWTP Wastewater treatment plant.

For further information on analytical methods, contact an Environment Quality Manager.

Bibliography and references

- Department of Health, 1992: 'Provisional microbiological water quality guidelines for recreational and shellfish gathering waters in New Zealand'. Public Health Services, Department of Health, Wellington.
- MfE, 1998: Bacteriological water quality guidelines for marine and fresh water: Guidelines for the management of recreational and marine shellfish-gathering waters. Ministry for the Environment publication.
- MfE, 2003: *Microbiological water quality guidelines for marine and freshwater recreational areas.* Ministry for the Environment publication.
- Ministry for the Environment. 2018. Best Practice Guidelines for Compliance, Monitoring and Enforcement under the Resource Management Act 1991. Wellington: Ministry for the Environment.
- Resource and Environment, 2000: Assessment of environmental effects for the renewal of coastal permit TRK970236, the occasional discharge of wastewater to Middleton Bay. Report to South Taranaki District Council
- Taranaki Regional Council 2023: *South Taranaki District Council Ōpunake WWTP Monitoring Programme Annual Report 2021-2022.* TRC Technical Report 2022-10.
- Taranaki Regional Council 2022: South Taranaki District Council Ōpunake WWTP Monitoring Programme Annual Report 2020-2021. TRC Technical Report 2021-05.
- Taranaki Regional Council 2021: *South Taranaki District Council Ōpunake WWTP Monitoring Programme Annual Report 2019-2020.* TRC Technical Report 2020-25.
- Taranaki Regional Council 2020: South Taranaki District Council Ōpunake WWTP Monitoring Programme Annual Report 2018-2019. TRC Technical Report 2019-14.
- Taranaki Regional Council 2018: *South Taranaki District Council Ōpunake WWTP Monitoring Programme Annual Report 2017-2018.* TRC Technical Report 2018-36.
- Taranaki Regional Council 2017: South Taranaki District Council Ōpunake WWTP Monitoring Programme Annual Report 2016-2017. TRC Technical Report 2017-40.
- Taranaki Regional Council 2017a: State of the Environment Monitoring Report. Bathing Beach Water Quality 2016-2017. TRC Technical Report 2017-01.
- Taranaki Regional Council 2016: South Taranaki District Council Ōpunake WWTP Monitoring Programme Annual Report 2015-2016. TRC Technical Report 2016-31.
- Taranaki Regional Council 2016: *State of the Environment Monitoring Report. Bathing Beach Water Quality 2015-2016.* TRC Technical Report 2016-02.
- Taranaki Regional Council 2015: South Taranaki District Council Ōpunake Wastewater Treatment System Monitoring Programme Annual Report 2014-2015. TRC Technical Report 2015-10.
- Taranaki Regional Council 2015: *State of the Environment Monitoring Report. Bathing Beach Water Quality 2014-2015.* TRC Technical Report 2015-01.
- Taranaki Regional Council 2014: South Taranaki District Council Ōpunake Wastewater Treatment System Monitoring Programme Annual Report 2013-2014. TRC Technical Report 2014-17.
- Taranaki Regional Council 2013: South Taranaki District Council Ōpunake Wastewater Treatment System Monitoring Programme Annual Report 2012-2013. TRC Technical Report 2013-18.
- Taranaki Regional Council 2012: South Taranaki District Council Ōpunake Wastewater Treatment System Monitoring Programme Annual Report 2011-2012. TRC Technical Report 2012-17.

- Taranaki Regional Council 2011: South Taranaki District Council Ōpunake Wastewater Treatment System Monitoring Programme Annual Report 2010-2011. TRC Technical Report 2011-14.
- Taranaki Regional Council 2010: South Taranaki District Council Ōpunake Wastewater Treatment System Monitoring Programme Annual Report 2009-2010. TRC Technical Report 2010-19.
- Taranaki Regional Council 2009: South Taranaki District Council Ōpunake Wastewater Treatment System Monitoring Programme Annual Report 2008-2009. TRC Technical Report 2009-48.
- Taranaki Regional Council 2008: South Taranaki District Council Ōpunake Wastewater Treatment System Monitoring Programme Annual Report 2007-2008. TRC Technical Report 2008-55.
- Taranaki Regional Council 2008a: *Recreational use of coast, rivers and lakes in Taranaki 2007-2008.* TRC Report.
- Taranaki Regional Council 2007: South Taranaki District Council Ōpunake Wastewater Treatment System Monitoring Programme Annual Report 2006-2007. TRC Technical Report 2007-67.
- Taranaki Regional Council 2006: South Taranaki District Council Ōpunake Wastewater Treatment System Monitoring Programme Annual Report 2005-2006. TRC Technical Report 2006-71.
- Taranaki Regional Council 2005: South Taranaki District Council Ōpunake Wastewater Treatment System Monitoring Programme Annual Report 2004-2005. TRC Technical Report 2005-53.
- Taranaki Regional Council 2004: South Taranaki District Council Ōpunake Wastewater Treatment System Monitoring Programme Annual Report 2003-2004. TRC Technical Report 2004-33.
- Taranaki Regional Council 2003: South Taranaki District Council Ōpunake Wastewater Treatment System Monitoring Programme Annual Report 2002-2003. TRC Technical Report 2003-42.
- Taranaki Regional Council 2002: South Taranaki District Council Ōpunake Wastewater Treatment System Monitoring Programme Annual Report 2001-2002. TRC Technical Report 2002-12.
- Taranaki Regional Council 2001: South Taranaki District Council Ōpunake Wastewater Treatment System Monitoring Programme Annual Report 2000-2001. TRC Technical Report 2001-53.
- Taranaki Regional Council 2000: South Taranaki District Council Ōpunake Wastewater Treatment System Monitoring Programme Annual Report 1999-2000. TRC Technical Report 2000-26.
- Taranaki Regional Council 1999: South Taranaki District Council Ōpunake Wastewater Treatment System Monitoring Programme Annual Report 1998-99. TRC Technical Report 99-66.
- Taranaki Regional Council 1998b: South Taranaki District Council: Hawera Municipal Wastewater Treatment System Monitoring Programme Annual report 1997-98. TRC Technical Report 98-44.
- Taranaki Regional Council 1998a: South Taranaki District Council Ōpunake Wastewater Treatment System Monitoring Programme Annual Report 1997-98. TRC Technical Report 98-40.
- Taranaki Regional Council 1997: South Taranaki District Council Ōpunake Wastewater Treatment System Monitoring Programme Annual Report 1996-97. TRC Technical Report 97-62.
- Taranaki Regional Council 1996: South Taranaki District Council Municipal Oxidation Ponds Systems

 Monitoring Programme Annual Report 1995-96. TRC Technical Report 96-43.
- Taranaki Regional Council 1995: South Taranaki District Council Municipal Oxidation Ponds Systems

 Monitoring Programme Annual Report 1994-95. TRC Technical Report 95-46.
- Taranaki Regional Council 1994: South Taranaki District Council Municipal Oxidation Ponds Systems Monitoring Programme Annual Report 1993-94. TRC Technical Report 94-9.

Taranaki Regional Council 1993: South Taranaki District Council Municipal Oxidation Ponds Systems

Monitoring Programmes Annual Report 1992-93. TRC Technical Report 93-21.

Appendix I

Resource consents held by South Taranaki District Council

(For a copy of the signed resource consent please contact the TRC Consents department)

Water abstraction permits

Section 14 of the RMA stipulates that no person may take, use, dam or divert any water, unless the activity is expressly allowed for by a resource consent or a rule in a regional plan, or it falls within some particular categories set out in Section 14. Permits authorising the abstraction of water are issued by the Council under Section 87(d) of the RMA.

Water discharge permits

Section 15(1)(a) of the RMA stipulates that no person may discharge any contaminant into water, unless the activity is expressly allowed for by a resource consent or a rule in a regional plan, or by national regulations. Permits authorising discharges to water are issued by the Council under Section 87(e) of the RMA.

Air discharge permits

Section 15(1)(c) of the RMA stipulates that no person may discharge any contaminant from any industrial or trade premises into air, unless the activity is expressly allowed for by a resource consent, a rule in a regional plan, or by national regulations. Permits authorising discharges to air are issued by the Council under Section 87(e) of the RMA.

Discharges of wastes to land

Sections 15(1)(b) and (d) of the RMA stipulate that no person may discharge any contaminant onto land if it may then enter water, or from any industrial or trade premises onto land under any circumstances, unless the activity is expressly allowed for by a resource consent, a rule in a regional plan, or by national regulations. Permits authorising the discharge of wastes to land are issued by the Council under Section 87(e) of the RMA.

Land use permits

Section 13(1)(a) of the RMA stipulates that no person may in relation to the bed of any lake or river use, erect, reconstruct, place, alter, extend, remove, or demolish any structure or part of any structure in, on, under, or over the bed, unless the activity is expressly allowed for by a resource consent, a rule in a regional plan, or by national regulations. Land use permits are issued by the Council under Section 87(a) of the RMA.

Coastal permits

Section 12(1)(b) of the RMA stipulates that no person may erect, reconstruct, place, alter, extend, remove, or demolish any structure that is fixed in, on, under, or over any foreshore or seabed, unless the activity is expressly allowed for by a resource consent, a rule in a regional plan, or by national regulations. Coastal permits are issued by the Council under Section 87(c) of the RMA.

Coastal Permit Pursuant to the Resource Management Act 1991 a resource consent is hereby granted by the Taranaki Regional Council

Name of South Taranaki District Council

Consent Holder: Private Bag 902

Hawera 4640

Decision Date 12 November 2019

Commencement Date 3 December 2019

Conditions of Consent

Consent Granted: To discharge screened wastewater from the Opunake

treatment plant through an outfall to the Tasman Sea on occasions when the capacity of the pump station and

storage is exceeded

Expiry Date: 1 June 2023

Review Date(s): June 2021

Site Location: Hector Place, Opunake

Grid Reference (NZTM) 1673027E-5632336N

Catchment: Tasman Sea

For General, Standard and Special conditions pertaining to this consent please see reverse side of this document

General condition

a. The consent holder shall pay to the Taranaki Regional Council all the administration, monitoring and supervision costs of this consent, fixed in accordance with section 36 of the Resource Management Act 1991.

Special conditions

- 1. The consent holder shall at all times adopt the best practicable option, as defined in section 2 of the Resource Management Act 1991, to prevent or minimise any adverse effects on the environment from the exercise of this consent.
- 2. By 1 September each year, unless otherwise agreed in writing with the Chief Executive, Taranaki Regional Council, the consent holder shall provide to the Chief Executive, Taranaki Regional Council a report covering:
 - details of the progress made towards reducing inflow and infiltration reduction over the past year;
 - the consent holder's target for reduction of inflow and infiltration in the coming year; and
 - details of the works proposed in order to meet that target.
- 3. There shall be no discharge of unscreened solids through the outfall.
- 4. The consent holder shall immediately notify the Chief Executive, Taranaki Regional Council, the Taranaki District Health Board and Te Kahui o Taranaki Trust following any discharge under this permit.
- 5. As soon as practicable following a discharge under this permit the consent holder shall advice the Chief Executive, Taranaki Regional Council, Taranaki District Health Board and Te Kahui o Taranaki Trust of the time, reason(s), duration and volume of wastewater discharged and remedial measures implemented.
- 6. The consent holder shall install and maintain suitable signage advising the public of the health risk on each and every occasion that an ocean outfall discharge occurs. The signage shall remain in place until there is no longer a public health risk.
- 7. The consent holder shall prepare, maintain and regularly update a 'Contingency Plan' which details measures and procedures that will be undertaken to prevent and/or to avoid environmental adverse effects from a pump or power failure, or other emergency, at the pump station. The plan and any amended versions shall be provided to the Chief Executive, Taranaki Regional Council.

Consent 0236-7.0

8. In accordance with section 128 and section 129 of the Resource Management Act 1991, the Taranaki Regional Council may serve notice of its intention to review, amend, delete or add to the conditions of this resource consent by giving notice of review during the month of June 2021, for the purpose of ensuring that the conditions are adequate to deal with any adverse effects on the environment arising from the exercise of this resource consent, which were either not foreseen at the time the application was considered or which it was not appropriate to deal with at the time.

Signed at Stratford on 12 November 2019

For and on behalf of Taranaki Regional Council

A D McLay

Director - Resource Management

Discharge Permit Pursuant to the Resource Management Act 1991 a resource consent is hereby granted by the Taranaki Regional Council

Name of South Taranaki District Council

Consent Holder: Private Bag 902

Hawera 4640

Decision Date 12 November 2019

Commencement Date 3 December 2019

Conditions of Consent

Consent Granted: To discharge treated municipal wastewater from the

Opunake municipal oxidation pond and wetlands treatment system onto and into land and into Unnamed Stream 34

Expiry Date: 1 June 2036

Review Date(s): June 2024, June 2030

Site Location: 4443 South Road, Opunake

Grid Reference (NZTM) 1671850E-5633540N (land)

1672323E-5633419N (water)

Catchment: Unnamed Stream 34

For General, Standard and Special conditions pertaining to this consent please see reverse side of this document

General condition

a. The consent holder shall pay to the Taranaki Regional Council all the administration, monitoring and supervision costs of this consent, fixed in accordance with section 36 of the Resource Management Act 1991.

Special conditions

- 1. Any effluent discharged shall be treated via the oxidation ponds, wetlands and other facilities as described in the application.
- 2. The consent holder shall at all times adopt the best practicable option, as defined in section 2 of the Resource Management Act 1991, to prevent or minimise any adverse effects on the environment from the exercise of this consent.
- 3. The dissolved oxygen concentration in the aerobic pond shall exceed 0 gm⁻³ for minimum of 3 hours during each 24-hour period ending at midnight New Zealand Standard Time.
- 4. The consent holder shall measure dissolved oxygen in the aerobic ponds continuously and make the measurements available to Chief Executive, Taranaki Regional Council on a secure website within 2 hours of being recorded.
- 5. The discharge authorised by this consent shall not give rise to any of the following effects beyond a mixing zone of 20 metres from the mouth of the receiving stream:
 - (a) the production of conspicuous oil or grease films, scums or foams, or floatable suspended materials;
 - (b) any conspicuous change in the colour or visual clarity;
 - (c) any emission of objectionable odour; or
 - (d) any significant adverse effects on marine life.
- 6. The discharge shall not result in ponding on the land surface.
 - For the purpose of this condition, ponding means wastewater on the ground surface over a continuous area exceeding 10 m² or a combined area greater than 30 m².
- 7. The discharge shall not result in overland flow of wastewater other than as authorised by this consent.
- 8. Other than septic tank cleanings, waste transported by tanker may only be discharged into the Opunake Wastewater Treatment Plant if:
 - (a) the waste comes from within the South Taranaki District;
 - (b) discharge of the waste is authorised by a licence, permit or consent and/or a trade waste agreement pursuant to a Trade Waste Bylaw; and/or
 - (c) the nature and volume of the waste and its inclusion in the discharge does not result in any significant change to the environmental effects of the discharge; and
 - (d) at the end of the calendar month following the acceptance of any waste in accordance with this condition, the consent holder provides to the Chief Executive of the Taranaki Regional Council a report which details the source, nature and volume of the tanker waste that was discharged and if relevant, reference to any licence, permit or consent and/or a trade waste agreement which authorised discharge of the waste.

Consent 4248-3.0

- 9. The consent holder shall prepare, maintain and regularly update a 'Contingency Plan' which details measures and procedures that will be undertaken to prevent and/or to avoid environmental effects from a spillage or any discharge of contaminants not authorised by this consent. The plan and any amended versions shall be provided to the Chief Executive of the Taranaki Regional Council.
- 10. In accordance with section 128 and section 129 of the Resource Management Act 1991, the Taranaki Regional Council may serve notice of its intention to review, amend, delete or add to the conditions of this resource consent by giving notice of review during the month of June 2024 and/or June 2030, for the purpose of ensuring that the conditions are adequate to deal with any adverse effects on the environment arising from the exercise of this resource consent, which were either not foreseen at the time the application was considered or which it was not appropriate to deal with at the time.

Signed at Stratford on 12 November 2019

For and on behalf of Taranaki Regional Council

A D McLay

Director - Resource Management

Coastal Permit Pursuant to the Resource Management Act 1991 a resource consent is hereby granted by the Taranaki Regional Council

Name of South Taranaki District Council

Consent Holder: Private Bag 902

Hawera 4640

Decision Date 12 November 2019

Commencement Date 12 November 2019

Conditions of Consent

Consent Granted: To occupy the coastal marine area with the Opunake marine

outfall structure

Expiry Date: 1 June 2036

Review Date(s): June 2024, June 2030

Site Location: Hector Place, Opunake

Grid Reference (NZTM) 1673027E-5632336N

Catchment: Tasman Sea

For General, Standard and Special conditions pertaining to this consent please see reverse side of this document

General condition

a. The consent holder shall pay to the Taranaki Regional Council all the administration, monitoring and supervision costs of this consent, fixed in accordance with section 36 of the Resource Management Act 1991.

Special conditions

- 1. This consent authorises the occupation of space in the Coastal Marine Area by the outlet structure existing at the time the application for this consent was lodged, and as described in the application. Any change to the nature or scale of the structure may therefore need to be authorised by a formal process in accordance with the Resource Management Act 1991.
- 2. The consent holder shall maintain the structure in a safe and sound condition such that it continues to function effectively as an emergency wastewater outlet and protection structure.
- 3. In accordance with section 128 and section 129 of the Resource Management Act 1991, the Taranaki Regional Council may serve notice of its intention to review, amend, delete or add to the conditions of this resource consent by giving notice of review during the month of June 2024 and/or June 2030, for the purpose of ensuring that the conditions are adequate to deal with any adverse effects on the environment arising from the exercise of this resource consent, which were either not foreseen at the time the application was considered or which it was not appropriate to deal with at the time.

Signed at Stratford on 12 November 2019

For and on behalf of
Taranaki Regional Council
A D McLay
Director - Resource Management

Appendix II

Categories used to evaluate environmental and administrative performance

Categories used to evaluate environmental and administrative performance

Environmental performance is concerned with <u>actual or likely effects</u> on the receiving environment from the activities during the monitoring year. Administrative performance is concerned with the Company's approach to demonstrating consent compliance <u>in site operations and management</u> including the timely provision of information to Council (such as contingency plans and water take data) in accordance with consent conditions.

Events that were beyond the control of the consent holder <u>and</u> unforeseeable (that is a defence under the provisions of the RMA can be established) may be excluded with regard to the performance rating applied. For example loss of data due to a flood destroying deployed field equipment.

The categories used by the Council for this monitoring period, and their interpretation, are as follows:

Environmental Performance

High: No or inconsequential (short-term duration, less than minor in severity) breaches of consent or regional plan parameters resulting from the activity; no adverse effects of significance noted or likely in the receiving environment. The Council did not record any verified unauthorised incidents involving environmental impacts and was not obliged to issue any abatement notices or infringement notices in relation to such impacts.

Good: Likely or actual adverse effects of activities on the receiving environment were negligible or minor at most. There were some such issues noted during monitoring, from self-reports, or during investigations of incidents reported to the Council by a third party but these items were not critical, and follow-up inspections showed they have been dealt with. These minor issues were resolved positively, co-operatively, and quickly. The Council was not obliged to issue any abatement notices or infringement notices in relation to the minor non-compliant effects; however abatement notices may have been issued to mitigate an identified potential for an environmental effect to occur.

For example:

- High suspended solid values recorded in discharge samples, however the discharge was to land or to receiving waters that were in high flow at the time;
- Strong odour beyond boundary but no residential properties or other recipient nearby.

Improvement required: Likely or actual adverse effects of activities on the receiving environment were more than minor, but not substantial. There were some issues noted during monitoring, from self-reports, or during investigations of incidents reported to the Council by a third party. Cumulative adverse effects of a persistent minor non-compliant activity could elevate a minor issue to this level.

Abatement notices and infringement notices may have been issued in respect of effects.

Poor: Likely or actual adverse effects of activities on the receiving environment were significant. There were some items noted during monitoring, from self-reports, or during investigations of incidents reported to the Council by a third party. Cumulative adverse effects of a persistent moderate non-compliant activity could elevate an 'improvement required' issue to this level. Typically there were grounds for either a prosecution or an infringement notice in respect of effects.

Administrative performance

High: The administrative requirements of the resource consents were met, or any failure to do this had trivial consequences and were addressed promptly and co-operatively.

Good: Perhaps some administrative requirements of the resource consents were not met at a particular time, however this was addressed without repeated interventions from the Council staff. Alternatively

adequate reason was provided for matters such as the no or late provision of information, interpretation of 'best practical option' for avoiding potential effects, etc.

Improvement required: Repeated interventions to meet the administrative requirements of the resource consents were made by Council staff. These matters took some time to resolve, or remained unresolved at the end of the period under review. The Council may have issued an abatement notice to attain compliance.

Poor: Material failings to meet the administrative requirements of the resource consents. Significant intervention by the Council was required. Typically there were grounds for an infringement notice.