McKechnie Aluminium Solutions Ltd

Monitoring Programme
Annual Report
2021-2022

Technical Report 2022-90





Taranaki Regional Council Private Bag 713 Stratford

ISSN: 1178-1467 (Online) Document: 3107876 (Word) Document: 3118089 (Pdf)

February 2023

McKechnie Aluminium Solutions Ltd

Monitoring Programme
Annual Report
2021-2022

Technical Report 2022-90

McKechnie Aluminium Solutions Ltd

Monitoring Programme
Annual Report
2021-2022

Technical Report 2022-90

Taranaki Regional Council Private Bag 713 Stratford

ISSN: 1178-1467 (Online) Document: 3107876 (Word) Document: 3118089 (Pdf)

February 2023

Executive summary

McKechnie Aluminium Solutions Ltd (MASL) operates an aluminium foundry and extrusion plant located at Bell Block, in the Mangaone and Mangati catchments. Processing of copper and brass (copper/zinc) at the plant ceased in June 2002 and January 2003, respectively. This report for the period July 2021 to June 2022 describes the monitoring programme implemented by the Taranaki Regional Council (the Council) to assess MASL's environmental and consent compliance performance during the period under review. The report also details the results of the monitoring undertaken and assesses the environmental effects of the MASL's activities.

During the monitoring period, McKechnie Aluminium Solutions Ltd demonstrated a high level of environmental performance and high level of administrative performance.

MASL holds two resource consents that are covered within this particular report: consent 1857-6 to discharge stormwater into an unnamed tributary of the Mangaone Stream, and consent 4034-3 to discharge emissions into the air, which together include a total of 22 conditions setting out the requirements that they must satisfy.

The Council's monitoring programme for the year under review included four inspections, 15 water samples collected for physicochemical analysis, two biomonitoring surveys of receiving waters, and one deposition gauge survey in the vicinity of the foundry site.

Sample results during the period under review support the trend of reductions in the levels of contaminants in the receiving water at Sanger's Intake seen during recent years. No samples outside of the mixing zone exceeded the relevant USEPA receiving water criteria for the protection of aquatic ecosystems for zinc or copper, and all other parameters were below levels stipulated by consent conditions.

Biomonitoring results indicated that treated stormwater discharged from the site was not having a detrimental effect on the macroinvertebrate communities of the unnamed tributary of the Mangaone Stream.

The results from deposition gauging indicated that there was an environmentally acceptable level of particulate deposition in the vicinity of the foundry site. No visible emissions or odour issues were noted during inspections and no complaints were received during the period under review.

During the year, MASL demonstrated an overall high level of environmental performance and administrative compliance with the resource consents. There were no unauthorised incidents recorded at the site during the year.

For reference, in the 2021-2022 year, consent holders were found to achieve a high level of environmental performance and compliance for 88% of the consents monitored through the Taranaki tailored monitoring programmes, while for another 10% of the consents, a good level of environmental performance and compliance was achieved.

In terms of overall environmental and compliance performance by the consent holder over the last several years, this report shows that the consent holder's performance remains at a high level.

This report includes recommendations for the 2022-2023 year.

Table of contents

				Page
1		Introduction	on	1
	1.1	Compliar	nce monitoring programme reports and the Resource Management Act 1991	1
		1.1.1	Introduction	1
		1.1.2	Structure of this report	1
		1.1.3	The Resource Management Act 1991 and monitoring	2
		1.1.4	Evaluation of environmental performance	2
	1.2	Process o	description	3
		1.2.1	Discharges to stormwater	3
		1.2.2	Discharges to air	4
	1.3	Resource	e consents	5
	1.4	Monitori	ng programme	6
		1.4.1	Introduction	6
		1.4.2	Programme liaison and management	6
		1.4.3	Site inspections	6
		1.4.4	Chemical sampling	6
		1.4.5	Biomonitoring surveys	7
2		Results		8
	2.1	Water		8
		2.1.1	Inspections	8
		2.1.2	Results of physicochemical discharge and receiving water monitoring	8
		2.1.3	Results of biological monitoring in the receiving environment	13
	2.2	Air		15
		2.2.1	Inspections	15
			2.2.1.1 Deposition dust gauging	15
	2.3	Incidents	s, investigations, and interventions	16
3		Discussion		18
	3.1	Discussio	on of site performance	18
	3.2	Environm	nental effects of exercise of consents	18
		3.2.1	Environmental effects of exercise of water discharge permit	18
		3.2.2	Environmental effects of exercise of air discharge permit	18
	3.3		on of performance	19
	3.4		endations from the 2020-2021 Annual Report	21
	3.5	Alteratio	ns to monitoring programmes for 2022-2023	21

4	Recommendations	23
Glossary of c	common terms and abbreviations	24
Bibliography	and references	26
Appendix I	Resource consents held by McKechnie Aluminium Solutions Ltd	
Appendix II	Categories used to evaluate environmental and administrative performance	
	List of tables	
Table 1	Summary of resource consents held by MASL	5
Table 2	Results of comprehensive discharge and receiving environment monitoring	10
Table 3	Results of combined discharge (STW001027) and receiving water (MGO000031) monitoring	12
Table 4	Dry weather Sanger's Intake (MGO000031) monitoring results	13
Table 5	Biomonitoring sites in the tributary of the Mangaone Stream	13
Table 6	Foundry deposition gauge results for the March 2022 survey	16
Table 7	Summary of performance for consent 1857-6	19
Table 8	Summary of performance for consent 4034-3	19
Table 9	Evaluation of environmental performance over time	20
	List of figures	
Figure 1	MASL foundry site, showing the boundary between Mangaone and Mangati Stream	
	catchments	3
Figure 2	Location of the MASL plant in Bell Block and related water quality monitoring sites	9
Figure 3	Levels of dissolved copper in the East Arm (site MGO000028)	11
Figure 4	Levels of dissolved zinc in the East Arm (site MGO000028)	12
Figure 5	Biomonitoring sites in the Mangaone Stream in relation to the MASL stormwater discharge	14
Figure 6	Locations of dust deposition monitoring sites in relation to the MASL site	15
	List of photos	
Photo 1	MASL baghouse	5

1 Introduction

1.1 Compliance monitoring programme reports and the Resource Management Act 1991

1.1.1 Introduction

This report is for the period July 2021 to June 2022 by the Taranaki Regional Council (the Council) on the monitoring programme associated with resource consents held by McKechnie Aluminium Solutions Ltd (MASL). MASL operates an aluminium foundry and extrusion plant situated at Paraite Road, in the Mangaone and Mangati catchments, Bell Block. The location of the site is shown in Figures 1 and 2.

Copper and brass foundries and extrusion processes had previously been operated at the site. Copper processing ceased in June 2002 and brass processing ceased in January 2003. MASL also previously operated a separate powdercoating facility on Connett Road in the Mangati catchment. This operation was shifted to the main Paraite Road site during the 2008-2009 year and is now monitored under the existing consents for this site.

The report includes the results and findings of the monitoring programme implemented by the Council in respect of the consents held by MASL that relate to discharges of water within the Mangaone¹ catchment, and the air discharge permit held by MASL to cover emissions to air from the site. This report is the 29th annual report to be prepared by the Council to cover MASL's air and water discharges and their effects.

1.1.2 Structure of this report

Section 1 of this report is a background section. It sets out general information about:

- consent compliance monitoring under the RMA if RMA not referenced in full in section 1.1.1 then
 state full title in the following format here: Resource Management Act 1991 (RMA) and the Council's
 obligations;
- the Council's approach to monitoring sites though annual programmes;
- the resource consents held by MASL in the Mangaone and Mangati catchments;
- the nature of the monitoring programme in place for the period under review; and
- a description of the activities and operations conducted at MASL's site.

Section 2 presents the results of monitoring during the period under review, including scientific and technical data.

Section 3 discusses the results, their interpretations, and their significance for the environment.

Section 4 presents recommendations to be implemented in the 2022-2023 monitoring year.

A glossary of common abbreviations and scientific terms, and a bibliography, are presented at the end of the report.

¹ Two stormwater discharge permits are held for the MASL site, consents 1857 and 3139. Consent 3139 (for the discharge of cooling water and stormwater from the MASL site to the Mangati Stream) monitoring is reported separately by the Council in a joint report covering discharges within the Mangati catchment.

1.1.3 The Resource Management Act 1991 and monitoring

The RMA primarily addresses environmental 'effects' which are defined as positive or adverse, temporary or permanent, past, present or future, or cumulative. Effects may arise in relation to:

- a. the neighbourhood or the wider community around an activity, and may include cultural and socialeconomic effects;
- b. physical effects on the locality, including landscape, amenity and visual effects;
- c. ecosystems, including effects on plants, animals, or habitats, whether aquatic or terrestrial;
- d. natural and physical resources having special significance (for example recreational, cultural, or aesthetic); and
- e. risks to the neighbourhood or environment.

In drafting and reviewing conditions on discharge permits, and in implementing monitoring programmes, the Council is recognising the comprehensive meaning of 'effects' in as much as is appropriate for each activity. Monitoring programmes are not only based on existing permit conditions, but also on the obligations of the RMA to assess the effects of the exercise of consents. In accordance with Section 35 of the RMA, the Council undertakes compliance monitoring for consents and rules in regional plans, and maintains an overview of the performance of resource users and consent holders. Compliance monitoring, including both activity and impact monitoring, enables the Council to continually re-evaluate its approach and that of consent holders to resource management and, ultimately, through the refinement of methods and considered responsible resource utilisation, to move closer to achieving sustainable development of the region's resources.

1.1.4 Evaluation of environmental performance

Besides discussing the various details of the performance and extent of compliance by the consent holders, this report also assigns a rating as to each Company's environmental and administrative performance during the period under review. The rating categories are high, good, improvement required and poor for both environmental and administrative performance. The interpretations for these ratings are found in Appendix II.

For reference, in the 2021-2022 year, consent holders were found to achieve a high level of environmental performance and compliance for 88% of the consents monitored through the Taranaki tailored monitoring programmes, while for another 10% of the consents, a good level of environmental performance and compliance was achieved.²

² The Council has used these compliance grading criteria for more than 18 years. They align closely with the 4 compliance grades in the MfE Best Practice Guidelines for Compliance, Monitoring and Enforcement, 2018

1.2 Process description

1.2.1 Discharges to stormwater



Figure 1 MASL foundry site, showing the boundary between Mangaone and Mangati Stream catchments

The MASL manufacturing plant extends across the boundary between two stormwater catchments (Figure 1). Drainage from the western side (3.9 ha) is to the eastern headwaters ('East Arm') of the Mangaone Stream, about four kilometres from where the stream enters the Waiwhakaiho River. Drainage from the eastern side (4.9 ha) is to the Mangati Stream. There are separate consents for stormwater discharges to the two catchments. This report relates to the western stormwater discharge. The eastern stormwater discharge, consent 3139, is monitored under the Mangati Stream Catchment Monitoring Programme.

The area which drains to the Mangaone catchment is bounded by the Marton – New Plymouth railway, Henwood Road, and the main building. Significant changes have occurred at the site during the last 25 years with respect to both processing activities undertaken at the site and improvements to control the effects of historical activities. An outline of the historical activities and their potential impacts on current stormwater quality is given below. More detailed discussions are contained in previous monitoring reports, which are listed in the bibliography.

Approximately 40% of the site draining to the Mangaone catchment is planted, 16% roofed, 41% tar seal or concrete, and 3% bare gravel.

The estimated storm flow to the Mangaone system, for a 10 minute duration event of five year return period, is 670 L/s. Currently, for consent compliance purposes, the discharge point is at Henwood Road railway crossing. Monitoring is also undertaken at the points of exit from the site.

Aerial emissions from the now defunct brass and copper foundry and swarf drying plant (prior to the installation of the baghouse in 1996), have contributed to the significant concentrations of metals, particularly copper, zinc and lead, now found in the surface soils at the site. Historical practices relating to the handling and storage of scrap, dross and baghouse dust have also resulted in particular areas having

elevated metals concentrations. Included in the Mangaone catchment are a tool room, fabrication shops, an aluminium anodising plant, an anodising effluent treatment plant, and a powdercoating facility. Within the catchment some areas, previously used in relation to the copper and brass re-melting and extrusion activities, are now used for aluminium scrap sorting, finishing and warehousing.

A Stormwater Management Plan developed by MASL identifies actions that MASL has already carried out and is continuing to undertake to minimise the potential for contaminants to enter the stormwater from current operating practices and historical contamination.

There are two main stormwater drains westward from the site, which converge immediately above the railway crossing.

The southern drainage ditch runs approximately parallel with the railway, starting outside the former swarf drying plant and brass foundry. Its catchment includes a bunded holding area for drummed waste substances. The drainage from this area is discharged via a piped system which incorporates a baffled sediment and oil trap. A stop valve is fitted just downstream of the trap allowing isolation of the discharge in the event of a spillage in this catchment.

The western drain services the area around the aluminium anodising plant and fabrication building. The anodising effluent treatment plant is contained within a bunded area. The stormwater discharges to a small swamp in the eastern headwaters of the Mangaone Stream, about four kilometres from where the stream enters the Waiwhakaiho River further west. The swamp is fed from groundwater seeps and from a small lake previously on the property of the Pacific International Hotel Management School on Henwood Road. This area was redeveloped during the creation of the SH3 Bell Block bypass. Transit NZ holds consents for the reclamation of part of the northern end of the lake (5801) and to discharge stormwater from road surface drainage into the lakes (5803).

1.2.2 Discharges to air

In January 2008, a reconditioned gas fired furnace was installed which replaced the previous gas fired melting and holding furnaces. Only clean scrap is loaded into the new gas furnace, which discharges directly to atmosphere through a separate stack.

MASL receives clean in-house production and purchased scrap aluminum extrusions and ingots for remelting and casting into extrusion log. A small amount of fumeless cleaning flux is used during the melting process. Small additions of silicon and magnesium are made to the aluminum in the gas fired furnace after it is melted for alloying purposes. The furnace burners are turned to low during dross removal, which combined with the fumeless flux, means that there are no emissions generated. No toxic metals are used during the melting process.

Before the aluminum is cast, further fumeless cleaning flux is used, along with casting table and launder coating applications. Continuous lubricant is injected into molds during the casting process.

Anodised and powdercoated scrap is chopped for loading into a separate induction furnace where emissions are routed to the aluminum baghouse. A fumeless cleaning flux is used after melting, followed by dross removal with the melt then being transferred to the gas fired furnace.

Discharges to air from the powdercoating facility are monitored under the foundry site consent. The potential effects from powdercoating are emissions of powder and odours into the air from the process. If solvents are used in the process there is also potential for air emissions to contain a toxic component. These effects can all be avoided by use of appropriate technology; in this case an exhaust fan followed by a baghouse. This technology is simple, robust and effective.

During past (historical) monitoring periods, there were frequent, but intermittent, plume discharges from the various sources to air. These varied in their impact offsite, depending on processing and weather

conditions at the time of emission. Fugitive emissions have not been noted from vents on the aluminium building roof in several years. The baghouse controls have pre-set temperature limits, which will divert the exhaust gases directly to the stacks if the incoming gases exceed the limits set. This avoids the superheated gases damaging the baghouse or its components. This type of discharge is still subject to conditions 1 and 2 of consent 4034-3, which require the consent holder to adopt the 'best practicable option' to minimise adverse effects upon the receiving environment from the discharges.



Photo 1 MASL baghouse

1.3 Resource consents

MASL holds two resource consents, the details of which are summarised in the table below. Summaries of the conditions attached to each permit are set out in Section 3 of this report.

A summary of the various consent types issued by the Council is included in Appendix I, as are copies of all permits held by the Company during the period under review.

Table 1 Summary of resource consents held by MASL

Consent number	Purpose	Granted	Review	Expires			
Water discharge permit							
1857-6	To discharge treated stormwater from an industrial premises that includes a metal extrusion plant into an unnamed tributary of the Mangaone Stream	December 2012	-	June 2026			
	Air discharge permit						
4034-3	To discharge emissions into the air from extrusion and re-melting of aluminium and associated activities	August 2008	-	June 2026			

1.4 Monitoring programme

1.4.1 Introduction

Section 35 of the RMA sets obligations upon the Council to gather information, monitor and conduct research on the exercise of resource consents within the Taranaki region. The Council is also required to assess the effects arising from the exercising of these consents and report upon them.

The Council may therefore make and record measurements of physical and chemical parameters, take samples for analysis, carry out surveys and inspections, conduct investigations and seek information from consent holders.

The monitoring programme for the MASL site consisted of four primary components.

1.4.2 Programme liaison and management

There is generally a significant investment of time and resources by the Council in:

- ongoing liaison with resource consent holders over consent conditions and their interpretation and application;
- · discussion over monitoring requirements;
- preparation for any consent reviews, renewals or new consent applications;
- advice on the Council's environmental management strategies and content of regional plans; and
- consultation on associated matters.

1.4.3 Site inspections

The MASL site was visited four times during the monitoring period. With regard to consents for discharge to water, the main points of interest were plant processes with potential or actual discharges to receiving watercourses, including contaminated stormwater and process wastewaters. Air inspections focused on plant processes with associated actual and potential emission sources and characteristics, including potential odour, dust, noxious or offensive emissions. Sources of data being collected by MASL were identified and accessed, so that performance in respect of operation, internal monitoring, and supervision could be reviewed by the Council. The neighbourhood was surveyed for environmental effects.

1.4.4 Chemical sampling

The Council undertook sampling of the discharges from the site for the purpose of compliance monitoring, and surveyed the water quality upstream and downstream of the discharge point and mixing zone to determine the impact on the receiving water.

There are eight permanent chemical monitoring sites (as shown in Figures 1 and 2). These are the western and eastern discharge points; the discharge drain at Henwood Road; the lake outlet upstream of the stormwater discharge; the northern arm of the swamp upstream of the discharge; the eastern arm of the swamp which receives the discharge (just inside the mixing zone); the receiving water in the unnamed tributary (Sanger's intake); and the receiving water in the Mangaone Stream at Egmont Road.

One monitoring run is carried out annually in wet weather, for compliance monitoring of the stormwater discharge, and one run is carried out annually in dry weather, to determine long term trends in the quality of the receiving water. Samples are analysed for pH, conductivity, suspended solids and concentrations of total and dissolved copper and zinc.

Additional sampling of the combined discharge and receiving water at Sanger's intake is carried out where possible. During the 2021-2022 monitoring period samples of the combined discharge and receiving waters

were collected once during wet weather, while the receiving water only was sampled twice during dry weather.

To assess levels of particulate emissions to air, deposition gauges were placed in the vicinity of the site on one occasion during the period under review. The collected samples were analysed for deposited particulates and selected metals.

1.4.5 Biomonitoring surveys

Biological surveys were performed in November 2021 and April 2022 in an unnamed tributary of the Mangaone Stream to determine whether or not the discharge of stormwater from the site had had a detrimental effect upon the communities of the stream.

2 Results

2.1 Water

2.1.1 Inspections

Four inspections were undertaken at the MASL site during the period under review, on 16 November 2021, and 4 May, 25 May and 14 June 2022.

16 November 2021

The site was busy with normal operations occurring. In the area of high traffic between the scrap area and factory there was swarf tracking to the drains. It was noted that drain screens were in place. There was evidence of regular maintenance and clearing of swarf accumulations. All hazardous chemicals were appropriately contained. Rainwater within the bunding of the empty chemical drum storage area was at a high level and the site manager advised that this would be pumped out. Spill kits were in place and were in throughout the site. The flammable liquid storage area was tidy with no sign of spills or leaks. There was evidence of a small diesel spill on the concrete area beside the diesel tank but this had not travelled to the stormwater drains and appeared to be worse than it was due to rain earlier. The site manager advised this would be cleaned up.

4 May 2022

The site was busy with normal operations. Traffic was particularly busy within the scrap area and some swarf was observed tracking to the drains. All drain screens were in place and appear to be regularly maintained to prevent blocking. All hazardous chemicals were appropriately contained. Rainwater within bunding was at a low level. Spill kits were in place throughout the site and the contents were in good condition. The flammable liquid storage shed was tidy with no sign of spills or leaks. It was noted that rain water within the bund was at a high level and should be pumped prior to forecast rain. All drains onsite were clear. Overall the site was organised and tidy with everything stored within its designated area. The inspecting officer noted that as per condition 7 of the consent the stormwater management plan needed to be updated to include the recent construction of the extended powder coat line and shed at the front of site.

25 May 2022

The yard was clean, tidy, and well maintained. The storm water drains contained drain screens, and were clean and clear at the time of the inspection. All of the oil and chemical areas were tidy and well maintained, with low levels of water in the bunded areas. Spill kits located in relevant areas. The empty drum area was tidy and well organised.

14 June 2022

The site was busy at the time of the inspection, with normal operations occurring. The storm water drains contained drain screens, and were clean and clear at the time of inspection. All of the oil and chemical areas were tidy and well maintained, although there was a discussion with the site manager about the possibility of needing some form of bunding or catchment system around the oil drum storage area. There were very low levels of water in the bunded areas. Spill kits were located in relevant areas. The empty drum area was tidy and well organised. Overall the yard was clean, tidy and well maintained.

2.1.2 Results of physicochemical discharge and receiving water monitoring

Samples were taken by the Council from several permanent sampling points in wet weather conditions on 14 December 2021, and under dry conditions on 4 March 2022. The sites are shown in Figure 2 and the results are presented in Table 2.

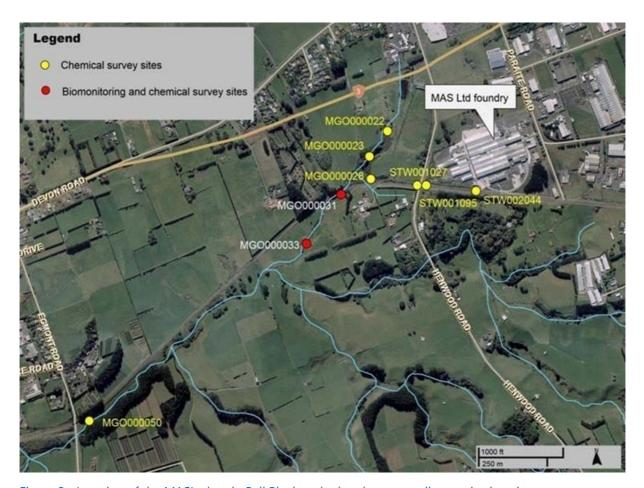


Figure 2 Location of the MASL plant in Bell Block and related water quality monitoring sites

Dry weather sampling runs are intended to determine long term trends in the quality of the receiving water. Historical metals concentration data available for dry weather runs was limited prior to the introduction of regular sampling at the start of the 1999-2000 monitoring period.

Wet weather sampling runs enable the Council to determine whether compliance with the discharge conditions on consent 1857-6 is being achieved, and what effects the discharge is having on the receiving waters.

Up until a consent renewal in September 2003 there were six prescribed control limits imposed upon the MASL stormwater discharge. These limits applied to the pH, suspended solids, oil and grease, and copper, lead and zinc concentrations. From September 2003 to the end of the 2012 monitoring period the three prescribed control limits imposed on contaminants were for pH, oil and grease, and suspended solids. The current version of the consent also includes a limit of 0.05 g/m³ on dissolved copper in the combined discharge and 1 g/m³ for dissolved zinc.

The consent also limits the effects that the discharge may have on the receiving water beyond a mixing zone extending 150 m from the discharge point at the Henwood Road railway crossing. Site MGO000028 is within this mixing zone.

Traditionally, the establishment of water quality criteria has been based upon the use of measures such as "total recoverable metals" for determining acceptable limits for metal concentrations in discharges.

However, in recent years a number of countries including the United States (under the aegis of the USEPA) have revised their toxicant criteria towards the protection of freshwater aquatic ecosystems in the receiving environment, and as such dissolved metal concentrations are considered more representative of the bioavailable fraction of metals in the water column.

The receiving water quality criteria for dissolved copper and zinc, in water with hardness of 50 g/m³ CaCO₃, are 0.0062 g/m³ Cu and 0.058 g/m³ Zn for chronic (long-term) exposure. The corresponding criteria for acute (1-hour) exposure are 0.0088 g/m³ Cu and 0.064 g/m³ Zn. Chronic exposure criteria are best related to dry weather sampling results, whilst acute exposure criteria are best related to wet weather sampling conditions.

10

The dissolved metal concentrations within the mixing zone in the Eastern Arm (MGO000028) generally exceed these guidelines in the wet weather samples (a wet weather sample was not able to be collected during 2021-2022 due to blocked access from overgrown vegetation). None of the samples collected from the tributary of the Mangaone Stream exceeded the relevant USEPA receiving water criteria for the protection of aquatic ecosystems.

In general, there is continuing evidence of an improvement in the water quality of the tributary of the Mangaone Stream in relation to both dissolved copper and dissolved zinc as shown in figures 3 and 4.

The results for all other parameters indicated that the discharge was not having an adverse effect on the receiving waters. Levels of aluminium, lead, oil and grease, and suspended solids in the discharge were low and in compliance with applicable consent conditions.

Table 2 Results of comprehensive discharge and receiving environment monitoring

		Discharge			Downstream	Upstream					
Parameter	Western drain	Eastern drain	Combined Discharge	East Arm	Sanger's Intake*	Egmont Road	North Arm	Lake outlet			
Site code	STW001095	STW002044	STW001027	MGO000028	MGO000031	MGO000050	MGO000023	MGO000022			
	Wet run – 14 December 2021										
Temperature (°C)	19.1	19.3	20.5	-	19.0	19.0	19.1	20.0			
Conductivity (mS/m @25°C)	3.6	5.9	4.4	-	9.4	14.3	7.1	5.8			
рН	6.6	7.3	7.1	-	7.2	7.2	7.0	6.9			
Suspended Solids (g/m³)	<3	<3	5	-	4	9	<3	<3			
Cu Total (g/m³)	0.0128	0.009	0.055	-	0.0041	0.0029	0.00142	0.00141			
Cu Dissolved (g/m³)*	0.0086	0.0061	0.032	-	0.0031	0.0019	0.0009	0.0009			
Zn Total (g/m³)	0.9	0.071	0.26	-	0.0137	0.0044	0.0128	0.029			
Zn Dissolved (g/m³)*	0.9	0.061	0.25	-	0.011	0.0027	0.0116	0.028			
Al Total (g/m³)	0.085	0.126	0.34	-	-	-	-	-			
Pb Total (g/m³)	0.00075	0.00045	0.0025	-	-	-	-	-			
Oil and Grease (g/m³)	< 0.7	< 0.7	< 0.7	-	-	-	-	-			
	Dry run – 4 March 2022										
Temperature (°C)	-	-	-	15.6	15.5	15.7	16.1	17.5			
Conductivity (mS/m @25°C)	-	-	-	25.3	20.8	20.3	19.7	14.6			
рН	-	-	-	6.6	7.2	7.3	6.9	6.7			

Discharge				Downstream	Upstream		
Western drain	Eastern drain	Combined Discharge	East Arm	Sanger's Intake*	Egmont Road	North Arm	Lake outlet
-	-	-	8	<3	5	<3	6
-	-	-	0.0086	0.0018	0.00074	<0.00053	<0.00053
-	-	-	0.0055	0.0009	<0.0005	<0.0005	<0.0005
-	-	-	0.052	0.0073	0.0016	0.0062	0.0047
-	-	-	0.052	0.0068	<0.001	0.0051	0.0041
	drain - - -	Western drain drain	Western drain Eastern Discharge	Western drain Eastern drain Combined Discharge East Arm - - - 8 - - - 0.0086 - - - 0.0055 - - - 0.052	Western drain Eastern drain Combined Discharge East Arm Sanger's Intake* - - - 8 <3	Western drain Eastern drain Combined Discharge East Arm Sanger's Intake* Egmont Road - - - 8 <3	Western drain Eastern drain Combined Discharge East Arm Sanger's Intake* Egmont Road North Arm - - - 8 <3

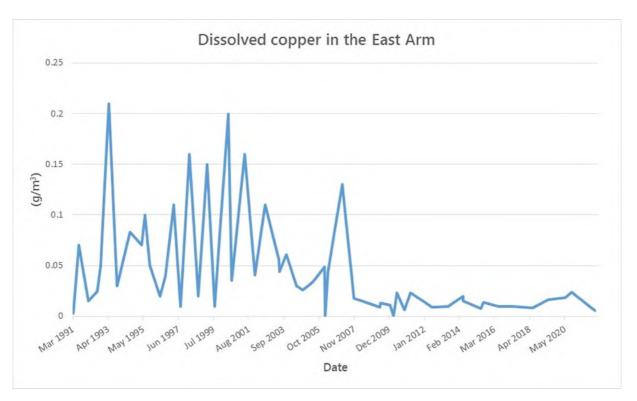


Figure 3 Levels of dissolved copper in the East Arm (site MGO000028)

12

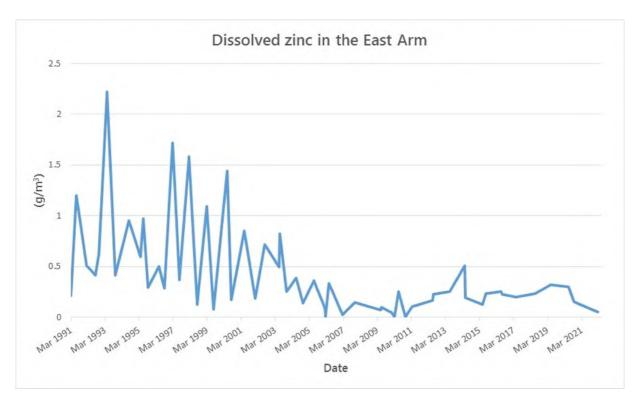


Figure 4 Levels of dissolved zinc in the East Arm (site MGO000028)

Table 3 Results of combined discharge (STW001027) and receiving water (MGO000031) monitoring

Date	Sampling point	Temp (°C)	рН	Conductivity (mS/m)	Suspended solids (g/m³)	Oil & grease (g/m³)	Dissolved Copper* (g/m³)	Dissolved Zinc* (g/m³)
20 May	STW001027	12.4	6.9	5.9	8	<0.7	0.0199	0.43
2022	MGO000031	14.5	7.4	12.2	21	<0.7	0.0054	0.0176
Consent limits (STW001027)		-	6.0- 9.0	-	100	15	0.05	1.0
	U	0.0088	0.064					

^{*} at hardness of 50 g/m³ CaCO₃

The results of combined discharge and receiving water monitoring for the 2020-2021 monitoring period are summarised in Table 3. The monitoring points are the stormwater culvert at the Henwood Road railway crossing (STW001027), which is representative of the total stormwater discharge from the foundry site to the Mangaone catchment, and the unnamed tributary of the Mangaone Stream that is located downstream of the MASL stormwater discharge point. The second location is shown in Figure 1 and Figure 2 and is referred to as Sanger's Intake (MGO000031)³. One set of samples were taken during the period under review. All results for dissolved metals in the tributary below the mixing zone were below the USEPA acute receiving water criteria. The discharge was in compliance with consent 1857-6.

³ Sanger's Intake sampling location is downstream of the stormwater mixing zone. It also provides a useful indication of the overall quality of the receiving water within the unnamed tributary because this particular sampling location is representative of all contributing sources of heavy metals, including several other sources of contaminants that are not directly associated with the stormwater discharge itself.

The aim of this monitoring was to examine any potential correlation between the levels of dissolved metals in the MASL discharge and in the tributary of the Mangaone Stream below the mixing zone. This monitoring was instigated for the purpose of gathering data to assist in setting practical metals content limits in MASL's renewed stormwater discharge consent.

Samples of the tributary of the Mangaone Stream at Sanger's Intake during dry weather were also collected during the year. The results are shown in Table 4.

Table 4 Dry weather Sanger's Intake (MGO000031) monitoring results

Date	Temp (°C) pH		Conductivity (mS/m)	Dissolved Copper (g/m³)	Dissolved Zinc (g/m³)
23 Feb 2022	16.4	7.1	18.9	0.0013	0.0077
20 April 2022	16.2	7.1 21.1		0.0008	0.0049
USI	EPA chronic criteria ¡	0.0062	0.058		

^{*} at hardness of 50 g/m³ CaCO₃

The results of sampling from Sanger's Intake under dry weather conditions show lower levels of copper and zinc than when stormwater was discharging from the MASL site. This was particularly notable with regards to zinc with the results obtained during wet weather over double that of the dry weather samples. As discussed above, the USEPA acute criteria for dissolved metals in receiving water was not exceeded in any of the wet weather samples.

In interpreting the impact of the discharge on the receiving water at Sanger's Intake, a number of other sources of metals not directly associated with the discharge itself that also affect the receiving water must be considered. For example, other sources may include: leaching related to historical aerial contamination from the MASL site; stormwater run-off from the Bell Block shopping complex and State Highway; earthworks associated with the bypass and industrial area development; and release of metals from the Eastern Arm associated with historical stormwater discharge activities.

2.1.3 Results of biological monitoring in the receiving environment

The Council collected streambed macroinvertebrates at two sites in the Mangaone Stream (Table 5, Figure 5) on 12 November 2021 and 5 April 2022 to investigate the effects of MASL plant on macroinvertebrate health. Macroinvertebrates were identified and the number of different types of taxa counted (taxa richness), macroinvertebrate community index (MCI) and semi-quantitative MCI value (SQMCI) scores were calculated for each site.

Table 5 Biomonitoring sites in the tributary of the Mangaone Stream

Site No Site code		Location
3	MGO000031	Below swamp (Sanger's intake)
4	MGO000033	400 metres downstream of site 3

The MCI is a measure of the overall sensitivity of the macroinvertebrate community to the effects of nutrient pollution in streams. It is based on the presence/absence of taxa with varying degrees of sensitivity to pollution. The SQMCI takes into account taxa abundance as well as sensitivity to pollution, and may reveal more subtle changes in communities. Significant differences in either the MCI or the SQMCI between sites indicate the degree of adverse effects (if any) of the discharges being monitored and enable the overall health of the macroinvertebrate communities to be determined.



Figure 5 Biomonitoring sites in the Mangaone Stream in relation to the MASL stormwater discharge

The November survey found that the Mangaone Stream sites had low to moderate macroinvertebrate community richness (12-17 taxa). Taxa richness was lower than historical medians at both sites (by 3-4 taxa), but there was no indication of any recent acute toxic discharges affecting the macroinvertebrate community.

MCI scores indicated that the macroinvertebrate community was in 'fair' health for site 3 and 'poor' health for site 4 with no significant difference between sites. Both sites recorded MCI scores similar to their respective medians. SQMCI scores were not significantly different to one another, and were both indicative of 'fair' macroinvertebrate community health. Additionally, both scores were similar to the previous survey scores and to their respective site medians. Two sensitive EPT taxa (mayflies, caddisflies and stoneflies) were recorded at site 3 and site 4.

The April survey found that the Mangaone Stream sites had low macroinvertebrate community richness (10-13 taxa). Taxa richness was lower than the historical median at sites 4 (by seven taxa), but there was no indication of any recent acute toxic discharges affecting the macroinvertebrate community.

MCI scores indicated that the macroinvertebrate community was in 'fair' health for site 3 and 'poor' health for site 4 with no significant difference between sites. Both sites recorded MCI scores similar to their respective medians. Although the SQMCI scores were not significantly different to one another, site 3 and site 4 scored 'fair' and 'poor' macroinvertebrate community health, respectively. Additionally, both scores were similar to the previous survey scores and to their respective site medians. Two to four sensitive EPT taxa (mayflies, caddisflies and stoneflies) were recorded at site 3 and site 4.

Overall, the results of the surveys indicated that the stormwater discharge from the MASL site had not had any significant impacts on the macroinvertebrate communities present in the Mangaone Stream.

Copies of biomonitoring reports for this site are available from the Council upon request.

2.2 Air

2.2.1 Inspections

No issues regarding air quality were noted during inspections in the monitoring period.

2.2.1.1 Deposition dust gauging

Many industries emit dust from various sources during operational periods. In order to assess the effects of the emitted dust, industries have been monitored using deposition gauges.

Deposition gauges are basically buckets elevated on a stand to about 1.6 m. The buckets have a solution in them to ensure that any dust that settles out of the air is not re-suspended by wind.

The rate of dustfall is calculated by dividing the weight of insoluble material (g) collected by the cross-sectional area of the gauge (m^2) and the number of days over which the sample was taken. The units of measurement are $g/m^2/day$.

Guideline values used by the Taranaki Regional Council for dust deposition are $4 \text{ g/m}^2/30 \text{ days}$ or $0.13 \text{ g/m}^2/\text{day}$ deposited matter. Consideration is given to the location of the industry and the sensitivity of the surrounding community, when assessing results against these values.

Material from the gauges was analysed both for solid particulates and for various chemicals associated with pollution.

In the 2021-2022 period, gauges were deployed on one occasion at four locations in the vicinity of the foundry site for a period of 21 days from 7 to 28 March 2022. The locations of the monitoring sites around the foundry are shown in Figure 6.

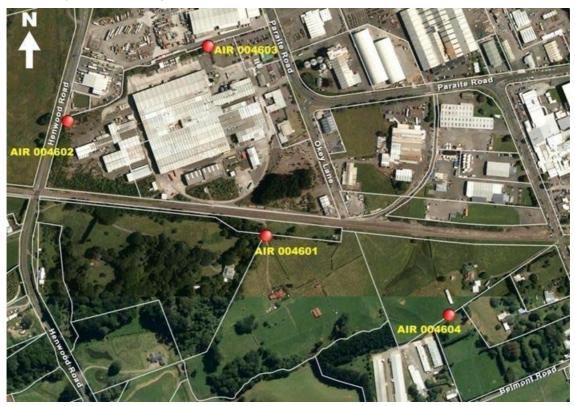


Figure 6 Locations of dust deposition monitoring sites in relation to the MASL site

Material from the gauges was analysed for particulates, aluminium, copper, lead, zinc and conductivity. For comparison, the median values of data obtained from an urban 'state of the environment' deposition gauge

site located on the corner of Mangorei Road and Devon Road (site AIR000012) have been included in Table 6.

Table 6 Foundry deposition gauge results for the March 2022 survey

Site		AIR004601	AIR004602	AIR004603	AIR004604	AIR000012 (median 2000-2003) comparison site
Total particulate mg/m ² ,	/day	30	20	10	50	50
Total particulate mg/m², June 1996-June 2021 me	40	40	90	45	-	
Aluminium mg/m²/day	Dissolved	0.07	0.24	0.23	0.16	-
Copper mg/m²/day	Dissolved	0.01	0.03	<0.01	0.07	0.02
Lead mg/m²/day	Dissolved	<0.01	<0.01	<0.01	<0.01	-
Zinc mg/m²/day	Dissolved	0.28	0.24	0.05	0.41	0.28

Particulates

The rates of particulate deposition were low and were similar to or below historical medians. Values were well below the 130 mg/m²/day guideline value and complied with the MASL consent condition for depositions at all sites.

Metals deposition

The ratio between the particulate and dissolved fractions varies according to the individual metal and the pH of the liquid in the deposition gauge. As much as 99% of the total zinc has been found to be in the dissolved (bio-available) form. This is likely to be higher than the proportion bio-available in the soil, as historically the pH of the liquid in the gauge has been quite acidic (favouring metal solubilisation) relative to the soil. Because of this, combined with the closure of the copper and brass activities at the site, particulate metal analysis of the filters for copper, lead and zinc has been ceased.

The Department of Health (1992) has set guidelines for maximum annual application to agricultural land of heavy metals (in sewage sludge). These guidelines may be used for assessing the impact of metals deposited on land in the vicinity of the MASL site. The guidelines for copper, lead and zinc are 3.3, 4.1 and 8.2 mg/m²/day for copper, lead and zinc respectively. There is no guideline for aluminium.

The highest values recorded for the dissolved metals deposited in the 2021-2022 monitoring year were 2%, <1%, and 5% of the respective guidelines for copper, lead, and zinc.

In comparison to the median values found at the urban 'state of the environment' monitoring site AIR000012, the MASL deposition gauge sites showed similar copper and zinc deposition rates to what is detected in an urban area close to a main road.

2.3 Incidents, investigations, and interventions

The monitoring programme for the year was based on what was considered to be an appropriate level of monitoring, review of data, and liaison with MASL. During the year matters may arise which require additional activity by the Council, for example provision of advice and information, or investigation of potential or actual causes of non-compliance or failure to maintain good practices. A pro-active approach, that in the first instance avoids issues occurring, is favoured.

For all significant compliance issues, as well as complaints from the public, the Council maintains a database record. The record includes events where the individual/organisation concerned has itself notified the Council. Details of any investigation and corrective action taken are recorded for non-compliant events.

Complaints may be alleged to be associated with a particular site. If there is potentially an issue of legal liability, the Council must be able to prove by investigation that the identified individual/organisation is indeed the source of the incident (or that the allegation cannot be proven).

In the 2021-2022 period, the Council was not required to undertake significant additional investigations and interventions, or record incidents, in association with the Company's conditions in resource consents or provisions in Regional Plans.

3 Discussion

3.1 Discussion of site performance

In general the site was found to be tidy and well managed during inspections. MASL has markedly reduced the discharge of contaminants from its foundry site in recent years. Good control of emissions from the aluminium foundry was also achieved. No complaints were received by Council in relation to activities at the site and no incidents were recorded.

3.2 Environmental effects of exercise of consents

3.2.1 Environmental effects of exercise of water discharge permit

Stormwater from the MASL site has discharged to a small swamp in the headwaters of the Mangaone Stream for a period of over 30 years. The Council has monitored the effects of the discharge and the receiving water since 1982 through both chemical and biological surveys.

Continued improvements in effluent management and housekeeping practices by MASL have assisted in reducing the concentrations of contaminants within the stormwater discharged from the site. Sample results during the period under review support the trend of reductions in the levels of contaminants in the receiving water at Sanger's Intake seen during recent years. No samples outside of the mixing zone exceeded the relevant USEPA receiving water criteria for the protection of aquatic ecosystems.

The two biological surveys undertaken during the period under review indicated that the discharge of treated stormwater from the MASL site had not had any recent detrimental effect on the macroinvertebrate communities of the unnamed tributary of the Mangaone Stream. This provides further evidence that there has been an improvement in water quality in recent monitoring years, consistent with the physicochemical water quality monitoring data.

3.2.2 Environmental effects of exercise of air discharge permit

Atmospheric particulate matter can arise from a number of sources, both natural and from human activity, for example: vegetation pollens, smoke and ash, sea spray, dust from soils and paved surfaces, and manufacturing processes. While extremely fine particles may remain floating in the atmosphere for weeks or months, coarser dusts may settle out within timeframes ranging from a few seconds to minutes.

The environmental effects of dusts include loss of visibility, loss of the amenity and aesthetic values of a 'clear sky', irritation to breathing, and soiling of surfaces. It has been found that background rates of dust deposition in rural areas of New Zealand are typically 3-50 mg/m²/day, while in urban areas rates are generally higher, in the range of 20-100 mg/m²/day. From experience, rates above 100-135 mg/m²/day tend to lead to complaints by neighbours over the objectionable or offensive nature of dust emissions from particular sources.

Deposition gauging was conducted for the 27th time during the 2021-2022 monitoring period around the foundry site. The results from the gauging indicated that the particulate deposition was at an acceptable level in the vicinity of the foundry site. The analytical results of the gauging also showed that the levels of deposited metals were much lower than allowed by the Department of Health (1992) guidelines for maximum annual application to agricultural land of heavy metals (in sewage sludge).

3.3 Evaluation of performance

A tabular summary of the consent holder's compliance record for the year under review is set out in Tables 7 and 8.

Table 7 Summary of performance for consent 1857-6

Purpose: To discharge treated stormwater from an industrial premise that includes a metal extrusion plant into an unnamed tributary of the Mangaone Stream Means of monitoring during period under Compliance Condition requirement achieved? review 1. Adoption of best practicable option to minimise effects on the Inspections and liaison with consent holder Yes environment 2. Maximum catchment size Site inspections Yes 3. Appropriate hazardous substance Site inspections Yes storage 4. Limits on chemical composition of Sampling Yes discharge Discharge shall not cause specified Sampling and biomonitoring surveys of the Yes adverse effects beyond mixing zone receiving water 6. Implementation and review of a MASL Environmental Management Manual Yes contingency plan includes contingency plan 7. Maintenance of a stormwater Updated Stormwater Management Plan Yes management plan received September 2016 8. Notification prior to making changes at the site which may alter the nature Notifications and site inspections Yes of the discharge 9. Optional review provision re No further option for review prior to expiry N/A environmental effects High Overall assessment of consent compliance and environmental performance in respect of this consent Overall assessment of administrative performance in respect of this consent High

N/A = not applicable

Table 8 Summary of performance for consent 4034-3

	Purpose: To discharge emissions into the air from extrusion and remelting of aluminium and associated activities					
	Condition requirement	Means of monitoring during period under review	Compliance achieved?			
1.	Adoption of best practicable option to minimise effects on the environment	Site inspections	Yes			
2.	Selection of best practicable equipment and processes	Site inspections	Yes			
3.	Discharge shall not give rise to offensive or toxic levels of contaminants at the site boundary	Site inspections and discharge monitoring	Yes			

Purpose: To discharge emissions into the air from extrusion and remelting of aluminium and associated activities

	Condition requirement	Means of monitoring during period under review	Compliance achieved?
4.	Limit on dust deposition rate beyond the site boundary	Deposition gauge monitoring	Yes
5.	Maximum particulate concentration of discharges	Testing not undertaken during year under review	N/A
6.	Limit on elevation of ambient suspended particulate matter concentration	Testing not undertaken during year under review	N/A
7.	Compliance with the MASL Environmental Management Manual	Site inspections and liaison with consent holder	Yes
8.	Notification prior to making changes at the site which may alter the nature of the discharge	Notifications and site inspections	Yes
9.	Limit on opacity of any discharge	Testing not undertaken during year under review	N/A
10.	Limit on effect of emissions on PM ₁₀ concentration at the boundary	Testing not undertaken during year under review	N/A
11.	Limits on other contaminants beyond site boundary	Testing not undertaken during year under review	N/A
12.	Notification in the event of unauthorised discharge	No unauthorised incidents logged during the year	N/A
13.	Optional review of consent	No further option for review prior to expiry	N/A
Ove	High		
this Ove	High		

Table 9 Evaluation of environmental performance over time

Year	Consent no	High	Good	Improvement req	Poor
2000 10	1857-5	1	-	-	-
2009-10	4034-3	1	-	-	-
2010 12	1857-5	1	-	-	-
2010-12	4034-3	1	-	-	-
2012 12	1857-6	1	-	-	-
2012-13	4034-3	1	-	-	-
2012 14	1857-6	-	1	-	-
2013-14	4034-3	1	-	-	-
2014 15	1857-6	1	-	-	-
2014-15	4034-3	1	-	-	-

Year	Consent no	High	Good	Improvement req	Poor
2015 16	1857-6	1	-	-	-
2015-16	4034-3	1	-	-	-
2016-17	1857-6	-	1	-	-
2016-17	4034-3	1	-	-	-
2017 10	1857-6	-	1	-	-
2017-18	4034-3	1	-	-	-
2018-19	1857-6		-	1	-
2016-19	4034-3	1	-	-	-
2019-20	1857-6	1	-	-	-
2019-20	4034-3	-	1	-	-
2020-21	1857-6, 4034-3	2			
Totals		17	4	1	-

During the year, the Company demonstrated a high level of environmental and a high level of administrative performance with the resource consents as defined in Appendix II.

3.4 Recommendations from the 2020-2021 Annual Report

In the 2020-2021 Annual Report, it was recommended:

- 1. THAT in the first instance, monitoring of consented activities at the McKechnie Aluminium Solutions Ltd site in the 2021-2022 year continue at the same level as in 2020-2021.
- 2. THAT should there be issues with environmental or administrative performance in 2021-2022, monitoring may be adjusted to reflect any additional investigation or intervention as found necessary.

Recommendation one was implemented, while it was not considered necessary to implement Recommendation two at any time.

3.5 Alterations to monitoring programmes for 2022-2023

In designing and implementing the monitoring programmes for air/water discharges in the region, the Council has taken into account:

- the extent of information already made available through monitoring or other means to date;
- its relevance under the RMA;
- the Council's obligations to monitor consented activities and their effects under the RMA;
- the record of administrative and environmental performances of the consent holder; and
- reporting to the regional community.

The Council also takes into account the scope of assessments required at the time of renewal of permits, and the need to maintain a sound understanding of industrial processes within Taranaki exercising resource consents.

No planned changes have been made to the 2022-2023 monitoring programme.

It should be noted that the proposed programme represents a reasonable and risk-based level of monitoring for the site in question. The Council reserves the right to subsequently adjust the programme from that initially prepared, should the need arise if potential or actual non-compliance is determined at any time during 2022-2023.

4 Recommendations

- 1. That in the first instance, monitoring of consented activities at the McKechnie Aluminium Solutions Ltd site in the 2022-2023 year continue at the same level as in 2021-2022.
- 2. That should there be issues with environmental or administrative performance in 2022-2023, monitoring may be adjusted to reflect any additional investigation or intervention as found necessary.

Glossary of common terms and abbreviations

The following abbreviations and terms may be used within this report:

Al* Aluminium.

Biomonitoring Assessing the health of the environment using aquatic organisms.

Bund A wall around a tank to contain its contents in the case of a leak.

Conductivity Conductivity, an indication of the level of dissolved salts in a sample, usually

measured at 25°C and expressed in mS/m.

Cu* Copper.

Dross A mass of solid impurities floating on a molten metal or dispersed in the metal, such

as in wrought iron. It forms on the surface of low-melting-point metals such as tin,

lead, zinc or aluminium or alloys by oxidation of the metal.

g/m³ Grams per cubic metre, and equivalent to milligrams per litre (mg/L). In water, this is

also equivalent to parts per million (ppm), but the same does not apply to gaseous

mixtures.

Incident An event that is alleged or is found to have occurred that may have actual or

potential environmental consequences or may involve non-compliance with a consent or rule in a regional plan. Registration of an incident by the Council does

not automatically mean such an outcome had actually occurred.

Intervention Action/s taken by Council to instruct or direct actions be taken to avoid or reduce

the likelihood of an incident occurring.

Investigation Action taken by Council to establish what were the circumstances/events

surrounding an incident including any allegations of an incident.

Incident Register The Incident Register contains a list of events recorded by the Council on the basis

that they may have the potential or actual environmental consequences that may

represent a breach of a consent or provision in a Regional Plan.

m² Square metres:

MCI Macroinvertebrate community index; a numerical indication of the state of biological

life in a stream that takes into account the sensitivity of the taxa present to organic

pollution in stony habitats.

mg/m²/day Milligrams/meter²/day. mS/m Millisiemens per metre.

Mixing zone The zone below a discharge point where the discharge is not fully mixed with the

receiving environment. For a stream, conventionally taken as a length equivalent to

7 times the width of the stream at the discharge point.

O&G Oil and grease, defined as anything that will dissolve into a particular organic

solvent (e.g. hexane). May include both animal material (fats) and mineral matter

(hydrocarbons).

Pb* Lead.

pH A numerical system for measuring acidity in solutions, with 7 as neutral. Numbers

lower than 7 are increasingly acidic and higher than 7 are increasingly alkaline. The scale is logarithmic i.e. a change of 1 represents a ten-fold change in strength. For

example, a pH of 4 is ten times more acidic than a pH of 5.

Physicochemical Measurement of both physical properties (e.g. temperature, clarity, density) and

chemical determinants (e.g. metals and nutrients) to characterise the state of an

environment.

PM₁₀ Relatively fine airborne particles (less than 10 micrometre diameter, respectively).

Resource consent Refer Section 87 of the RMA. Resource consents include land use consents (refer

Sections 9 and 13 of the RMA), coastal permits (Sections 12, 14 and 15), water

permits (Section 14) and discharge permits (Section 15).

RMA Resource Management Act 1991 and including all subsequent amendments.

SS Suspended solids.

SQMCI Semi quantitative macroinvertebrate community index.

Swarf Also known as chips, turnings, fillings or shavings, are pieces of metal (or wood or

plastic etc) that are the debris from manufacturing processes.

Temp Temperature, measured in °C (degrees Celsius).

Zn* Zinc.

*an abbreviation for a metal or other analyte may be followed by the letters 'As', to denote the amount of metal recoverable in acidic conditions. This is taken as indicating the total amount of metal that might be solubilised under extreme environmental conditions. The abbreviation may alternatively be followed by the letter 'D', denoting the amount of the metal present in dissolved form rather than in particulate or solid form.

For further information on analytical methods, contact an Environment Quality Manager.

Bibliography and references

- Ministry for the Environment. 2018. *Best Practice Guidelines for Compliance, Monitoring and Enforcement under the Resource Management Act 1991*. Wellington: Ministry for the Environment.
- Taranaki Regional Council (2022): Biomonitoring of an unnamed tributary of the Mangaone Stream below the McKechnie Aluminium Solutions Ltd plant, April 2022. Internal Memorandum AB004.
- Taranaki Regional Council (2022): *Biomonitoring of an unnamed tributary of the Mangaone Stream below the McKechnie Aluminium Solutions Ltd plant*, November 2021. Internal Memorandum DS161.
- Taranaki Regional Council (2021): *McKechnie Aluminium Solutions Limited Monitoring Programme Annual Report 2020-2021*. Technical Report 2021-60.
- Taranaki Regional Council (2020): *McKechnie Aluminium Solutions Limited Monitoring Programme Annual Report 2019-2020*. Technical Report 2020-43.
- Taranaki Regional Council (2020): *McKechnie Aluminium Solutions Limited Monitoring Programme Annual Report 2018-2019*. Technical Report 2019-12.
- Taranaki Regional Council (2019): *McKechnie Aluminium Solutions Limited Monitoring Programme Annual Report 2017-2018*. Technical Report 2018-20.
- Taranaki Regional Council (2018): *McKechnie Aluminium Solutions Limited Monitoring Programme Annual Report 2016-2017.* Technical Report 2017-50.
- Taranaki Regional Council (2017): *McKechnie Aluminium Solutions Limited Monitoring Programme Annual Report 2015-2016*. Technical Report 2016-15.
- Taranaki Regional Council (2016): *McKechnie Aluminium Solutions Limited Monitoring Programme Annual Report 2014-2015*. Technical Report 2015-88.
- Taranaki Regional Council (2015): *McKechnie Aluminium Solutions Limited Monitoring Programme Annual Report 2013-2014*. Technical Report 2014-68.
- Taranaki Regional Council (2014): *McKechnie Aluminium Solutions Limited Monitoring Programme Biennial Report 2012-2013*. Technical Report 2013-91.
- Taranaki Regional Council (2013): *McKechnie Aluminium Solutions Limited Monitoring Programme Biennial Report 2010-2012*. Technical Report 2012-75.
- Taranaki Regional Council (2012): *McKechnie Aluminium Solutions Limited Monitoring Programme Annual Report 2009-2010*. Technical Report 2010-112.
- Taranaki Regional Council (2010): MCK Metals Pacific Limited Monitoring Programme Annual Report 2008-2009. Technical Report 2009-86.
- Taranaki Regional Council (2009): MCK Metals Pacific Limited Monitoring Programme Annual Report 2007-2008. Technical Report 2008-66.
- Taranaki Regional Council (2008): MCK Metals Pacific Limited Resource Consents Monitoring Programme Annual Report 2006-2007. Technical Report 2007-85.
- Taranaki Regional Council (2007): MCK Metals Pacific Limited Resource Consents Monitoring Programme Annual Report 2005-2006. Technical Report 2006-06.
- Taranaki Regional Council (2005): MCK Metals Pacific Limited Resource Consents Monitoring Programme Annual Report 2004-2005. Technical Report 2005-59.

- Taranaki Regional Council (2005): MCK Metals Pacific Limited Resource Consents Monitoring Programme Annual Report 2003-2004. Technical Report 2004-34.
- Taranaki Regional Council (2003): MCK Metals Pacific Limited Resource Consents Monitoring Programme Annual Report 2002-2003. Technical Report 2003-41.
- Taranaki Regional Council (2003): MCK Metals Pacific Limited Resource Consents Monitoring Programme Annual Report 2001-2002. Technical Report 2002-43.
- Taranaki Regional Council (2002): MCK Metals Pacific Limited Resource Consents Monitoring Programme Annual Report 2000-2001. Technical Report 2001-84.
- Taranaki Regional Council (2000b): MCK Metals Pacific Limited Resource Consents Monitoring Programme Annual Report 1999-2000. Technical Report 2000-18.
- Taranaki Regional Council (2000): MCK Metals Pacific Limited Resource Consents Monitoring Programme Annual Report 1998-1999. Technical Report 99-98.
- Taranaki Regional Council (1999): *McKechnie Pacific Limited Resource Consents Monitoring Programme Annual Report* 1997-98. Technical Report 98-68.
- Taranaki Regional Council (1998): McKechnie Pacific Limited Resource Consents Monitoring Programme Annual Report 1996-97. Technical Report 97-53.
- Taranaki Regional Council (1997): *McKechnie Pacific Limited Plume Monitoring Investigation 1996-97.*Technical Report 97-28.
- Taranaki Regional Council (1996): McKechnie Pacific Limited Resource Consents Monitoring Programme Annual Report 1995-96. Technical Report 96-35.
- Taranaki Regional Council (1996): McKechnie Pacific Limited Resource Consents Monitoring Programme Report 1994/95. Technical Report 95-77.
- Taranaki Regional Council (1995): *McKechnie Pacific Limited Plume Monitoring Investigation 1994-95*. Technical Report 95-10.
- Taranaki Regional Council (1995): McKechnie Pacific Limited Resource Consents Monitoring Programme Annual Report 1993-94. Technical Report 94-64.
- Taranaki Regional Council (1994): McKechnie Metals Group Resource Consent Monitoring Programme Annual Report 1992-93. Technical Report 93-41.
- Department of Health (1992): Public health guidelines for the safe use of sewage effluent and sewage sludge on land. Public Health Services Report.

Appendix I

Resource consents held by McKechnie Aluminium Solutions Ltd

(For a copy of the signed resource consent please contact the TRC Consents department)

Water abstraction permits

Section 14 of the RMA stipulates that no person may take, use, dam or divert any water, unless the activity is expressly allowed for by a resource consent or a rule in a regional plan, or it falls within some particular categories set out in Section 14. Permits authorising the abstraction of water are issued by the Council under Section 87(d) of the RMA.

Water discharge permits

Section 15(1)(a) of the RMA stipulates that no person may discharge any contaminant into water, unless the activity is expressly allowed for by a resource consent or a rule in a regional plan, or by national regulations. Permits authorising discharges to water are issued by the Council under Section 87(e) of the RMA.

Air discharge permits

Section 15(1)(c) of the RMA stipulates that no person may discharge any contaminant from any industrial or trade premises into air, unless the activity is expressly allowed for by a resource consent, a rule in a regional plan, or by national regulations. Permits authorising discharges to air are issued by the Council under Section 87(e) of the RMA.

Discharges of wastes to land

Sections 15(1)(b) and (d) of the RMA stipulate that no person may discharge any contaminant onto land if it may then enter water, or from any industrial or trade premises onto land under any circumstances, unless the activity is expressly allowed for by a resource consent, a rule in a regional plan, or by national regulations. Permits authorising the discharge of wastes to land are issued by the Council under Section 87(e) of the RMA.

Land use permits

Section 13(1)(a) of the RMA stipulates that no person may in relation to the bed of any lake or river use, erect, reconstruct, place, alter, extend, remove, or demolish any structure or part of any structure in, on, under, or over the bed, unless the activity is expressly allowed for by a resource consent, a rule in a regional plan, or by national regulations. Land use permits are issued by the Council under Section 87(a) of the RMA.

Coastal permits

Section 12(1)(b) of the RMA stipulates that no person may erect, reconstruct, place, alter, extend, remove, or demolish any structure that is fixed in, on, under, or over any foreshore or seabed, unless the activity is expressly allowed for by a resource consent, a rule in a regional plan, or by national regulations. Coastal permits are issued by the Council under Section 87(c) of the RMA.

Discharge Permit Pursuant to the Resource Management Act 1991 a resource consent is hereby granted by the Taranaki Regional Council

Name of McKechnie Aluminium Solutions Limited

Consent Holder: Private Bag 2007

NEW PLYMOUTH 4342

Decision Date: 4 December 2012

Commencement

Date:

4 December 2012

Conditions of Consent

Consent Granted: To discharge treated stormwater from an industrial premise

that includes a metal extrusion plant into an unnamed tributary of the Mangaone Stream at or about (NZTM)

1698859E-5677985N

Expiry Date: 1 June 2026

Review Date(s): June 2014, June 2020 and in accordance with special

condition 9

Site Location: 36 Paraite Road, Bell Block, New Plymouth

Legal Description: Lot 1 DP 10008 Lot 1 DP 9212 Lot 2 DP 330342

[discharge source]

Catchment: Waiwhakaiho

Tributary: Mangaone

For General, Standard and Special conditions pertaining to this consent please see reverse side of this document

Page 1 of 3

General condition

a. The consent holder shall pay to the Taranaki Regional Council [the Council] all the administration, monitoring and supervision costs of this consent, fixed in accordance with section 36 of the Resource Management Act.

Special conditions

- 1. The consent holder shall at all times adopt the best practicable option, as defined in section 2 of the Resource Management Act 1991, to prevent or minimise any adverse effects on the environment from the exercise of this consent.
- 2. The stormwater discharged shall be from a catchment area not exceeding 4 hectares.
- 3. Any significant volumes of hazardous substances on site shall be stored in a dedicated bunded area with drainage to sumps, or to other appropriate recovery systems, and not directly to the site stormwater system.
- 4. Constituents of the discharge shall meet the standards shown in the following table.

Constituent	<u>Standard</u>
рН	within the range 6.0 to 9.0
Suspended solids	concentration not greater than 100 gm ⁻³
Oil and grease	concentration not greater than 15 gm ⁻³
Dissolved copper	concentration not greater than 0.05 gm ⁻³
Dissolved zinc	concentration not greater than 1 gm ⁻³

This condition shall apply in the receiving waters at a designated sampling point immediately downstream of the railway crossing culvert at or about [1698859E-5677985N].

- 5. After allowing for reasonable mixing, within a mixing zone extending 150 metres downstream of the discharge point, the discharge shall not, either by itself or in combination with other discharges, give rise to any or all of the following effects in the receiving water:
 - a) the production of any conspicuous oil or grease films, scums or foams, or floatable or suspended materials;
 - b) any conspicuous change in the colour or visual clarity;
 - c) any emission of objectionable odour;
 - d) the rendering of fresh water unsuitable for consumption by farm animals;
 - e) any significant adverse effects on aquatic life.
- 6. The consent holder shall maintain a contingency plan that details measures and procedures to be undertaken to prevent spillage or any discharge of contaminants not authorised by this consent. The contingency plan shall be followed in the event of a spill or unauthorised discharge and shall be certified by the Chief Executive, Taranaki Regional Council as being adequate to avoid, remedy or mitigate the environmental effects of such a spillage or discharge.

Consent 1857-6

- 7. The consent holder shall maintain a stormwater management plan that documents how the site is to be managed to minimise the contaminants that become entrained in the stormwater. This plan shall be followed at all times, shall be certified by the Chief Executive, Taranaki Regional Council, and shall include but not necessarily be limited to:
 - a) the loading and unloading of materials;
 - b) maintenance of conveyance systems;
 - c) general housekeeping; and
 - d) management of the interceptor system.
- 8. The consent holder shall notify the Chief Executive, Taranaki Regional Council, prior to making any changes to the processes or operations undertaken at the site, or the chemicals used or stored on site, or any disturbance of soil on site that could alter the nature of the discharge. Any such change shall then only occur following receipt of any necessary approval under the Resource Management Act. Notification shall include the consent number, a brief description of the activity consented and an assessment of the environmental effects of any changes, and be emailed to consents@trc.govt.nz.
- 9. In accordance with section 128 and section 129 of the Resource Management Act 1991, the Taranaki Regional Council may serve notice of its intention to review, amend, delete or add to the conditions of this resource consent by giving notice of review:
 - a) during the month of June 2014 and/or June 2020; and/or
 - b) within 3 months of receiving a notification under special condition 8 above;

for the purpose of ensuring that the conditions are adequate to deal with any adverse effects on the environment arising from the exercise of this resource consent, which were either not foreseen at the time the application was considered or which it was not appropriate to deal with at the time.

For and on behalf of

Signed at Stratford on 4 December 2012

Taranaki Regional Council	
Taranaki Regional Council	
	
Director-Resource Management	

Discharge Permit Pursuant to the Resource Management Act 1991 a resource consent is hereby granted by the Taranaki Regional Council

Name of McKechnie Aluminium Solutions Limited

Consent Holder: Private Bag 2007

NEW PLYMOUTH 4342

Consent Granted

Date:

2 November 2007

Conditions of Consent

Consent Granted: To discharge stormwater [including cooling water] from an

industrial site into an unnamed tributary of the Mangati Stream at or about (NZTM) 1699261E-5678255N

Expiry Date: 1 June 2026

Review Date(s): June 2014, June 2020

Site Location: Paraite Road, Bell Block, New Plymouth

Legal Description: Lot 1 DP 9212, Lot 1 DP 10008 & Lot 2 DP 330342

Catchment: Mangati

General conditions

- a) On receipt of a requirement from the Chief Executive, Taranaki Regional Council the consent holder shall, within the time specified in the requirement, supply the information required relating to the exercise of this consent.
- b) Unless it is otherwise specified in the conditions of this consent, compliance with any monitoring requirement imposed by this consent must be at the consent holder's own expense.
- c) The consent holder shall pay to the Council all required administrative charges fixed by the Council pursuant to section 36 in relation to:
 - i) the administration, monitoring and supervision of this consent; and
 - ii) charges authorised by regulations.

Special conditions

- 1. The consent holder shall at all times adopt the best practicable option, as defined in section 2 of the Resource Management Act 1991, to prevent or minimise any adverse effects on the environment from the exercise of this consent.
- 2. The exercise of this consent shall be undertaken generally in accordance with the documentation submitted in support of application 5010. In the case of any contradiction between the documentation submitted in support of application 5010 and the conditions of this consent, the conditions of this consent shall prevail.
- 3. The stormwater discharge shall be from a catchment not exceeding 5 hectares.
- 4. After allowing for a mixing zone of 10 metres, the discharge shall not give rise to any of the following effects in the receiving waters of the Mangati Stream:
 - (a) the production of any conspicuous oil or grease films, scums or foams or floatable or suspended matter;
 - (b) any conspicuous change in the colour or visual clarity;
 - (c) any emission of objectionable odour;
 - (d) the rendering of fresh water unsuitable for consumption by farm animals;
 - (e) any significant adverse effect on aquatic life;
 - (f) the temperature of water shall not exceed 25°C.
- 5. Components of the discharge shall not exceed the following concentrations:

pH (range) 6.0-9.0 oil and grease 15 g/m^3 suspended solids 100 g/m^3

6. The consent holder shall maintain a contingency plan that details action to be taken in the event of accidental discharge or spillage of contaminants to ensure that the effects are minimised.

Consent 3139-3

- 7. The consent holder shall maintain a stormwater management plan detailing the management and discharge of stormwater and cooling water to ensure that any effects on the Mangati Stream are minimised. This shall include any capital works planned to be undertaken.
- 8. The consent holder shall comply with the procedures, requirements, obligations and all other matters specified in the management plan except with the specific agreement of the Chief Executive, Taranaki Regional Council. In the case of any contradiction between the management plan and the conditions of this consent, the conditions of this resource consent shall prevail.
- 9. This consent shall lapse on the expiry of five years after the date of issue of this consent, unless the consent is given effect to before the end of that period or the Taranaki Regional Council fixes a longer period pursuant to section 125(1)(b) of the Resource Management Act 1991.
- 10. In accordance with section 128 and section 129 of the Resource Management Act 1991, the Taranaki Regional Council may serve notice of its intention to review, amend, delete or add to the conditions of this resource consent by giving notice of review during the month of June 2014 and/or June 2020, for the purpose of ensuring that the conditions are adequate to deal with any adverse effects on the environment arising from the exercise of this resource consent, which were either not foreseen at the time the application was considered or which it was not appropriate to deal with at the time.

Transferred at Stratford on 4 March 2010

For and on behalf of
Taranaki Regional Council
-
Director-Resource Management

Discharge Permit Pursuant to the Resource Management Act 1991 a resource consent is hereby granted by the Taranaki Regional Council

Name of McKechnie Aluminium Solutions Limited

Consent Holder: Private Bag 2007

NEW PLYMOUTH 4342

Consent Granted

Date:

15 August 2008

Conditions of Consent

Consent Granted: To discharge emissions into the air from extrusion and

remelting of aluminium and associated activities at or about

(NZTM) 1699193E-5678120N

Expiry Date: 1 June 2026

Review Date(s): June 2014, June 2020

Site Location: Paraite Road, Bell Block, New Plymouth

Legal Description: Lot 1 DP 9212, Lot 1 DP 10008 & Lot 2 DP 330342

General conditions

- a) On receipt of a requirement from the Chief Executive, Taranaki Regional Council the consent holder shall, within the time specified in the requirement, supply the information required relating to the exercise of this consent.
- b) Unless it is otherwise specified in the conditions of this consent, compliance with any monitoring requirement imposed by this consent must be at the consent holder's own expense.
- c) The consent holder shall pay to the Council all required administrative charges fixed by the Council pursuant to section 36 in relation to:
 - i) the administration, monitoring and supervision of this consent; and
 - ii) charges authorised by regulations.

Special conditions

- 1. Notwithstanding any other conditions of this consent the consent holder shall at all times adopt the best practicable option, as defined in section 2 of the Resource Management Act 1991, to prevent or minimise any adverse effects on the environment from the exercise of this consent.
- 2. The consent holder shall minimise the emission and effects of contaminants discharged to air from the property, by the selection of the best practicable process equipment, process control equipment, contaminant abatement equipment, and methods of control, supervision and operation, and the proper and effective operation, supervision, control and maintenance of all equipment and processes at all times.
- 3. Any discharge to air from the exercise of this consent shall not give rise to any offensive, objectionable or toxic levels of smoke or dust or odour at or beyond the boundary of the property on which the extrusion and remelting of aluminium and associated activities are occurring.
- 4. The dust deposition rate beyond the property boundary of the MCK Metals Pacific Ltd Plant, arising from the discharge, shall be less than $4.0~g/m^2/30$ days or $0.13~g/m^2/day$.
- 5. All gas streams ventilated or otherwise discharged from the plant shall be treated to reduce the concentration of total particulate matter to less than 125 milligrams per cubic metre, normal temperature and pressure, at any time.

Consent 4034-3

- 6. The discharge of suspended particulate matter from the site shall not increase the ambient concentration of suspended particulate matter by more than 3 milligrams per cubic metre (measured under ambient conditions), determined by measurements at the upwind and downwind boundaries of the property.
- 7. The consent will be exercised in accordance with the procedures set out in the consent holder's Environmental Management Manual (August 2007) and subsequent revisions, and the consent holder shall subsequently adhere to and comply with the procedures, requirements, obligations and all other matters specified in the Environmental Management Manual (August 2007), except by specific agreement of the Chief Executive, Taranaki Regional Council. In the case of any contradiction between the Environmental Management Manual (August 2007) and the conditions of this resource consent, the conditions of this resource consent shall prevail.
- 8. The consent holder shall notify the Chief Executive, Taranaki Regional Council, prior to making any changes to the processes or operations undertaken at the site, or the chemicals used or stored on site, which could alter the nature of the discharge. Any such change shall then only occur following receipt of any necessary approval under the Resource Management Act. Notification shall include the consent number, a brief description of the activity consented and an assessment of the environmental effects of any changes, and to be emailed to worknotification@trc.govt.nz.
- 9. The opacity of any discharge to air when measured by photoelectric means shall not equal or exceed a value of 20% opacity.
- 10. The emissions to the air from the Consent Holder's premises shall not significantly contribute to, nor cause the monitored ground level concentrations of particulate material less than 10 microns in aerodynamic diameter to exceed 50 micrograms per cubic metre of air expressed as a 24 hour average at or beyond the boundary of Consent Holder's premises.
- 11. That the discharge to atmosphere of any contaminants other then those specified above shall not cause the concentration within the air space beyond the boundary of the Consent Holder's property of that contaminant to exceed 1/30th [one-thirtieth] of the relevant Workplace Exposure Standard Time-weighted average [Workplace Exposure Standards Effective from 2002].
- 12. The Consent Holder shall, for the purposes of adequately monitoring the consent as required under Section 35 of the Act, on becoming aware of any incident or situation that does not comply with this consent, immediately advise the Council on the incident. The Consent Holder shall then supply a written report to the Council on the cause, effects and the actions taken to mitigate the effects on the environment and to prevent recurrence. The written report shall be submitted to the Council within one week of the incident occurring.

Consent 4034-3

13. In accordance with section 128 and section 129 of the Resource Management Act 1991, the Taranaki Regional Council may serve notice of its intention to review, amend, delete or add to the conditions of this resource consent by giving notice of review during the month of June 2014 and/or June 2020, for the purpose of ensuring that the conditions are adequate to deal with any adverse effects on the environment arising from the exercise of this resource consent, which were either not foreseen at the time the application was considered or which it was not appropriate to deal with at the time.

Transferred at Stratford on 4 March 2010

For and on behalf of
Taranaki Regional Council
Director-Resource Management

Appendix II

Categories used to evaluate environmental and administrative performance

Categories used to evaluate environmental and administrative performance

Environmental performance is concerned with <u>actual or likely effects</u> on the receiving environment from the activities during the monitoring year. Administrative performance is concerned with the Company's approach to demonstrating consent compliance <u>in site operations and management</u> including the timely provision of information to Council (such as contingency plans and water take data) in accordance with consent conditions.

Events that were beyond the control of the consent holder <u>and</u> unforeseeable (that is a defence under the provisions of the RMA can be established) may be excluded with regard to the performance rating applied. For example loss of data due to a flood destroying deployed field equipment.

The categories used by the Council for this monitoring period, and their interpretation, are as follows:

Environmental Performance

High: No or inconsequential (short-term duration, less than minor in severity) breaches of consent or regional plan parameters resulting from the activity; no adverse effects of significance noted or likely in the receiving environment. The Council did not record any verified unauthorised incidents involving environmental impacts and was not obliged to issue any abatement notices or infringement notices in relation to such impacts.

Good: Likely or actual adverse effects of activities on the receiving environment were negligible or minor at most. There were some such issues noted during monitoring, from self-reports, or during investigations of incidents reported to the Council by a third party but these items were not critical, and follow-up inspections showed they have been dealt with. These minor issues were resolved positively, co-operatively, and quickly. The Council was not obliged to issue any abatement notices or infringement notices in relation to the minor non-compliant effects; however abatement notices may have been issued to mitigate an identified potential for an environmental effect to occur.

For example:

- High suspended solid values recorded in discharge samples, however the discharge was to land or to receiving waters that were in high flow at the time;
- Strong odour beyond boundary but no residential properties or other recipient nearby.

Improvement required: Likely or actual adverse effects of activities on the receiving environment were more than minor, but not substantial. There were some issues noted during monitoring, from self-reports, or during investigations of incidents reported to the Council by a third party. Cumulative adverse effects of a persistent minor non-compliant activity could elevate a minor issue to this level.

Abatement notices and infringement notices may have been issued in respect of effects.

Poor: Likely or actual adverse effects of activities on the receiving environment were significant. There were some items noted during monitoring, from self-reports, or during investigations of incidents reported to the Council by a third party. Cumulative adverse effects of a persistent moderate non-compliant activity could elevate an 'improvement required' issue to this level. Typically there were grounds for either a prosecution or an infringement notice in respect of effects.

Administrative performance

High: The administrative requirements of the resource consents were met, or any failure to do this had trivial consequences and were addressed promptly and co-operatively.

Good: Perhaps some administrative requirements of the resource consents were not met at a particular time, however this was addressed without repeated interventions from the Council staff. Alternatively

adequate reason was provided for matters such as the no or late provision of information, interpretation of 'best practical option' for avoiding potential effects, etc.

Improvement required: Repeated interventions to meet the administrative requirements of the resource consents were made by Council staff. These matters took some time to resolve, or remained unresolved at the end of the period under review. The Council may have issued an abatement notice to attain compliance.

Poor: Material failings to meet the administrative requirements of the resource consents. Significant intervention by the Council was required. Typically there were grounds for an infringement notice.